

Form No. 10-301a (Rev. 10-74)

UNITED STATES DEPARTMENT OF THE INTERIOR NATIONAL PARK SERVICE

NATIONAL REGISTER OF HISTORIC PLACES PROPERTY PHOTOGRAPH FORM

FOR NPS USE ONLY

RECEIVED

DATE ENTERED

SEE INSTRUCTIONS IN HOW TO COMPLETE NATIONAL REGISTER FORMS

TYPE ALL ENTRIES -- ENCLOSE WITH PHOTOGRAPH

1 NAME

HISTORIC

Independence Rock

AND/OR COMMON

Independence Rock

2 LOCATION

CITY, TOWN

X VICINITY OF

COUNTY

STATE

Casper

Natrona

Wyoming

3 PHOTO REFERENCE

PHOTO CREDIT

Mark Junge

DATE OF PHOTO August 1975

NEGATIVE FILED AT

Wyoming Receration, Department Cheyenne, Wyoming


4 IDENTIFICATION

DESCRIBE VIEW, DIRECTION, ETC. IF DISTRICT, GIVE BUILDING NAME & STREET

PHOTO NO.

Facing northwest from Vantage Rock to Independence Rock.

INT: 2983-75



Form No. 10-301a (Rev. 10-74)

> UNITED STATES DEPARTMENT OF THE INTERIOR NATIONAL PARK SERVICE

NATIONAL REGISTER OF HISTORIC PLACES PROPERTY PHOTOGRAPH FORM

FOR NPS USE ONLY RECEIVED DATE ENTERED

SEE INSTRUCTIONS IN HOW TO COMPLETE NATIONAL REGISTER FORMS TYPE ALL ENTRIES -- ENCLOSE WITH PHOTOGRAPH

NAME

HISTORIC

Independence Rock

AND/OR COMMON

Independence Rock

Casper

LOCATION

CITY, TOWN

X VICINITY OF

COUNTY Natrona

STATE Wyoming

PHOTO REFERENCE

PHOTO CREDIT

Stephen Lissandrello

DATE OF PHOTO August 1975

NEGATIVE FILED AT

Historic Sites Survey, National Park Service, 1100 L Street

NW., Washington, D.C. 20240

IDENTIFICATION

DESCRIBE VIEW, DIRECTION, ETC. IF DISTRICT, GIVE BUILDING NAME & STREET

PHOTO NO.

Facing north from summit of Independence Rock



Form No. 10-301a (Rev. 10-74)

UNITED STATES DEPARTMENT OF THE INTERIOR
NATIONAL PARK SERVICE

NATIONAL REGISTER OF HISTORIC PLACES
PROPERTY PHOTOGRAPH FORM

FOR NPS USE ONLY
RECEIVED

DATE ENTERED

SEE INSTRUCTIONS IN HOW TO COMPLETE NATIONAL REGISTER FORMS

TYPE ALL ENTRIES -- ENCLOSE WITH PHOTOGRAPH

1 NAME

HISTORIC

Independence Rock

AND/OR COMMON

Independence Rock

Casper

2 LOCATION

CITY, TOWN

XXVICINITY OF

COUNTY Natrona STATE Wyoming

3 PHOTO REFERENCE

PHOTO CREDIT

Stephen Lissandrello

DATE OF PHOTO August 1975

NEGATIVE FILED AT

Historic Sites Survey, National Park Service, 1100 L Street

NW., Washington, D.C. 20240

4. IDENTIFICATION


DESCRIBE VIEW, DIRECTION, ETC. IF DISTRICT, GIVE BUILDING NAME & STREET

PHOTO NO.


Facing east from Independence Rock. Vantage Rock to rear.







Independence Rock. An outstanding landmark on the Oregon-Mormon California Trail. Devil's Gate may be seen in the left background. A painting by William H. Jackson.



from Senate documents - Peries 587 (Jen. Doc. 31st long. 2 nd Jew. v.1, 1836-81) Posts East view of Independence Rock



If reproduced use credit line:

Denver Public Library Western Collection

Photo-by Painting by W. H. Sandreon