

> UNITED STATES DEPARTMENT OF THE INTERIOR NATIONAL PARK SERVICE

NATIONAL REGISTER OF HISTORIC PLACES PROPERTY PHOTOGRAPH FORM


FOR NPS USE	ONLY
RECEIVED	
DATE ENTERE	0

SEE INSTRUCTIONS IN HOW TO COMPLETE NATIONAL REGISTER FORMS TYPE ALL ENTRIES -- ENCLOSE WITH PHOTOGRAPH

COUNTY St. Louis	state Minnesota
DATE OF PHOTO	May 1975
	St, Louis

IDENTIFICATION

DESCRIBE VIEW. DIRECTION. ETC. IF DISTRICT. GIVE BUILDING NAME & STREET Facing west to Number Eight Shaft, still in operation. Dry house to left background machine house to right background, storehouse in center foreground. Mining equipment to far right foreground.



> UNITED STATES DEPARTMENT OF THE INTERIOR NATIONAL PARK SERVICE

NATIONAL REGISTER OF HISTORIC PLACES PROPERTY PHOTOGRAPH FORM

FOR NPS U	SE ONLY		
RECEIVED			
DATE ENTE	0.00		

SEE INSTRUCTIONS IN HOW TO COMPLETE NATIONAL REGISTER FORMS TYPE ALL ENTRIES -- ENCLOSE WITH PHOTOGRAPH


5	Soudan Iron Mine			
AND/OR COMM	on Tower-Soudan State H	Park		1.20
LOCATI	ON			Ţ
CITY, TOWN	Tower		COUNTY St. Louis	STATE Minnesota
РНОТО	REFERENCE	·		
PHOTO CREDIT	Stephen Lissandre	2110	ДАТЕ ОГ РНОТО Ма	y 1975
NEGATIVE FILED		Survey, NPS NW., Washington, D.C.	20240	

Facing east to the Alaska Shaft, no longer in operation




> UNITED STATES DEPARTMENT OF THE INTERIOR NATIONAL PARK SERVICE

NATIONAL REGISTER OF HISTORIC PLACES PROPERTY PHOTOGRAPH FORM



SEE INSTRUCTIONS IN HOW TO COMPLETE NATIONAL REGISTER FORMS TYPE ALL ENTRIES -- ENCLOSE WITH PHOTOGRAPH

ND/OR COM	Mon Tower-Soudan St	ate Park		
LOCAT	ION			
CITY, TOWN	Tower	XVICINITY OF	COUNTY St. Louis	STATE Minnesota
PHOTO CREDI) REFERENCE T Stephen Lissa		DATE OF PHOTO	May 1975
NEGATIVE FILI		tes Survey, NPS et, NW., Washington, D.	a	



> UNITED STATES DEPARTMENT OF THE INTERIOR NATIONAL PARK SERVICE

NATIONAL REGISTER OF HISTORIC PLACES PROPERTY PHOTOGRAPH FORM

FOR NPS	USE	ONLY		
RECEIVE	D			
DATE EN	TEREC)		

SEE INSTRUCTIONS IN HOW TO COMPLETE NATIONAL REGISTER FORMS TYPE ALL ENTRIES -- ENCLOSE WITH PHOTOGRAPH

1 NAME

HISTORIC

Soudan Iron Mine

AND/OR COMMON

Tower-Soudan State Park

2 LOCATION

CITY, TOWN	Tower	VICINITY OF	COUNTY St. Louis	state Minnesota	
3 РНОТО	REFERENCE				
PHOTO CREDIT	Stephen Lissandrello		DATE OF PHOTO	May 1975	

NEGATIVE FILED AT Historic Sites Survey, NPS 1100 L Street, NW., Washington, D.C. 20240


IDENTIFICATION

DESCRIBE VIEW, DIRECTION, ETC. IF DISTRICT. GIVE BUILDING NAME & STREET PHOTO NO. Interior, crusher house. 1924 crusher at center, 1894 crusher at right foreground,



> UNITED STATES DEPARTMENT OF THE INTERIOR NATIONAL PARK SERVICE

NATIONAL REGISTER OF HISTORIC PLACES PROPERTY PHOTOGRAPH FORM



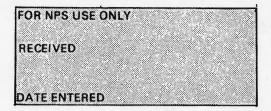
SEE INSTRUCTIONS IN HOW TO COMPLETE NATIONAL REGISTER FORMS TYPE ALL ENTRIES -- ENCLOSE WITH PHOTOGRAPH

NAME				e element
HISTORIC	T			
Soudan Iron Mine				
AND/OR COMMON Towe:	r-Soudan State	e Park		
LOCATIO	N			
city, town Towe	er	_X_VICINITY OF	COUNTY St. Louis	state Mînnesota
PHOTO RI	EFERENCE			
	cephen Lissand	rello	рате оf рното ^{Мау}	1975
NEGATIVE FILED AT		es Survey, NPS NW., Washington, D.	c. 20240	
IDENTIFIC	CATION			
		CT, GIVE BUILDING NAME & STRE	ET	PHOTO NO.
			t, stock pile and tr	
ld railroad b				




> UNITED STATES DEPARTMENT OF THE INTERIOR NATIONAL PARK SERVICE

NATIONAL REGISTER OF HISTORIC PLACES PROPERTY PHOTOGRAPH FORM



SEE INSTRUCTIONS IN HOW TO COMPLETE NATIONAL REGISTER FORMS TYPE ALL ENTRIES -- ENCLOSE WITH PHOTOGRAPH

NAME				
HISTORIC	Soudan Iron M	ine	,	
AND/OR COM	MMON Tower-Soudan	State Park		
LOCA'	TION			
CITY, TOWN	Tower		COUNTY St. Louis	STATE Minnesota
PHOT	OREFEREN	CE		
PHOTO CRED	A 1 A A 1		DATE OF PHOTO	May 1975
NEGATIVE FI		Sites Survey, NPS reet, NW., Washington, D.	.C. 20240	
IDENT	IFICATION			•
		STRICT. GIVE BUILDING NAME & STREET (left) and engine house		ΡΗΟΤΟ ΝΟ.



> UNITED STATES DEPARTMENT OF THE INTERIOR NATIONAL PARK SERVICE

NATIONAL REGISTER OF HISTORIC PLACES PROPERTY PHOTOGRAPH FORM

FOR NPS	USE ONLY		8
RECEIVED)		
DATE ENT	ERED		

SEE INSTRUCTIONS IN HOW TO COMPLETE NATIONAL REGISTER FORMS TYPE ALL ENTRIES -- IENCLOSE WITH PHOTOGRAPH

NAME			
HISTORIC	lan Iron Mine		
AND/OR COMMON	er-Soudan State Park		
LOCATION	N		
сіту, town Tow	VICINITY OF	COUNTY St. Louis	STATE Minnesota
PHOTO CREDIT St	EFERENCE Lephen Lissandrello	DATE OF PHOTO	May 1975
NEGATIVE FILED AT	Historic Sites Survey, NPS 1100 L Street, NW., Washington, I	D.C. 20240	

Interior, engine house. 39 foot cable drum holds 3000 feet of cable weighing 3 1/2 tons.



> UNITED STATES DEPARTMENT OF THE INTERIOR NATIONAL PARK SERVICE

NATIONAL REGISTER OF HISTORIC PLACES PROPERTY PHOTOGRAPH FORM

FOR NPS USE	ONIY
	CIAP I
DECENTED	
RECEIVED	
DATE ENTERED	5

SEE INSTRUCTIONS IN HOW TO COMPLETE NATIONAL REGISTER FORMS TYPE ALL ENTRIES -- ENCLOSE WITH PHOTOGRAPH

NAME			
HISTORIC Soudan Iron Mind	2		
AND/OR COMMON Tower-Soudan Sta	ate Park		
LOCATION			
city, town Tower	_X_VICINITY OF	COUNTY St, Louis	state Minnesota
PHOTO REFERENC		DATE OF PHOTO	May 1975
NEGATIVE FILED AT Historic S 1100 L Str	Sites Survey, NPS reet, NW., Washington, 1	D.C. 20240	
IDENTIFICATION			
DESCRIBE VIEW. DIRECTION. ETC. IF DISTRICT. GIVE BUILDING NAME & STREET Interior, bit shop. Forge to left, tempering forge to right			ΡΗΟΤΟ ΝΟ.