\_\_ other (explain): \_\_\_\_

OMB No. 10024-0018 (Oct. 1990) United States Department of the Interior National Park Service NATIONAL REGISTER OF HISTORIC PLACES REGISTRATIONE FORM 80 **WN** 1 2 1997 1. Name of Property TERRA ALTA BANK historic name: other name/site number: THE HISTORY HOUSE 2. Location street & number: 109 East Washington Street not for publication: N/A city/town: <u>Terra Alta</u> vicinity: N/A state code: WV county: Preston code: 077 zip code: 26764 3. State/Federal Agency Certification As the designated authority under the National Historic Preservation Act, as amended, I hereby certify that this x nomination x request for determination of eligibility meets the documentation standards for registering properties in the National Register of Historic Places and meets the procedural and professional requirements set forth in 36 CFR Part 60. In my opinion, the property <u>x</u> meets <u>does not meet the</u> National Register Criteria. I recommend that this property be considered significant \_\_\_ nationally \_\_\_ statewide \_x locally. See continuation sheet.) Signature of Certifying Official State or Federal agency and bureau Date In my opinion, the property \_\_\_ meets \_\_\_ does not meet the National Register criteria. (\_\_\_ See continuation sheet for additional comments.) Signature of Certifying Official/Title Date State or Federal agency and bureau 4. National Park Service Certification I, hereby certify that this property is: ghature of Keeperan of Action entered in the National Register \_\_\_ See continuation sheet. \_ determined eligible for the National Register See continuation sheet. determined not eligible for the National Register removed from the National Register \_\_\_\_\_

Terra Alta Bank Name of Property	Preston County, WV County and State			
5. Classification				
Ownership of Property: (Check as many boxes as apply)	Category of Property (Check only one box)			
<pre>x private public-local public-State public-Federal</pre>	<pre>x_ building(s) district site structure object</pre>			
Number of Resources within Property (Do not include previously listed res	sources in the count.)			
Contributing Noncontrib	buildings sites structures			
1 0	objects TOTAL			
Register 0  ===================================				
Historic Functions (Enter categories from instructions)	Current Functions			
COMMERCE: Financial- Bank	RECREATION AND CULTURE: Museum			
7. Description				
Architectural Classification: (Enter categories from instructions)				
LATE VICTORIAN: Italianate	Foundation Stone Walls Brick			
	Roof <u>Composition</u>			
	Other Cast Tron			

Narrative Description
(Describe the historic and current condition of the property on one or more continuation sheets.)

8. Statement of Significance
Applicable National Register Criteria (Mark "X" in one or more boxes for the criteria qualifying the property for National Register listing.)
X Property is associated with events that have made a significant contribution to the broad patterns of our history.
B Property is associated with the lives of persons significant in our past.
<u>x</u> C Property embodies the distinctive characteristics of a type, period or method of construction or represents the work of a master, or possesses high artistic values, or represents a significant and distinguishable entity whose components lack individual distinction
D Property has yielded, or is likely to yield, information important in prehistory or history.
Criteria Considerations (Mark "X" in all the boxes that apply.)
Property is: A owned by a religious institution or used for religious purposes.
B removed from its original location.
c a birthplace or grave.
D a cemetery.
E a reconstructed building, object, or structure.
F a commemorative property.
G less than 50 years of age or achieved significance within the past 50 years.
Areas of Significance (Enter categories from instructions) Commerce
Architecture
Period of Significance 1892-1941

Terra Alta Bank	Preston County, WV
Name of Property	County and State
Significant Dates	
1893	
Significant Person	
(Complete if Criterion B is marked above)	
N/A	,
Cultural Affiliation	
N/A	·
Architect/Builder	
Gakes Brothers and Sharp, Contractor	· · · · · · · · · · · · · · · · · · ·
	**************************************
Narrative Statement of Significance	
(Explain the significance of the property of	n one or more continuation
sheets.)	
9. Major Bibliographical References	
Bibliography	
(Cite the books, articles, and other source on one or more continuation sheets.)	s used in preparing this form
·	
Previous documentation on file (NPS):	
_ preliminary determination of individual l	isting (36 CFR 67) has been
requested.	
<pre>_ previously listed in the National Registe _ previously determined eligible by the Nat</pre>	
_ designated a National Historic Landmark	ionai Registei
_ recorded by Historic American Buildings S	
_ recorded by Historic American Engineering	Record #
Primary location of additional data:	
Chata Historia Decomption Office	
<pre>_ State Historic Preservation Office _ Other State agency</pre>	•
_ Federal agency	
_ Local government	:
University	
x Other	
Name of Repository: Preston County Histori	cal Society

Terra Alta Bank Name of Property	Preston County, WV County and State
10. Geographical Data	
Acreage of Property: Less than	
UTM References (Place additional	UTM references on a continuation sheet.)
Terra Alta Quad Map	17 625104 4366923 Zone Easting Northing
Verbal Boundary Description (Describe the boundaries of the	property on a continuation sheet.)
· ·	e selected on a continuation sheet.)
11. Form Prepared By	
Name/Title: Charles A. Thomas,	
. ,	corical Society Date: 26 February 1997
	enue Telephone: 304/789-2316
City or Town: Terra Alta	State: WV Zip: 26764
Additional Documentation	
Submit the following items with	the completed form:
Continuation Sheets	
Maps	

A USGS map (7.5 or 15 minute series) indicating the property's location.

A Sketch map for historic districts and properties having large acreage or numerous resources.

## Photographs

Representative black and white photographs of the property.

## Additional Items

(Check with the SHPO or FPO for any additional items)

	Preston County, WV County and State		
Property Owner			
(Complete this item at the request of SHPO or	FPO.)		
Name: Preston County Historical Society			
Street & Number: 109 E. Washington Street Tel	ephone:		
City or Town: Terra Alta State: WV	ZZip:		

Paperwork Reduction Act Statement: This information is being collected for applications to the National Register of Historic Places to nominate properties for listing or determine eligibility for listing, to list properties, and to amend existing listings. Response to this request is required to obtain a benefit in accordance with the National Historic Preservation Act, as amended (16 U.S.C. 470 et seq.).

Estimated Burden Statement: Public reporting burden for this form is estimated to average 18.1 hours per response including time for reviewing instructions, gathering and maintaining data, and completing and reviewing the form. Direct comments regarding this burden estimate or any aspect of this form to the Chief Administrative Services Division, National Park Service, P.O. Box 37127, Washington, DC 20013-7127; and the Office of Management and Budget, Paperwork Reductions Projects (1024-0018), Washington, DC 20503.

NATIONAL REGISTER OF HISTORIC PLACES CONTINUATION SHEET

Terra	Alta	Bank	<u> </u>	Preston	County,	WV
Section	n nur	ber	7	Page	2	

The Terra Alta Bank building is located downtown, on the corner of East Washington and Latrobe Street. Designed by Gakes Brother and Sharp contractors in 1893, the bank exemplifies the Italianate commercial style with its symmetrical facade and cast iron window surrounds and cornice.

The three story building is six bays wide with a cast iron storefront on the first floor of the main, or south facade. This metal storefront divides the bays with fluted pilasters, small floral decorations, and a bracketed cornice. Below the five windows are panelled bulkheads, with the center left bay being the main entrance. The window to the left of the doorway has a night depository in the lower portion.

The upper stories have 1/1 double-hung windows with stone sills. The metal window surrounds have a keystone, corner blocks along the top, and a lower rosette. There are six bays across the front and four bays on the east side. On the east facade, the grade of the street goes up a hill with the windows decreasing in size on the lower level. These three openings were filled with glass block in the early half of the 20th century, and a doorway has been partially filled with a wood panel.

The roof line of the building has a decorative bracketed cast iron cornice on three sides with corner fluted brackets and a grid-like background. The cornice is broken in two places on the front facade with open brickwork providing ventilation for a portion of the attic. The cornice is also broken on the east and west sides for a metal plate which reads "BANK".

The rear of the building has a doorway under a modern canopy, and there are two windows on the northwest side of the facade. Clearly visible from the rear is the shed roof of the building, the brick parapet wall, and four corbelled chimneys. The west side of the building abuts the neighboring building.

The interior of the building has been modernized over the years, but still contains two bank vaults from 1893, and 1920. The lower level is currently used as exhibit and meeting space by the local historical society. The second floor is used by a commercial business and the third floor has two apartments.

NATIONAL REGISTER OF HISTORIC PLACES CONTINUATION SHEET

Terra Alta Bank		Preston	County,	WV	
Section number	8	Page	2		,

The Terra Alta Bank is significant under Criteria A for its association with Commerce in eastern Preston County. Chartered in 1891 as the second bank in the county, the building was constructed two years later in the downtown commercial area. It was the county's only bank to survive the Great Depression, and was used for 98 years until a new building was constructed. The bank building is also significant under Criteria C for Architecture and was designed by contractors, Gakes Brothers and Sharp.

The first banking institution in Preston County was established in the county seat of Kingwood in 1865, ten miles west of Terra Alta. By the early 1890s there was a need for a bank in the eastern part of the county; since the Baltimore and Ohio Railroad was providing a constant source of activity in Terra Alta. At the time of the bank's charter, the town's population stood at 500 residents, the streets remained unpaved, and oil lamps were used as streetlights. The business owners and community leaders were instrumental in the Terra Alta Bank being chartered on October 21, 1891. A Board of Directors was elected at the first stockholders meeting held on November 13, 1891. The bank opened the following May and first operated out of a small building for a little over a year.

Within a month of its charter, the board approved purchase of property with the express goal of constructing a new bank building. Fogle Drug Store property was purchased from William H. Glover and his wife Mary in November 1891 for \$1,150. Glover, a charter member of the bank and a future president of the institution, had bought the site from R. Bruce Fogle in May 1885 for \$400. The drug store was moved from its location on the corner to the adjoining lot to the west of the property and continued operation as a rental property of the bank. A stone foundation was erected for the new bank and contractors Gakes Brothers and Sharp received a contract for a three-story brick building to measure 37 x The new Terra Alta Bank, fashioned in the Italianate commercial 42 feet. style, opened in October 1893. The first floor was originally divided internally into two business spaces, with the bank on the corner, and a plumbing store on the other side. The third floor was used as an Odd Fellows Hall until the group disbanded sometime before the 1940s.

The facade of the bank is an elaborate Italianate design with a six bay storefront with bulkheads, dividing pilaster bays and cornice. The window surrounds have a keystone, decorative corner blocks, and a second lower block with decorative flower. The roof cornice is broken in the front with open brickwork for the small attic space, and broken again on two sides for a plate reading "Bank." The plate assists in locating the building in the downtown business section, and is visible from State Route 7.

The interior was laid out with commercial space on the first floor, and offices on the second floor and third floors. The three-story building is one of the largest structures in town and retains its original facade. In the 1920s the banking rooms were enlarged and new vaults and safes were installed in order to handle the growing volume of business.

The bank continued to grow over the years, remaining a leading bank

NATIONAL REGISTER OF HISTORIC PLACES CONTINUATION SHEET

Terra	Alta	Bank	•	Preston	County,	WV
Sectio	n nun	ber	8	Page	3	

in Terra Alta, and the eastern part of Preston County. A second town bank, First National, was established in 1904 but did not survive the depression.

The Great Depression of the 1930s affected Preston County just as it did the rest of the nation, with businesses closing and the loss of personal savings. However, the Terra Alta Bank remained a community fixture. It operated from December 5, 1931 to January 16, 1936 under Depositors' Agreements and State Banking Commission restrictions, and received a guarantee from the (Temporary) Federal Deposit Insurance Corporation for deposits up to \$5,000 in October 1933. With these two safeguards, the bank was able to keep its doors open during the Depression, the only bank in Preston County to remain solvent. With the advent of World War II in 1941, the dark days of the depression ended as war production began to stir the economy.

During the following decades the bank continued to serve the community. As the Terra Alta Bank began approaching its century mark, bank officials realized that operations had outgrown the facility. A new modern bank was constructed on State Route 7, and opened June 24, 1991. In June of 1993, the bank building was sold to the Preston County Historical Society, Inc. for the sum of ten dollars. The society also received the adjoining building, or former drug store, which had been altered over the years for several commercial uses. This former rental space was taken over by the bank in the 1970s for additional offices. The property behind the bank that had provided parking and a banking drive-thru was given to the Town of Terra Alta.

The Terra Alta Bank provided banking facilities in Terra Alta for almost one hundred years, aiding local citizens and commercial enterprises. The bank withstood the early commercial growth of the town and the years of the Great Depression. The design of the cast iron Italianate commercial front is finely detailed and one of the few intact storefronts in the downtown business section of Terra Alta.

NATIONAL REGISTER OF HISTORIC PLACES CONTINUATION SHEET

Terra Alta Bank		Presto	on County, WV	_	
Section number	9	_Page _	1	•	

#### BIBLIOGRAPHY:

- Preston County Court Records, Kingwood, West Virginia. DEED BOOK 56.
  Recorded Deed of R.B. Fogle to W.H. Glover, May 1, 1885, p. 56.
- Preston County Court Records, Kingwood, West Virginia. DEED BOOK 84.
  Recorded Deed of W.H. Glover to Terra Alta Bank, November 10, 1891, p. 430.
- Preston County Court Records, Kingwood, West Virginia. DEED BOOK 573.
  Recorded Deed and Plat Map of Terra Alta Bank to Preston County
  Historical Society, June 28, 1993, p. 402-404.
- Thomas, Charles A., THE TERRA ALTA BANK A CENTURY OF SERVICE 1891-1991.

  Booklet. Terra Alta, WV: Pioneer Press, 1991.

## Unpublished Archival Material, Preston County Historical Society:

- "Purchase Order for Bank Vault," Herring-Hall-Marvin Company, Philadelphia, PA, June 8, 1893.
- "Safe with Time Lock," Hall's Safe and Lock Company, Cincinnati, Ohio, December 30, 1891.
- "Statement of Condition," Terra Alta Bank, Terra Alta, WV., October 31,
- "Purchase Order for Ideal Alarm System," Cannon ball Alarm Company, Minneapolis, Minnesota, February 8, 1921.

# NATIONAL REGISTER OF HISTORIC PLACES CONTINUATION SHEET

Terra Alta Bank	Presto	n County,	. WV	
Section number 10	_Page _	1		
				· · · · · · · · · · · · · · · · · · ·

#### VERBAL BOUNDARY DESCRIPTION:

Beginning at point found on the northeastern right-of-way limits of Washington Street and the intersection of the west side of Latrobe Street; thence N. 40<sup>0</sup> 52' 33" W. 37 feet west along the north side of Washington Street to a point where it adjoins the neighboring wood building; thence with the edge of the building roughly 58.27' north to the rear property line bordering Parcel B; thence with said Parcel B, S. 37<sup>0</sup> 17' 41" E. 37 feet to a tack, set in a lead plug on the northern right-of-way limits of Latrobe Street; thence with said limits of Latrobe Street S. 51<sup>0</sup> 21' 10" W. 58.27 feet to the point of beginning.

#### BOUNDARY JUSTIFICATION:

The above described boundaries are a portion of Parcel A recorded as lot 5-147 in the Land Books of Preston County and surveyed by Surveyor and Associates, Inc., Kingwood, WV on May 12, 1993. A map of said lot can be found in Deed Book 573, page 404 in the office of the Clerk of the County Commission of Preston County, West Virginia.

### NATIONAL REGISTER OF HISTORIC PLACES CONTINUATION SHEET

Terra Alta Bank Preston County, WV \_\_\_\_\_Page \_\_\_\_\_1\_ Section number PHOTO

Name:

Terra Alta Bank

Address: 109 East Washington Street
City: Terra Alta, West Virginia
County: Preston County

Photographer: Charles A. Thomas

Date:

January 1997

Negatives: Preston County Historical Society, Terra Alta

Photo 1 of 7:

South and East Facade

Camera looking Northwest

Photo 2 of 7:

Entrance on South Facade

Camera looking Northwest

Photo 3 of 7:

South Facade

Camera looking Northeast

Photo 4 of 7:

Cornice and Upper Windows of East Facade

Camera looking West

Photo 5 of 7:

Storefront Details Camera looking North

Photo 6 of 7: East and North (Rear) Facade

Camera looking Southwest

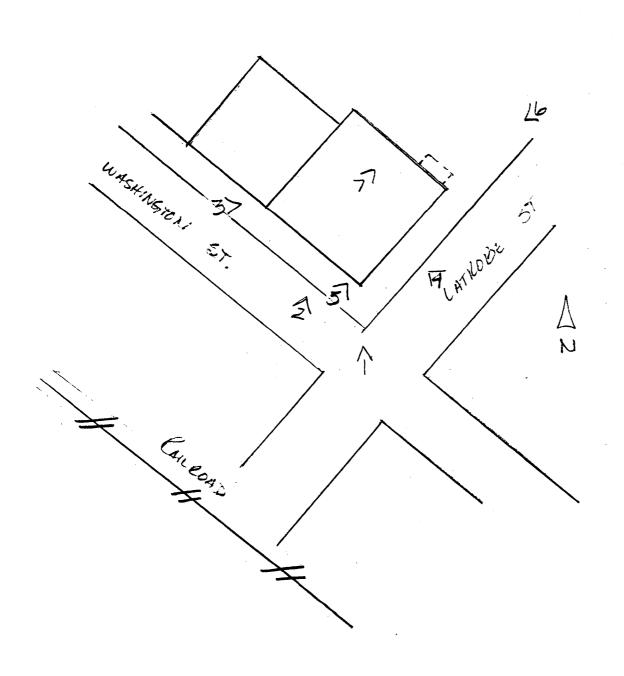
Photo 7 of 7:

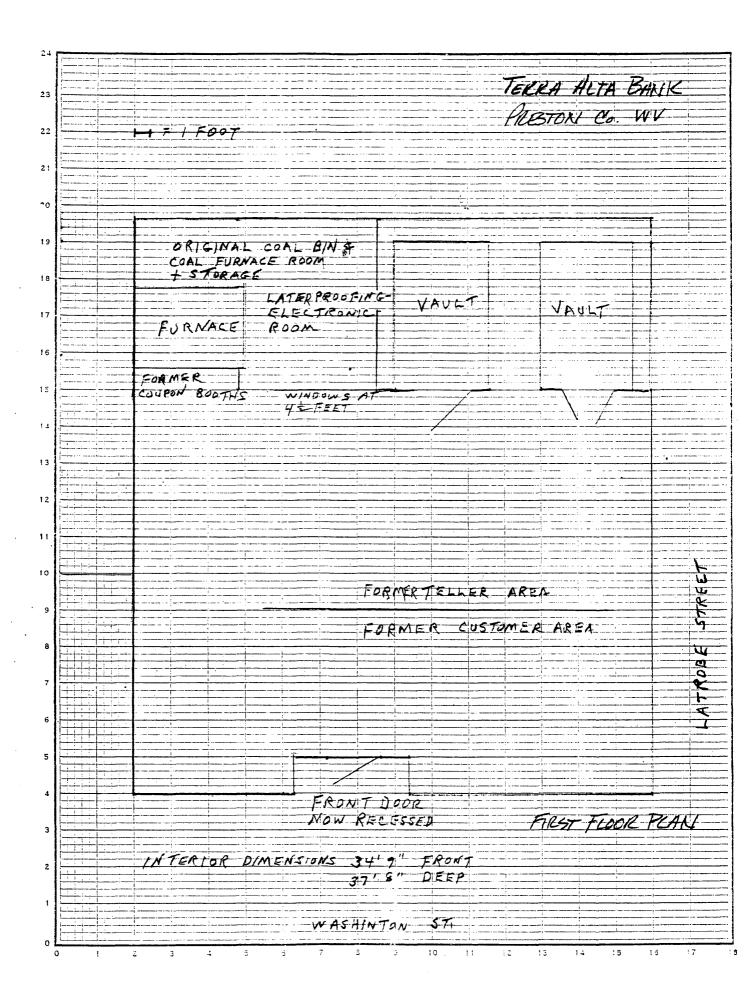
Interior Vault "The Mosler Safe Co.,"

Camera looking North

Terra Alta Bank Preston County West Virginia

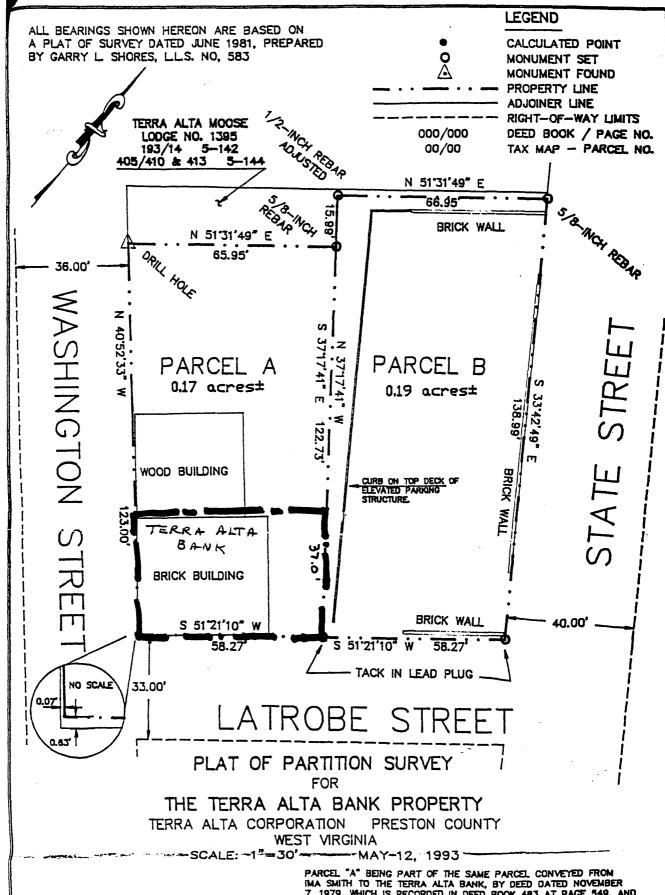
Photo Map





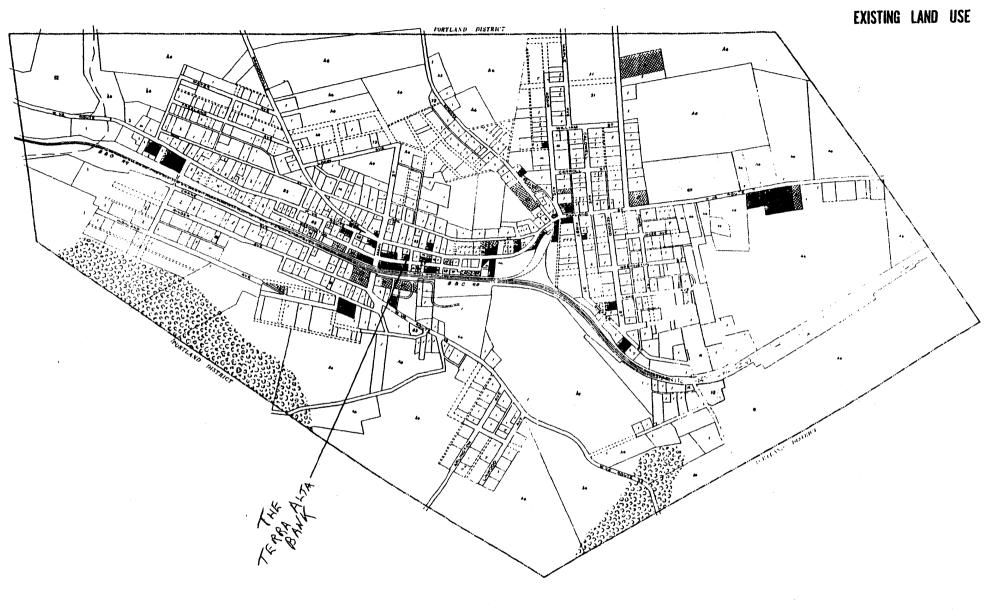
EWE KINGWOOD, WV OAKLAND, MD -> E 10 MILES ROUTE 7 (E. STATE /VE.) TERRA ALTA BANK 1.1.2  $\mathcal{C}$ CO TERRA ALTA TERRA ACTA CITY HALL PUBLIC

BEO OHIO RAILROAD TRACKS



SURVEYED DURING MAY 1993 BY SURVEYOR AND ASSOCIATES, INC. KINGWOOD PLAZA — SUITE 419 425 EAST MAIN STREET KINGWOOD, WEST VIRGINIA 26537 PARCEL "A" BEING PART OF THE SAME PARCEL CONVEYED FROM IMA SMITH TO THE TERRA ALTA BANK, BY DEED DATED NOVEMBER 7, 1979, WHICH IS RECORDED IN DEED BOOK 483 AT PAGE 549, AND BEING ALL OF THE SAME PARCEL OF LAND CONVEYED FROM WILLIAM H. AND MARY K. GLOVER TO TERRA ALTA BANK BY DEED DATED NOVEMBER 10, 1891, WHICH IS RECORDED IN DEED BOOK 84 AT PAGE 430; ALSO, BEING PART OF PARCEL 145 AND ALL OF PARCEL 147 AS SHOWN ON SHEET 5 OF THE TERRA ALTA CORPORATION TAX MAP.

PARCEL "8" BEING PART OF THE SAME PARCELS CONVEYED FROM IMA SMITH TO THE TERRA ALTA BANK, BY DEED DATED NOVEMBER 7, 1979, WHICH IS RECORDED IN DEED BOOK 483 AT PAGE 549, AND ALL OF THE SAME PARCEL OF LAND CONVEYED FROM FRANK ZELLER TO TERRA ALTA BANK BY DEED DATED JUNE 14, 1961 AND RECORDED IN



RESDENTIAL ACTIVITY

I ONE-FAMILY

2 TWO FAMILY

H MULT-FAMILY

1 MOBILE HOMES

COMMERCIAL ACTIVITY 31 CBD 2 NEIGHBORHOOD

33 HIGHWAY OR AUTO 2 4 INDUSTRIAL PRODUCTION ACTIVITY

74 SAFETY

1888 INDUSTRIAL STORAGE ACTIVITY | GENERAL COMMUNITY SERVICE SI WAREHOUSING B WHOLESALING

52 OPEN STORAGE AG AGRICULTURAL

PUBLIC SERVICE 71 TRANSPORTATION

72 TRANSMISSION 73 SANITATION

91 RECREATION 92 CEMETERIES VACANT 45 WOODLANDS DOTHER

OPEN SPACE

BI ADMINISTRATIVE

RE HEALTH & WELFARE

83 SOCIAL & CULTURAL

TERRA ALTA PRESTON COUNTY, WEST VIRGINIA

QF+1:2,400

CONSULTANTS, CANDEUS, PLEISSIG AND ASSOCIATES 1988