	·	PH0369	60)	· ·			
Form 10-306 (Oct. 1972)		TES DEPARTME	NT OF THE INTER	NOR	STATE: Oklahom	a	
NA	TIONAL REG		TORIC PLACE	S	COUNTY: Comanch	e	
		Y - NOMINAT			FOR NPS L		
	FOR FEDERAL PROPERTIES (Type all entries - complete applicable sectio				ENTRY DATE		
	lype all entries	s - complete app	licable sections,		<u>JAN :</u>	3 0 1978	
NAME	)						
		r Field,	U.S. Army				
AND/OR HISTO	DR+G+						
LOCATION							
STREET AND		Norf Fa	of Post	F S S S	í		
CITY OR TOWN	4:		OI IOSC		DNAL DISTRICT:		··· .
Fort Si	11 J	ano ton	wie		m Steed, 4t	·····	
state: Oklahom	a	•	CODE 40	COUNTY:	anche	31	
CLASSIFICATI	ON		I	_ <b>_</b>			
	GORY k One)		OWNERSHIP		STATUS	ACCESSIBL TO THE PUB	
District	Building	Public	Public Acquis	ition:	Cccupied	✓ Yes:	
Site	Structure	Private	in Pro		Unoccupied	Restricted	
ОР	<b>e</b> ci	Both	L_ Deing	Considered	Preservation wa	ork 🔲 Unrestricte	90
PRESENT USE	(Check One or I	l More as Appropria	 te)	······································			
Agri cultura	I 🗌 G	overnment	Park		] Transportation	Comments	
Commercial	· · ·	dustrial	Private Resid	ence 🗌	] Other (Specify)		
Educationa		ilitary useum	C Religious	_			
AGENCY			<u> </u>				
U. S. A	rmy		· . •			•	
	ADQUARTERS:				AND NUMBER:		-
		ld Artill	ery Center				
Fort Si			心、引用于 下	STATE:	klahoma		4.
LOCATION OF				I		I	
	, REGISTRY OF		ngineerin	ζ.			
STREET AND	NUMBER:	- 1 : 20 20					1
LYON DA		ad, HŲ US	Army Fie.	STATE:	lery Center	CODE	-
Fort Si					lahoma	40	+
REPRESENTA		TING SURVEYS					2
					14111	5	
DATE OF SUR		السينية 	Federal	] State	County	Lecol	-
BEFORTORY	FOR SURVEY R	LUCRU3:			IN ITECEIV	的创	
STREET AND	NUMBER:				AUG 20	5 1974	1
CITY OR TOW	N:			STATE:	NATIO		┥
					REGISTE	R AT	1
L							

SEEINSTRUCTIONS

ESCRIPTION					
			(Check One)		
CONDITION	K Excellent	Good Fo	ir Deteriorated	Check One)	Unexposed
	Alte	, ,	d l		ginal Site
DESCRIBE THE F		GINAL (if known) PHYS			
original 1915, was in subseq	st between portion of expanded uent years	n Highway 27 f the field and surface s. Present	Located at t 7 and Fort S was first us d in 1917, a condition, e Field Artil	ill Bouleva ed by aircr nd further xcellent.	rd. The aft in expanded Present
			al Register the main pa		
			RECEIVE AUG 261 NATIONA REGISTE	1 /24	
	i.				

Pre-Columbian	16th Century	18th Century	🔀 20th Century
15th Century	17th Century	19th Century	
SPECIFIC DATE(S) (If Applicable	and Known)	1	
AREAS OF SIGNIFICANCE (Chec	k One or More as Appropriate	»)	
Aboriginal	Education	🛄 Political	Urban Planning
🛄 Prehistoric	Engineering	🔲 Religion/Phi-	Other (Specify)
🔀 Historic	Industry 11 be	losophy	
Agri culture	☐ Invention	Science	
Architecture	Lands cape	Sculpture	
C Art	Architecture	🔲 Social/Human-	
Commerce	Literature	itarian	
Communications	Military	Theater	
Conservation	Music	Transportation	5. A.

In 1915 served as flying field and first tactical station for the first air unit in the US Service, the 1st Aero Squadron. While here the first aerial mosaic was made, the first squadron cross-country flight was made, and the first experiments in airplane observation of artillery fire conducted. Two flying schools were active here in World War I, and the field continued in use by the Air Service until 1942, when Army Aviation was established here. On 28 Jul 15, the first air unit in the U. S. military service, the First Aero Squadron, arrived at Fort Sill to conduct experiments in the aerial observation of artillery fire. The squadron was commanded by 1LT (later MG) Benjamin D. Foulois, who subsequently became Chief of the Air Corps. This post was the first tactical station for this unit. While here the squadron made the first aerial mosaic, using a Brock automatic camera. The pioneer aerial photographic work done at this time resulted in the redesigning of the Brock camera and further development of aerial cameras. The first squadron cross-country flight of the fledgling Air Service began here on 19 Nov when six Curtiss Jennies of the First Aero Squadron took off for Ft Sam Houston, TX, a distance of 439 miles. On 15 Mar1916, while still assigned to Ft Sill, this squadron became the first U.S. Tactical air unit in the field when it began operations with GEN Pershing's expedition into Mexico.

S

INSTRUCTION

ш

ш

S

Construction of Henry Post Army Airfield was begun at Ft Sill on 8 Aug 17, on the plateau where the Kiowa chief Big Tree had tried to steal GEN Grierson's cavalry horses in 1870. The same site had been used as a flying field by the First Aero Squadron in 1915. The field was named in memory of LT Henry B Post, 25th Infantry, a pioneer military aviator who had been killed in an airplane accident near San Diego in 1914 while attempting an altitude record. The Third Aero Squadron arrived at Post Field for station on 17 Aug 17 and was followed by several others.

The School for Aerial Observers, employing both balloons and fixed-wing craft, was established at Post Field in January 1918 and trained hundreds of observers before the end of the war. In 1918 also the Air Service Flying School was established here, employing several aero squadrons.

In 1921 more miles were flown by aviators based at Post Field, Ft Sill, than at any other field in the U.S., it was estimated. A total of 1,672,000 man miles were flown by Post field fliers, equal to 67 times around the world. On 6 Jun 42 the War Dept established Army Aviation at Ft Sill, concurrently with adoption of organic short-range air observation for Field Artillery. The Dept of Air Training took over Air Corps facilities at Post Field and Ft Sill became the training center for the Army's "spotter" pilots. On 9 Nov 42 Army Aviation entered combat when an L-4 (Piper Cub) flew from the USS <u>Ranger</u> during the invasion of North Africa.

		•		'				
9. MAJOR BIBLIOGRAPHICAL REFERENCES								
<ol> <li>Lawton Constitution-Press, Squadron at Fort Sill.</li> <li>Post records on file at For</li> <li>Goldberg, Ed. <u>A History of</u></li> </ol>	t Sill	Museum.		r Force	<b>,</b> 1907-1			
0. GEOGRAPHICAL DATA								
LATITUDE AND LONGITUDE COORDINATE DEFINING A RECTANGLE LOCATING THE PROP			NING THE	CENTER	TUDE COOR	PROPERTY		
				R OF LESS THAN TEN ACRES				
Degrees Minutes Seconds         Degrees Minute           NW         34°         38°         47.915         98°         23°           NE         34°         38°         47.915         98°         23°	s Seconds 47.16 42.16	4 °	Minutes ,		Degrees A	Ainutes Seconds		
SW 34 ° 38 25.803 98 ° 23 °	42.167				dated	7-8-77		
APPROXIMATE ACREAGE OF NOMINATED PROP	ERTY:	10 acte	8 (200	attach	ed sketc			
LIST ALL STATES AND COUNTIES FOR PROPER			TATE OR			· · · · · · · · · · · · · · · · · · ·		
STATE:	CODE	COUNTY:	- AN	<u>141/13</u>		CODE		
STATE:	CODE	COUNTY:	67	RECEIVED		CODE		
STATE:	CODE	COUNTY		WG 26	1974	CODE		
STATE:	CODE	COUNTY	A RE	SISTER		CODE		
II. FORM PREPARED BY		1	Ń	- " LIY	<u> </u>	I		
NAME AND TITLE:			1	1001	DATE: 23 Ap	<b>7</b> 4		
Mr. Gillett Griswold				<u></u>	20 11			
US Army Field Artillery & Fort	Sill N	luseum						
STREET AND NUMBER:					PHONE			
HQ US Army Field Artillery Cen	ter	T			351-5	123		
Fort Sill	STATE Oklah	oma			CODE			
2. CERTIFICATION OF NOMINATION	NATIONAL REGISTER VERIFICATION							
State Liaison Officer recommendation:	u	41 /-	certify th Register	-	operty is inc	luded in the		
In compliance with Executive Order 11593, I he nominate this property to the National Register ing that the State Liaison Officer has been allo days in which to present the nomination to the view Board and to evaluate its significance. T mended level of significance is National Local Federal Representative Signature De	r, certify- owed 90 State Re- he recom-	Date	l	THE NAT	IONAL RE	TS TS		
			Heeper	of The No.	initia Thigh and			

SEE INSTRUCTIONS

T

### UNITED STATES DEPARTMENT OF THE INTERIOR NATIONAL PARK SERVICE

# NATIONAL REGISTER OF HISTORIC PLACES INVENTORY -- NOMINATION FORM

Henry Post Air Field, Fort Sill, OK

CONTINUATION SHEET ITEM NUMBER 7

## 7 PAGE 1

#### Description.

The ten acres being nominated is the ground from which most successful flights flew between 1915 and 1917. Because of the direction of the prevailing winds and the type of aircraft, the airstrip had to be a minimum of 417 feet by 1040 feet in a north-south direction. In 1917, the southern boundary of Fort Sill was extended south about one-quarter of a mile to permit the expansion of the air field. Today the Henry Post Air Field encompasses 550 acres. The present paved airstrips are west of the nominated area where it was possible to construct a longer runway. Because of this relocation, the nominated area has experienced little change since its inception and early use.

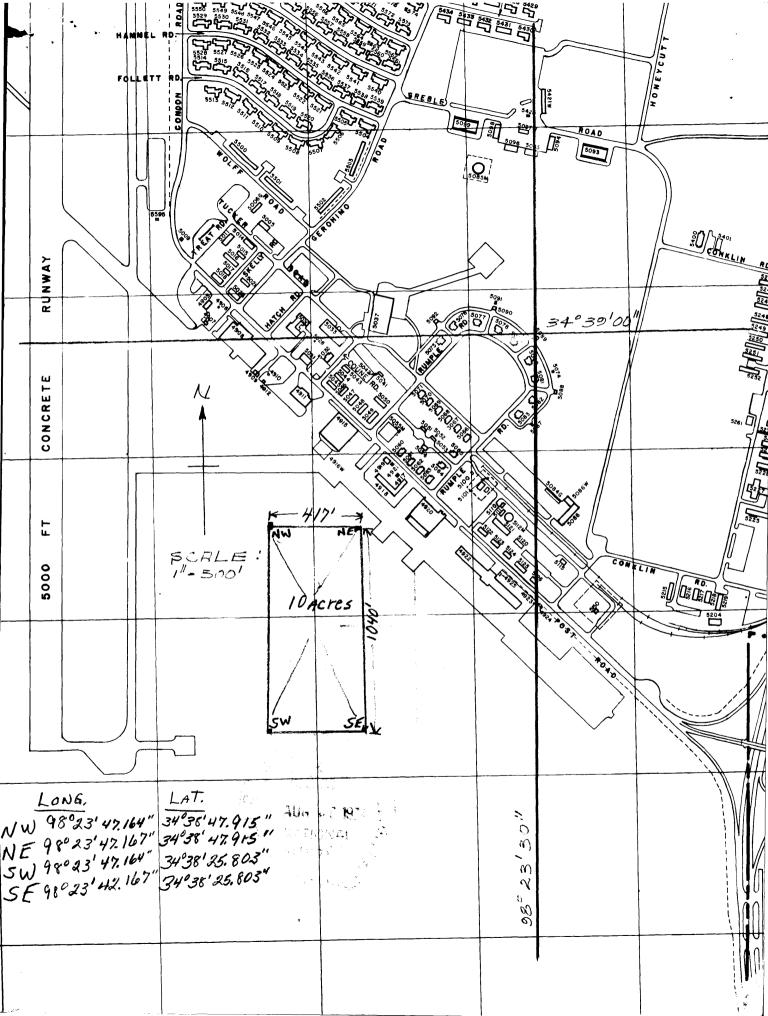
The World War I (1917) hangar has been demolished. It had been raised up several feet and most of the original materials replaced. It was in an advanced stage of deterioration and would have cost an estimated \$50,000 to renovate. Such a renovation would be a reconstruction rather than preservation of original. Therefore, this building was considered unsuitable for preservation or inclusion in this nomination. The metal balloon hangar (1934) is not of sufficient age for nomination. It is located two blocks away from the original air field, with modern buildings between. When it achieves sufficient age, it may be considered for nomination as a separate and distinct structure.

Geographical Data.

UTM References

22.0 D-A Zone 14 Easting 555250 Northing 3833800 A-B Zone 14 Easting 555400 Northing 3833800 C Zone 14 Easting 555250 Northing 3833400

**B** D Zone 14 Easting 555440 Northing 3833400

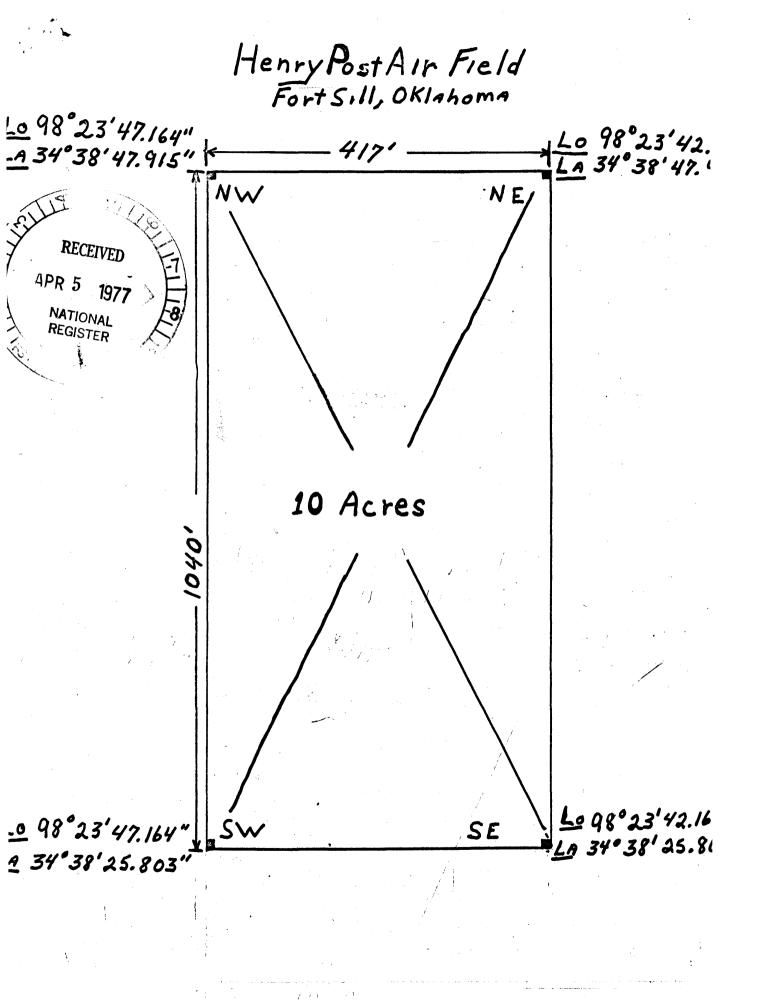


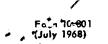
Henry Post Air Field Fort Sill, Comanche County, Oklahoma .

.

US Army Map Field Artillery Center 1 Sept. 1971 scale 1"=500'

٠





## UNITED STATES DEPARTMENT OF THE INTERIOR NATIONAL PARK SERVICE

.

.

## NATIONAL REGISTER OF HISTORIC PLACES

### PROPERTY MAP FORM

(Type all entries - attach to or enclose with map)

COMMON	AND/OR HISTORIC	NUMERIC CODE (Assigned by NPS)
Henry Post Air Field		JAN 3 0 19 <b>78</b>
2. LOCATION		
STATE	COUNTY	TOWN
Oklahoma	Comanche	Fort Sill

Henry Post Air Field

3. MAP REFERENCE		
SOURCE US Army Map Field Artillery Contor and Fort Sill	DATE	SCALE
Center and Fort Sill Director of Facilities Engine	ering 1 Sep 71	1" = 500'
REQUIREMENTS: PROPERTY BOUNDARIES, Y	WHERE REQUIRED, AND NORTH ARF	RECEIVEU AUG 26 1974 NATIONAL EST IIIT TON NATIONAL