


Form No. 10-301a (Pev. 10-7:+)

> UNITED STATES DEPARTMENT OF THE INTERIOR NATIONAL PARK SERVICE

NATIONAL REGISTER OF HISTORIC PLACES PROPERTY PHOTOGRAPH FORM



SEE INSTRUCTIONS IN HOW TO COMPLETE NATIONAL REGISTER FORMS TYPE ALL ENTRIES ENCLOSE WITH PHOTOGRAPH

1	NAME				
	HISTORIC Bailly , AND/OR COMMON	, Joseph, Homestead and Cemete	ery		
2	LOCATION CITY, TOWN Port		i.w.) county Porter	state Indiana	
3	PHOTO RE	FERENCE			
	PHOTO CREDIT	Fay L. Hendry	DATE OF PHOTO 197	6	
	NEGATIVE FILED AT	State Historic Preservation Office, Dept. of Natural Resources, Indianapolis, Indiana			
4	IDENTIFIC	ATION			

DESCRIBE VIEW, DIRECTION, ETC. IF DISTRICT, GIVE BUILDING NAME & STREET

рното NO 1

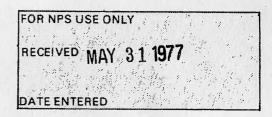
View of Bailly Homestead structures, looking south. From left to right: Twostory structure, chapel, two-story brick, main house, storehouse(far right, covered by foliage).



Form No. 10-301a (Pev. 10-7.)

> UNITED STATES DEPARTMENT OF THE INTERIOR NATIONAL PARK SERVICE

NATIONAL REGISTER OF HISTORIC PLACES PROPERTY PHOTOGRAPH FORM



1	NAME				
1	HISTORIC			**	
	4	Bailly, Joseph, H	omestead and Cemete	ry	
	AND/OR COMMON				
2	LOCATIO	N			
	CITY, TOWN	Porter	<u>X</u> VICINITY OF (5 mi. v	v.) _{county} Porter	STATE Indiana
3	PHOTO R.	EFERENCE			
100	PHOTO CREDIT	Fay L. Hendry		DATE OF PHOTO	1976
	NEGATIVE FILED AT				
4	IDENTIFI	CATION			
	DESCRIBE VIEW, DIRECTION, ETC. IF DISTRICT, GIVE BUI		VE BUILDING NAME & STREET		ΡΗΟΤΟ ΝΟ
	Main Hou	use, front view, v	vest side.		2



Form No. 10-301a (Pèy. 10-7')

> UNITED STATES DEPARTMENT OF THE INTERIOR NATIONAL PARK SERVICE

NATIONAL REGISTER OF HISTORIC PLACES PROPERTY PHOTOGRAPH FORM

FOR NPS USE ONLY		1		
RECEIVED	31	1977	·	• • •
DATE ENTERED				

1 NAM	E	
HISTORIC	Bailly, Joseph, Homestead and Cemetery	
AND/OR C	IMMON	· · · · ·
2 LOCA	TION	
CITY, TOW	Porter <u>X_vicinity of</u> (5 mi. w.) county Porter	state Indiana
3 PHOT	TO REFERENCE	
PHOTO CR	DIT Fay L. Hendry DATE OF PHOTO	1976
NEGATIVE	ILED A State Historic Preservation Office, Dept. of Natural Re Indianapolis, Indiana	sources,
4. IDEN	TIFICATION	
DESCRIBE	VIEW, DIRECTION, ETC. IF DISTRICT, GIVE BUILDING NAME & STREET	ΡΗΟΤΟ ΝΟ
Main	House, rear view, south side.	3




Form No. 10-301a (Pev. 10-7.)

> UNITED STATES DEPARTMENT OF THE INTERIOR NATIONAL PARK SERVICE

NATIONAL REGISTER OF HISTORIC PLACES PROPERTY PHOTOGRAPH FORM

FOR NPS USE ONLY		
RECEIVEDMAY 31	1977	
		44 15
DATE ENTERED		


1	NAME HISTORIC Bailly, Joseph, Homestead and Cemetery AND/OR COMMON	
2	LOCATION CITY, TOWN Porter <u>×</u> VICINITY OF (5 mi. w.) _{COUNTY} Porter	_{state} Indiana
3	PHOTO REFERENCE PHOTO CREDIT Fay L. Hendry DATE OF PHOTO 1976 NEGATIVE FILED AT State Historic Preservation Office, Dept. of Natural Reso Indianapolis, Indiana	
4	IDENTIFICATION DESCRIBE VIEW, DIRECTION, ETC. IF DISTRICT. GIVE BUILDING NAME & STREET Two-story brick house, front view, west side.	рното no 4



Form No. 10-301a (Pev. 10-7.)

> UNITED STATES DEPARTMENT OF THE INTERIOR NATIONAL PARK SERVICE

NATIONAL REGISTER OF HISTORIC PLACES PROPERTY PHOTOGRAPH FORM



SEE INSTRUCTIONS IN HOW TO COMPLETE NATIONAL REGISTER FORMS TYPE ALL ENTRIES ENCLOSE WITH PHOTOGRAPH

NAME

HISTORIC

Bailly, Joseph, Homestead and Cemetery

AND/OR COMMON



LOCATION -

CITY. TOWN Porter X_VICINITY OF (5 mi. w.) COUNTY Porter STATE Indiana

3 PHOTO REFERENCE

PHOTO CREDIT Fay L. Hendry DATE OF PHOTO 1976


NEGATIVE FILED AT State Historic Preservation Office, Dept. of Natural Resources, Indianapolis, Indiana

IDENTIFICATION

DESCRIBE VIEW, DIRECTION, ETC. IF DISTRICT, GIVE BUILDING NAME & STREET

Chapel, side view, south side.


PHOTO NO



Form No. 10-301a (Rev. 10-7.)

C. UNITED STATES DEPARTMENT OF THE INTERIOR NATIONAL PARK SERVICE

NATIONAL REGISTER OF HISTORIC PLACES PROPERTY PHOTOGRAPH FORM




1	NAME	
	HISTORIC Bailly, Joseph, Homestead and Cemetery	
	AND/OR COMMON	
2	LOCATION CITY, TOWN Porter <u>× VICINITY OF</u> (5 mi. w.) COUNTY Port	er _{state} Indiana
-	CITY, TOWN POILER X VICINITY OF (5 III . W.) COUNTY POIL	STATE
3	PHOTO REFERENCEPHOTO CREDITFay L. HendryDATE OF PHOTO	1976
	NEGATIVE FILED AT State Historic Preservation Office, Dept. of Natura Indianapolis, Indiana	l Resources,
4	IDENTIFICATION	
	DESCRIBE VIEW, DIRECTION, ETC. IF DISTRICT, GIVE BUILDING NAME & STREET	PHOTO NO
	Storehouse, front view, east side.	7



Form No. 10-301a (Pev. 10-7:+)

UNITED STATES DEPARTMENT OF THE INTERIOR NATIONAL PARK SERVICE

NATIONAL REGISTER OF HISTORIC PLACES PROPERTY PHOTOGRAPH FORM



SEE INSTRUCTIONS IN HOW TO COMPLETE NATIONAL REGISTER FORMS TYPE ALL ENTRIES ENCLOSE WITH PHOTOGRAPH

1 NAME

HISTORIC Bailly, Joseph, Homestead and Cemetery

AND/OR COMMON

2	LOCATIC	DN Porter	<u>x_vicinity of</u> (5 mi. w.)	COUNTY Porter	state I	ndiana
3	РНОТО В	REFERENCE				1
See. 1	PHOTO CREDIT	Fay L. Hendry		DATE OF PHOTO	1976	
	NEGATIVE FILED A	Jose State Historic Indianapolis,	Preservation Office, D Indiana	ept. of Natural	Resources,	
4	IDENTIF	ICATION		3		
	DESCRIBE VIEW, D	DIRECTION, ETC. IF DISTRICT	, GIVE BUILDING NAME & STREET		ΡΗΟΤΟ ΝΟ	
	Cemetery	, south end.				8