


Form No. 10-301a (Pev. 10-7'+)

> UNITED STATES DEPARTMENT OF THE INTERIOR NATIONAL PARK SERVICE

NATIONAL REGISTER OF HISTORIC PLACES PROPERTY PHOTOGRAPH FORM



SEE INSTRUCTIONS IN HOW TO COMPLETE NATIONAL REGISTER FORMS TYPE ALL ENTRIES ENCLOSE WITH PHOTOGRAPH

1 NAME

HISTORIC LeVert Historic District

AND/OR COMMON

3 PHOTO REFERENCE PHOTO CREDIT David J. Kaminsky DATE OF PHOTO August 13, 197 NEGATIVE FILED AT Department of Natural Resources		STATE Georgia	COUNTY	Talbot	VICINITY OF	N lbotton	LOCATION CITY, TOWN Tal	2
NEGATIVE FILED AT Department of Natural Resources	1	August 13, 1974	DATE OF PHOTO		nsky			3
IDENTIFICATION				rces	of Natural Resour	-		


DESCRIBE VIEW, DIRECTION, ETC. IF DISTRICT. GIVE BUILDING NAME & STREET Methodist Church, College Ave., building facing east. PHOTO NO



Form No. 10-301a (Pev. 10-7.)

> UNITED STATES DEPARTMENT OF THE INTERIOR NATIONAL PARK SERVICE

NATIONAL REGISTER OF HISTORIC PLACES PROPERTY PHOTOGRAPH FORM



SEE INSTRUCTIONS IN HOW TO COMPLETE NATIONAL REGISTER FORMS TYPE ALL ENTRIES ENCLOSE WITH PHOTOGRAPH

13	N	A	M	E
----	---	---	---	---

HISTORIC

LeVert Historic District

AND/OR COMMON


LOCATION	-dir			
CITY, TOWN Talbotton	VICINITY OF	COUNTY Talbot	Georgia	STATE
PHOTO REFERENCE PHOTO CREDIT David Kaminsky		DATE OF PI	, August	t 13, 1974
PHOTO CREDIT David Kaminsky NEGATIVE FILED AT Department of Nat	ural Resources			
IDENTIFICATION		<u> </u>	1	
DESCRIBE VIEW, DIRECTION, ETC. IF DISTRICT, GIVE	BUILDING NAME & STRE	ET		PHOTO NO
Parsonage Methodist Church,	College Avenu	e, house facing	east	



Form No. 10-301a (Pev. 10-7'+)

> UNITED STATES DEPARTMENT OF THE INTERIOR NATIONAL PARK SERVICE

NATIONAL REGISTER OF HISTORIC PLACES PROPERTY PHOTOGRAPH FORM



SEE INSTRUCTIONS IN HOW TO COMPLETE NATIONAL REGISTER FORMS TYPE ALL ENTRIES ENCLOSE WITH PHOTOGRAPH

1	NAME
	HISTORIC

LeVert Historic District

AND/OR COMMON

2 LOCAT	TION Talbotton	VICINITY OF	Talbot	COUNTY	Georgia _{STATE}
3 PHOTO	DREFERENCE David J. Kami			DATE OF PHOTO) August 13, 1974
NEGATIVE FIL		of Natural Resou	rces		
4 IDENT	IFICATION				

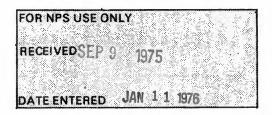
DESCRIBE VIEW, DIRECTION, ETC. IF DISTRICT, GIVE BUILDING NAME & STREET PHOTO NO Straus-LeVert Memorial Hall, College Avenue, building facing east.



Form No. 10-301a (Pev. 10-7'+)

UNITED STATES DEPARTMENT OF THE INTERIOR NATIONAL PARK SERVICE

NATIONAL REGISTER OF HISTORIC PLACES PROPERTY PHOTOGRAPH FORM



SEE INSTRUCTIONS IN HOW TO COMPLETE NATIONAL REGISTER FORMS TYPE ALL ENTRIES ENCLOSE WITH PHOTOGRAPH


NAME					
HISTORIC	LeVert Historic	District			
AND/OR COMM	ION			····· ,	
LOCAT	ION -				<u></u>
CITY, TOWN	Talbotton	VICINITY	OF Talbot	COUNTY	Georgia STATE
РНОТО	REFERENCE				
PHOTO CREDIT	David J. Kaminsk	чy		DATE OF PHOT	0 August 13, 1975
NEGATIVE FILE	DAT Department o	of Natural F	Resources		
IDENTI	FICATION	· · · · · · · · · · · · · · · · · · ·	ی. اور 1		
				· · · · ·	ΡΗΟΤΟ ΝΟ
		l; College	Avenue, buil	lding facing	east
	HISTORIC AND/OR COMM LOCAT CITY. TOWN PHOTO CREDIT NEGATIVE FILE IDENTI DESCRIBE VIEW Straus-J	HISTORIC LeVert Historic AND/OR COMMON LOCATION CITY. TOWN Talbotton PHOTO CREDIT David J. Kaminsk NEGATIVE FILED AT Department C IDENTIFICATION DESCRIBE VIEW, DIRECTION, ETC. IF DISTRICT.	HISTORIC LeVert Historic District AND/OR COMMON LOCATION CITY. TOWN Talbotton PHOTO REFERENCE PHOTO CREDIT David J. Kaminsky NEGATIVE FILED AT Department of Natural 1 IDENTIFICATION DESCRIBE VIEW, DIRECTION, ETC. IF DISTRICT. GIVE BUILDING NA Straus-LeVert Memorial Hall; College	HISTORIC LeVert Historic District AND/OR COMMON LOCATION CITY. TOWN TalbottonVICINITY OF Talbot PHOTO CREDIT David J. Kaminsky NEGATIVE FILED AT Department of Natural Resources IDENTIFICATION DESCRIBE VIEW. DIRECTION. ETC. IF DISTRICT. GIVE BUILDING NAME & STREET Straus-LeVert Memorial Hall; College Avenue, buil	HISTORIC LeVert Historic District AND/OR COMMON LOCATION CITY. TOWN TalbottonVICINITY OF Talbot COUNTY PHOTO REFERENCE PHOTO CREDIT David J. Kaminsky DATE OF PHOTO NEGATIVE FILED AT Department of Natural Resources IDENTIFICATION DESCRIBE VIEW, DIRECTION, ETC. IF DISTRICT. GIVE BUILDING NAME & STREET Straus-LeVert Memorial Hall; College Avenue, building facing



Form No. 10-301a (Pev. 10-7 +)

> UNITED STATES DEPARTMENT OF THE INTERIOR NATIONAL PARK SERVICE

NATIONAL REGISTER OF HISTORIC PLACES PROPERTY PHOTOGRAPH FORM



SEE INSTRUCTIONS IN HOW TO COMPLETE NATIONAL REGISTER FORMS TYPE ALL ENTRIES ENCLOSE WITH PHOTOGRAPH _____


1	NAME			•, •		
	HISTORIC	LeVert Historic D)istrict			S
	AND/OR COM	MON			<u></u>	
2	LOCAT	'ION				
	CITY, TOWN	Talbotton	VICINITY OF	Talbot	COUNTY GEO	rgia STATE
3	РНОТС	REFERENCE				
	PHOTO CREDIT	T David J. Kamins	sky		DATE OF PHOTO	August 13, 1974
	NEGATIVE FILE	DAT Department	of Natural Reso	ources		
4	IDENT	IFICATION		45		
	DESCRIBE VIE	W. DIRECTION, ETC. IF DISTRICT	T, GIVE BUILDING NAME &	STREET		ΡΗΟΤΟ ΝΟ
	J. C. Wat	tts House, College	Avenue, house	facing wes	;t.	



Form No. 10-301a (Pev. 10-7)

UNITED STATES DEPARTMENT OF THE INTERIOR NATIONAL PARK SERVICE

NATIONAL REGISTER OF HISTORIC PLACES PROPERTY PHOTOGRAPH FORM



SEE INSTRUCTIONS IN HOW TO COMPLETE NATIONAL REGISTER FORMS TYPE ALL ENTRIES ENCLOSE WITH PHOTOGRAPH

AND/OR COM	LeVert Historic District			
LOCAT	ION			
CITY, TOWN	TalbottonVICINITY OF	Talbot COUNTY	Georgia state	
PHOTO CRED	DREFERENCE T David J. Kaminsky	DATE	DFPHOTO August 13, 3	1974
NEGATIVE FIL	EDAT Department of Natural Res	ources		

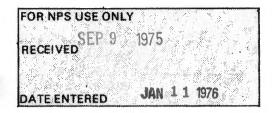
building theing were



Form No. 10-301a (Pev. 10-73)

> UNITED STATES DEPARTMENT OF THE INTERIOR NATIONAL PARK SERVICE

NATIONAL REGISTER OF HISTORIC PLACES PROPERTY PHOTOGRAPH FORM



SEE INSTRUCTIONS IN HOW TO COMPLETE NATIONAL REGISTER FORMS TYPE ALL ENTRIES ENCLOSE WITH PHOTOGRAPH

NAME HISTORIC LeVert Historic District AND/OR COMMON	
2 LOCATION CITY, TOWN TalbottonVICINITY OF Talbo	ot ^{COUNTY} Georgia ^{STATE}
PHOTO REFERENCE PHOTO CREDIT David Kaminsky	DATE OF PHOTO August 13, 1975
NEGATIVE FILED AT Department of Natural Resources IDENTIFICATION DESCRIBE VIEW, DIRECTION, ETC. IF DISTRICT, GIVE BUILDING NAME& STREET	ΡΗΟΤΟ ΝΟ.

Smith-Battle House, Washington Avenue, building facing east.



Form No. 10-301a (Rev. 10-74)

UNITED STATES DEPARTMENT OF THE INTERIOR NATIONAL PARK SERVICE

NATIONAL REGISTER OF HISTORIC PLACES PROPERTY PHOTOGRAPH FORM

FOR NPS USE	ONLY		
		0075	
RECIEVED	FLA	19/9	
DATE ENTER	JAN	1 1 1976	

SEE INSTRUCTIONS IN HOW TO COMPLETE NATIONAL REGISTER FORMS TYPE ALL ENTRIES -- ENCLOSE WITH PHOTOGRAPH

		-
CINITY OF	STATE	COUNTY Talbot
	Georgia	Tarbot
	DATE OF PHOTO Se	pt. 1971
Resources	<u> </u>	
	N ale	
	1 Resources Lding name & street	l Resources



Form No. 10-301a (Rev. 10-74)

UNITED STATES DEPARTMENT OF THE INTERIOR NATIONAL PARK SERVICE

NATIONAL REGISTER OF HISTORIC PLACES PROPERTY PHOTOGRAPH FORM

1975	
AN 1 1 107	c.
	1975 An 1 1 197

SEE INSTRUCTIONS IN HOW TO COMPLETE NATIONAL REGISTER FORMS TYPE ALL ENTRIES -- ENCLOSE WITH PHOTOGRAPH

NAME	
HISTORIC LeVert Historic District	
AND/OR COMMON	·. · ·
LOCATION	
CITY, TOWN TalbottonVICINITY OF	STATE Georgia COUNTY Talbo
PHOTO REFERENCE	
PHOTO CREDIT Gene Culpepper	DATE OF PHOTO Sept. 1971
NEGATIVE FILED AT Department of Natural Resources	
IDENTIFICATION	alless has
DESCRIBE VIEW, DIRECTION, ETC. IF DISTRICT, GIVE BUILDING NAME & STREET	ΡΗΟΤΟ ΝΟ.
Robins-Taylor House, College Ave., house facing	west