DEC	5	1984
-----	---	------

Warren County Multiple Resource Are	HISTORIC RESOURCES IN a Addition: Civil War For	VENTORY rtification <u>WA-B-227</u>	- 1304
Thematic Resource		Site No.	
1. Historic Name(s) Fort Webb		28. ADD/County	
			114
2. Present Name		29. U.S.G.S. Quadrant (15'/75')	G.I.S. Mod.
Fort Webb		Bowling Green North	
3. Location		1 6 5 5 0 3 8 0 4 0 9 7	2 20 1
Country Club Drive		Zone Easting	Northing
4. Owner's Name City of Bowling Green		31. Coordinate Accuracy	
5. Owner's Address	mager)	22	
1001 College Street		32. Prehistoric Site Object Historic Site Structure	
6. Open to Public 7. Ownership		Building Other	
Yes X No Private Local L	State Federal	33. National Register District Name:	
8. Site Plan with North Arrow	9. Architect/Builder	34. Significance of Evaluation	
	9, Architect/Builder		ום
See Attached Maps.	10. Date	National Register 35. Status Date	
	1861-1865 AL4 BL	National Landmark	
	11. Style Y	National Register	
	в.	Landmark Certificate	
	12. Original Use	Kentucky Survey	
	Military L	Local Landmark	
	13. Present Use Landscape/Park N	HABS/HAER 36. Historic Theme	
	14. Condition	Primary Architecture	
	Good LB	Secondary Military	╌┡┶╉┥
	15. Stories, No. of	Other 37. Endangered	
		57. Engangered	Yes
16 Description Located .2 Mile off Beech Bend	^{17.} Single Pile NA	38. ATTACH PHOTO	NoX
Road on Country Club Drive, Fort	Double Pile	50.71171010	
Webb is approximately 2,600 yards	18. Floor Plan		
north of Fort C.F. Smith (WA-B-	19. Structural Fabric		
232). This is the most complete of the three surviving fortifi-	Earth/Rock A. G. B. B.		
cations and comprises 90-100% of	20. Decorative Fabric		
the original construction work.	в. Ц		
Fort Webb is situated about 200	21. Roof Form & Material		
feet southwest of a parking lot.			
Access to the fort from the park-	22. Foundation Material		
ing lot is via a path through a	23. Outbuildings		
fairly level expanse of exposed limestone outcroppings.	ں ۔		
	24. Alterations Additions	Roll No	
(Continued on back)		Picture No	
(Continue on Back) 25. History			
During the Civil War, Bowling Gree			
military, as well as political cer location among rolling hills on th	hter. Bowling Green's	40. Organization	
(Continued on back)		Landmark Association	
Between 1861 and 1865, Bowling G	ceen served as an impor-	41. Date	
tant military stronghold for both		September 7, 1984 42. Revision Dates 43. Staff Rev	iew
armies. (Continued on back)			
27. Source of Information			
Warren County Courthouse Kentucky Library - WKU			

DESCRIPTION (Continued)

The main structure is a 'U' shaped embankment composed of three arms, each roughly 80 feet long and 20 feet wide at the base. This embankment faces northeast, is 6-7 feet wide at the top, has 2-4 foot interior walls and 8-10 foot exterior walls. Timber steps were placed on the northeast face for access to the fort's interior during construction of Fort Webb Park. A path has been worn into the top of the embankment. A single park bench is located in the center of the embankment's interior.

Two trenches and outer embankments flank the main embankment on the north and south sides. These 6-10 foot wide trenches were cut into the natural limestone during original construction of the fort. The outer embankments are 80-100 feet long, 15 feet wide at the base and are 4-6 feet in height.

Fort Webb site is located at the city's northern edge in a predominately agricultural area on a heavily wooded 1.2 acre property owned by the City of Bowling Green. The fort is positioned at the southwest end of this property. Although the property is maintained in its natural state, weeds and underbrush have been allowed to overgrow in the trenches and the fort's interior. Other features added during the park's construction include a split rail fence running along the northwest and southeast property boundaries, a 9 space parking lot adjacent to Country Club Drive, a wood sign at the parking lot's northwest end, a flagpole about 50 feet from the fort's northeast face, and two park benches between the parking lot and fort.

HISTORY (Continued)

position between Nashville and Louisville on the Louisville and Nashville Railroad made the town a strategic stronghold (one of five) midway along the Confederate line running from eastern Kentucky to western Tennessee. On September 18, 1861 General Simon Bolivar Buckner occupied Bowling Green with 4,500 troops. While Confederate forces occupied Bowling Green, a series of eight major earthen fortifications were constructed on the hills surrounding the town. These fortifications were designed to protect the railroad, river and roads entering Bowling Green. Although General Buckner was unable to assault Louisville from Bowling Green, he was able to disrupt traffic on the Green River and Louisville and Nashville Railroad. When Forts Henry and Donelson in western Tennessee were captured by the Union Army, the Confederate position in Bowling Green became untenable and was evacuated February 14, 1862. Upon capture of Bowling Green by Federal forces on February 15, 1862, the incomplete fortifications were improved and occupied by the Union Army for the duration of the war. Fort Webb, named by the Union forces, was known locally as Webb's Hill. This one acre property was donated to the City of Bowling Green in the early 1970's and is now part of the city's park system. The park was improved by the Parks and Recreation Department for passive recreational use.

SIGNIFICANCE (Continued)

Construction of the original fortifications was begun by the Confederate Army and was improved by the Union Army under the direction of Colonel Benjamin Harrison. Today, Fort Webb is one of three surviving visual reminders of Bowling Green's original Civil War fortifications.

KENTUCKY HISTORIC RESOURCE INVENTORY SUPPLEMENT BOUNDARY AND LOCATION INFORMATION

Histor	ic Property Name	Fort Webb				Site #	WA-B-227	
Multip Warren	le Resource/Themat n County Multiple F	ic Nomination Resource Area	Titl Addit	e tion: Civil	War F	ortifica	tion Thematic	Resourc
U.T.M.	Coordinates - Lis	t multiple UT	Ms if	property i	s ten	or more	acres.	·
A			_ D.				·····	
в			_ E.					
c			_ F.					
Verbal	Boundary Descript	ion	Ac	reage_Appr	oxima	tely 1	.2 Acres	

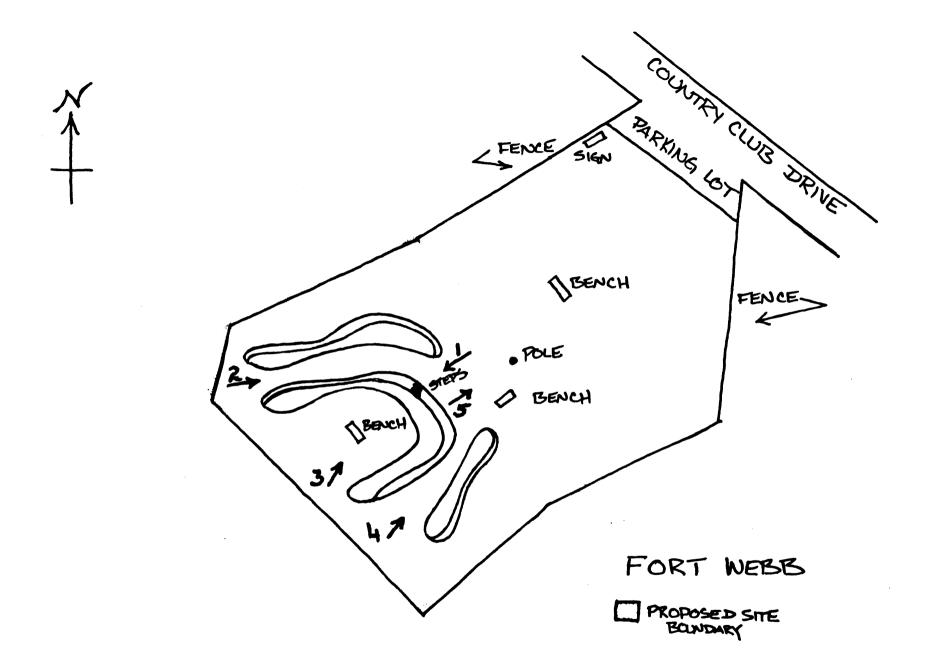
See Attached Deed.

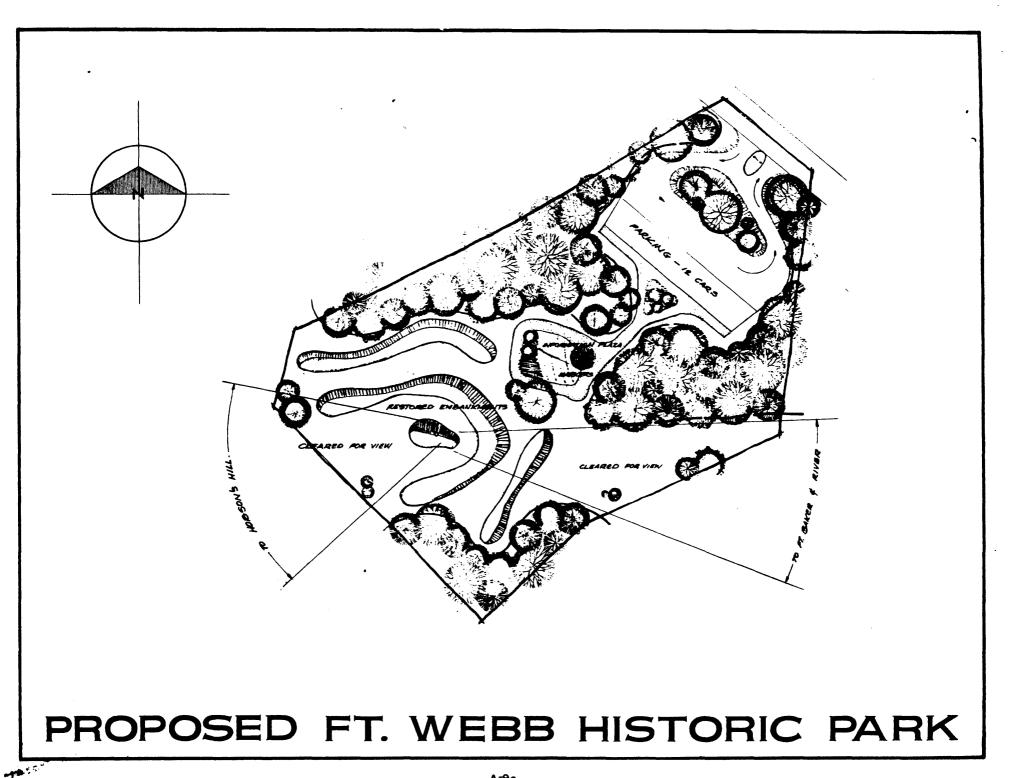
Sketch of Site Plan (Showing outbuildings, structures, landscape features and the site boundary as described above.)

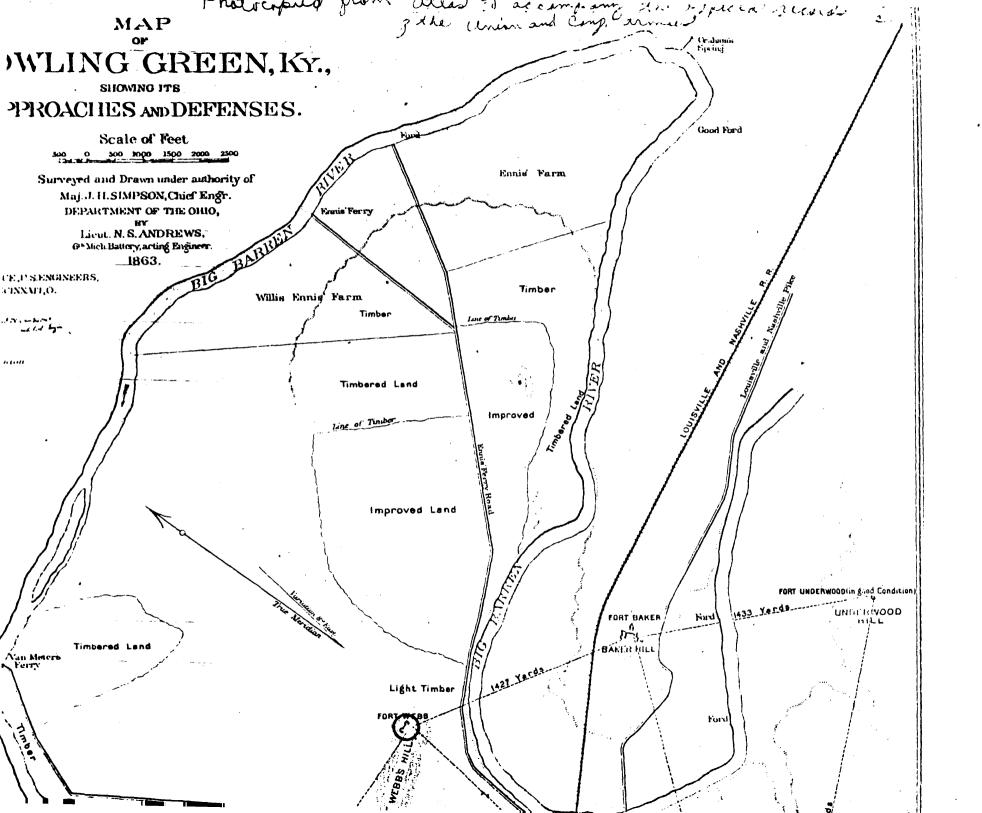
See Attached Maps.

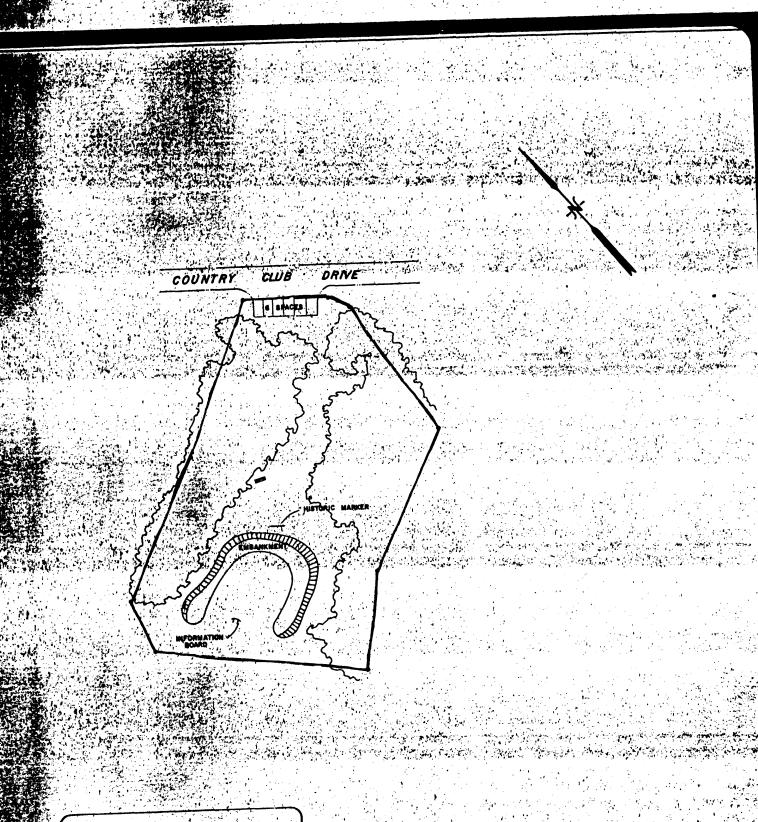
Official Courthouse Property Reference:

Warren County Courthouse Deed Book 409 Page 166









LEGEND

- SWINGS HAND WALKS
- SEE- SAWS A GRILLS
- MERRY-GO-ROUND PICHIC TABLES
- WATER MAIN

FORT WEBB

			Plat BookLand
		Ð	Parcel No.
REAL P	ROPERTY LEDGE	ĸ	Lot No.
A managed of ta	ad land damasanases and	buildinge	Subdivision No.
	nd, land improvements and		CORTATOTOR NO.
-	ty of Bowling Green, K	<u>Y</u> .	Building Record No
DESCRIPTION FORT Y	(EBB		Property No
N/49 ⁰ 7 Aust	100 MB740W	Legislation	
1 74.42	and a second	Resolution No.	
3	Xe:	Resolution No. Ordinance No.	
	N. NEW	vicinance nu.	wanter.
3	· · · ·	Deed	
I		Reversion Clau	use? Yes No
, J	A SE		deed conditions:
¥	Ĩ	Grantor	N
Į	Ĩ.	Recorded:	Date Book of Deeds No. <u>409</u> Volpage <u>/66</u>
· ** · ET	846-	Note Bk.No.	Vol page /66
· SI I	M	Copy on File w	vith:
N44*0	5'W 186.59	Cost	
Location: Bowling GREE	N COUNTRY CUB ROAD	Price paid for	property \$
		Cost of Constr	ruction \$
Size of: 1.2 As		Voucher No	Work Order No
Purpose for which obtain	ed: PARK	How Acquired	From General Bond Issu
-	24 2 4	Purchase:	" Current Revenues
Present use of property:	PHKK	Contract:	"Gifts "Spec.Ass.Mun-Shar
		Force Acc't: Bequest:	" " Prop-Owne
		Grant:	" Federal Grants
Property surp	lus to needs d above needed for public		VERAL LEDGER
use? Yes No			e used in G.L. Control
Describe part not needed		\$	
/	Survey by:	Deduct:	Date
Appraisal Land \$ per A.\$	Picture		Disposition
ana A her ur A	If land, picture should si	how all building	Recommended
	improvements.	·····	
Total \$		· · · · · · · · · · · · · · · · · · ·	
Total \$			
Total \$			Price \$
Total \$ Purpose of appraisal: Date:			Price \$ Date: By:
Total \$ Purpose of appraisal: Date:			Date: By:
Total \$ Purpose of appraisal: Date:			-
Purpose of appraisal: Date: Appraised by:			Date: By:
Total \$ Purpose of appraisal: Date: Appraised by: <u>Assessed Value</u>			Date: By:
Total \$ Purpose of appraisal: Date: Appraised by: <u>Assessed Value</u> Year: Land: \$ Bldgs:			Date: By:
Total \$ Purpose of appraisal: Date: Appraised by: <u>Assessed Value</u> Year: Land: \$ Bldgs: Improv't			Date: By:
Total \$ Purpose of appraisal: Date: Appraised by: <u>Assessed Value</u> Year: Land: \$ Bldgs:			Date: By:
Total \$ Purpose of appraisal: Date: Appraised by: <u>Assessed Value</u> Year: Land: \$ Bldgs: Improv't			Date: By: