Form No. 10-300 (Rev. 10-74)

CITY, TOWN Tucson

PH436244X

UNITED STATES DEPARTMENT OF THE INTERIOR

NATIONAL PARK SERVICE

NATIONAL REGISTER OF HISTORIC PLACES

INVENTORY -- NOMINATION FORM

PATA ASHEETET WAR

FOR NPS USE ONLY

1976 MAY 3

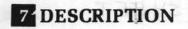
RECEIVED

DATE ENTERED

JUL 3 0 1976

SEE	INSTRUCTIONS IN HOW T TYPE ALL ENTRIES			3
1 NAME HISTORIC AND/OR COMMON	RMORY PARK HISTORIC	C RESIDENTIAL	DISTRICT	
CITY, TOWN	ast 12th Street to	19th Street,	Stone Avenue to 2NOT FOR PUBLICATION CONGRESSIONAL DISTR	
	ucson	. VICINITY OF	COUNTY	2005
STATE	rizona 04	CODE	Pima	CODE
3 CLASSIFIC	CATION		and the same of	
CATEGORY XDISTRICT BUILDING(S) STRUCTURE SITE OBJECT	OWNERSHIP _PUBLIC _PRIVATE _BOTH X PUBLIC ACQUISITION _IN PROCESS _BEING CONSIDERED	STATUS X_OCCUPIED _UNOCCUPIED _WORK IN PROGRESS ACCESSIBLE _YES: RESTRICTED X_YES: UNRESTRICTED _NO	PRES _AGRICULTURE X_COMMERCIAL X_EDUCATIONAL _ENTERTAINMENT _GOVERNMENT _INDUSTRIAL _MILITARY	ENT USE _MUSEUM XPARK XPRIVATE RESIDENCE XRELIGIOUS _SCIENTIFIC _TRANSPORTATION XOTHER: brary
4 OWNER O	FPROPERTY	rivate		
STREET & NOMBER				
CITY, TOWN		THE PERSON	STATE	
	rson —	VICINITY OF	Arizona	
COURTHOUSE, REGISTRY OF DEEDS				1 2 W
STREET & NUMBER	115 North Church			
CITY, TOWN Tucson		Aristate		
TITLE	NTATION IN EXIST Ty Park 74 ff	ING SURVEYS	3	
DATE 1974		FEDERAL	STATECOUNTYLOCAL	
DEPOSITORY FOR SURVEY RECORDS	Law Park MA			

College of Architecture, University of Arizona Arizona



CONDITION

CHECK ONE

CHECK ONE

¥EXCELLENT _GOOD

_FAIR

__DETERIORATED

_UNEXPOSED

RUINS

__UNALTERED

X_ORIGINAL SITE
__MOVED DATE_____

DESCRIBE THE PRESENT AND ORIGINAL (IF KNOWN) PHYSICAL APPEARANCE

The Armory Park Historic Residential Neighborhood consits of some ninety historically and architecturally significant structures and thirty two city blocks of an area which was established around 1880 with the coming of the second transcontinental railroad to Tucson. Parts of the neighborhood were built to house the Southern Pacific Railroad employes and their families. The other homes sprang up around the area which was considered one of the most fashionable neighborhoods in the late 1800s and early 1900s. The area has remained relatively untouched throughout all these years with some of the original Southern Pacific families still living in their original homes. Boarding houses occupied by engineers, conductors, and brakemen still stand today.

The neighborhood is primarily residential with most of the commercial area along South Sixth Avenue and South Stone Avenue. There are two corner grocery stores, a drug store, a convent operated by the Sisters of the Immaculate Heart, a public library, a park, and numerous single-family homes.

The historic district lies just south and east of the central business district of Tucson. It has wide streets and avenues, with street lights on South Fourth Avenue which also served as standards for the trolley which serviced the downtown area in the early 1900s.

rosa , rt

Along the northwest boundary of the area on South Sixth Avenue is the Tucson Public Library [1], built in 1900 with funds from the seventeenth grant by Andrew Carnegie. It was designed by architect Henry Trost and is a neo-classical revival brick building with a flat roof, parapet, and a low gable on the entry The building has had several alterations but is in excellent condition. It is the only public building designed by Trost for Tucson and is one of two in the state. Trost was the designer of many homes for prominent Tucsonans, but many of his major works have been destroyed. In front of the library is a memorial bench [2] dedicated to all pioneers of Arizona. It was constructed in 1920 at a cost of \$10,329.70, the money being willed by Merrill P. Freeman, an early Tucson banker. It was designed by Bernard Maybeck and sculpted by Beniamino Buffano. It is constructed of travertine marble with onyx and verde marble planters. In 1975 the memorial was designated a city landmark and is in the process of being restored by the Armory Park Neighborhood Assn., Inc. in cooperation with the City of Tucson. Across the street is the Armory Park Military Plaza, established in 1862. Directly west of the library on South Scott Avenue is the Blenman home [3], built in 1878 with 22-24 inch adobe walls on a stone foundation. There is a central hall with leaded skylights. Inside are two large pillars of wood in Corinthian and half Doric design with leaf and ramshead in the molding.

Form No. 10-300a (Rev. 10-74)

UNITED STATES DEPARTMENT OF THE INTERIOR NATIONAL PARK SERVICE

NATIONAL REGISTER OF HISTORIC PLACES INVENTORY -- NOMINATION FORM

FOR NPS USE ONLY

RECEIVED MAY 3 1976

DATE ENTERED

JUL 3 0 1976

CONTINUATION SHEET

ITEM NUMBER

PAGE

2

Proceeding south on South Sixth Avenue is the Healy House [4] which was built in 1902 and designed by Trost. It is Greek revival style adobe with a hip roof. The porch shas 8 large fluted Doric columns with large capitals. The interior has a center hall. The front bay window is a stained glass picture of the "Angelus." The other buildings along the street are architecturally compatible with each other and lend an even flow along the street. The Glenwood Hotel [5] on South Scott Avenue was built in 1908 of Mission style with arched porches on both floors. There is a courtyard in the rear. The double brick exterior walls have been stuccoed and painted white.

The Immaculate Heart Academy [6] was built in 1886 of hand-hewn rock quarried from "A" Mountain by Mr. Flin, a frock carve from France. It has two stories with rooms in the attic and a high gabled roof with dormers and has been used as a school since 1886.

Along the western boundary of the Armory Park area is the Velasco House [7], apparently built in the 1860s. It is Mexican style with 18-24 inch adobe walls on a rock foundation, and a zaguan plan. It has 14-15 foot ceilings of saguaro ribs and vigas. The lintels are mesquite. The house is in the process of resotration and is the first location in the Armory Park Neighborhood to be placed on the National Register of Historic Places.

The Bernard/Ybarra house [8] on South 3rd Avenue was built in 1900 in Queen Anne style and is double brick on a rock foundation. It has a gable roof and dormers and decorative wood trim on the roof line. The wooden covered porch has no railings. The interior is in excellent condition and the yard is beautifully landscaped. An iron and masonry wall has recently been placed at the property line in front of the house.

The Normart house [9] is believed to be one of the oldest homes in the district and was 3/4 of a mile outside the walls of the Presidio when it was built. It is Mexican style with 20 inch adobe walls, rock foundations, and stuccoed exterior. The roof is flat with a parapet in front. The small outside vestibule is tiled and there is decorative tile around each window. It is built on a zaguan plan with saguaro rib and vigas ceilings. A garage and workship was added in 1922. Originally the house faced west, but when the grid street pattern was adopted in 1902, South 3rd Avenue was cut very close to the back of the house, so the back of the house became the front and it is the lonly house on the block that is not recessed.

NATIONAL REGISTER OF HISTORIC PLACES INVENTORY -- NOMINATION FORM

FOR NPS USE ONLY

RECEIVED MAY 3 1976

DATE ENTERED

JUL 3 0 1976

CONTINUATION SHEET

ITEM NUMBER 7

PAGE

3

Continueing south along South 3rd Avenue is the Lee/Cutler House [10], built in 1910 in the Queen Anne style with a turret. The house is built of double brick on a rock foundation highlighted with salmon colored stone belt coursing and has a high gable roof. The interior has a small entry with living, dining, and kitchen to one side and bedroom and bath to the other. There is an open porch and well-kept gardens.

Next door to the south is the Galloway House [11] which was built in 1904 in Queen Anne style of brick on a rock foundation. It is one story with a hip roof and has bay windows. The elaborate interior woodwork is intact.

Next is the Gin Soo Dung Market [12], a corner grocery which was established and built in 1919. The owner came to Arizona from China to work on the railroad and brought his wife and family with him. The building is red brick with a typical store front design and has been in continuous use.

The Martin House [13] is said to have been constructed about 1840 but it is not shown on any of the earliest maps. It is made of adobe on a rock foundation and has a large veranda facing west with stucco pillars supporting a high hip roof with oval air vents just below the roof line. It was ariginally a ranch house. The corners of the house are rounded and there are 3 doors in front.

The McGinty/Laos House [14] on South 4th Avenue was built in 1897 in an Anglo-Territorial style with a large veranda and simple turned columns. The house is constructed of double red brick on rock foundations with segmental arched window openings. There is elaborate woodwork between the living and dining rooms. An ornamental iron fence encloses the front yard. The second owner of this house was the first U.S. Marshal of Arizona, Ben Daniels. Daniels was a member of Roosevelt's Rough Riders. The house was one of the first in Tucson to be equipped with a central cooling system.

Also on 4th Avenue is the Weinzapfel/Brammeier House [15] which was built in 1908 in the Queen Anne style and has recently been restored. It is constructed of double brick with segmental arched window openings and has a rock foundation. Further north on 4th Avenue is the Wood House [16] which was built in 1895 by Judge John S. Wood after his own design. It has an English basement and is built of hand-hewn limestone from "A" Mountain.

NATIONAL REGISTER OF HISTORIC PLACES INVENTORY -- NOMINATION FORM

FOR NPS USE ONLY

RECEIVED MAY 3 1976

DATE ENTERED

JUL 3 0 1976

CONTINUATION SHEET

ITEM NUMBER 7 PAGE

The inside partitions are also of timestone. The style is Queen Anne with a high pitched roof. The fence and the porch railings are wrought iron. The building is now a boarding house.

Immediately north is the Kitt/Peterson House [17] which was built in 1899 by William and Catherine Kitt. Kitt Peak Observatory was named for the mother, Phillipa Kitt. The house is Greek revival style and built of adobe stuccoed. There is a large wooden porch with Doric pillars. The land was given to William Kitt by his uncle, George Roskruge.

Directly west and across the street is Safford School [18]. The original building was constructed in 1884 and was called Plaza but was later renamed Safford in honor of Anson P. K. Safford, Governor of Arizona. A second building was constructed about 1900 and was called Mansfeld but was later also called Safford. Fire destroyed the Plaza building in 1918. It was replaced by a two story stuccoed brick in Mission style with a Churrigueresque revival doorway. The other building was remodeled about 1920 to complement the new school.

Across the street to the east is the Roskruge/Culin House [19] which was built in 1896 and designed by Phoenix architects Millard and creighton who also designed Old Main on the University of Arizona campus. The house is Queen Anne style with miltiple ridges and gables. The gables are ornamented with fish-scale shingles and the raking fascia is finished with a rosette pattern. The wooden porch has turned columns. It is owned by the niece of George Roskruge, who was the Surveyor General of Arizona Territory and one of the first members of the University Board of Regents. He also laid the grid pattern for streets in Tucson. The yard has the original olive trees.

Directly east on East 13th Street is the Halladay/Clum/Behavior Associates House [20]. Originally 2 homes when it was built in 1898, it became a single family dwelling by the addition of a Mission style facade. It is stuccoed adobe on a rock foundation and has a high hip roof. John Clum, who established the Tombstone Epitaph, lived here at one time.

Form No. 10-300a (Rev. 10-74)

UNITED STATES DEPARTMENT OF THE INTERIOR NATIONAL PARK SERVICE

NATIONAL REGISTER OF HISTORIC PLACES INVENTORY -- NOMINATION FORM

FOR NPS USE ONLY
RECEIVED MAY 3 1976
DATE ENTERED JUL 3 0 1976

CONTINUATION SHEET

ITEM NUMBER 7

PAGE

5

On the northern part of 4th Avenue is the Ure Boarding House [21] which was built in 1888. It has 2 stories and a pyramidal roof. It has always been used as a rooming house by men working on the Southern Pacific Railroad. It may be the only remaining two story adobe building left in Tucson.

RECEIVED MAY 3 1976 DATE ENTERED JUL 3 0 1976

NATIONAL REGISTER OF HISTORIC PLACES INVENTORY -- NOMINATION FORM

CONTINUATION SHEET

ITEM NUMBER 7 PAGE

6

Inventory of Historic Structures within Armory Park District.

- 1. Tucson Public Library. 211 South 6th Avenue. 1900. One story, neo-classical revival, Henry Trost, architect.
- Freeman/Maybeck Memorial Bench. 200 South 6th Avenue. 1920.
 City landmark. Built by Bernard Maybeck, sculpted by Beniamino Buffano.
- Blenman House. 204 South Scott Avenue. 1878. Mexican style. One story, leaded skylights.
- 4. San Carlos Apartments. South 6th Avenue and 13th Street. 1923.

 Queen Anne style, 2 stories, brick and stucco.
- Healy House. 324 South 6th Avenue. 1902. Greek revival. One story, adobe, stucco.
- Apartment House. 348 South 6th Avenue. 1907. Angloterritorial style, 2 stories, oval stained glass windows.
- 7. Glennwood Hotel. 343 South Scott Avenue. 1908. Mission style, 2 stories, brick and stucco, arched porches.
- 8. Tucson Music Center/ Temple of Music and Arts. 330 South Scott Avenue. 1920. Mission style, 2 stories, tile roof, fountain in front courtyard.
- 9. Apartment Complex. 40 East 14th Street. 1915. One story units, brick and stucco, chimey details.
- 10. Twin Palms Apartment. 385 South Stone Avenue. 1903. Queen Anne style, 2 stories, brick, shingled roof, quarried stone trim on house.
- 11. King House. 417 South Stone Avenue. 1880. Mexican style adobe, stucco.
- 12. & 13. Bardeau House 23-23 1/2 East 15th Street. 1909. Anglo-territorial style, adobe, stucco, low gable roof.

NATIONAL REGISTER OF HISTORIC PLACES INVENTORY -- NOMINATION FORM

FOR NPS USE ONLY

RECEIVED MAY 3 1976

DATE ENTERED JUL 3 0 1976

CONTINUATION SHEET

ITEM NUMBER

PAGE

7

- 14. Immaculate Heart Academy. 35 East 15th Street. 1886.

 Queen Anne style. Hand-hewn stone from "A" Mountain.

 2 1/2 stories, high gable roof, double door entry.
- 15. Velasco/Tucson Woman's Symphony Association. 24 East 15th Street. 1909. Queen Anne style, 2 stories, balcony, quarried rock foundation, columned porch, Victorian fence.
- 16. Gill House. 447 South Stone Avenue. 1918. Queen Anne style, one story, high gable roof, brick and stucco.
- V17. Velasco House. 471 South Stone Avenue. 1860. Mexican style adobe, high saguaro rib and viga ceilings, court yard. National Register.
- 18. Hess/Douglass House. 544 South 6th Avenue. 1907. Queen Anne style, 2 stories, brick and wood siding, quarried stone lintels, high gambrel roof, open porch.
- 19. Wright/Morgan House. 646 South 6th Avenue. 1906. Angloterritorial style, 2 1/2 stories, dormer windows, brick, pyramidal roof, open porch.
- 20. Apartment House. 527-533 South 6th Avenue. 1929. Angloterritorial style, 2 stories, brick, stucco, low gable roof, basement, symmetrical west facade with balconies above porch.
- 21. Hildebrand House. 525 South 6th Avenue. 1929. Mission style, 1 story, brick, stucco, gabled tile roof.
- 22. Sayre/McCenna House. 521 South 6th Avenue. 1916.
 Bungaloid style, 1 story, brick, stucco, hip roof,
- 23. Osuna House. 515 South 6th Avenue. 1917. Bungaloid style, one story, brick, stucco, hip and low gable roof.
- 24 & 25. Whitaker Houses. 505-509 South 6th Avenue. 1902. Queen Anne style, identical, 2 stories, brick, open wooden porches, wooden bay and oval windows. Doctor's office added in 1920. Apartments in rear.
- 26. Religious Education Center. 415 South 6th Avenue. Contemporary Spanish colonial revival. Two stories, brick, stucco.

NATIONAL REGISTER OF HISTORIC PLACES INVENTORY -- NOMINATION FORM

FOR NPS USE ONLY

RECEIVED MAY 3 1976

DATE ENTERED JUL 3 0 1976

CONTINUATION SHEET

ITEM NUMBER

7 PAGE 8

- 27. Hartwein House. 215 East 14th Street. 1902. Angloterritorial style, brick, stucco, pyramidal shingled roof.
- 28 & 29. Vakares Houses. 219-225 South 5th Avenue. 219 was built in 1904. Queen Anne style, wood frame, stucco, 1 story, fish=scale and diamond patterns in gable ends, porch, wood arch detail over windows. 225 was built in 1898. Queen Anne style, brick, stucco, high gable roof, bric-brac and shingle in gable ends, bay windows, columned porch.
- 30. Levene/Ulivich House. 231-237 South 5th Avenue. 1893.
 Remodeled in 1935 to Territorial modern, brick, stucco, clay shingle tile roof, one story, apartments.
- 31. Bogan/Berkowitz House. 245 South 5th Avenue. 1893.
 Territorial style, wood frame, one story, wooden veranda, square bay and faull bay windows, saddle bracket on porch.
- 32. Safford Junior HIgh and Elementary School. 300 South 5th Avenue. Junior HIgh building built in 1918, elementary in 1885 or 1886. Mission style, brick, stucco, high gable and hip roofs, ornate detailing around entry of Junior High, tile roof, domed towers, high ceilings, continuous education since 1884 at this site.
- 33. Biggs/Delmont Apartments. 220 East 14th Street. 1906.
 Anglo-Territorial style, brick, pyramid shingled roof,
 2 stories, wooden hung windows.
- 34. Van Horne House. 222 East 14th Street. 1893. Mexican style, adobe, stucco, hip roof,
- 35. Hearn Apartments. 419 South 5th Avenue. 1900. Angloterritorial, brick, large front porch.
- 36. Apartments. 441 South 5th Avenue. 1903. Angloterritorial style, brick, high gabled wood shingled roof, altered in 1907 to a duplex, one story.
- 37. Gomez House. 136 East 14th Street. 1906. Bungaloid style, brick stucco, one story, hip roof.

FOR NPS USE ONLY 1976 RECEIVED MAY 3 JUL 3 0 1976 DATE ENTERED

NATIONAL REGISTER OF HISTORIC PLACES INVENTORY -- NOMINATION FORM

CONTINUATION SHEET ITEM NUMBER PAGE

- 38. Apartments. 404-408 South 5th Avenue. 1906. Angloterritorial, brick, 2 stories, flat roof.
- 39. Winsor/Davis House. 422 South 5th Avenue. 1902. Sullivanesque style, brick, stucco, one story, flat roof, open porch, fluted columns, oval-shaped air openings above ceiling/roof line. Henry Trost, architect.
- 40, 41, 42. Apartments. 508-510-512-516-522 South 5th Avenue. 1909. Anglo-territorial style, brick high hip roof, one story, porches, 3 houses all similar.
- Ives/Keinow Apartments. 600 South 5th Avenue. 1908. 43. Mexican style, brick, stucco, flat roof, 2 stories, protruding brick course on parapet.
- 44. Apartments/Adduchi. 644 South 5th Avenue. 1901. Angloterritorial style, brick, stucco, high hip roof, one story, wood double hung windows, open porch.
- 45. Laos/Maximo House. 140 East 17th Street. 1928 Angloterritorial style, one story, brick, stucco, low gable tile roof.
- 46. Malloy/Moreno House. 148 East 17th Street. 1928. Identical to #45.
- 47. Frazell/McManigal House. 744 South 5th Avenue. 1907. Anglo-territorial style, brick, one story, high hip roof.
- 48. Edwards House. 821 South 4th Avenue. 1898. Mexican style, adobe, stucco, pyramidal, and gable roof, one story, 24 inch walls, early use was as a freight depot.
- 49, 50, 51, 52. Rental Houses. 300-310-316-320 East 17th St. 1906. Anglo-territorial style, brick, one story, high hip roof, all 4 houses basically the same.
- McGinty/Laos House. 647 South 4th Avenue. 1897. Anglo-53. territorial, Victorian style, brick, one story, high gable roof, fish-scale in gable ends, open L-shaped veranda, columns, bay window, wooden hung windows, brick wall enclosing rear of property.

UNITED STATES DEPARTMENT OF THE INTERIOR

FOR NPS USE ONLY RECEIVED MAY 3 1976 DATE ENTERED JUL 3 0 1976

NATIONAL REGISTER OF HISTORIC PLACES INVENTORY -- NOMINATION FORM

CONTINUATION SHEET

ITEM NUMBER 7

PAGE 10

- 54. Ruiz House. 627 South 4th Avenue. 1898. Anglo-territorial style, brick, plastered, open porch, columns, one story, 2 other houses on property.
- 55. Urrutia House. 621-623 South 4th Avenue. 1901. Angloterritorial style, brick, one story, hip roof, duplex.
- 56. Weeks House. 630 South 4th Avenue. 1901. Bungaloid, wooden frame, stucco, cement porch, low gable roof, one story.
- 57. Weinzapfel/Brammeier House. 620 South 4th Avenue. 1908. Queen Anne style, brick, high gabled roof, open porch.
- 58, 59. Garvey Apartments. 546 South 4th Avenue. 1908.

 Mexican territorial, adobe, pyramidal roof, one story, arched porch. Identical houses.
- 60, 61. Gauer and Boswarth/Cruz Houses. 507-517 South 4th Avenue. 1902. Anglo-territorial, brick, 2 identical houses, one story, high hip roof.
- 62. Thayer House. 537 South 4th Avenue. 1905. Queen Anne style, brick, one story, rock foundation, hip roof.
- 63. Murphy House. 509 South 4th Avenue. 1906. Queen Anne style, brick, one story, rock foundation, hip roof.
- 64. Duffy House. 505 South 4th Avenue. 1906. Queen Anne style, brick, one story, rock foundation, hip roof. Identical to #63.
- 65. Pistor/Kosic House. 417 South 4th Avenue. 1898. Queen Anne style, 1 1/2 stories, brick, hewn stone foundation, 13 inch walls, native granite sills, ornamental porch posts, dormers in attic, basement.
- 66. Dietz House. 405 South 4th Avenue. 1891. Angloterritorial, brick, hip roof, one story, rock foundation, water well in back remodeled into 2 story sleeping area.

RECEIVED MAY 3 1976 DATE ENTERED JUL 3 0 1976

NATIONAL REGISTER OF HISTORIC PLACES INVENTORY -- NOMINATION FORM

CONTINUATION SHEET ITEM NUMBER 7 PAGE 11

- 67. Wood House. 327 South 4th Avenue. 1895. Queen Anne style, quarried hand-hewn limestone, 1 1/2 sotry, high gable roof, English basement, ornamental iron fence.
- 68. Kitt/Peterson House. 319 South 4th Avenue. 1899. Greek revival style, adobe, open porch with large pillars, high gable roof, bay windows, one story.
- 69. Roskruge/Culin House. 318 East 13th Street. 1896. Queen Anne style, adobe, stucco, high gable roof, fish-scale gable ends, ornate wooden trim on fron portico roof, open porch with posts, one story.
- 70. Evans/Guzausks/Habkirk House. 245 South 4th Avenue. 1888.
 Mexican style, adobe, flat roof, being restored, 1 story.
- 71. Ure Apartment House. 219 South 4th Avenue. 1888. Mexican territorial style, adobe, 2 storeis, pyramid roof, wooden porch and entry way. Only 2 story adobe left in Tucson.
- 72. Paddy Woods/Babonis House. 246 South 4th Avenue. 1898.
 Queen Anne style, brick, stucco, gable roof, fishscale gable ends, detailed arches over windows and
 doors, beadwork turnings under porch, bull's eye
 ventilation grille, fretwork adorning the apex of the
 roof, one story.
- 73. Lehman House. 238 South 4th Avenue. 1903. Angloterritorial style, brick, frame, high gable roof, rock foundation, alternating diamond and fish-scale pattern in gable ends, wooden porch, one story.
- 74. Swarick House. 228 South 4th Avenue. 1905. Angloterritorial style, brick, one story, high gable roof, shingled ends with portal detail, wrought-iron spire on roof, stone lintels, arched porch.
- 75. Sunshine and Highlander Apartments. 220-218 South 4th Avenue. 1896 and 1904. Anglo-territorial style, brick, rock foundation, 2 stories, open porches, square doric columns, used as housing for railroad people.

RECEIVED MAY 3 1976 DATE ENTERED JUL 3 0 1976

NATIONAL REGISTER OF HISTORIC PLACES INVENTORY -- NOMINATION FORM

CONTINUATION SHEET ITEM NUMBER 7 PAGE 12

- 76. Apartment. 320 East 12th Street. Circa 1880. Territorial style, adobe, stucco, one story, high hip roof, shake shingles.
- 77. Franco Apartments. 218-226 South 3rd Avenue. 1900.
 Territorial style, brick, rock foundation, one story, hip roof, porch.
- 78. Mueller House. 230 South 3rd Avenue. 1905. Territorial style, brick, rock foundation, one story, hip roof, porch.
- 79. Halladay/Clum/Behavior Associates. 330 East 13th Street. 1898. Spanish Colonial revival, adobe, stucco, originally 2 buildings, hip roof, rock foundation, one story.
- 80. Bernard/Ybarra House. 428 South 3rd Avenue. 1900. Queen Anne style, brick, rock foundation, one story, dormer windows in attic, high gable roof, porch.
- 81. Normart House. 438 South 3rd Avenue. Circa 1840 possibly. Spanish Colonial revival, adobe, stucco, rock foundation, one story, 18 foot ceilings.
- 82. Riveria House. 603 South 3rd Avenue. 1900. TErritorial style, brick, rock foundation, pyramid roof with wood shingles, one story.
- 83. Lee/Cutler House. 620 South 3rd Avenue. 1910. Queen Anne style, brick, rock foundation, one story, high tower with weather vane, high gable roof.
- 84. Adams/Galloway House. 630 South 3rd Avenue. 1904. Angloterritorial style, brick, rock foundation, one story, high gable roof, porch, excellent condition.
- 85. Plunket/Wells House. 702 South 3rd Avenue. 1907. Angloterritorial style, brick, stucco, one story, dormer windows in attic, wooden wung windows, high hip roof, arched porch.

NATIONAL REGISTER OF HISTORIC PLACES INVENTORY -- NOMINATION FORM

FOR NPS USE ONLY

RECEIVED

MAY 3 1976

DATE ENTERED

JUL 3 0 1976

CONTINUATION SHEET

ITEM NUMBER

PAGE

13

- 86. Gin Soo Dung Market. 701 South 3rd Avenue. 1917. Angloterritorial style, brick, store-front, one story, flat roof, in continuous use.
- 87. Chambers Houses. 415-417 East 18th Street. 1901-1920.
 Anglo-territorial style, east house is brick, west
 house is stone from "A" Mountain, one story, low gable
 roof, 2 small cottages.
- 88. Martin House. 803 South 3rd Avenue. Circa 1840 Greek revival style, adobe, stucco, one story, oval air vents, large veranda with stucco pillars, rock foundation. Originally a ranch house.
- 89. Brockman/Hanna House. 420 East 18th Street. 1890.
 Anglo-territorial style, Queen Anne stylings, adobe, stucco, one story, gable roof, wooden open porch.
- 90. Weinzapfel House. 826 South 2nd Avenue. 1915. Bungalow style, brick, stucco, 1 story, hip roof, one family residence.
- Masonic-Scottish Rite Temple. Built 1915. Architect -91. Henry Trost. Architectural style is Neo Classical Revival of brick construction. "This is an excellent example of how Henry Trost was able to design in an academic manner and also combine some of the Wrightian features which he was famous for. The exterior with its massive pillars and ionic caps, help truly express the notion of 'Temple'. But the interior, in the lobby one can truly sense the deliberate attempt to express the structural element such as painting the ceiling beams brown and leaving the infill a lighter color." * Trost used many ornamental devices such as Corinthian pillars. Later additions done in 1950 work cohesively well together. There are 2 rooms in attic. East wall has 2 ft. terra cotta wainscot above construction foundation. There are marble stairs from entry to lobby.

NATIONAL REGISTER OF HISTORIC PLACES INVENTORY -- NOMINATION FORM

FOR NPS USE ONLY

RECEIVED MAY 3 1976

DATE ENTERED

JUL 3 0 1976

CONTINUATION SHEET

ITEM NUMBER

7 PAGE 14

Inclusive Street Numbers

70 - 346 East 12th St.

36 - 340 East 13th St.

25 - 33 McCormick St.

27 - 28 Corral St.

18 - 348 E. 14th St.

16 - 300 E. 15th

112 - 424 E. 16th

100 - 516 E. 17th

215 - 520 E. 18th

215 - 519 E. 19th

Inclusive Avenue Numbers

141 - 591 South Stone

140 - 346 South Scott

200 - 740 South 6th same Arizona Ave.

219 - 749 South 5th same Herbert Ave.

210 - 849 South 4th Ave. same Railroad Ave.

220 - 837 South 3rd same Bean Ave.

628 - 849 South 2nd Ave.

731 - 826 South Jacobus Ave.

PERIOD	AREAS OF SIGNIFICANCE CHECK AND JUSTIFY BELOW

PREHISTORIC	ARCHEOLOGY-PREHISTORIC	_COMMUNITY PLANNING	_LANDSCAPE ARCHITECTURE	RELIGION
1400-1499	_ARCHEOLOGY-HISTORIC	CONSERVATION	_LAW	SCIENCE
1500-1599	AGRICULTURE	ECONOMICS	LITERATURE	SCULPTURE
1600-1699	X ARCHITECTURE	EDUCATION	MILITARY	_SOCIAL/HUMANITARIAN
1700-1799	ART	ENGINEERING	MUSIC	_THEATER
X_1800-1899	COMMERCE	EXPLORATION/SETTLEMENT	PHILOSOPHY	TRANSPORTATION
X_1900-	COMMUNICATIONS	INDUSTRY	POLITICS/GOVERNMENT	_OTHER (SPECIFY)
		_INVENTION		

SPECIFIC DATES

BUILDER/ARCHITECT

STATEMENT OF SIGNIFICANCE

In the 1880s, the Southern Pacific built its railroad through Tucson to later connect with the Santa Fe in Demming, New Mexico, thereby completing the second transcontinental railroad system. While the present Armory Park area was surveyed as a part of the 1872 town plan, it was the construction of the railroad through Tucson that had the greatest impact on the development of the area.

From 1880 until approximately 1920, the Armory Park residential area grew from the original Military Plaza to a progressive neighborhood, comprised mostly of railroad men. The architecture of the district reflects the logical growth pattern. The district developed into a stable, cohesive neighborhood of multiple and single family detached houses with a mixture of architectural styles. It is the mixture of these styles and their adaptation as well as social-cultural cohesiveness that form the basis for the historic district. [Armory Park 74 ff, page 2.]

Tucson, in the late 19th and early 20th centuries, was in a period of architectural transition, with the Anglo styles influencing the previous Mexican traditions. This started out with a cosmetic treatment of the old local style. The railroad now afforded the wealthy Tucsonans access to Victorian detailing, classical Greek revival and a craving for the Queen Anne style. Many well preserved examples exist. The Queen Anne Douglass House [544 South 6th Avenue] and Whitaker House [404 South 6th Avenue] have the irregularity of plan and massing, the variety of color and texture, the projecting upper stories, bay windows and polygonal turrets, and other features which characterize this style.

The Anglo-Territorial style is represented in the Wells House [702 South 3rd Avenue] and the Dietz house [405 South 4th Avenue]. They are brick construction on rock foundations with wood eave trim. The windows have flat heads or segmental arches and the wooden porches have turned columns.

9 MAJOR BIBLIOGRAPHICA	L REFERENCES	- PAR STOLVE STREET
Armory Park 74 ff. Publis	shed by College of	Architecture,
University of Ariz		ites of Marson for the
Tucson Historical Sites. Historic Areas Com	mittee, September	
Copper, James F. The First School District 1,	st Hundred Years. 1	
10 GEOGRAPHICAL DATA	98	
ACREAGE OF NOMINATED PROPERTYUTM REFERENCES	. eg sam sam obsete	as all the second
A 1 2 5 03 5 8 0 35 6 4 ZONE EASTING NORTHING C 1 2 5 02 8 30 35 6 3	6,6,0 B 1,2 51 ZONE EAS	0,3 5, 80 3,5 6, 36, 0, 0
VERBAL BOUNDARY DESCRIPTION	0000 -112 0	<u> </u>
The northern boundary star		
runs west for 1 1/2 blocks 100, then continues west f	or (See continuation	on sheet)
Part Control of the C	(boo concanda	
LIST ALL STATES AND COUNTY SO SO		
LIST ALL STATES AND COUNTIES FO	R PROPERTIES OVERLAPPING S	STATE OR COUNTY BOUNDARIES
STATE	CODE COUNTY	CODE
STATE	CODE COUNTY	CODE
Carried State of Land Company of Account		a migrata total in control of
11 FORM PREPARED BY NAME / TITLE		
Mrs. Anna B. Laos, Preside	nt	DATE
Armory Park Neighborhood A	ssociation, Inc.	10/20/75 TELEPHONE
647 South 4th Avenue	to the second of the	602-623-4824
CITY OR TOWN		Arizona
12 STATE HISTORIC PRESERV	VATION OFFICER C	
	ICANCE OF THIS PROPERTY WIT	William Control of the Control of th
NATIONAL_X_	STATE	LOCAL
As the designated State Historic Preservation Offi hereby nominate this property for inclusion in the		
criteria and procedures set forth by the National P	ark Service.	
STATE HISTORIC PRESERVATION OFFICER SIGNATURE	florothe	y H Hall
TITLE	SHPB	DATE 4-28-76
FOR NPS USE ONLY		42 10 F + 2
oting	mcLuded in the national Re	DATE 2/30/76
DIRECTOR, OFFICE OF ARCHEOLOGY AND H	STORIC PRESERVATION	DATE 7.70.76
KEEPER OF THE NATIONAL REGISTER	my&	NIT 1.30.56

NATIONAL REGISTER OF HISTORIC PLACES INVENTORY -- NOMINATION FORM

FOR NPS USE ONLY

RECEIVED

MAY 3 1976

DATE ENTERED

JUL 3 0 1976

CONTINUATION SHEET

ITEM NUMBER

PAGE

2

The traditional Mexican style can be seen in the Guzauskas House [245 South 4th Avenue], the Keinow Apartments [600 South 5th Avenue], and the Velasco House [471 South Stone Avenue].

Mission style is shown in the Safford School and the Hildebrand House [525 South 6th Avenue].

Trost's Sullivanesque style is shown in the Davis House [3]] [422 South 5th Avenue] and the Healy House [324 South 6th Avenue].

The Weinsapple House [826 South 2nd Avenue] and the Sayre House [521 South 6th Avenue] are in the Bungalow style.

The Armory Park neighborhood grew primarily along 3rd and 4th Avenues in the late 1880s, in close proximity to the railroad. In 1902, as the neighborhood began to establish itself, portions of the Military Plaza were sold by the City and the remainder was converted into a public park with its new Carnegie Library. Scattered construction had already reached 17th Street and by 1909 the area had been developed just past 18th Street.

The trolley played a very important part in the development of Armory Park district. It was started in the early 1900s, beginning its route from the downtown business district south on Stone Avenue to 17th Street. It proceeded on 17th to 4th Avenue and then north on 4th to the downtown area. In this simple loop, the residents of Armory Park had complete access to the business district, social activities, churches, and the University of Arizona.

Safford School is the hub of the Armory Park area. It has been a school site since 1884. The original building was a brick Victorian of 2 stories and was some distance from the built-up portions of the city at the time. Parents were disturbed by the walking distance.

Many people of importance in the early development of Tucson lived in the Armory Park area. Henry Trost arrived in Tucson in 1898 and lived in the 500 block of South 6th Avenue. George Roskruge came to Tucson in early 1874 and was a surveyor by trade. He was Surveyor General of the Territory and was responsible for the grid pattern of the city as it was laid out in 1902. Roskruge married Lanna Wood in 1896. She was the

Form No. 10-300a (Rev. 10-74)

UNITED STATES DEPARTMENT OF THE INTERIOR NATIONAL PARK SERVICE

NATIONAL REGISTER OF HISTORIC PLACES INVENTORY -- NOMINATION FORM

FOR NPS USE ONLY

RECEIVED MI

MAY 3 1976

DATE ENTERED

JUL 3 0 1976

CONTINUATION SHEET

ITEM NUMBER

8 PAGE

3

daughter of pioneer judge John S. Wood, who built his home at 327 South 4th Avenue, just around the corner from the Roskruge house. Next door was the home of William and Catherine Kitt at 319 South 4th Avenue. Ben Daniels, who lived at 647 South 4th Avenue, was the first U.S.Marshal of Arizona and was later Sheriff of Tucson. Daniels was in the Rough Riders and Theodore Roosevelt is said to have been a guest at his house. In 1908 Territorial Senator Eugene F. Ives built his home at 600 South 5th Avenue. Many families moved to the Armory Park area because of their work with the railroad. Constant Weinzapfel, Ramon Pesquiria, Jose Highera, and Lewis Menager are just a few of the railroad men whose families are still living in the district.

Throughout all these years the neighborhood has remained relatively unchanged. It is a vital inner-city neighborhood which never declined to an undesirable status. The threat of freeways and the encroachment of high-rise construction have been stopped. Heavy commercial trucks and buses have been rerouted away from the residential streets. Many of the homes have been are being restored. The neighborhood has retained its vitality and its character.

Form No 10 300a (Rev. 10-74)

UNITED STATES DEPARTMENT OF THE INTERIOR NATIONAL PARK SERVICE

NATIONAL REGISTER OF HISTORIC PLACES INVENTORY -- NOMINATION FORM

FOR NPS USE ONLY

MAY 3 1976.

RECEIVED

DATE ENTERED JUL 3 0 1976

CONTINUATION SHEET

ITEM NUMBER 9

PAGE 3

The Arizona Daily Star. Lifestyle, Sunday September 15, 1974. Written by Edith Armstrong. "Old Neighborhoods Too Tough To Die". Section F page 1.

The Arizona Daily Star. Modern Living. Sunday May 18, 1975. Written by June C. Martin. "Victorian Touches Dressed Up Houses." Section H page 1.

The Arizona Daily Star. Sunday May 18, 1975. Written by Edith Armstrong. "Once A Dazzler, Marble Bench Awaits Renewal." (Freeman/Maybeck Memorial Bench) Section B page 3.

The Arizona Daily Star. Sunday May 18, 1975. Written by June C. Martin. "Homes Tour To Benefit Bench Restoration Fund." Section B page 3.

A Brief History of Street Railways in Tucson, Arizona. Written by John A. Haney and Cirino G. Scavone. Published by the Tucson Corral of the Westerners. Spring 1971 No. 23. The Smoke Signal.

NATIONAL REGISTER OF HISTORIC PLACES INVENTORY -- NOMINATION FORM

RECEIVED MAY 3 1976

DATE ENTERED JUL 3 0 1976

CONTINUATION SHEET Geog. Data ITEM NUMBER 10 PAGE 1


Verbal Boundary Description

2 blocks to South Scott then north to Ochoa then west to Stone then south on Stone to 17th St. excluding the following lots of blocks in the City of Tucson:

Block 225, Lots 2,3,6,8,9,12,13 Block 226, Lots 2,3,4,5,6,7, 9 Block 231, Lots 3, 8, 14, 15 Block 232, Lots 2, 3, 7 Block 238, Lots 7, 10, 11 Block 239, Lot 9

then east on 17th Street to 6th Avenue then south on 6th Avenue to 18th Street, then east on 18th Street to 4th Avenue then south on 4th Avenue to 19th Street then east on 19th Street to 2nd Avenue then north on 2nd Avenue to 16th Street, then west on 16th Street to Third Avenue then north on 3rd Avenue to 12th Street and the point of beginning.





Form No. 10-301a (Pev. 10-7)

UNITED STATES DEPARTMENT OF THE INTERIOR NATIONAL PARK SERVICE

NATIONAL REGISTER OF HISTORIC PLACES PROPERTY PHOTOGRAPH FORM

FOR NPS USE ONLY

RECEIVED MAY 3 1976

DATE ENTERED JUL 3 0 1976

SEE INSTRUCTIONS IN HOW TO COMPLETE NATIONAL REGISTER FORMS

TYPE ALL ENTRIES ENCLOSE WITH PHOTOGRAPH

1 NAME

HISTORIC

Armory Park Historic Residential District

AND/OR COMMON

Same

2 LOCATION

CITY, TOWN

Tucson

VICINITY OF

COUNTY

Pima

STATE Arizona

3 PHOTO REFERENCE

PHOTO CREDIT Mr. Michael Morse

DATE OF PHOTO September 2, 1975

NEGATIVE FILED AT Armory Park Neighborhood Assoc., Inc.

4 IDENTIFICATION

DESCRIBE VIEW, DIRECTION, ETC. IF DISTRICT, GIVE BUILDING NAME & STREET

РНОТО NO 1

Tucson Public Library 200 S. 6th. Ave.

Front view



Form No. 10-301a (Pev. 10-7 a)

UNITED STATES DEPARTMENT OF THE INTERIOR
NATIONAL PARK SERVICE

NATIONAL REGISTER OF HISTORIC PLACES PROPERTY PHOTOGRAPH FORM

RECEIVED MAY 3 1976

DATE ENTERED JUL 3 0 1976

SEE INSTRUCTIONS IN HOW TO COMPLETE NATIONAL REGISTER FORMS

TYPE ALL ENTRIES ENCLOSE WITH PHOTOGRAPH

1 NAME

HISTORIC

Armory Park Historic Residential District

AND/OR COMMON

Same

2 LOCATION

CITY, TOWN

Tucson

___VICINITY OF

COUNTY Pima

STATE Arizona

3 PHOTO REFERENCE

PHOTO CREDIT Mr. Michael Morse

DATE OF PHOTO September 2, 1975

NEGATIVE FILED AT Armory Park Neighborhood Assoc., Inc.

4 IDENTIFICATION

DESCRIBE VIEW, DIRECTION, ETC. IF DISTRICT, GIVE BUILDING NAME & STREET

РНОТО NO

Freeman/Maybeck Memorial Bench view from slightly south. 200 So. 6th. Ave.



Form No. 10-301a (Rev. 10-7)

UNITED STATES DEPARTMENT OF THE INTERIOR
NATIONAL PARK SERVICE

NATIONAL REGISTER OF HISTORIC PLACES PROPERTY PHOTOGRAPH FORM

FOR NPS USE ONLY

RECEIVED MAY 3 1976

DATE ENTERED JUL 3 0 1976

SEE INSTRUCTIONS IN HOW TO COMPLETE NATIONAL REGISTER FORMS

TYPE ALL ENTRIES ENCLOSE WITH PHOTOGRAPH

1 NAME

HISTORIC Armory Park Historic Residential District

AND/OR COMMON

Same

2 LOCATION

CITY, TOWN Tucson

___VICINITY OF

COUNTY Pima

STATE Arizona

3 PHOTO REFERENCE

PHOTO CREDIT Mr. Michael Morse

DATE OF PHOTO September 2, 1975

NEGATIVE FILED AT Armory Park Neighborhood Assoc., Inc.

4 IDENTIFICATION

DESCRIBE VIEW, DIRECTION, ETC. IF DISTRICT, GIVE BUILDING NAME & STREET

PHOTO NO

Blenman Home Front view 204 So. Scott Ave.



Form No. 10-301a (Pev. 10-7-)

UNITED STATES DEPARTMENT OF THE INTERIOR NATIONAL PARK SERVICE

NATIONAL REGISTER OF HISTORIC PLACES PROPERTY PHOTOGRAPH FORM

FOR NPS USE ONLY
RECEIVED MAY 3 1976

DATE ENTERED JUL 3 0 1976

SEE INSTRUCTIONS IN HOW TO COMPLETE NATIONAL REGISTER FORMS

TYPE ALL ENTRIES ENCLOSE WITH PHOTOGRAPH

1 NAME

HISTORIC

Armory Park Historic Residential District

AND/OR COMMON

Same

2 LOCATION

CITY, TOWN

Tucson

_VICINITY OF

COUNTY Pima

STATE Arizona

3 PHOTO REFERENCE

PHOTO CREDIT Mr. Michael Morse

DATE OF PHOTO September 2, 1975

NEGATIVE FILED AT Armory Park Neighborhood Assoc., Inc.

4 IDENTIFICATION

DESCRIBE VIEW, DIRECTION, ETC. IF DISTRICT, GIVE BUILDING NAME & STREET

PHOTO NO

Healy House 324 So. 6th. Ave.

Front view



Form No. 10-301a (Pev. 10-7-)

UNITED STATES DEPARTMENT OF THE INTERIOR
NATIONAL PARK SERVICE

NATIONAL REGISTER OF HISTORIC PLACES PROPERTY PHOTOGRAPH FORM

FOR NPS USE ONLY
RECEIVED MAY 3 1976

DATE ENTERED JUL 3 0 1976

SEE INSTRUCTIONS IN HOW TO COMPLETE NATIONAL REGISTER FORMS

TYPE ALL ENTRIES ENCLOSE WITH PHOTOGRAPH

1 NAME

HISTORIC

Armory Park Historic Residential District

AND/OR COMMON

Same

2 LOCATION

CITY, TOWN Tucson

__VICINITY OF

COUNTY Pima

STATE Arizona

3 PHOTO REFERENCE

PHOTO CREDIT Mr. Michael Morse

DATE OF PHOTO September 2, 1975

NEGATIVE FILED AT Armory Park Neighborhood Assoc., Inc.

4 IDENTIFICATION

DESCRIBE VIEW, DIRECTION, ETC. IF DISTRICT, GIVE BUILDING NAME & STREET

PHOTO NO

The Glenwood Hotel 343 So. Scott Ave.

343 So. Scott Ave. Southwest corner view



Form No. 10-301a (Pev. 10-7+)

UNITED STATES DEPARTMENT OF THE INTERIOR
NATIONAL PARK SERVICE

NATIONAL REGISTER OF HISTORIC PLACES PROPERTY PHOTOGRAPH FORM

RECEIVED MAY 3 1978

DATE ENTERED JUL 3 0 1976

SEE INSTRUCTIONS IN HOW TO COMPLETE NATIONAL REGISTER FORMS

TYPE ALL ENTRIES ENCLOSE WITH PHOTOGRAPH

1 NAME

HISTORIC

Armory Park Historic Residential District

AND/OR COMMON

Same

2 LOCATION

CITY TOWN Tucson

__VICINITY OF

COUNTY Pima

STATE Arizona

3 PHOTO REFERENCE

PHOTO CREDIT Mr. Michael Morse

DATE OF PHOTO September 2, 1975

NEGATIVE FILED AT Armory Park Neighborhood Assoc., Inc.

4 IDENTIFICATION

DESCRIBE VIEW, DIRECTION, ETC. IF DISTRICT, GIVE BUILDING NAME & STREET

рното по 6

Immaculate Heart Academy 35 E. 15th. Street

View from northsouth



Form No. 10-301a (Pev. 10-7'a)

UNITED STATES DEPARTMENT OF THE INTERIOR NATIONAL PARK SERVICE

NATIONAL REGISTER OF HISTORIC PLACES PROPERTY PHOTOGRAPH FORM

FOR NPS USE ONLY

RECEIVED MAY 3 1976

DATE ENTERED

JUL 3 0 1976

SEE INSTRUCTIONS IN HOW TO COMPLETE NATIONAL REGISTER FORMS

TYPE ALL ENTRIES ENCLOSE WITH PHOTOGRAPH

1 NAME

HISTORIC Armory Park Historic Residential District

AND/OR COMMON

Same

2 LOCATION

CITY. TOWN Tucson

__VICINITY OF

COUNTY Pima

STATE Arizona

3 PHOTO REFERENCE

PHOTO CREDIT Mr. Michael Morse

DATE OF PHOTO

NEGATIVE FILED AT Armory Park Neighborhood Assoc., Inc.

4 IDENTIFICATION

Velasco House Front view 471 So. Stone Ave.

РНОТО NO 7



UNITED STATES DEPARTMENT OF THE INTERIOR NATIONAL PARK SERVICE

NATIONAL REGISTER OF HISTORIC PLACES PROPERTY PHOTOGRAPH FORM

FOR NPS USE ONLY

RECEIVED MAY 3 1976

DATE ENTERED JUL 3 0 1976

SEE INSTRUCTIONS IN HOW TO COMPLETE NATIONAL REGISTER FORMS

TYPE ALL ENTRIES ENCLOSE WITH PHOTOGRAPH

1 NAME

HISTORIC Armory Park Historic Residential District

AND/OR COMMON

Same

2 LOCATION

CITY. TOWN Tucson

_VICINITY OF

COUNTY Pima

STATE Arizona

3 PHOTO REFERENCE

PHOTO CREDIT Mr. Michael Morse

DATE OF PHOTO September 2, 1975

NEGATIVE FILED AT Armory Park Neighborhood Assoc., Inc.

4 IDENTIFICATION

DESCRIBE VIEW, DIRECTION, ETC. IF DISTRICT, GIVE BUILDING NAME & STREET

рното по 8

Bernard/Ybarra Home 428 So. 3rd. Ave.

Front view



UNITED STATES DEPARTMENT OF THE INTERIOR NATIONAL PARK SERVICE

NATIONAL REGISTER OF HISTORIC PLACES PROPERTY PHOTOGRAPH FORM

FOR NPS USE ONLY

RECEIVED MAY 3 1976

DATE ENTERED JUL 3 0 1976

SEE INSTRUCTIONS IN HOW TO COMPLETE NATIONAL REGISTER FORMS TYPE ALL ENTRIES ENCLOSE WITH PHOTOGRAPH

P. 18 44 -

1 NAME

HISTORIC Armory Park Historic Residential District

AND/OR COMMON

Same

2 LOCATION

CITY. TOWN Tucson

___VICINITY OF

COUNTY Pima

STATE Arizona

3 PHOTO REFERENCE

PHOTO CREDIT Mr. Michael Morse

1117 160

DATE OF PHOTO September 2, 1975

NEGATIVE FILED AT Armory Park Neighborhood Assoc., Inc.

4 IDENTIFICATION

DESCRIBE VIEW, DIRECTION, ETC. IF DISTRICT, GIVE BUILDING NAME & STREET

Normart Home
438 So. 3rd. Ave. View fron Southwest



Form No. 10-301a

UNITED STATES DEPARTMENT OF THE INTERIOR
NATIONAL PARK SERVICE

NATIONAL REGISTER OF HISTORIC PLACES PROPERTY PHOTOGRAPH FORM

RECEIVED MAY 3 1975

DATE ENTERED JUL 3 0 1976

SEE INSTRUCTIONS IN HOW TO COMPLETE NATIONAL REGISTER FORMS

TYPE ALL ENTRIES ENCLOSE WITH PHOTOGRAPH

1 NAME

HISTORIC Armory Park Historic Residential District

AND/OR COMMON

Same

2 LOCATION

CITY, TOWN Tucson

___VICINITY OF

COUNTY Pima

STATE Arizona

3 PHOTO REFERENCE

PHOTO CREDIT _Michael Morse

DATE OF PHOTO September 2, 1975

NEGATIVE FILED AT Armory Park Neighborhood Assoc., Inc.

4 IDENTIFICATION

DESCRIBE VIEW, DIRECTION, ETC. IF DISTRICT, GIVE BUILDING NAME & STREET

рното по 10

Lee/Cutler Home 620 So. 3rd. Ave.

View from the Southwest



(Pev 10 7 i)

UNITED STATES DEPARTMENT OF THE INTERIOR NATIONAL PARK SERVICE

NATIONAL REGISTER OF HISTORIC PLACES PROPERTY PHOTOGRAPH FORM

FOR NPS USE ONLY

RECEIVED MAY 9

JUL 3 0 1976

1976

DATE ENTERED

SEE INSTRUCTIONS IN HOW TO COMPLETE NATIONAL REGISTER FORMS

TYPE ALL ENTRIES ENCLOSE WITH PHOTOGRAPH



HISTORIC Armory Park Historic Residential District

AND/OR COMMON

Same

LOCATION

CITY TOWN Tueson

___VICINITY OF

COUNTY Pima

STATE Arizona

PHOTO REFERENCE

PHOTO CREDIT Mr. Michael Morse

DATE OF PHOTO 11

NEGATIVE FILED AT Armory Park Neighborhood Assoc., Inc.

IDENTIFICATION

Galloway Home Front view
630 So. 3rd. Ave.

GIN SOO RIES DUNG

Form No 10 301a (Pev 10 7 d)

UNITED STATES DEPARTMENT OF THE INTERIOR NATIONAL PARK SERVICE

NATIONAL REGISTER OF HISTORIC PLACES PROPERTY PHOTOGRAPH FORM

RECEIVED MAY 3 1976

DATE ENTERED JUL 3 0 1978

SEE INSTRUCTIONS IN HOW TO COMPLETE NATIONAL REGISTER FORMS

TYPE ALL ENTRIES ENCLOSE WITH PHOTOGRAPH

NAME

HISTORIC Armory Park Historic Residential District

AND/OR COMMON Same

LOCATION

CITY TOWN Tucson

_VICINITY OF

COUNTY Pima

STATE Arizona

PHOTO REFERENCE

PHOTO CREDIT Mr. Michael Morse

DATE OF PHOTO September 2, 1975

NEGATIVE FILED AT Armory Park Neighborhood Assoc., Inc.

IDENTIFICATION

701 So. 3rd. Ave.

DESCRIBE VIEW, DIRECTION, ETC. IF DISTRICT, GIVE BUILDING NAME & STREET

Gin Soo Dung Market

Front view



Form No 10 301a (Sev. 10 7a)

UNITED STATES DEPARTMENT OF THE INTERIOR NATIONAL PARK SERVICE

NATIONAL REGISTER OF HISTORIC PLACES PROPERTY PHOTOGRAPH FORM

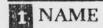
FOR NPS USE ONLY

RECEIVED MAY 3 1976

DATE ENTERED

JUL 3 0 1976

SEE INSTRUCTIONS IN HOW TO COMPLETE NATIONAL REGISTER FORMS TYPE ALL ENTRIES ENCLOSE WITH PHOTOGRAPH



HISTORIC Armory Park Historic Residential District

AND/OR COMMON

Same



CITY TOWN Tucson

_VICINITY OF

COUNTY Pima

STATE Arizona

PHOTO REFERENCE

PHOTO CREDIT Mr. Michael Morse

DATE OF PHOTO September 2, 1975

NEGATIVE FILED AT Armory Park Neighborhood Assoc., Inc.

IDENTIFICATION

DESCRIBE VIEW, DIRECTION, ETC. IF DISTRICT, GIVE BUILDING NAME & STREET

Front view

803 So. 3rd. Ave.

Martin Home



Form No. 10 301a (Pev. 10.7.)

UNITED STATES DEPARTMENT OF THE INTERIOR NATIONAL PARK SERVICE

NATIONAL REGISTER OF HISTORIC PLACES PROPERTY PHOTOGRAPH FORM

FOR NPS USE ONLY

RECEIVED MAY 3 1976

DATE ENTERED

JUL 3 0 1976

SEE INSTRUCTIONS IN HOW TO COMPLETE NATIONAL REGISTER FORMS

TYPE ALL ENTRIES ENCLOSE WITH PHOTOGRAPH

1 NAME

HISTORIC Armory Park Historic Residential District

AND/OR COMMON

Same

LOCATION

CITY TOWN Tucson

_VICINITY OF

COUNTY Pima

STATE Arizo na

PHOTO REFERENCE

PHOTO CREDIT Mr. Michael Morse

DATE OF PHOTO Nobember 2, 1975

NEGATIVE FILED AT Armory Park Neighborhood Assoc., Inc.

IDENTIFICATION

Laos Home Side view looking north 647 So. 4th. Ave.



(Pev 10 7 d)

UNITED STATES DEPARTMENT OF THE INTERIOR NATIONAL PARK SERVICE

NATIONAL REGISTER OF HISTORIC PLACES PROPERTY PHOTOGRAPH FORM

FOR NPS USE ONLY

RECEIVED MAY 3 1976

DATE ENTERED JUL 3 0 1976

SEE INSTRUCTIONS IN HOW TO COMPLETE NATIONAL REGISTER FORMS

TYPE ALL ENTRIES ENCLOSE WITH PHOTOGRAPH

I NAME

HISTORIC

Armory Park Historic Residential District

AND/OR COMMON

Same

LOCATION

CITY. TOWN 1

Tucson _____VICINITY OF

COUNTY Pima

STATE Ari zona

PHOTO REFERENCE

PHOTO CREDIT Mr. Michael Morse

DATE OF PHOTO September 2, 1975

NEGATIVE FILED AT Armory Park Neighborhood Assoc., Inc.

IDENTIFICATION

DESCRIBE VIEW DIRECTION, ETC. IF DISTRICT, GIVE BUILDING NAME & STREET

Weinzapfel/Brammeier Home

Front view looking southwest

PHOTO NO 15

620 So. 4th. Ave.



Form No. 10 301a. (Pev. 10.7a)

UNITED STATES DEPARTMENT OF THE INTERIOR NATIONAL PARK SERVICE

NATIONAL REGISTER OF HISTORIC PLACES PROPERTY PHOTOGRAPH FORM

FOR NPS USE ONLY

MAY 3

RECEIVED

1976

DATE ENTERED

JUL 3 0 1976

SEE INSTRUCTIONS IN HOW TO COMPLETE NATIONAL REGISTER FORMS TYPE ALL ENTRIES ENCLOSE WITH PHOTOGRAPH

NAME

HISTORIC

Armory Park Historic Residential District

AND/OR COMMON

Same



LOCATION

CITY TOWN Tucson

VICINITY OF

COUNTY Pima

STATE Arizona



PHOTO REFERENCE

PHOTO CREDIT Mr. Michael Morse

DATE OF PHOTO November 2, 1975

NEGATIVE FILED AT Armory Park Neighborhood Assoc,, Inc.

IDENTIFICATION

DESCRIBE VIEW, DIRECTION, ETC. IF DISTRICT, GIVE BUILDING NAME & STREET

Wood House Front view looking northeast 327 So. 4th. Ave.



Form No 10 301a (Sev 10 7.)

UNITED STATES DEPARTMENT OF THE INTERIOR NATIONAL PARK SERVICE

NATIONAL REGISTER OF HISTORIC PLACES PROPERTY PHOTOGRAPH FORM

FOR NPS USE ONLY

RECEIVED MAY 3 1976

JUL 3 0 1976

DATE ENTERED

SEE INSTRUCTIONS IN HOW TO COMPLETE NATIONAL REGISTER FORMS TYPE ALL ENTRIES ENCLOSE WITH PHOTOGRAPH



HISTORIC Armory Park Historic Residential District

AND/OR COMMON

Same

LOCATION

CITY TOWN Tucson

__VICINITY OF

COUNTY Pima

STATE Arizona

PHOTO REFERENCE

PHOTO CREDIT Mr. Michael Morse

DATE OF PHOTO September 2, 1975

NEGATIVE FILED AT Armory Park Neighborhood Assoc., Inc.

IDENTIFICATION

DESCRIBE VIEW, DIRECTION, ETC. IF DISTRICT, GIVE BUILDING NAME & STREET

Front view

Kitt/Peterson Home 319 So. 4th. Ave.

РНОТО NO



UNITED STATES DEPARTMENT OF THE INTERIOR NATIONAL PARK SERVICE

NATIONAL REGISTER OF HISTORIC PLACES PROPERTY PHOTOGRAPH FORM

FOR NPS USE ONLY

RECEIVED MAY 2 1976

DATE ENTERED JUL 3 0 1976

SEE INSTRUCTIONS IN HOW TO COMPLETE NATIONAL REGISTER FORMS

TYPE ALL ENTRIES -- ENCLOSE WITH PHOTOGRAPH

1 NAME

HISTORIC

ARMORY PARK HISTORIC RESIDENTIAL DISTRICT

AND/OR COMMON

2 LOCATION

CITY, TOWN

Tucson

__VICINITY OF

COUNTY

STATE

3 PHOTO REFERENCE

PHOTO CREDIT

Michael Morse

DATE OF PHOTO

11/2/75

NEGATIVE FILED AT Armory Park Neighborhood Assn., Inc.

4 IDENTIFICATION

DESCRIBE VIEW, DIRECTION, ETC. IF DISTRICT, GIVE BUILDING NAME & STREET

PHOTO NO.

Safford School 300 South 5th Avenue



UNITED STATES DEPARTMENT OF THE INTERIOR NATIONAL PARK SERVICE

NATIONAL REGISTER OF HISTORIC PLACES PROPERTY PHOTOGRAPH FORM

FOR NPS USE ONLY

RECEIVED

MAY 3 1970

DATE ENTERED

JUL 3 0 1976

SEE INSTRUCTIONS IN HOW TO COMPLETE NATIONAL REGISTER FORMS

TYPE ALL ENTRIES ENCLOSE WITH PHOTOGRAPH



HISTORIC

Armory Park Historic Residential District

AND/OR COMMON

Same



LOCATION

CITY TOWN Tucson

___VICINITY OF

COUNTY Pima

STATE Arizona



PHOTO REFERENCE

CHOTO CREDIT Mr. Michael Morse

DATE OF PHOTO November 2, 1975

NEGATIVE FILED AT Armory Park Neighborhood Assoc. Inc.



IDENTIFICATION

Roskruge/Culin Home Front view 318 East 13th. St.



Form No 10 301a (Pev 10-7.)

UNITED STATES DEPARTMENT OF THE INTERIOR NATIONAL PARK SERVICE

NATIONAL REGISTER OF HISTORIC PLACES PROPERTY PHOTOGRAPH FORM

FOR NPS USE ONLY

RECEIVED MAY 3 1976

DATE ENTERED 2 JUL 3 0 1976

SEE INSTRUCTIONS IN HOW TO COMPLETE NATIONAL REGISTER FORMS

TYPE ALL ENTRIES ENCLOSE WITH PHOTOGRAPH

NAME

HISTORIC

Armory Park Historic Residential District

AND/OR COMMON

Same



LOCATION

CITY TOWN Tucson

__VICINITY OF

COUNTY Pima

STATE Arizona



PHOTO REFERENCE

PHOTO CREDIT

Mr. Michael Morse

DATE OF PHOTO November 2, 1975

NEGATIVE FILED AT

Armory Park Neighborhood Assoc., Inc.



IDENTIFICATION

DESCRIBE VIEW, DIRECTION, ETC. IF DISTRICT, GIVE BUILDING NAME & STREET

РНОТО NO 20

Halladay/Clum/Behavior Associates. 330 East 13th. St.

Front view



UNITED STATES DEPARTMENT OF THE INTERIOR
NATIONAL PARK SERVICE

NATIONAL REGISTER OF HISTORIC PLACES PROPERTY PHOTOGRAPH FORM

FOR NPS USE ONLY

RECEIVED

MAY 3 1976

JUL 3 0 1976

DATE ENTERED

SEE INSTRUCTIONS IN HOW TO COMPLETE NATIONAL REGISTER FORMS

TYPE ALL ENTRIES ENCLOSE WITH PHOTOGRAPH

1. NAME

HISTORIC

Armory Park Historic Residential District

AND/OR COMMON

Same

2 LOCATION

CITY. TOWN Tucson

___VICINITY OF

COUNTY Pima

STATE Arizona

3 PHOTO REFERENCE

PHOTO CREDIT Mr. Michael Morse

DATE OF PHOTO September 2, 1975

NEGATIVE FILED AT Armory Park Neighborhood Assoc., Inc.

4 IDENTIFICATION

DESCRIBE VIEW, DIRECTION, ETC. IF DISTRICT, GIVE BUILDING NAME & STREET

рното мо 21

Ure Apartments 219 So. 4th. Ave.

Front view



UNITED STATES DEPARTMENT OF THE INTERIOR
 NATIONAL PARK SERVICE

NATIONAL REGISTER OF HISTORIC PLACES PROPERTY PHOTOGRAPH FORM

RECEIVED MAY 3 1978

DATE ENTERED

SEE INSTRUCTIONS IN HOW TO COMPLETE NATIONAL REGISTER FORMS

TYPE ALL ENTRIES -- ENCLOSE WITH PHOTOGRAPH

1 NAME

HISTORIC

ARMORY PARK HISTORIC RESIDENTIAL DISTRICT

AND/OR COMMON

2 LOCATION

CITY, TOWN

Tucson

__VICINITY OF

PimaCOUNT

Arizona

3 PHOTO REFERENCE

PHOTO CREDIT Michae

Michael Morse

DATE OF PHOTO

11/2/75

NEGATIVE FILED AT

Armory Park Neighborhood Assn., Inc.

4 IDENTIFICATION

DESCRIBE VIEW, DIRECTION, ETC. IF DISTRICT, GIVE BUILDING NAME & STREET

РНОТО NO.

Safford School
300 South 5th Avenue



UNITED STATES DEPARTMENT OF THE INTERIOR
NATIONAL PARK SERVICE

NATIONAL REGISTER OF HISTORIC PLACES PROPERTY PHOTOGRAPH FORM

FOR NPS USE ONLY

RECEIVED MAY 3

3 1976

DATE ENTERED

JUL 3 0 1976

SEE INSTRUCTIONS IN HOW TO COMPLETE NATIONAL REGISTER FORMS

TYPE ALL ENTRIES -- ENCLOSE WITH PHOTOGRAPH

1 NAME

HISTORIC

ARMORY PARK HISTORIC RESIDENTIAL DISTRICT

AND/OR COMMON

2 LOCATION

CITY, TOWN

Tucson

__VICINITY OF

Pima

Arizona

3 PHOTO REFERENCE

PHOTO CREDIT

Michael Morse

DATE OF PHOTO

11/2/75

NEGATIVE FILED AT

Armory Park Neighborhood Assn., Inc.

4 IDENTIFICATION

DESCRIBE VIEW, DIRECTION, ETC. IF DISTRICT, GIVE BUILDING NAME & STREET

PHOTO NO.

Safford School 300 South 5th Avenue



> UNITED STATES DEPARTMENT OF THE IN RIOR NATIONAL PARK SERVICE

NATIONAL REGISTER OF HISTORIC PLACES PROPERTY PHOTOGRAPH FORM

FOR NPS USE ONLY RECEIVED MAY 3 1976 DATE ENTERED

SEE INSTRUCTIONS IN HOW TO COMPLETE NATIONAL REGISTER FORMS TYPE ALL ENTRIES -- ENCLOSE WITH PHOTOGRAPH

NAME

HISTORIC

ARMORY PARK HISTORIC RESIDENTIAL DISTRICT

AND/OR COMMON

LOCATION

CITY, TOWN

Tucson

VICINITY OF

PHOTO REFERENCE

PHOTO CREDIT

Michael Morse

DATE OF PHOTO

11/2/75

NEGATIVE FILED AT Armory Park Neighborhood Assn.; Inc.

IDENTIFICATION

DESCRIBE VIEW, DIRECTION, ETC. IF DISTRICT, GIVE BUILDING NAME & STREET

PHOTO NO.

west side of South 3rd Avenue in 200 block



UNITED STATES DEPARTMENT OF THE INTERIOR
NATIONAL PARK SERVICE

NATIONAL REGISTER OF HISTORIC PLACES PROPERTY PHOTOGRAPH FORM

FOR NPS USE ONLY

RECEIVED MAY 3 1976

SEE INSTRUCTIONS IN HOW TO COMPLETE NATIONAL REGISTER FORMS

TYPE ALL ENTRIES -- ENCLOSE WITH PHOTOGRAPH

1 NAME

HISTORIC

ARMORY PARK HISTORIC RESIDENTIAL DISTRICT

AND/OR COMMON

2 LOCATION

CITY, TOWN

Tucson

___VICINITY OF

Pima

Arizona

3 PHOTO REFERENCE

PHOTO CREDIT

Michael Morse

DATE OF PHOTO

DATE ENTERED

11/2/75

NEGATIVE FILED AT

Armory Park Neighborhood Assn., Inc.

4 IDENTIFICATION

DESCRIBE VIEW, DIRECTION, ETC. IF DISTRICT, GIVE BUILDING NAME & STREET

PHOTO NO.

13th Street and South 4th Avenue looking NW



UNITED STATES DEPARTMENT OF THE INTERIOR NATIONAL PARK SERVICE

NATIONAL REGISTER OF HISTORIC PLACES PROPERTY PHOTOGRAPH FORM

FOR NPS USE ONLY

RECEIVED MAY 3 1976

JUL 3 0 1976

DATE ENTERED

SEE INSTRUCTIONS IN HOW TO COMPLETE NATIONAL REGISTER FORMS

TYPE ALL ENTRIES -- ENCLOSE WITH PHOTOGRAPH

1 NAME

HISTORIC

ARMORY PARK HISTORIC RESIDENTIAL DISTRICT

AND/OR COMMON

2 LOCATION

CITY, TOWN

__VICINITY OF

COUNTY

STATE

Tucson

Pima

Arizona

3 PHOTO REFERENCE

PHOTO CREDIT

Michael Morse

DATE OF PHOTO

11/2/75

NEGATIVE FILED AT

Armory Park Neighborhood Assn., Inc.

4 IDENTIFICATION

DESCRIBE VIEW, DIRECTION, ETC. IF DISTRICT, GIVE BUILDING NAME & STREET

PHOTO NO.

South 5th Avenue, 600 block, looking NW

26



UNITED STATES DEPARTMENT OF THE INTERIOR NATIONAL PARK SERVICE

NATIONAL REGISTER OF HISTORIC PLACES PROPERTY PHOTOGRAPH FORM

FOR NPS USE ONLY RECEIVED MAY 3 1976 JUL 3 0 1976

SEE INSTRUCTIONS IN HOW TO COMPLETE NATIONAL REGISTER FORMS TYPE ALL ENTRIES -- ENCLOSE WITH PHOTOGRAPH

NAME

HISTORIC

Armory Park Historic District

AND/OR COMMON

LOCATION

CITY, TOWN Tucson

VICINITY OF

COUNTY Pima

DATE ENTERED

STATE Arizona

PHOTO REFERENCE

PHOTO CREDIT

Arizona State Parks Board

DATE OF PHOTO May 1975

NEGATIVE FILED AT

Arizona State Parks Board

IDENTIFICATION

DESCRIBE VIEW, DIRECTION, ETC. IF DISTRICT, GIVE BUILDING NAME & STREET 14th and 6th Ave. looking northwest PHOTO NO.



UNITED STATES DEPARTMENT OF THE IN RIOR NATIONAL PARK SERVICE

NATIONAL REGISTER OF HISTORIC PLACES PROPERTY PHOTOGRAPH FORM

POR NPS USE ONLY
RECEIVED MAY 3 1976

DATE ENTERED JUL 3 0 1976

SEE INSTRUCTIONS IN HOW TO COMPLETE NATIONAL REGISTER FORMS

TYPE ALL ENTRIES -- ENCLOSE WITH PHOTOGRAPH

1 NAME

HISTORIC

Armory Park Historic District

AND/OR COMMON

2 LOCATION

CITY, TOWN

__VICINITY OF

COUNTY

STATE

Arizona

3 PHOTO REFERENCE

Tucson

PHOTO CREDIT

Arizona State Parks Board

DATE OF PHOTO

May 1975

NEGATIVE FILED AT

Arizona State Parks Board


4 IDENTIFICATION

DESCRIBE VIEW, DIRECTION, ETC. IF DISTRICT, GIVE BUILDING NAME & STREET

PHOTO NO.

15th and 6th Ave. looking southeast

28



#29

NPS Number 9-30.76


Title: Among Parks Historic Residential Dist.

Dema Co., Augma

Loc. see below

PROPERTY OF THE NATIONAL REGISTER

Orwary Park 14th and 5th pre Lothing SE



UNITED STATES DEPARTMENT OF THE INTERIOR
NATIONAL PARK SERVICE

NATIONAL REGISTER OF HISTORIC PLACES PROPERTY PHOTOGRAPH FORM

FOR NPS USE ONLY

RECEIVED

MAY 3 1976

DATE ENTERED

JUL 3 0 1976

SEE INSTRUCTIONS IN HOW TO COMPLETE NATIONAL REGISTER FORMS TYPE ALL ENTRIES -- ENCLOSE WITH PHOTOGRAPH

1 NAME

HISTORIC

Armory Park Historic District

AND/OR COMMON

2 LOCATION

CITY, TOWN

_VICINITY OF

COUNTY

STATE

Arizona

3 PHOTO REFERENCE

Tucson

PHOTO CREDIT

Arizona State Parks Board

DATE OF PHOTO

May 1975

NEGATIVE FILED AT

Arizona State Parks Board

4 IDENTIFICATION

DESCRIBE VIEW, DIRECTION, ETC. IF DISTRICT, GIVE BUILDING NAME & STREET

рното No. 30

xxxxxxxxxxxx 15th and 4th Ave., looking southeast



UNITED STATES DEPARTMENT OF THE INTERIOR NATIONAL PARK SERVICE

NATIONAL REGISTER OF HISTORIC PLACES PROPERTY PHOTOGRAPH FORM

FOR NPS USE ONLY

RECEIVED

MAY 3 1976

JUL 3 0 1976

DATE ENTERED

SEE INSTRUCTIONS IN HOW TO COMPLETE NATIONAL REGISTER FORMS

TYPE ALL ENTRIES -- ENCLOSE WITH PHOTOGRAPH

1 NAME

HISTORIC

Armory Park Historic District

AND/OR COMMON

2 LOCATION

CITY, TOWN

___VICINITY OF

COUNTY

STATE

Arizona

3 PHOTO REFERENCE

Tucson

PHOTO CREDIT

Arizona State Parks Board

DATE OF PHOTO

May 1975

NEGATIVE FILED AT

Arizona State Parks Board

4 IDENTIFICATION

DESCRIBE VIEW, DIRECTION, ETC. IF DISTRICT, GIVE BUILDING NAME & STREET 13th St. & 3d Ave., looking southwest

РНОТО NO. 31



UNITED STATES DEPARTMENT OF THE INTERIOR
NATIONAL PARK SERVICE

NATIONAL REGISTER OF HISTORIC PLACES PROPERTY PHOTOGRAPH FORM

FOR NPS USE ONLY

RECEIVED

MAY 3 1976

DATE ENTERED

JUL 3 0 1976

SEE INSTRUCTIONS IN HOW TO COMPLETE NATIONAL REGISTER FORMS TYPE ALL ENTRIES -- ENCLOSE WITH PHOTOGRAPH

1 NAME

HISTORIC

Armory Park Historic District

AND/OR COMMON

2 LOCATION

CITY, TOWN

___VICINITY OF

COUNTY

STATE

Arizona

3 PHOTO REFERENCE

PHOTO CREDIT

Arizona State Parks Board

DATE OF PHOTO

May 1975

NEGATIVE FILED AT

Arizona State Parks Board

4 IDENTIFICATION

DESCRIBE VIEW, DIRECTION, ETC. IF DISTRICT, GIVE BUILDING NAME & STREET

Tucson

РНОТО NO.

12th St. & Scott Scottish Rite, looking west, Inventory #91

32



UNITED STATES DEPARTMENT OF THE INTERIOR
NATIONAL PARK SERVICE

NATIONAL REGISTER OF HISTORIC PLACES PROPERTY PHOTOGRAPH FORM

FOR NPS USE ONLY

RECEIVED

MAY 12 1976

DATE ENTERED

JUL 3 0 1976

SEE INSTRUCTIONS IN HOW TO COMPLETE NATIONAL REGISTER FORMS TYPE ALL ENTRIES -- ENCLOSE WITH PHOTOGRAPH

1 NAME

HISTORIC

Armory Park Historic Residential District

AND/OR COMMON

2 LOCATION

CITY, TOWN

___VICINITY OF

COUNTY Pima STATE

3 PHOTO REFERENCE

Tucson

PHOTO CREDIT

Arizona State Parks Board

DATE OF PHOTO

April 1976

NEGATIVE FILED AT

Arizona State Parks Board

4 IDENTIFICATION

DESCRIBE VIEW, DIRECTION, ETC. IF DISTRICT, GIVE BUILDING NAME & STREET

РНОТО NO. 33

intrusion
East side of 6th Ave. between 17th & 18th Sts.
looking WSW



UNITED STATES DEPARTMENT OF THE INTERIOR
NATIONAL PARK SERVICE

NATIONAL REGISTER OF HISTORIC PLACES PROPERTY PHOTOGRAPH FORM

FOR NPS USE ONLY
RECEIVED MAY 1 2 1976

DATE ENTERED JUL 3 0 1976

SEE INSTRUCTIONS IN HOW TO COMPLETE NATIONAL REGISTER FORMS

TYPE ALL ENTRIES -- ENCLOSE WITH PHOTOGRAPH

1 NAME

HISTORIC

Armory Park Historic Residential District

AND/OR COMMON

2 LOCATION

CITY, TOWN

___VICINITY OF

COUNTY

Arizona

3 PHOTO REFERENCE

Tucson

PHOTO CREDIT

Arizona State Parks Board

DATE OF PHOTO

April 1976

NEGATIVE FILED AT

Arizona State Parks Board

4 IDENTIFICATION

DESCRIBE VIEW, DIRECTION, ETC. IF DISTRICT, GIVE BUILDING NAME & STREET

рното по34

intrusion west side of 4th Ave. between 16th & 17th Sts. looking west



UNITED STATES DEPARTMENT OF THE INTERIOR
NATIONAL PARK SERVICE

NATIONAL REGISTER OF HISTORIC PLACES PROPERTY PHOTOGRAPH FORM

RECEIVED MAY 1 2 1976

DATE ENTERED JUL 3 0 1976

SEE INSTRUCTIONS IN HOW TO COMPLETE NATIONAL REGISTER FORMS

TYPE ALL ENTRIES -- ENCLOSE WITH PHOTOGRAPH

1 NAME

HISTORIC

Armory Park Historic Residential District

AND/OR COMMON

2 LOCATION

CITY, TOWN

Tucson

___VICINITY OF

COUNTY

STATE Arizona

3 PHOTO REFERENCE

PHOTO CREDIT

Arizona State Parks Board

DATE OF PHOTO

April 1976

NEGATIVE FILED AT

Arizona State Parks Board

4 IDENTIFICATION

DESCRIBE VIEW, DIRECTION, ETC. IF DISTRICT, GIVE BUILDING NAME & STREET

РНОТО NO. -35

intrusion

west side of 3d Ave. between 13th & 14th sts. looking west



UNITED STATES DEPARTMENT OF THE INTERIOR
NATIONAL PARK SERVICE

NATIONAL REGISTER OF HISTORIC PLACES PROPERTY PHOTOGRAPH FORM

FOR NPS USE ONLY

RECEIVED MAY 12 1976

JUL 3 0 1976

DATE ENTERED

SEE INSTRUCTIONS IN HOW TO COMPLETE NATIONAL REGISTER FORMS

TYPE ALL ENTRIES -- ENCLOSE WITH PHOTOGRAPH

1 NAME

HISTORIC

Armory Park Historic Residential District

AND/OR COMMON

2 LOCATION

CITY, TOWN

Tucson

__VICINITY OF

COUNTY

STATE Arizona

3 PHOTO REFERENCE

PHOTO CREDIT

Arizona State Parks Board

DATE OF PHOTO

36 April 1976

NEGATIVE FILED AT

Arizona State Parks Board

4 IDENTIFICATION

DESCRIBE VIEW, DIRECTION, ETC. IF DISTRICT, GIVE BUILDING NAME & STREET

PHOTO NO.

36

intrusion SW corner 13th St. & Scott Ave. looking we southwest

UNITED STATES DEPARTMENT OF THE INTERIOR NATIONAL PARK SERVICE

NATIONAL REGISTER OF HISTORIC PLACES PROPERTY MAP FORM

FOR NPS USE ONLY

RECEIVED

MAY 3 1976

DATE ENTERED JUL 3 0 1976

SEE INSTRUCTIONS IN HOW TO COMPLETE NATIONAL REGISTER FORMS TYPE ALL ENTRIES -- ENCLOSE WITH MAP

1 NAME

HISTORIC

Armory Park Historic Residential District

AND/OR COMMON

2 LOCATION

CITY, TOWN

Tucson

___VICINITY OF

COUNTY Pima

STATE Arizona

3 MAP REFERENCE

SOURCE

USGS

SCALE

1:24000

DATE 1971

4 REQUIREMENTS

TO BE INCLUDED ON ALL MAPS

- 1. PROPERTY BOUNDARIES
- 2. NORTH ARROW
- 3. UTM REFERENCES

National Register of Historic Places

Note to the record

Additional Documentation: 1989

United States Department of the Interior National Park Service

National Register of Historic Places Continuation Sheet

Section number Page	
Armory Park Historic Residential District	Pima County, ARIZONA
ADDITIONAL DOCUMENTATION APPROVAL	Keeper aug Shlagel Felerman 8 A0 8



ARIZONA STATE PARKS

800 W. WASHINGTON SUITE 415 PHOENIX, ARIZONA 85007 TELEPHONE 602-542-4174

ROSE MOFFORD

STATE PARKS BOARD MEMBERS

> JONI BOSH CHAIR PHOENIX

WILLIAM G. ROE VICE CHAIR TUCSON

> RONALD PIES SECRETARY TEMPE

ELIZABETH A. DRAKE

DEAN M. FLAKE SNOWFLAKE

DUANE MILLER

M. JEAN HASSELL STATE LAND COMMISSIONER

KENNETH E. TRAVOUS

COURTLAND NELSON

July 12, 1989

JUL 1 7 1989 NATIONAL REGISTER

Carol D. Shull
Chief of Registration
Keeper of the National Register
National Register of Historic Places
National Park Service
P.O. Box 37127
Washington, D.C. 20013-7127

RE: Tucson, Lee/Cutler House, 620 South Third Avenue, Property #83, Armory Park Historic Residential District.

Dear Ms. Shull:

We have received a letter from Mr. Michael Lex requesting an official name change to the National Register property referenced above. Mr. Lex purchased this property in 1988 and has been actively researching its history. His research indicates the builder and first occupants of the house were Joseph and Mae Sills. We have reviewed his documentation and conducted some research which corroborates his findings. Thus we support his request to rename the so-called "Lee/Cutler" house, naming it the "Sills" house in the National Register. I am enclosing copies of Mr. Lex's documentation and our correspondence with him for your review and files. We appreciate your consideration in this matter, if you have any questions please do not hesitate to contact me.

Sincerely.

Robert W. Munson Architectural Historian

for Shereen Lerner, Ph.D. State Historic Preservation Officer

Encl.

UNITED STATES DEPARTMENT OF THE INTERIOR NATIONAL PARK SERVICE

NATIONAL REGISTER OF HISTORIC PLACES EVALUATION/RETURN SHEET

REQUESTED ACTION: ADDITIONAL DOCUMENTATION PROPERTY Armory Park Historic Residential District NAME: MULTIPLE NAME: STATE & COUNTY: ARIZONA, Pima DATE RECEIVED: 7/17/89 DATE OF PENDING LIST: DATE OF 16TH DAY: DATE OF 45TH DAY: 8/31/89 DATE OF WEEKLY LIST: REFERENCE NUMBER: 76000378 NOMINATOR: STATE REASONS FOR REVIEW: APPEAL: N DATA PROBLEM: N LANDSCAPE: N LESS THAN 50 YEARS: OTHER: M PDIL: N PERIOD: N PROGRAM UNAPPROVED: N REQUEST: N SAMPLE: N SLR DRAFT: N NATIONAL: N COMMENT WAIVER: N ACCEPT RETURN ABSTRACT/SUMMARY COMMENTS:

Accept - no problem

RECOM./CRITERIA Acept REVIEWER Ashland Ederman DISCIPLINE Ann Host DATE 8/80/87

DOCUMENTATION see attached comments Y/N see attached SLR Y/N

CLASSIFICATION
countresource type
STATE/FEDERAL AGENCY CERTIFICATION
FUNCTION
historiccurrent
DESCRIPTION
architectural classificationmaterialsdescriptive text
SIGNIFICANCE
Period Areas of SignificanceCheck and justify below
Specific dates Builder/Architect Statement of Significance (in one paragraph)
summary paragraphcompletenessclarityapplicable criteriajustification of areas checkedrelating significance to the resourcecontextrelationship of integrity to significancejustification of exceptionother
DERMAN,
BIBLIOGRAPHY
GEOGRAPHICAL DATA
acreageverbal boundary descriptionboundary justification
ACCOMPANYING DOCUMENTATION/PRESENTATION
sketch mapsUSGS mapsphotographspresentatio
OTHER COMMENTS
Questions concerning this nomination may be directed to
Phone
Signed Date

National Register of Historic Places

Note to the record

In 1996 a boundary increase (Armory Park Historic Residential District Boundary Increase 96000754) was accepted.

National Register of Historic Places

Note to the record

Additional Documentation: 2012

OMB No. 1024-0018

76000378

United States Department of the Interior National Park Service

State or Federal agency and bureau

NATIONAL REGISTER OF HISTORIC PLACES REGISTRATION FORM

This form is for use in nominating or requesting determinations for individual properties and districts. See instructions in How to Complete the National Register of Historic Places Registration Form (National Register Bulletin 16A). Complete each item by marking "x" in the appropriate box or by entering the information requested. If any item does not apply to the property being documented, enter "N/A" for "not applicable." For functions, architectural classification, materials, and areas of significance, enter only categories and subcategories from the instructions. Place additional entries and narrative items on continuation sheets (NPS Form 10-900a). Use a typewriter, word processor, or computer, to complete all items.

1. Name of Property	
historic name Armory Park Historic District	
other names/site number NA	
2. Location	
street & number 739 South Jacobus Avenue	not for publication
city or town Tucson state Arizona code AZ county Pima	code <u>019</u> zip code <u>85701</u>
3. State/Federal Agency Certification	
As the designated authority under the National Historic Preservation that this _X_ nomination request for determination of eligible for registering properties in the National Register of Historic Places requirements set forth in 36 CFR Part 60. In my opinion, the proponational Register Criteria. I recommend that this property be consistent with the property of the consistency of the c	gibility meets the documentation standards s and meets the procedural and professional pertyX meets does not meet the sidered significant nationally additional comments.)
Signature of certifying official Date	ronber 2011
ARIZONA STATE PARKS/SHPO State or Federal agency and bureau	
In my opinion, the property meets does not meet continuation sheet for additional comments.)	t the National Register criteria. (See
Signature of commenting or other official Date	

OMB No. 1024-0018

United States Department of the Interior National Park Service

NATIONAL REGISTER OF HISTORIC PLACES CONTINUATION SHEET

Section Correction Page 1	Page1	739 South Jacobus Avenue
		name of property Pima, AZ
		county and State
		Historic District name of multiple property listing

Correction to the Armory Park Historic District, listed on the National Register of Historic Places on July 30, 1976 and amended July 5, 1996.

CONTRIBUTING PROPERTY

ADDRESS:

This property is not referenced as either a contributor or non-contributor to the Armory Historic District, Tucson, Pima County, Arizona.

This house was inadvertently omitted from the list of contributors for the Armory Historic District.

The Arizona SHPO requests the Keeper to add the property listed above to the "contributor" list in the nomination, as it does, in fact, contribute to the historic fabric of the Armory Historic District.

UNITED STATES DEPARTMENT OF THE INTERIOR NATIONAL PARK SERVICE

NATIONAL REGISTER OF HISTORIC PLACES EVALUATION/RETURN SHEET

REQUESTED ACTION: ADDITIONAL DOCUMENTATION
PROPERTY Armory Park Historic Residential District NAME:
MULTIPLE NAME:
STATE & COUNTY: ARIZONA, Pima
DATE RECEIVED: 12/02/11 DATE OF PENDING LIST: DATE OF 16TH DAY: DATE OF 45TH DAY: 1/17/12 DATE OF WEEKLY LIST:
REFERENCE NUMBER: 76000378
NOMINATOR: STATE
REASONS FOR REVIEW:
APPEAL: N DATA PROBLEM: N LANDSCAPE: N LESS THAN 50 YEARS: N OTHER: N PDIL: N PERIOD: N PROGRAM UNAPPROVED: N REQUEST: N SAMPLE: N SLR DRAFT: N NATIONAL: N
COMMENT WAIVER: N
ACCEPTRETURNREJECTDATE
ABSTRACT/SUMMARY COMMENTS: Additional Documentation Approved
RECOM./CRITERIA CERET REVIEWER EBERT DISCIPLINE Kist,
TELEPHONE DATE 1.12.12
DOCUMENTATION see attached comments Y/N see attached SLR Y/N

If a nomination is returned to the nominating authority, the nomination is no longer under consideration by the NPS.

National Register of Historic Places

Note to the record

Additional Documentation: 2014

UNITED STATES DEPARTMENT OF THE INTERIOR NATIONAL PARK SERVICE

NATIONAL REGISTER OF HISTORIC PLACES EVALUATION/RETURN SHEET

REQUESTED ACTION: ADDITIONAL DOCUMENTATION			
PROPERTY Armory Park Historic Residential District NAME:			
MULTIPLE NAME:			
STATE & COUNTY: ARIZONA, Pima			
DATE RECEIVED: 2/26/14 DATE OF PENDING LIST: DATE OF 16TH DAY: DATE OF 45TH DAY: 4/14/14 DATE OF WEEKLY LIST:			
REFERENCE NUMBER: 76000378			
NOMINATOR: STATE			
REASONS FOR REVIEW:			
APPEAL: N DATA PROBLEM: N LANDSCAPE: N LESS THAN 50 YEARS: N OTHER: N PDIL: N PERIOD: N PROGRAM UNAPPROVED: N REQUEST: N SAMPLE: N SLR DRAFT: N NATIONAL: N			
COMMENT WAIVER: N			
ACCEPTRETURNREJECTDATE			
ABSTRACT/SUMMARY COMMENTS:			
Additional Documentation Approved			

DOCUMENTATION see attached comments Y/N see attached SLR Y/N

DISCIPLINE

DATE

RECOM. / CRITERIA

REVIEWER

TELEPHONE


If a nomination is returned to the nominating authority, the nomination is no longer under consideration by the NPS.

NPS Form 10-900 (Rev. 10-90)

United States Department of the Interior National Park Service

State or Federal agency and bureau

NATIONAL REGISTER OF HISTORIC PLACES REGISTRATION FORM



This form is for use in nominating or requesting determinations for individual properties and districts. See instructions in How to Complete the National Register of Historic Places Registration Form (National Register Bulletin 16A). Complete each item by marking "x" in the appropriate box or by entering the information requested. If any item does not apply to the property being documented, enter "N/A" for "not applicable." For functions, architectural classification, materials, and areas of significance, enter only categories and subcategories from the instructions. Place additional entries and narrative items on continuation sheets (NPS Form 10-900a). Use a typewriter, word processor, or computer, to complete all items.

that this _X_ nomination request for determination of eligibility meets the documentation standar for registering properties in the National Register of Historic Places and meets the procedural and profession requirements set forth in 36 CFR Part 60. In my opinion, the property _X_ meets does not meet National Register Criteria. I recommend that this property be considered significant nationally statewide _X_ locally. (See continuation sheet for additional comments.) Signature of certifying official Date Arizona State Parks/State Historic Preservation Office State or Federal agency and bureau
street & number 383 S. Stone not for publication city or town Tucson vicinity state Arizona code AZ county Pima code 019 zip code 85701
James Granioni 12 NOVEMBER 2013
Signature of certifying official Date
ther names/site number
In my opinion, the property meets does not meet the National Register criteria. (See continuation sheet for additional comments.)
Signature of commenting or other official Date

United States Department of the Interior National Park Service

NATIONAL REGISTER OF HISTORIC PLACES CONTINUATION SHEET

Section Correction	Page1	383 S. Stone name of property Pima, AZ
		county and State Armory Park Historic District
		name of multiple property listing

Correction to the Armory Park Historic District listed on the National Register of Historic Places on July 30, 1976 and amended July 5, 1996.

CONTRIBUTING PROPERTY

ADDRESS:

383 S. Stone

This property is referenced as a non-contributor to the Armory Park Historic district, Phoenix, Pima County, Arizona.

After review it was found that the property was listed in error as a non-contributor and should be listed as a contributor to the Armory Park Historic District.

The Arizona SHPO requests the Keeper to add the property listed above to the "contributor" list in the nomination, as it does, in fact, contribute to the historic fabric of the Armory Park Historic District.

National Register of Historic Places Memo to File

Correspondence

The Correspondence consists of communications from (and possibly to) the nominating authority, notes from the staff of the National Register of Historic Places, and/or other material the National Register of Historic Places received associated with the property.

Correspondence may also include information from other sources, drafts of the nomination, letters of support or objection, memorandums, and ephemera which document the efforts to recognize the property.

ENTRIES IN THE NATIONAL REGISTER

STATE

ARIZONA

Date Entered

JUL 3 0 1976

Name

Location

Grand Theatre

Douglas

Cochise County

Gadsden Hotel

Douglas

Cochise County

Armory Park Historic Residential

Tucson

District

Pina County

Also Notified

Hon. Paul J. Fannin Kon. Barry Goldwater

Hon. Morris K. Udall

Regional Director, Western Region

PR MMott/row 8/3/76

State Historic Preservation Officer Mrs. Dorothy H. Hall Chief, Natural and Cultural Resource Conservation Section Arizona Stata Farks 1633 West Adams Phoenix, Arizona 85007

CONTROL	Property State Arizona
CONTROL S. 4.76 HISTORIAN Accept Rutenban 5/10/76 ARCHITECTURAL HISTORIAN Accept	State Arizona
HISTORIAN Accept Rutenbau 5/10/76 ARCHITECTURAL HISTORIAN Queept	
HISTORIAN Accept Rutaban 5/10/76 ARCHITECTURAL HISTORIAN Queept	TECHNICAL
HISTORIAN Accept Rutenbau 5/10/76 ARCHITECTURAL HISTORIAN Queept	Photos 32 Maps 2
Accept Rutenbeur 5/10/76 ARCHITECTURAL HISTORIAN Queept	nups
ARCHITECTURAL HISTORIAN	
ARCHITECTURAL HISTORIAN	
accept	1
MONIMATED FOR WATIONAL SIGNIFICANCE 5.8.76	W
ARCHEOLOGIST	
OTHER	
HAER	
Inventory	
Review	
REVIEW UNIT CHIEF	
Accept Cole 5-11-76	
BRANCH CHIEF	
КЕЕРЕВ	
Hungto	1
7.36.76	- H
Write-up Send-back Entered JUL 3 0 1976	National Register Write
	Federal Register Entry

WASO-16	66
(August	1971)

U. S. DEPARTMENT OF THE INTERIOR NATIONAL PARK SERVICE

TELEPHONE REPORT

TIME OF CALL 12:30

		12:30 (PM)
1. CALL N TO: FROM (Name)	2. ADDRESS (Tel. No. if needed	1)
Mayorie Wilson	ARIZOWA	SHPOFFICE
3. SUBJECT, PROJECT NO., ETC.		130
army Park Histon	i Residential	District
4. DETAILS OF DISCUSSION		
- interseons are high re	se apartments (v 6 stries)
- intruscons are linde re (obstoale in , - boundaries are ok as the	vail) is area is district fu	on surroundings

(told her it was a good nomination, good map)

NAME OF PERSON PLACING/RECEIVING CALL	TITLE	OFFICE	
BILL LEBOURCE	Arces Hid.	na	EL:

WASO-166 (August 1971) U. S. DEPARTMENT OF THE INTERIOR NATIONAL PARK SERVICE

TIME OF CALL 2 D AM

Mayore Whom ARITONA SHEOFFICE Church Park Heatine Residented District Details of Distriction of the street of th		TELEPHONE R	EPORT		12'30	AM
DETAILS OF DISCUSSION - intuscions are high rise apartments (16 stries) - boundaries are ok as this area is district from surroundings	CALL .TO:	FROM (Name)	2. 1	ADDRESS (Tel. No. if r	needed)	
Among Park Historic Residential District - intrusions are high rise apartments (16 strices) - boundaries are ok as this area is district from surroundings Co. 5.				ARIZOWA	SHPOF	FICE
- inturiors are high rise apartments (16 stries) (photoarin mail) boundaries are ok as this area is district from surroundings ACE	SUBJECT, PROJEC			o A . A . O	0.7.0	
- intrusions are high rise apartments (16 stries) - boundaires are ok as this area is district from surroundings ACC 5.	DETAILS OF DISCUS		solonie k	bedeutial	Domet	
(Add her thus a God nomination, sport map)			igli rèse a me in mail) as Hus aree	partnients.	(16 stries) from surround	erijs.
(told her it was a good nomination, good nop)						
(Hold her it was a God nomination, good wap)						
(told her it was a good nomination, good map)						
(told her it was a good nomination, good map)						Right
(told her it was a God nomination, good map)						
(told her it was a Good nomination, good may)			∩ · · · · ·	4-	0	
	(told her	it was a God	V romino	lion, good	·	
ME OF PERSON PLACING/RECEIVING CALL TITLE .OFFICE						7

February 19, 1987

Hello Folks 1

Recently, I inquired of a friend, about the Home at 6 20 South Phing. They located your place and sent pickurs. This Rome my falls had built in 1909. I was born the august 5, 1910. The summer of 1918, they sold and moved away from tucson. I have always wondered if some one was levery and enjoying the home, like my falke die!

There enclosed a picture of the home, that the follow had in an album, thinking someone would likait, companing with the present day pictures, Which do have received.


Thope to be able some time to risit Tueson, On a Westen trip being planned in thenext bew years. my wife, Enid, and I would like to have a floor plan if possible. Our family, we have 3 sons and a daughten, are all interested in places my falls lived. It is gratifying there days tocknow that homes of ujectoryear are being Keps in good repair and enjoy accupying them. This We find wherever we go. Dout Bend, an oldestaslisted town about 1824, has many find homes being occupació and kept up by many young. Cauples.

Exhibit A

Sincerely, Jose Suid Dillo



EXHIBIT B



Bargain and Sale Deed.

Described in the part of me tond. One Personnel Man Handred in the part of me tond. One Personnel Man Handred man Nimit between May history, and Mobile history, who work to get the first part, and Mile Jeliph Ne hill hand Mall be suited to the first part, and Mile Jeliph Ne hill hand Mall be suited for the same of the sum of the	
port It of the gird part, and Mil Jelight le fill and Male and the would part. The purp it of the would part the first of the month part of the month of the United States of downton, to	COIS INGENTURE, Mode the JAMONG
part It of the pire part, and Mil Jeligh le fill and Male and the would part. The part it of the would part the first part for each in remaideration of the sum of the fill Attended and the part the first of the part of the part of the man of the part of the International to the man of the sum of the Martin of the International to the part of the second part, and to the presents baryain. The party and confirm unto the mid partitle of the second part, and to the their and analysis. The party of the second party is the control of the second part, and to the their and analysis. The party of the second party is the control of the second party and to the the control of the control of the party of the second party and being in the control of the party of the second party and being in the control of the party of the second party and the control of the party of the pa	Neum U.O. I have been a four lord, the Thomas of the Hundred
Bight whindled and proble to fire part, for and in consideration of the sum of bight whindled and learning free fire for the fire in hand pale by the article part of the account pale by the article part of the account part, the receipt whereaf is hereby asknowledged, do by these presents burgain. So off, concey and confirm unto the mid partitle of the account part, and to the left heir and analyse for a formation. Format is that contain the piece or parrel of land, attends, lying and being in the county of formation. Format is that contain the piece or parrel of land, attends, lying and being in the county of formation. Format is that the contain the piece of formation, and bounded and described as follows, to writ: The formation of formation and bounded and described as follows, to writ: The formation of formation of formation and plants of the formation of formation of the formation of form	and hime setween that hilling and hally highly for
PITTERSETTI. That the acts perfect the first park, for and in consideration of the sum of the first that the second function for the first park that the second part, the receipt where of absence of summaring to be the second part, the receipt where of a hereby acknowledged, do by these presents bargain. The proof the second part, the receipt whereof is hereby acknowledged, do by these presents bargain. The second part, the receipt whereof is hereby acknowledged, do by these presents bargain. The second part is the part of the second part, and to the second bargain. The second part is the second part of the second part and to the second part and second part and second part is the second part of the second part is the second part	port Ill of the Ares port, and Mil Helph 16. Will and Mal to Miles
DOLLARS, DOLLARS, LAW JUL Morning of the Delived Strice of America, to	
port the orand part the receipt whereof is hereby administrated the animal and to Italik heirs and analysis will, country and confirm unto the sold part the animal part, and to Italik heirs and analysis will be a fine out part of land, obtaile, tring and being in the country of the sold the first of the sold and described as follows, to-wit: Territory of drisons, and bounded and described as follows, to-wit: The first part of the first of th	WITNESSRIE: That the sild part the first part, for and in candideration of the sum of
port the orand part the receipt whereof is hereby administrated the animal and to Italik heirs and analysis will, country and confirm unto the sold part the animal part, and to Italik heirs and analysis will be a fine out part of land, obtaile, tring and being in the country of the sold the first of the sold and described as follows, to-wit: Territory of drisons, and bounded and described as follows, to-wit: The first part of the first of th	bight hundred and wenty first 1 1 2 1 DOLLARS,
port the orand part the receipt whereof is hereby administrated the animal and to Italik heirs and analysis will, country and confirm unto the sold part the animal part, and to Italik heirs and analysis will be a fine out part of land, obtaile, tring and being in the country of the sold the first of the sold and described as follows, to-wit: Territory of drisons, and bounded and described as follows, to-wit: The first part of the first of th	Manual of the United States of America, to Theres in hami paid by the said
Juvery, all, That revenin lat piece as prevet of land, allered, lying and being in the country of Juvery of Arizona, and bounded and described as follows, to will: Let near bey Live [5] of Block neuroleur one hundred and piventum [11] by the lite of Jures on evending to the major of aid better land and appreved and splitted by Majorial Henter let & Engineer and appreved the transfer part of the Mit, Library and lomonour larger and of record that I to have a lost of the second by Cink Henter let 190 How file and of record the Mit, Library and United States and State	111 1 - A
Let number Line [5] of Block numbers one hundred and piventine [117] of the lite of Justice, exending to the map of sind lite - Ludwered and splitted by Norwell Lite Major and Umahow longist of acid lite, I that is jet 1904 on file and of record well Book 2 of Make & Olde hay be in Records of limb lighty.	sell, convey and confirm unto the mid partitle of the second part, and to Auth heirs and assigns
Let number Line [5] of Block numbers one hundred and piventine [117] of the lite of Justice, exending to the map of sind lite - Ludwered and splitted by Norwell Lite Major and Umahow longist of acid lite, I that is jet 1904 on file and of record well Book 2 of Make & Olde hay be in Records of limb lighty.	Survey, all. Iled certain let place as parrel of land, situate, lying and being in the country of
Let number Line [5] of Block numbers one hundred and piventine [117] of the lite of Justice, exending to the map of sind lite - Ludwered and splitted by Norwell Lite Major and Umahow longist of acid lite, I that is jet 1904 on file and of record well Book 2 of Make & Olde hay be in Records of limb lighty.	Territory of Arisana, and bounded and described as follows, to-wit:
and juventine [117] If the lite of Justice according to the major of aid lite - judiciped and splitted by Homer - flate lite Engineer and approved by the Major and Ornshow Council by accord 10th - fibriary let 190 ff on file and of record well Book 2 of Mich & Tolete frage If in Records 4 limb County	
he Normal Senter lite Engineer land of fremed I the Marin and Almohow longical of seid Net, Fisher, 1st 1904 on file and of record and Book 2 of Miss & Older hap I in Records of Cink Chanty	hat number time 15 1 of telegh number one hundred
he Normal Senter lite Engineer land of fremed I the Marin and Almohow longical of seid Net, Fisher, 1st 1904 on file and of record and Book 2 of Miss & Older hap I in Records of Cink Chanty	and fiventeen [11] I H the lite of success electing
He miss and broken lained of said Wite Filalist, let 190 f on file and of record wil Book 2101 miles TO lite fage 4 in Records of limb lainty	To the map of sud with the weeks and pleased
With Fisher 1st 190 four file and of reend will Book 2 to graph & Olate tage of in-	1 1 1 m remue july anginelly and approved
Riends of and Chanty	10: + + 1 1 to 16 in del de
	Bill of lot of the same of the
	Rught Wall Call
	The state of the s

EXHIBIT C

Together with all and pinguise the long rise appartainies, and the route, laune, and profite thereof; ned, also, all the relate, right, title, into the of homostand, property, personalism, claims and domains to be two years of an low in equity, of the re the of the Aret part, of no to the mid fight hert hereby coverant and more and that at the date here of their we prosessed to good and perfect title in fee simple. Initing of arisona as Preference Edward the formance outers public in and for the country of links I Preference Edward the formance outers public in and for the sunty of like Liviting of the persons whose personal and the for, the persons whose personal and the forther persons whose persons the person subscribed to the foleging instrument, indecknowledged to me the they executed the karne for the purpose and consideration them upone free under met hind and well flies the ten day of Ecomber 2 21/19 my commission apprec 14 april - 19/3 ______ diverd to ofmana notaly Oublice imann, a moter Jublicion and led the County lof I mis Territo fundelly opposed millichutsky mile by but mex lies burion to me to but the purific where name is subscribed metricipient to be her act and deed and declared that she had willing the first and deed and declared that she had willing the first and consideration therein afficient that the deland will to retract it.

The that the deland will to retract it.

The committee of party of first this to leaf of Oceanber a. D. 1909.

The committee of infinite was to 1913. Edward 160 w: 12, 19/0ct 2,05 iletruended it investil in I gle

í	
170	Chie Mortgage, and the 12 th
1	in the year of our Lord minutern hundred and Little
	of J. I. kill and Mac B. Sill, his wife, of Tuccon, arizona.
	Xunpgor_L
	To The State Metael Building and Lam Association, a corporation duly created and existing under and by virtue of the laws of the State of California. Mortgages,
	Witnesseth: That the mortgage to the mortgage all that certain real property situate in the Use out the
-	Lit Find 152 in Telock One hundred seventeen 11177 With Oity of Tucion, as per mak recorded in Rook 12 of maps and Plate, it page 4, Rebords of a rid Country.
1	the maple and late, at judge of, Recorde of and owning.
10000	
ST. A.	
THE PERSON NAMED IN	
1	EXHIBIT D
Sel Sign	
100 200	
4	
L BEN	
1	including all buildings and improvements thereon, or that may be erected thereon; together with all and singular the tenements, hereditaments and appurten-
1260	dera rents, issues and profits thereof: for the purpose of securing First. The performance of the premises and obligations of this mortgage and payment of the indebtedness evidenced by a promiseory note(and
25	Sany renewal or renewals thereof) in words and figures as follows:
•	
,	Los Angeles, Cal. 100 / 1910 Los Angeles, Cal. 100 / 1910 Each, after date, for value received, 40% promise to
	pay to the State Murual Ruilling and Joan Association, a corporation, or order, at its office in the City of Los Angeles, State of California, the sum of
Ź	first day of each mouth hereafter, in advance, and in default of such payment on or before the 10th day of the month in which the same becomes size the un-
·	derragned agree to pay the sum of \$ -9 G. for each month of such delinquency as a fine, and should such installments not be paid monthly, then the whole sum of principal, interest and such fines, shall become immediately due and payable at the option of the holder of this note. All of such payments to be
	made in gold coin of the United States.
1	Max B_ sille_
S. Disk	
-	
1	Second: The payment of any other promissory note or notes executed by the mortgagor. It to evidence any further advances which may be made by the mortgages.
1	Third: The payment of atteney's fees in a resentable sum to be fixed by the Court in any action brought to foreclose this finetgage, whether suit progress to judgment or not; also the payment of all cruts and expenses of such suit and also such sums as said mortgages may just for searching the title to the
1000	mortgaged property subsequent to the date of the record of this mortgage or for surveying said property, all of which said sums, including said attorney's fees, are hereby declared a lieu upon said property and are secured hereby.

Spring with the

73

Company western

Bargain and Sale Deed

THIN INDENTIFE Made too Seventmenth doesd February in the year of our Lord, One Thomsard Name Hundred and Thirteentatives ... J.H.Sills and Mae B.Sills his wife.

the part on of the second pur!,

Lot No. Five (b), in Block Cre Hundred Seventeen (117), of said City surveyed and platted by Homer Santee, City Engineer, and approved by the Mayor and Common Council of said City on February 1st, 1904, and on file and of record in Book 2 of Maps and Plats, page 4, Accords of Pina County, Arizona.

EXHIBIT E

:fiv-of .evelle? as tecircaet sesimere mintres :ad: [la sall is a sall and sell and the soll can tevace to lies for the sall sells and the J. H. Sills and Mes J. Sills, his wife, Wortgares, here granted, sold and undergote. To time that at an or .smalled Lenthal Sitt Bauenoff of le moistelines at les rol Nery 3. Lee. bushand and side, Morten of Tucean, County of Pira, Etste of Arizons. BRAINTY TORTONS. KIND ALL MAN OF THESE TRESS THAT TO, C. H.LOO AND

set andianis in all districest, sestion tections-et-evote eff Lief of ins ever of County Recorder of said wounty in Sook of Wars and Plats at mand eft to a february lat. Lat. Lat. in the end in a self in the to the office of the ties to figures course tha royal eff to tevergen the reenirg til .ester Santer by Horar Insent, County of Firs. State of Arizons, scuording to the survey and plot of said block. to you end to (vil) meetmered ferical emp youle mi (d) evit tol to lik

ins sills .H .t tire off othe .priproled esirons ni cleteft secreptions ins sirir

Turson, Ariza februsery 19th, 1913. LC"LLRES Este. Tree, ercliol as served in selver is in thirty respective is in a great set and in the contract of the c Tres convergence is increased and source of states as a telectricity of a convergence airT . Terorel agrisss ins eriet heir sespentre . ziliz . E esk

.Liscan emi: ca emis raltiples thereof as any time, interest to return on the Thole sum ramaining from To analida Leaters' ond to etch sir; it ame incitaint of no standar of devices y The transfactory and the service of ed to at it estructio ; seque eff to notice err in element into ent tilent territot ed year frenchi inc fagioring le we efert eff rent .eri renoted if we tier or nor li tra .tise litter and age and the termination of the series and and and the series in the series of the s set to recies, the familiary first first frame or I be set the setting of the settle tetinu ef: To mico tios mi anchias ancest as WISEC TRUE CAL TALKE TORUN ef: To eni sevatally, promise to may to the order of J. E. Silis and Ess 3. Sills at the office On or before seven years from iste, without grade, for walue redeivel, we, jointly is

6. H. Lee

Mory 3. Les

. or on account of any tax-a. Jintres. incurrenten or assessments thatseaver to tay to a sail etirates etinitiation of interiors or serious no year of ordite in this contract, our interior Ties of serillement, as rell as all marges that the sail Mine of series the sut after suit seate, but sette jud-ment remittenitain net to set the cot fire out descriptions to each of the spirit and south the state of they are they are the control for some not seen and the control of the control of Tretagnes heirs, executions auritationation or sesions, to interest in the during and particular and properties. lisa ord wel lulysi oc yes ins lists it .nessed: isstein ins are included its eft le greveser eft rol far oc gas tant writeesoro rento to tius yes at ins setol ins assistas. For the resolution of the size, either or suit on the to the resolution of the zay forthrit on the lar in the sail Entrances. Their heirs, ecountars, auministrators and interest thereon, small be leaved and token to though the and payable, and proceedings treaty fate mentioned, then, and in such assents as the principal sum of said then and the Chercal, stat as, est emcosed [[sets emes eft sent lise vilantume ed tos lists .mosteft Ingitative ed; to .estal rest to the to the section of the the test test to test for the test fo Alteriative and the cauching to the tenar can be tended therefor the and the said and the List od .Jesternist ins inginita .eson promissory lies it liet ed lines inemitati int

premises. lemily lail or maie thorson.

Titnes our hamis this 18th day of Jebruary A.J.1313.

Signed and Delivered in the presence of -----

J. H. Lee Yary S. Lee

STATE OF ARIZONA.)
County of Pine

State of Arizona, on this lay recommelly appeared C. H. Loe known to me to be the person whose name is subscribed to the forecoing instrument, and asknowledged to me that he executed the same for the purpose and consideration therein expressed.

Given unier my hand and seal of office, this lett day of february A.J.1917.

John M. Ledride Notary Williams

If commission expires february 21.1916.
STATE Cf 13(2014.)
County of Pina)
SS.

Before me John M. McGride, a Motary Public in and for the County of Pine.

State of Arizone, on this lay personally ammered Mary E. Lee vife of said C. d. Lee

known to me to be the person mose name is subscribed to the forecoing instrument, and
acknowledged to me that she executed the same for the purposes and consideration therein
expressed.

Given unier my hani ani seal of office, this 18th hay of February 1913:

John M. McGrile Notary rublic.

ALLIT MORTHAGS. KWE ALL YET BY THESS PRODUCTS: That Charles 3. Thomas and Nami 3. Thomas his rife. Mortgarders of the City of Turson. County of Pira. State of Arizona. for and in consideration of Three dinirel (30) Dollars to them in hand paid by Charles 3. Malker Mortgarde. have granted sold and conveyed, and by these presents to grant, sell and convey into the said Charles 3. Malker all that certain previous situate.

Lyin- and being in the City of Turson. County of size. State of Arizona, and more particularly described as follows, to-vit: All of Lot 3 in block 222 described as follows; to-vit: Deginning at the North rest corner of

Lot 4 on the Bast side of Main Street and run themse Morth 64% leg. Mast along the Morth line of said lot four. 112 feet and 2 inches to the South Mast corner of said lot three (3), being also the South Mest corner of Lot 3 in said block 22%; themse Southerly 120 feet more or less to the Southerly line of said lot 4, being at the Morth Mast corner of lot 5 and the Morth Mest corner of lot 5 in said place 22%; themse South 69 meg. Mest 132 feet to the Mest line of raid lot 4; themse Morth 2 is a Mest along the Mast line of Main Street 100 feet 9 inches to the place of perioding.

Also the North Hest quarter of Section 3) in Tornship 14 South of Ronne 14 East, of the Gila and Salt River Meridian, in risa County, State of arimona, containing lob eaces of lend, same and except therefore the rights of may heretof re consequent to the Southern sadific Hailroad Corpany and to see 31 Jaso on County-etern Railroad.

To have and to hold the above instribed everises, to mether with all and simular the rivins and appurtamentes thereto in anywise belonging, unto the roll Charles 3. Welker

30

620 So. 3rd Avenue Tucson, Arizona 23 June, 1989

JUN 2 6 1989

Arizona State Parks Board Western Office of Project Review Advisory Counsel on Historic Preservation Phoenix, Arizona

To Whom It May Concern,

I am the present owner and resident of a house located in the Armory Park Historic District in Tucson. A small color photograph of the house in its present condition is included. My residence is presently designated the "Lee House" in honor of the husband and wife who are generally believed to have built the structure in 1910. I recently received some information regarding the property from the former owners, including a letter and a photograph (attachments A and B) which suggested to me that persons other than the Lees were responsible for the construction. The fruits of my investigation I have included as attachments C through E have convinced me that the house should be renamed on your list as the "Sills House".

The first attachment is a letter from a Mr. Joseph Sills of South Bend, Indiana. He believes that he was born in the residence on 3, August 1910. He also provided the former owners with a photograph of the house from his parents scrapbook. I have included a new print of the picture. The original contains the year "1911" on the back, albeit in ball-point pen ink.

Although I was unable to obtain information regarding building permits, utility hook-ups, tax records or fire map inclusions, the County Recorder's Office provided interesting substantiation. A Joseph and Mae Sills purchased the property from Max and Mollie Lisitsky on 4 December, 1909 for \$800. I have included a sale deed as Exhibit C. The Sills obtained a \$300 mortgage against the property 12 May, 1910, attached as Exhibit D. The property was again sold, this time to C.H. and Mary Lee 17 February, 1913. That deed is Exhibit E.A mortgage (Exhibit F) was obtained 18 February, 1913 in the amount of \$2,800.

Three things compel me to believe that the Sills, not the Lees constructed the house. First, the considerable appreciation in the value of the property between 1909 and 1913. The second is mention in the 1913 mortgage of "the certain premises". That word, premises, I believe, refers in the law to structures and not to vacant property. The word

Property #83 in
the nomination
in the
photo #10

does not appear in any of the earlier documents pertaining to the lot which I researched. Finally, even if Mr. Sills is incorrect as to the place of his birth (I am unable to access birth certificates in Arizona), how would his parents have a photograph of a house built after they had left the state?

I should like to be able to contact Mr. Sills if he is still living and inform him that his parents have been honored by renaming my residence after them. Please let me know if my investigations have been sufficient or if additional research is necessary to make this amendment to your records. Thank you for your attention.

Your Sinterely,

Michael Lex

Mr. Michael Lex 620 South 3rd. Avenue Tucson, AZ

RE: Tucson, 620 South Third Avenue

Dear Mr. Lex:

We have received the documentation you provided on the probable actual builder of the above referenced property. I admire your dedication to keeping the historical record straight.

Your documentation builds a very good case for the following:

- Joseph and Mae Sills purchased what appears to have been a vacant lot at 620 South Third Ave. on December 4, 1909 for \$800.
- The Sills obtained a mortgage of \$300 on May 12, 1910 suggesting construction on the property.
- The Sills family tradition indicates Joseph Sills was born in an extant house at 620 South Third Ave. on August 3, 1910 which agrees with survey documentation indicating a construction date of 1910.
- The Sills sold the property to C.H. and Mary Lee on February 17, 1913 for \$2800.

I checked the 1912 City Directory for Tucson and found that in 1912 Joseph H. Sills, a boilermaker for the Southern Pacific Railroad, and his wife Mae were listed as residing in their house at 620 South Third Avenue. Thus it would appear the Sills built the house in early 1910 and resided there at least well into 1912, selling the property on February 17, 1913, having lived in St. Lucien County, Florida long enough to make Public Declaration before a Notary.

As it appears the Sills were both the builders and first occupants of the house at 620 South Third Avenue, Tucson, there is no problem with renaming the property the "Sills House".

The documentation and photographs you provided will be incorporated into the file. Again we appreciate your interest and good luck in writing to Mr. Sills. If you have any questions please do not hesitate to contact me.

Sincerely.

Robert W. Munson Architectural Historian

for Shereen Lerner, Ph.D. State Historic Preservation Officer

a. NUMBER

b. DATE

2. APPLI-

CANT'S

CATION

APPLI-

FEDERAL ASSISTANCE

PREAPPLICATION

OMB Approval No. 29-RO218

Year month day

a. NUMBER

b. DATE

AZ-10-0015

3. STATE

APPLICA-

TION

FIFR

IDENTI.

	FEDE	RAL ASSISTANCE	Z. APPLI- CANT'S	a. NUMBER	3. STATEUM	BER Z 10-0015	
*-	1. TYPE PREAPPLICATION ACTION APPLICATION		APPLI- CATION	APPLI- b. DATE	IDENTI- b. DATE		
	(Mark ap- propriate box)	☐ NOTIFICATION OF INTENT ☐ REPORT OF FEDERAL ACTI	Deade				
	4. LEGAL A	PPLICANT/RECIPIENT			5. FEDERAL EMPLO	XER IDENTIFICATION NO.	
	s. Applicant Na		합 X R & R (프로스트 X X X X X X X X X X X X X X X X X X X		09080001-11	01	
SECTION SECTION 11—CENTIFICATION SECTION 1—APPLICABLY/RECIPIENT DATA	b. Organization		tate Parks (He	r. Cons. Sec.)	6.	17 5 6 6 6 6	
	c. Street/P.O.	Box : 1688 West : Phoenix,		e. County: Maricopa g. ZIP Code: 85007		BER 15 • 9 0 4	
	d. City f. State	: Arizona				istoric Preservation	
	h. Contact Pers	4 7 7 7 7 7 7 7 7 7 7 7 7 7 7 7 7 7 7 7	g. air ooos.				
1	& telephon			-271-4174			
	Armory Restora	D DESCRIPTION OF APPLICA Park Historic Dis tion Project. Tu n approximately 1	trict: Olson cson, Pima Cou	nty, Arizona.	B-Interstate C-Substate J	ANT/RECIPIENT -Community Action Agency - Higher Educational Institution - Indian Tribo -Other (Specify):	
PLISAR	Built in approximately 1885, the Olson House is a good example of an early transitional adobe and stuccestructure. Project goal is to remove deteriorated				G-School District G-Special Purpose District	Enter appropriate letter A	
-	loriginal. Current and intended use: resi			esidential.	B-Supplemental Grant	D-Insurance E-Other Enter appro-	
ECT		d project applica		11. ESTIMATED NUM-	C-Loan 12. TYPE OF APPLIC		
II—CENTIFICATION I—NPFLICALITATE / NECTION I—NPFLICALITATE / NECTION I	Tucson, Arizona			BER OF PERSONS BENEFITING 400,000	A-New C-Revision E-Augmentation B-Renewal D-Continuation Enter appropriate letter		
	13. PROPOSED FUNDING 14. CONGRESSIONAL DIS				15. TYPE OF CHANGE (For 12c or 12c)		
	e. FEDERAL	9 - 9 . 0 0	APPLICANT 1	b. PROJECT 2	A-Increase Dollars B-Decrease Dollars C-Increase Duration	-Other (Specify):	
	b. APPLICANT	2,755 .00			D-Decrease Duration E-Cancellation		
	c. STATE	.00	DATE Year month day	17. PROJECT DULATION		Enter appro- priate letter(s) N/A	
	e. OTHER	.00 10.	L ESTIMATED DATE TO	Year month day	19. EXISTING FEDER	RAL IDENTIFICATION NUMBER	
	f. TOTAL	\$ 5,505 .00	BE SUBMITTED TO FEDERAL AGENCY >	19 78 11 24			
	20. FEDERAL	AGENCY TO RECEIVE REQU	UEST (Name, City, State.	ZIP code) Dept. of	Interior,	21. REMARKS ADDED	
	1000	e Cons. & Recreat				☐ Yes ⊠ No	
	THE APPLICANT CERTIFIES THAT	a. To the best of my knowledge data in this preepplication/appli true and correct, the document duly authorized by the governin the applicant and the applicant with the attached assurances if ance is approved.	ication are structions to that has been as body of will comply (1) Ari	by OMB Circular A-95 this appearing to appropriate clearing. Zona State Clea	houses and all responses	ursuant to in- No re- are attached: eponse attached	
0.254	23.	. TYPED NAME AND TITLE	1 (3)	b. SIGNATURE		c. DATE SIGNED	
эссто	CERTIFYING REPRE- SENTATIVE	Dorothy H. Hall,	SHPO *	Dorothy The Hell		1978 11 24	
	24. AGENCY DEPAR	NAME RIMENT OF THE INT	ERIOR			25. APPLICA- Year month day TION RECEIVED 19 78-12-1	
28	26. ORGANIZ	ATIONAL UNIT HERIT	TAGE	27. ADMINISTRATIVE OF ADMINISTRATIO		23. FEDERAL APPLICATION IDENTIFICATION	
CY ACT	29. ADDRESS WASHINGTON, D. C. 20243					30. FEDERAL GRANT IDENTIFICATION 04-09351	
ASER	31. ACTION	INNEI	NDING		34. Year month day		
	KK a. AWARDE	-	2,750 .00	33. ACTION DATE > 1978 12 28		STARTING 1978 12 01	
003	D b. REJECTE		2,755 .00	35. CONTACT FOR ADI	DITIONAL INFORMA- lephons number)	36. Year month day	
I	C. RETURNS		.00		n D. Newman	DATE 1900 09 30	
15	d. DEFERM	u. Louis	.00	202-34	3-4941	37. REMARKS ADDED	
ECT	O. WITHOR		5,505 .00			Yes KNo	
41	33.	s. In taking above action	ion, any comments received fr	rom clearinghouses were con-	b. FEDERAL AGENCY A-	95 OFFICIAL	
	FEDERAL AG	ENCY it has been or is being m	onse is due under provisions of made.	rent 1, UMB Circular A-95,	(Name and telephone SAME AS	The Control of the Co	

The Heritage Conservation Section of Arizona State Parks has reviewed the Armory Park Historic District: Olson House Roof Restoration Project and finds it is in conformance with the Secretary of the Interior's Standards for Historic Preservation Projects, and complies with the Memorandum of Agreement executed February 10, 1978 between HCRS, the Advisory Council on Historic Preservation, and the State of Arizona.

Del M. Journe

4	FEDERAL	ASSISTANCE	2. APPLI- CANT'S	e. NUMBER	3. STAT. B. NUI	MBLR AZ 78 10-0015		
•	1. TYPE TO PR	EAPPLICATION	APPLI-	b. DATE	TION b. DAI	E Year month day		
	I OF	PLICATION	CATION	19 78 TT 27	autores.	IGNED 19 78 1 10		
	(Mark ap- 140	TIFICATION OF INTENT (Opt.) PORT OF FEDERAL ACTION	Leave Blank					
	4. LEGAL APPLICAT	NT/RECIPIENT			S. FEDERAL EMPLO	OYER IDENTIFICATION NO.		
	a dantisant Name	: State of Arizo			De commercial resultant	086001-101		
	b. Organization Unit	: AZ State Parks		itago Cons Soc		5.0000.1-10.1		
	e. Street/P.O. Box	: 1688 West Adam		reage cons. sec.	1 - MILLS	JBER 7 5 0 9 0 4		
	d. City	: Phoenix		Maricopa	GRAM b. TITE			
	f. State	: Arizona	g. ZIP Cada:		Federal His	storic Preservation		
	h. Contact Person (1/c			2) 271-4174	Catalog)			
25 (4)	& telephone No.)							
10 03	Armory Park	CRIPTION OF APPLICANT'S I Historic District	ROJECT	rown House Ex-	a. Type of Applic			
100		ration Project.			B-Inferstate C-Substate	H-Community Action Agency I- Higher Educational Institution I-Indian Triba		
/ESS		e J.K. Brown Hous			District D-County	K-Other (Specify):		
N. S. S.		architect Henry			E-City F-School District			
12		acteristics of Ti			G-Special Purpose District	Enter appropriate letter A		
5		significant struc			9. TYPE OF ASSIST	ANCE		
7		trict. Goal of			A-Basic Grant 2-Supplemental Grant	D-Insurance		
SHO	lize and res	tore the exterior	masonry	and woodwork.	C-Loan	Enter appro- priate letter(c)		
125	10. AREA OF PROJ	EGT IMPACT (Names of cities States, etc.)	, counties,	11. ESTIMATED NUM-	12. TYPE OF APPLI			
		icson, Arizona		BER OF PERSONS BENEFITING	A-New C-Revision E-Augmentation E-Renewal D-Continuation Enter appropriate letter			
				400,000				
	13. PROPOSED FUNDING 14. CONGRESSIONAL DIS				A-increase Dollars	GE (For 12c or 12c) F-Other (Specify):		
	e. FEDERAL \$	2,500 .co a. APPLICA	NT -	b. PROJECT	B-Decrense Dollars C-Increase Duration			
	b. APPLICANT	2.500 .60	ECT START	2	0-Decrease Duration E-Cancellation			
	d. LOCAL	DATE	Year month day	DURATION		Enter appropriate letter(s)		
	e: OTHER		MATED DATE TO	Year worth day	19. EXISTING FEDE	RAL IDENTIFICATION NUMBER		
	f. TOTAL S	BE S	HEMITTED TO	19 78 27				
		CY TO RECEIVE REQUEST (Name, City, State,		Conservation	21. REMARKS ADDED		
	& Recreation	Service, Dept.	of Interio	r, Wash	D.C. 20240	⊠ You Ho		
90		he best of my knowledge and beli		by OMB Circulate Inis appropriate clearing	dication was submitted, p	cursuant to in Response are attached citached		
CATTON	THE true at	this prospplication/application : id correct, the document has be	ne					
200		ethorized by the governing body disent and the applicant will com		na State Cleari	nghouse			
CERTI		e sitached assurances if the easi approved.	12					
1		1176	(3)	b. SIGNATURE		c. DATE SIGNED		
SCHOOL	CERTIFYING	Dorotti	/ H. Hall,	10	2/1/	Year month day		
257	REPRE- Stat	e Historic Pres.	Utticer	Moracky	HATAR	19 78 11 27		
-	24. AGENCY NAME	The state of the s						
	DEPARTMENT	OF THE INTERIOR		0		25. APPLICA- Year month day TION RECEIVED 1978-12-1		
	25. ORGANIZATIONA	AL UNIT HERITAGE		27. ADMINISTRATIVE OF	FICE GRANTS	28. FEDERAL APPLICATION		
MC1128	CONSERVATI	ON & RECREATION S	ERVICE	ADMINISTRATION		IDENTIFICATION		
100	29. ADDRESS	30. FEDERAL GRANT						
AGESTA	WASHINGTON	, D. C. 20243				04-09350		
	31. ACTION TAKEN	32. FUNDING	0.0		Year month day	STARTING 70 10 01		
170	XX s. AWARDED	a. FEDERAL \$ 2,	The state of the s		19 78 12 12	DATE 19 /8-12-01		
101	b. REJECTED b. APPLICANT		.00	35. CONTACT FOR ADI	Official InfORMA- lephons number)	The state of the s		
HEATDER.	C. RETURNED FOR	c. SYATE		.00 Stephen		DATE 19 80-9-30		
	d. DEFERRED	d. 10CAL				37. REMARKS ADDED		
HOLLDE	I a. WITHDRAWN	o. OTHER	.00.	202-343-	-4941	T Yes TiNo		
41	38.	a. In taking above action, any	comments received f	rom clearinghouses were con-	b. FEDERAL AGENCY A-	-95 OFFICIAL		
	FEDERAL AGENCY A-95 ACTION	sidered. If agency response is de it has been or in being made.	in under provisions o	7 Fort 1, DMB Caceler A-95,	(Name and releph) SAME A			

Section I, No. 7: The structure serves as a private residence, and will continue to do so. Required project application information is attached.

The Arizona State Parks Board (Heritage Conservation Section) has reviewed the Armory Park Historic District: J.K. Brown House Exterior Restoration Project and finds it is in conformance with the Secretary of the Interior's Standards for Acquisition and Development Projects and complies with the Memorandum of Agreement executed February 10, 1978 between HCRS, The Advisory Council on Historic Preservation, and the State of Arizona.

APPROVED.

APPLICA-	AZ-78-10-0015		
IDENTI- b. D/		th day	
5. FEDERAL EMPL	OYER IDENTIFICATION NO		
69086	5001-101		
	7001 101		
PRO- a. NU	JMBER 1 5 • 9	1014	
GRAM b. TI		1011	
(From			
Federal Hi	istoric Preservat	tion	
8. TYPE OF APPLI	CANT/RECIPIENT		
A-State B-Interstate	H-Community Action Agency I- Higher Educational Institution	,	
C-Substate District	J-Indian Tribe K-Other (Specify):	50	
D-County E-City			
F-School District G-Special Purpose			
District District	Enter appropriate le	tter A	
9. TYPE OF ASSIS			
A-Basic Grant B-Supplemental Grant	D-Insurance		
C-Loan	Enter appro- priets letter(a)	IA	
12. TYPE OF APPL	LICATION		
A-New C-Revision B-Renewal D-Continu			
B-Renewal D-Contin	Enter appropriate le	tter A	
15. TYPE OF CHANGE (For 12c or 12e)			
A-Increase Dollars	B-Decrease Collors C-Increase Duration		
C-Increase Duration D-Decrease Duration			
E-Cancellation	200		
The same of	Enter appro- priate letter(s)	NA	
19. EXISTING FED	ERAL IDENTIFICATION NUM		
Conservation	1 21. REMARKS ADDED	-	
D.C. 20243	X Yes ☐ No		
		Response	
		ttached	
nahouso		X	
nghouse	H	H	
	H	H	
	c. DATE SIGNED		
Dorsily A Hall		day	
Hall	19 78 12	12 7	
	25. APPLICA- Year mon TION RECEIVED 19 78 1	2 22	
FICE	70 1		
27. ADMINISTRATIVE OFFICE Grants Admin. Div.		28. FEDERAL APPLICATION IDENTIFICATION	
2111	20 FEDERAL COLUE		
	30. FEDERAL GRANT	-094	
Very month do			
Year month day	STARTING	day	
19 17 61 64	DATE 1979 1	1	
DITIONAL INFORM	ENDING	10. 10.77	
*	DATE 1980 9	30	
	37. REMARKS ADDED		
ewman			
	Yes KNO		
ь.	(Name and telep	FEDERAL AGENCY A-95 OFFICIAL (Name and telephone no.) same as #35	

Section I, No. 7: applying termite treatment. The Dietz House is used as a rental, and will continue to be used as same.

Required project application information is attached.

The Heritage Conservation Section of Arizona State Parks Board has reviewed the Armory Park Historic District: Dietz House Stabilization and Restoration Project and finds it is in conformance with the Secretary of the Interior's Standards for Historic Preservation Projects, and complies with the Memorandum of Agreement executed February 10, 1978, between Heritage Conservation and Recreation Service, the Advisory Council on Historic Preservation, and the State of Arizona.

JUNN Jongons.

	FEDE	RAL	ASSISTAN	CE	2. APPLI-	a. NUMBER	3. STAT	a. NUMBER	20 10 0015				
-	1. TYPE	=			CANT'S APPLI-	b. DATE	TION	b. DATE	8-10-0015				
	OF		APPLICATION		CATION	Legr month day	IDENTI-	ASSIGNED	Year month day				
	(Mark ap-	20	LICATION IFICATION OF INT	ENT (Oct)	Leave	19 /8 12 8	1	NOSIGNED	1978 1 10				
	propriate box)		ORT OF FEDERAL										
	4. LEGAL A	PLICAN	T/RECIPIENT		-	TO THE RESIDENCE AND THE PARTY OF THE PARTY	5. FEDERAL I	MPLOYER I	DENTIFICATION NO.				
	a. Applicant Na	me	:State of	Anizon	, and the co		1 6	9086001	-101				
	b. Organization		Control of the Control Control of the Control of th	A CONTRACTOR OF PARTY OF THE PA	Access to the second se	itage Cons. Sec.	T						
	c. Street/P.O.		:1688 Wes		bu., ner	rtage cons. sec.	6. PRO-	e. NUMBER	11 5 • 9 0 4				
	d. City		:Phoenix	t Audins	e. County	Maricopa	GRAM	b. TITLE					
g i	f. State		Arizona	(From Federal	ederal								
	h. Contact Per	ion (Nan	no	Catalog)	Histor	ric Preservation							
DATA	& telephon		:Dorothy										
	7. TITLE AN	D DESCI	RIPTION OF APP	3. TYPE OF A		ECIPIENT Junity Action Agency							
ğ						ation and Res-	B-Interstate	I- Highe	er Educational Institution				
100									- Indian Tribe (-Other (Specify):				
5													
I-RPPLICANT/RECIPIENT	structure in the Armory Park Historic District. It is G-Special Purpose a one-story, plastered adobe building with hipped								Enter appropriate letter				
7						nt further de-	9. TYPE OF A	SSISTANCE D-Insu	79800				
2	teriora	tion	of the wal	1s by r	epairing	broken adobes	B-Supplemental		Other Enter appropriate letter(s) A TION E-Augmentation Enter appropriate letter A				
SECTION						restore the	C-Loan						
25	10. AREA O	FROJE	CT IMPACT (Naz State	nes of cities, s, etc.)	counties,	11. ESTIMATED NUM- BER OF PERSONS BENEFITING	A-New C-F	Continuation					
		Tucs	on, Arizon	a		400,000		and the state of the state of	Enter appropriate letter A				
	13. PRO	OSED F	UNDING	14. CONGR	ESSIONAL DIS	STRICTS OF:		5. TYPE OF CHANGE (For 12c or 12c) -Increase Dollars F-Other (Specify):					
	a. FEDERAL	FEDERAL \$ 1,450 .00 a. APPLICA		a. APPLICAN	T	b. PROJECT	B-Decrease Dolla C-Increase Durat	rs	omer (Specify):				
	b. APPLICANT		1,450 .00		1 2		D-Decrease Dura						
	e. STATE		.00	.00 16. PROJECT START DURATION					Enter appro-				
	d. LOCAL		.00		78 9 1	1 6 Months	priate letter(s) N						
	e. OTHER		.00	BE SU	NTED DATE TO BMITTED TO	Year month day 19 78 12 8	19. EXISTING FEDERAL IDENTIFICATION NUMBER						
	f. TOTAL	\$	2,900 .co		AL AGENCY >		C	d 21	DEMARKS ADDED				
9		20. FEDERAL AGENCY TO RECEIVE REQUEST (Name, City, State, ZIP code) Heritage Conservation 21. REMARKS ADDED											
	& Recre		Service.	Dept. o		or, Washington, by OMB Circular A-95 this app	D.C. 202		Yes No				
ATION		data in	this preapplication,	application ar	structions	therein, to appropriate clearing							
	THE APPLICANT		l correct, the docu										
	CERTIFIES	the appl	icant and the applic	ant will compl		ona State Cleari	ngnouse						
SECTION INCERTIFI	THAT ►		approved.	11 410 646.50	(2)				HH				
=	23.	a. TYPE	NAME AND TITLE	Dorothy		b. SIGNATURE	,	c. D	ATE SIGNED				
2	CERTIFYING		e Historic			1 1 -1	1/1/	11	Year month day				
SEC	REPRE- SENTATIVE	Juut	C 1113001 10	10 Ma	Hall 19 78 12 8								
	24. AGENCY	NAME	25.	APPLICA- Year month day									
G	D	epart	ment of th		TION	EIVED 19 78 12 22							
	26. ORGANIZ					27. ADMINISTRATIVE OF	FICE		FEDERAL APPLICATION				
0		HCRS				Grants Admin.	Div.		IDENTIFICATION				
ş	29. ADDRES	S						30.	FEDERAL GRANT IDENTIFICATION				
4		Wash	ington, D			04-0945							
AGENCY ACTION	31. ACTION TAKEN		32.	FUNDING		Year month day			Year month day				
3	a. AWARDE		a. FEDERAL	\$ 1,4			19 19 01	DAT DAT	RTING 19 79 01 01				
	D b. REJECTED		b. APPLICANT	1,4	50 .00	35. CONTACT FOR ADDITIONAL INFOR TION (Name and telephone number)		ORMA- 36.	Year montil day				
I	c. RETURNED FOR AMENDMENT		URNED FOR c. STATE .0		.00)			E 19 80 09 30				
SECTION III—FEDERAL			d. LOCAL		.00	Stephen D. Newman		37.	REMARKS ADDED				
0			e. OTHER		.00	202-343-494	1						
3	. WITHDR	AWN	f. TOTAL	\$ 2,9	Charles of the sale service and				☐ Yes ⊠No				
	38.		sidered. If agency	response la due	under provisions	from clearinghouses were con- of Part 1, OMB Circular A-95,		NCY A-95 OFF telephone no.					
	FEDERAL AG		it has been or is be	ing made.			same a	ıs #35					

Section I, No. 7: exterior wood trim; and to remove existing vegetation which has a deleterious effect upon the structural stability of the building. Current and intended use of the property is residential/rental.

Required project application information is attached.

The Heritage Conservation Section of Arizona State Parks Board has reviewed the Armory Park Historic District: Kengla House Stabilization and Restoration Project and finds it is in conformance with the "Secretary of the Interior's Standards for Historic Preservation Projects" and complies with the Memorandum of Agreement executed February 10, 1978 between HCRS, the Advisory Council on Historic Preservation, and the State of Arizona.

	FEDERAL ASSISTANCE			2. APPLI- CANT'S	a. NUMBER	3. STATE APPLICA-	A. NUMBER	AZ-78-10-0015			
	1. TYPE OF ACTION	PREAPPLICATION APPLICATION		APPLI- CATION	b. DATE Year month day 19 78 12 1	TION IDENTI- FIER	b. DATE ASSIGNED	Year 19 78	month	10	
	(Mark ap- propriate	(Mark appropriate NOTIFICATION OF INTENT (Opt.) Leave									
		PPLICANT/RECIPIENT	Noticia]		5. FEDERAL E	EMPLOYER IDE	NTIFICATION	NO.		
	e. Applicant Na	me : State o	f Arizon	na			69086001-	101			
	b. Organization				tage Conserv.				6 8	_	
	c. Street/P.O.			Section	FRO-	e. NUMBER	115	• 9 0	0 4 1		
	d. City	: Phoenix			Maricopa	GRAM	b. TITLE				
	f. State	: Arizona		g. ZIP Code:	N	(From Federal					
	h. Contact Per	son (Name s No.) : Dorothy	Historia	Preser	rvati	on					
DATA	& telephon										
	toric Di	D DESCRIPTION OF APPI istrict: Fenton	HOUSE "	Stabiliza	ry Park HIS-	A-State	H-Communi	ANT/RECIPIENT I-Community Action Agency			
12	tion, ar	nd Rehabilitati	on Proje	ect. Tucs	on, Pima Co.,	B-interstate C-Substate	J- Indian Tr	I- Higher Educational Institution I- Indian Tribe			
1250		Built in 1880				D-County	K-Other (S	pecify):			
MI.	structu	re listed as si	anificar	nt to the	Armory Park	E-City F-School District G-Special Purpos		-		_	
S-APPLICANT/RECIPIENT	Historia	En	Enter appropriate letter A								
7	ize from	nt porch, repla	ce roof	, repair	deteriorated	9. TYPE OF A		2011			
	flooring	g, repair exter	A-Basic Grant B-Supplemental		priate letter(e) A						
SECTION		electrical sys			11 continue to	C-Loen		priate lett	er(s)	A	
23	10. AREA O	F PROJECT IMPACT (Nen State		. TYPE OF APPLICATION New C-Revision E-Augmentation							
					BENEFITING	E 5 7 7 7 7 7 7 7 7 7 7 7 7 7 7 7 7 7 7	newal D-Continuation				
	** ***	Tucson, Arizon			400,000	15 TYPE OF			400 46116	' [A]	
1				ESSIONAL DIS	b. PROJECT	A-Increasa Dolla	rs F-Other (S	priate letter(s) A ION E-Augmentation Enter appropriate letter A (For 12c or 12e) her (Specify): Enter appropriate letter(s) NA			
	a. FEDERAL \$ 5,000 .00 a. APPLICAN b. APPLICAN 5,068 .00		' 1	2	B-Decrease Dolla C-Increase Durat	ion	ther (Specify):				
	c. STATE	.00	16. PROJE	CT START	17. PROJECT	D-Decrease Duration E-Cancellation			M. House		
1	d. LOCAL	.00	DATE	78 12 1	DURATION 20 Months	Enter appro- priate letter(s)			.)	NA	
	e. OTHER	.00	23. ESTIMA	ATED DATE TO	Year month day					ER	
	f. TOTAL	\$ 10,068 .00									
	20. FEDERAL		21. REMARKS ADDED								
	& Recre		Yes N	•							
×	22.	a. To the best of my knowle data in this preapplication/		b. If required structions t	ty OMB Circular A-95 this appherein, to appropriate clearing	plication was subm	itted, pursuant to sponses are attach	in- No re-		ponse	
CATION	THE	true and correct, the docu-	ment has been			<u></u>					
H	CERTIFIES	duly authorized by the gov the applicant and the applic	ant will comply	y (a) Arizo	na State Cleari	inghouse				X	
Ç	THAT ▶	with the attached assurances ance is approved.	if the essist-	(2)							
SECTION II—CERTIFI	23.	(3)									
5	CERTIFYING			H. Hall,	10 -1	1/7	600	l'ear :	month	day	
325	CERTIFYING REPRE- SENTATIVE State Historic Pres. Officer Dorothy H. Hall, Dorothy H. Hall,						eer	19 78	12	11	
	24. AGENCY		PLICA- Year								
	DEPA	RECEIV	RECEIVED 19 70-01-02		-02						
_	26. ORGANIZATIONAL UNIT HERITAGE 27. ADMINISTRATIVE OFFICE GRANTS								LICATIO	N	
5	CONSERVATION AND RECREATION SERVICE ADMINISTRATION DIVISION										
7 80	29. ADDRES	30. FEI	DERAL GRAI	NT N							
2	A CONTRACTOR OF THE PARTY OF TH	INGTON, D. C. 2	FUNDING			Year month	day 34.	04-09	month	dan	
III-TEDERAL ACENCY ACTION	31. ACTION	TARLET	1 5 000		33. ACTION DATE	1979 01		NG 1979-0		uoy	
EER	b. REJECTE		5,0		35. CONTACT FOR ADI	DITIONAL INFO	ORMA- 36.		month	day	
F	C. RETURN		3,000 .0		TION (Name and to	isphone number	ENDIN DATE	G 80	-09-3		
F	AMENDA	A Company of the Comp		.00	Stephen D.	Newman		MARKS ADD			
8	d. DEFERR			.00	202-343-49						
SECTION	o. WITHDRAWN f. TOTAL \$ 10,0						Yes No				
•	38. a. In taking above action, any			mments received	from clearinghouses were con- of Part 1, OMB Circular A-95,		NCY A-95 OFFICI	AL			
	FEDERAL AG	ENCY It has been or is be		ander provisions		(atumb und	SAM	E AS #3	5		

Section I, No. 7: be used as offices for a non-profit organization. Required projects application information is attached.

The Heritage Conservation Section of Arizona State Parks Board has reviewed the Armory Park: Fenton House Stabilization, Restoration, and Rehabilitation Project and finds it is in conformance with the Secretary of the Interior's Standards for Historic Preservation Projects and complies with the Memorandum of Agreement executed February 10, 1978 between HCRS, the Advisory Council on Historic Preservation and the State of Arizona.

Dolm. farme

1 1111

	FEDE	RAL	ASSISTAN	CE	2. APPLI- CANT'S	e. NUMBER	APPLICA-	AZ 78 1	0-0015		4		
	TOTAL STREET		PREAPPLICATION APPLICATION NOTIFICATION OF HITENT (Opt.) REPORT OF FEDERAL ACTION		APPLI- CATION	b. DATE Year menth day 19 78 12 21	IDENTI-	b. DATE ASSIGNED	Year 19 78	month]	day 10		
	(Mark ap- propriate box)				Leave Blank								
	4. LEGAL AF	me	:State Of			rd (Her. Cons.)		EMPLOYER IDENTIFICATION NO.					
	b. Organization c. Street/P.O. d. City f. State b. Contact Pers & telephon	Box son (Nan	:1688 Wes :Phoenix :Arizona	t Adams	e. County :	Maricopa 85007	e. NUMBER b. TITLE Histor						
SECTION !-APPLICANT/RECIPIENT DATA	Armory zation Pima Co	Park and ounty	Historic Rehabilita , Arizona.	Distric tion Pr Built	A-State B-Interstate C-Substate District D-County E-City F-School District	e J- Indian Tribe K-Other (Specify): District							
	ture w	ith co	olumned po	rch and ding wi	balcony. thin the	ne-style struc- . It is listed Armory Park ect is to	G-Special Purpose District 9. TYPE OF AS A-Basic Grant B-Supplemental (C-Loan	SSISTANCE D-Insuran	nter appropri cs Enter ap priate let	pro- [A		
	10. AREA OF		CT IMPACT (Nar State	s, etc.)	counties,	11. ESTIMATED NUMBER OF PERSONS BENEFITING 400,000	The second secon	Revision E-Augmentation -Continuation Enter appropriate letter			<i>-</i>		
	13. PROF	POSED F		14. CONGR	RESSIONAL DIS		15. TYPE OF C	이번에 하게 하는 아니라는 것이 없었다면 하게 하는 사고를 했다.	(For 12c or 12e) Other (Specify):				
	a. FEDERAL b. APPLICANT	\$ 10,000 .00 a. APPLI			т ₁	b. PROJECT 2	rs r—other (x	(pecify):					
	e. STATE .00 16. PROJE DATE d. LOCAL .00 19			CT START	17. PROJECT D'ON Months	E-Cancellation	Enter appropriate letter(s)						
	BE SU				ATED DATE TO BMITTED TO AL AGENCY	Year month day 19 78 12 21	FEDERAL IDE	RAL IDENTIFICATION NUMBER					
		d 21. R	21. REMARKS ADDED										
_	Rec. Service, Department of Interior, Washington, D. C. 20243 21. REMARKS ADDED No 22. a. To the best of my knowledge and belief, b. If required by OMB Circular A-95 this application was submitted, pursuant to in. No re- Response												
II-CERTIFICATION	THE APPLICANT CERTIFIES THAT	data in true and duly aut the appli	this preapplication, correct, the docu horized by the gov cant and the applic attached assurances	application ar ment has bee erning bedy o ant will compl	structions of (1) Ariz	therein, to appropriate clearing	ponses are attac	hod: sponss	atte	ached			
SECTION II	23. CERTIFYING REPRE- SENTATIVE		thy H. Ha	11, SHP	0	Dorathy H Hall			e. DATE SIGNED Year month day 19 78 12 21				
	24. AGENCY	25. AP	25. APPLICA- Year month day										
			OF THE INT			T	<u> </u>	RECEI		9-12-			
80	26. ORGANIZ CONSER		N AND RECE	TAGE	SERVICE	ADMINISTRATIVE OFFICE GRANTS ADMINISTRATION DIVISION			28. FEDERAL APPLICATION IDENTIFICATION		N		
5	29. ADDRES				30. FE	DERAL GRA	NT						
1	WASHIN	GTON.	D. C. 202		ID	04-0954							
III—FEDERAL AGENCY ACTION	31. ACTION TAKEN in a. AWARDED in b. REJECTED in c. RETURNED FOR AMENDMENT in d. DEFERRED		32. FUNDING				Year month	day 34.	EATTO-ST	month	-		
PAL									19 /9-				
303			b. APPLICANT			35. CONTACT FOR ADI		A- 36. Year month day ENDING DATE 19 80-09-30		335			
Ιį			ENDMENT d. LOCAL .O.		.00.		DATE	19 80-		<u> </u>			
5					.00.		Stephen D. Newman		37. REMARKS ADDED				
SECTION			e. OTHER	20	.00.		741	-	☐ Yes ⊠No				
2	e. WITHDR	VIIII	f. TOTAL		oo. 000	from clearinghouses were con-	b. FEDERAL AGE			-			
	FEDERAL AG		sidered. If agency it has been or is be	response is due	under provisions	of Part 1, OMB Circular A-95,	(Name and	telephone no.)	ME AS #	35			

do basic stabilization and rehabilitation (roof, termite treatment, and rewiring) under phase I and provide the necessary architectural services for not only phase I but phase II as well. Phase II will be submitted as a FY 1979 project. At present the Amado House is vacant. Intended use of the structure is as offices for the Tucson Symphony Women's Association.

Required project application information is attached.

The Heritage Conservation Section of Arizona State Parks Board has reviewed the Amado House Stabilization and Rehabilitation Project, Phase I, and finds it is in conformance with the "Secretary of the Interior's Standards for Historic Preservation Projects," and complies with the Memorandum of Agreement executed February 10, 1978 by the Heritage Conservation and Recreation Service, the Advisory Council on Historic Preservation, and the State of Arizona.

Delangue 1/10/78

1	FEDE	RAL A	SSISTAN	CE	2. APPLI- CANT'S	a. NUMBER	APPLICA- A	UMBER Z 78	10-0015			
	1. TYPE PREAPPLICATION ACTION X APPLICATION				APPLI- CATION	b. DATE 19 78" "Y"2" 426	TION IDENTI- FIER A	ATE SSIGNED	Year 19 78	month day		
	propriate box)		CATION OF INT		Leave Blank							
	4. LEGAL AF		State o	5. FEDERAL EMPLOYER IDENTIFICATION NO. 69086001-101								
	a. Applicant Nat				nd /llon Cons \	0300000	1-101					
	b. Organization	Unit :				rd (Her. Cons.)	6.	5. 17 15 1 10 10				
4	c. Street/P.O. I	Box :	1688 We	st Adams	S	PRO- a. NUM				· P U 4		
	d. City	:	Phoenix		e. County: Maricopa GRAM (From							
	f. State	:	Arizona		g. ZIP Code:		Federal	ric Pres	ervation			
2	h. Contact Pers & telephone		Catalog)									
DATA	7. TITLE AN	ICANT/F	ECIPIENT									
5	Armor	y Park	A-State B-Interstate	H-Comm	unity Action Agender Educational Inst	cy titution						
5	lizat	tion, R	estorati	on, and	Kenabili	tation Project.	C-Substate District	J- Indian	Tribe			
M						in 1895, the	D-County E-City	ARRESTOR	M7.# 40.00 # 6.45			
M						ed adobe,	F-School District					
SECTION 1-APPLICANT/RECIPIENT	Anglo-Territorial-style structure listed as con-								Enter appropriate letter A			
Ī	tributing to the Armory Park Historic District. 9. TYPE OF ASSISTA											
2	Goal of the project is stabilization of exterior walls, restoration of door and window frames and G-Loga								E-Other Enter appro-			
Ē	7-7500000000000000000000000000000000000					ow trames and	C-Loan		priate letter(s) A			
8	10. AREA OF	PROJECT	IMPACT (Nan	nes of cities,	counties,	11. ESTIMATED NUM- BER OF PERSONS	12. TYPE OF APP					
	Tucson Anizona BENEFITING							B-Renewal D-Continuation				
. 8	35.2533	SERVICE OF		14 00000	400,000	15. TYPE OF CHANGE (For 12c or 12e)						
		s1500			ESSIONAL DIS		A-Increase Dollars		IDENTIFICATION NO. 1 5 • 9 0 4 1 5 • 9 0 4 1 5 • 9 0 4 1 5 • 9 0 4 1 5 • 9 0 4 1 5 • 9 0 4 1 5 • 9 0 4 1 5 • 9 0 4 1 5 • 9 0 4 1 5 • 9 0 4 1 5 • 9 0 4 1 5 • 9 0 4 1 6 7 8 1 7 8 8 1 8 1 8 8 1 8			
	b. APPLICANT 1500 .00 a. APPLICANT 1500 .00		a. APPLICAN	1	b. PROJECT	B-Decrease Dollars C-Increase Duration		N/A				
	c. STATE	1300	.00	16. PROJE	CT START	17. PROJECT	D-Decrease Duration E-Cancellation					
	d. LOCAL	LOCAL .00 DATE			78 9 nth day	DURATION 24 Months						
	e. OTHER		.00	18. ESTIMA	ATED DATE TO	Year month day	19. EXISTING FED	ERAL ID				
	f. TOTAL											
	20. FEDERAL				ame, City, State,			21.	21. REMARKS ADDED			
_	HCRS	C. C. Salaman Mark Mark Marketing		and the second s		Washington, D.			∑ Yea □ No			
KO	22.		est of my knowled is preapplication/		b. If required structions t	by OMB Circular A-95 this app herein, to appropriate clearingh	lication was submitted, louses and all respons	pursuant es are ati	to in. No re- ached: sponse			
CATION	THE APPLICANT	true and c	orrect, the docu	ment has been	0	ona State Clear						
	CERTIFIES	the applican	ized by the gov									
CER	THAT ▶	with the at		H	H							
SECTION 11—CERTII	23.		AME AND TITLE		(3)	b. SIGNATURE	I. D	La DATE SIGNED				
5	CERTIFYING			11 CUD	^		-					
38	REPRE- SENTATIVE	Dorot	hy H. Ha	11, 587	Dorothy H Hall				1978 12 26			
-	24. AGENCY	NAME						25.	25. APPLICA- Year month day			
	DEPARTN	MENT OF	REC	EIVED 19 ⁷⁹	-01-08							
	26. ORGANIZATIONAL UNIT HERITAGE 27. ADMINISTRATIVE OFFICE GRANTS									ICATION		
5	CONSERVATION AND RECREATION SERVICE ADMINISTRATION DIVISION								IDENTIFICATIO	N		
SECTION III—FEDERAL ASERCY ACTION	WASHING		30.	FEDERAL GRAI IDENTIFICATIO 04-0962	NT N 4							
ME	31. ACTION	TAKEN 3	2.	FUNDING			Year month da	State of the state		month day		
3	AWARDED B. REJECTED C. RETURNED FOR AMENDMENT d. DEFERRED O. WITHDRAWN		FEDERAL	\$ 1,5	00.00		1979 011	DAT	E 19 79	-01-01		
200			ECTED b. APPLICANT 1,500 .00 URNED FOR c. STATE .00		35. CONTACT FOR ADDITIONAL INFORMA-				month day			
5					.00	0_			ENDING 19 80-09-30 37. REMARKS ADDED			
=					.00							
0			OTHER		.00	202-343-494			The control of the second profit sector of the sector of t			
325			TOTAL	\$ 3,0	00. 00			☐ Yes ☑No				
enno.	38. a. In taking above action, any co sidered. If agency response is due				omments received	from clearinghouses were con-	b. FEDERAL AGENCY (Name and telep					
	FEDERAL AG		has been or is be						AME AC A			

some interior wood floors, and rehabilitation of electrical, mechanical, and plumbing systems. Intended and existing use: rentals.

Required project application information is attached.

The Heritage Conservation Section of Arizona State Parks Board has reviewed the Armory Park Historic District: Degner House Stabilization, Restoration, and Rehabilitation Project and finds that it is in conformance with the "Secretary of the Interior's Standards for Historic Preservation Projects" and complies with the Memorandum of Agreement executed on February 10, 1078 between the Heritage Conservation and Recreation Service, the Advisory Council on Historic Preservation, and the State of Arizona.

APPROVED July 199

	FEDE	RAL ASSISTANC	CE 2. APPLI-	a. NUMBER	APPLICA- AZ	BER 78-10-0015				
_	1. TYPE OF ACTION	PREAPPLICATION APPLICATION	APPLI- CATION	b. DATE Year month day 19 78 12 27	TION IDENTI- FIER ASSI	Year month day GNED 19 78 7 10				
	(Mcrk ap- propriate box)	☐ NOTIFICATION OF INTE	Denve							
		PPLICANT/RECIPIENT	NOTION		5. FEDERAL EMPLOY	YER IDENTIFICATION NO.				
	a. Applicant Na	me : State of	f Arizona		69086	6001-101				
	b. Organization			ritage Con. Sec.	6.					
	c. Street/P.O.	Box : 1688 Wes		: Maricopa	PRO NUM					
	d. City	: Phoenix	GRAM b. TITLE							
	f. State	: Arizona	Federal	storic Preservation						
	h. Contact Peri	Donothy	Catalog) H1S							
DATA	7. TITLE AN	ANT/RECIPIENT								
ENT			se Stabilizatio		B-Interstata (-	-Community Action Agency - Higher Educational Institution				
ECIP	tation	Project. Tucson	, Pima County,	Arizona. Built	District K	-Indian Tribe -Other (Specify):				
T/R				ory brick struc-	D-County E-City					
-APPLICANT/RECIPIENT	toric D	istrict. Althou	uting to the Ar gh it has many	characteristics						
I			tecture, no pos			D-Insurance				
SECTION			ouse as a Trost		B-Supplemental Grant C-Loan					
SEC		F PROJECT IMPACT (Nam	l of project is	11 ESTIMATED NUM.	12. TYPE OF APPLIC					
		States	, etc.)	BER OF PERSONS BENEFITING	A-New C-Revision E-Augmentation B-Renewal D-Continuation					
		Tucson, Arizor	na	400,000		Enter appropriate letter A				
	13. PROF	POSED FUNDING	14. CONGRESSIONAL DIS		15. TYPE OF CHANG	E (For 12c or 12e) -Other (Specify):				
	4. 125 tine 9 5,000 .00		a. AFPLICANT	b. PROJECT	B-Decrease Dollars C-Increase Duration	N/A				
	b. APPLICANT	5,000 .00	16. PROJECT START	2 17. PROJECT	D-Decrease Duration E-Cancellation	N/A				
1 98	e. STATE	.00	DATE Year month day	DURATION 20 Months		Enter appropriate letter(s)				
	e. OTHER	.00	18. ESTIMATED DATE TO	Year month day	19. EXISTING FEDER	AL IDENTIFICATION NUMBER				
	f. TOTAL	\$ 10,000 .00	BE SUBMITTED TO FEDERAL AGENCY	19 78 12 27						
	20. FEDERAL AGENCY TO RECEIVE REQUEST (Name, City, State, ZIP code) Heritage Conservation 21. REMARKS ADDED									
_				Yes No						
CATION	22.	a. To the best of my knowled data in this preapplication/s	application are structions	by OMS Circular A-95 this app therein, to appropriate clearing	houses and all responses	are attached: sponse attached				
	APPLICANT	true and correct, the document duly authorized by the gove	uning body of							
II—CEXTIF	CERTIFIES THAT	the applicant and the applica with the attached assurances	if the essist- (2)	ona State Cleari	learinghouse \Box					
Ï		ance is approved.	(3)							
20	23. CERTIFYING		Dorothy H. Hall	b. SIGNATURE	1 1	c. DATE SIGNED Year month day				
SECTION	REPRE-	State Historic		Docathy	H Hall	¹⁹ 78 12 27				
-	24. AGENCY	NAME MENT OF THE INTE	Officer ERIOR	1 dei v		25. APPLICA- Year month day TION 1978-01-08				
		ATIONAL UNIT HERIT	FICE GRANTS	28. FEDERAL APPLICATION						
		VATION AND RECRI		1 - ASSESSED TO SERVICE STREET, NO. 10. TO SERVI	ADMINISTRATION DIVISION 28. FEDERAL APPLICATION IDENTIFICATION					
CY ACTION	29. ADDRESS		MARS.			30. FEDERAL GRANT IDENTIFICATION 04-09625				
AGENCY	31. ACTION	TAKEN 32.	FUNDING		Year month day	34. Year month day				
	KKa. AWARDE		\$ 5,000 .00		1979 01 17	STARTING 79-01-01				
III—FEDERAL	D b. REJECTE		5,000 .00	35. CONTACT FOR ADI	DITIONAL INFORMA- lephone number)	36. Year month day				
Ī	C. RETURN		.00	4		DATE 19 80-09-30				
	AMENDA	a. LUGAL	.00	Stephen D.		37. REMARKS ADDED				
SECTION	a. DEFERRI		s 10,000 .00	202-343-494	1	☐ Yes ☑No				
24			action, any comments received	from clearinghouses were con-	b. FEDERAL AGENCY A-S	S OFFICIAL				
	FEDERAL AG	ENCY sidered. If agency re	esponse is due under provisions	of Part 1, OMB Circular A-95,	(Name and telephon					

Section I, No. 7: exterior walls, foundation, porch, balcony, interior plaster, and chimneys; and to rehabilitate electrical system. Structure will remain a single-family residence. Required project application information is attached.

The Heritage Conservation Section of Arizona State Parks Board has reviewed the Buxton House Stabilization and Rehabilitation Project and finds it is in conformance with the Secretary of the Interior's Standards for Historic Preservation Projects, and complies with the Memorandum of Agreement executed February 10, 1978 between the Heritage Conservation & Recreation Service, the Advisory Council on Historic Preservation and the State of Arizona.

ST., NDARD FORM 424 PAGE 2 (10-75)

ARCHITECTURAL STYLE: SPANISH COLONIAL REVIVAL / BUNGALOID

architect/m.builder:

landscape/garden designer:

interior decorator:

engineer:

artist/artisan:

builder/contractor:

ETHNIC GROUP:

NAMES:

(label role

personal HENRY TROST, ARCHITECT, DESIGNED LIBRARY BLDG.

WITHIN DISTRICT 1900. / MEMORIAL BENCH IN FRONT OF appropriate date) LIBRARY DESIGNED BY BERNARD MAYBECK AND SCULPTED BY

events BENIAMINO BUFFAND; DONATED BY MERRIU P. FREEMAN, LOCAL BANKER.

institutional SOUTHERN PACIFIC RAILROAD - NEIGHBORHOOD WAS BUILT IN LARGE PART TO HOUSE FAMILIES OF EMPLOYEES.

DATES:

DATE OF CONSTRUCTION (Specific date or 1/4 of century): LAST QUARTER 19TH CENT: TO

IST QUARTER 20TH CENT.

DATE(S) OF "MAJOR" ALTERATIONS: HISTORICALLY SIGNIFICANT DATE(S):

/ Late mm 19th -- early soth C.

SOURCE: (OF NOMINATION)

PRIVATE

LOCAL GOV"T

MUNICIPAL.

COUNTY

FEDERAL AGENCY:

ACREAGE: (to nearest tenth of an acre) 98

COMMENTS: (include architectural information here)

DISTRICT COMPRISED OF PRIMARILY ONE STORY, STUCCOED BRICK OR ADOBE RESIDENTIAL STRUCTURES WITH A FEW COMMERCIAL PROPERTIES PRESENT, STYLES RANGE FROM BUNGALOID TO GREEK REVIVAL TO SPANISH BARDQUE REVIVAL. Vernacularto

When have a synthemal significant Is and of me name of the ote. Que there any

SIGNIFICANCE: (maximum two sentences)

DISTRICT ESTABLISHED IN THE 1880'S WITH THE COMING OF THE SOUTHERN PACIFIC RAILROAD, RELATIVELY UNALTERED SINCE FEARLY 20TH CENTURY.

NR Data Sheet

DATE: 10-15-76
Reviewer INITIALS: NESSAM

NR DOE 7/30/76

NAME as IT APPEARS IN FEDERAL REGISTER: Armory Park Historic Residential District
OTHER NAMES:

OWNER OF PROPERTY: (Circle)

Multiple
PRIVATE STATE LOCAL GOV'T MUNICIPAL COUNTY OTHER

ADMINISTRATOR(underline) FEDERAL(AGENCY NAME):

NPS REGION: (CIRCLE) N.ATLANTIC MID ATLANTIC SOUTHEAST MIDWEST

SOUTHWEST ROCKY MOUNTAIN MEST PACIFIC NORTHWEST

FEATURES:

INTERIOR EXTERIOR ENVIRONS

_ substantially intact-1 _ unknown -5 _ unknown -6 _ not applicable - 7 _ not applicable - 8 _ Not applicable - 9

-Interior, exterior, environs not intact-0

historic district?

NITELD NATIONAL REGISTER HISTORIC DISTRICT? YES NO.

WITHIN NATIONAL HISTORIC LANDMARK? YES NO IF YES, NAME:

ADAPTIVE USE: YES NO Saved? YES NO

FUNCTION(S): (use vocabulary words)

then- residential, mixed

now- residential, commercial, educational, religious

SIGNIFICANCE:

ARCHEULUGY-PREHISTORIC LANDSCAPE ARCHITECTURE __RELIGION _entertainment _LAW/Gov't/politics _science ARCHEOLOGY-HISTORIC _health AGRICULTURE _LITERATURE recreation ARCHITECTURE _SOCIAL/HUMANITARIAN _settlement _socio/cultural _EXPLORATION 15 THANSPORTATION COMMERCE __PHILOSOPHY _urban & commun __POLITICS/GOVERNMENT __COMMUNICATIONS _INDUSTRY _OTHER (SPECIFY) planning _INVENTION Claims

"first" YES N

"oldest" YES NO

eeonly2 YES NO

ARCHITECTURAL STYLE: SPANISH COLONIAL REVIVAL / BUNGALOID

architect/m.builder:

landscape/garden designer:

interior decorator:

engineer:

artist/artisan:

builder/contractor:

ETHNIC GROUP:

NAMES: (label role

personal HENRY TROST, ARCHITECT, DESIGNED LIBRARY BLDG. WITHIN DISTRICT 1900 . / MEMORIAL BENCH IN FRONT OF

appropriate date) LIBRARY DESIGNED BY BERNARD MAYBECK AND SCULPTED BY events BENIAMINO BUFFANO; DONATED BY HERRIU P. FREEMAN,

LOCAL BANKER.

institutional SOUTHERN PACIFIC RAILROAD - NEIGHBORHOOD WAS BUILT IN LARGE PART TO HOUSE FAMILIES OF EMPLOYEES.

DATES:

DATE OF CONSTRUCTION (Specific date or 1/4 of century): LAST QUARTER 19TH CENT: TO IST QUARTER 20TH CENT DATE(S) OF "MAJOR" ALTERATIONS:

HISTORICALLY SIGNIFICANT DATE (S):

Latem 19th -- early soth C.

SOURCE: (OF NOMINATION)

PRIVATE

LOCAL GOV"T

MUNICIPAL

COUNTY

FEDERAL AGENCY:

ACREAGE: (to nearest tenth of an acre) 98

COMMENTS: (include architectural information here)

Primarely residential district containing approximately District comprised of some 90 primarily 1-story, stuccoed brick or adobe residential in a west variety of styles;

structures with a few commercial properties present, notable buildings included the Revival (1900)

1900 Neo-Classical Tucson Public Library designed by Henry Trost, the 1902 Greek revival the Missim Skyle Healy House also designed by Treet, 1908 Glennwood Hotel in the stile the 1895

(1895)(0) Queen Anne Syla Wood House and the 1885 Spanish Baroque style Safford School building!

OF STATES, AND MEDICAL PROPERTY OF STATES OF S

including: vernacular, Bungaloid,

Prea Greek Revival, Mission & Spanish Baroque Revival. District established in the 1880's

with the arrival of the Southern Pacific Railroad; relatively unaltered since the early,

20th 6



"Managing and conserving Arizona's natural, cultural and recreational resources"

November 29, 2011

Carol Shull
Keeper of the National Register
National Park Service
1201 Eye Street, NW 8th Floor (MS2280)
Washington, D.C. 2005-5905



RE: NATIONAL REGISTER OF HISTORIC PLACES CORRECTION FORMS

Dear Ms. Shull:

I am pleased to submit the National Register of Historic Places Registration Correction Forms for the following Historic Districts:

Armory Park Historic District

♦ 739 South Jacobus Avenue, Tucson AZ

Bisbee Residential Historic District

- 84 Shearer Avenue, Bisbee AZ
- 404 Oak Avenue, Bisbee AZ
- ♦ 45A Spring Canyon, Bisbee AZ
- ♦ 802B Tombstone Canyon, Bisbee AZ

Clarkdale Historic District

♦ 1312 1st South Street, Clarkdale AZ

Evergreen Historic District

♦ 111 West 7th Place

Indian Ridge Historic District

Please see documentation for 29 properties

Accompanying documentation is enclosed, as required. Should you have any questions or concerns please contact me at vstrang@azstateparks.gov or at 602.542.4662.

Janice K. Brewer Governor

State Parks Board Members

Chair Fracey Westerhausen Phoenix

Walter D. Armer, Jr. Vail

> Reese Woodling Tucson

> > Larry Landry Phoenix

Alan Everett Sedona

William C. Scalzo Phoenix

> Maria Baier State Land Commissioner

Renée E. Bahl Executive Director

Arizona State Parks 1300 W. Washington Phoenix, AZ 85007

Tel & TTY: 602.542.4174 AZStateParks.com

800.285.3703 from (520 & 928) area codes

General Fax: 602.542.4180

Director's Office Fax: 602.542.4188 Sincerely,

Strang

zona

Vivia Strang, CPM

National Register Coordinator

State Historic Preservation Office

Enclosures

VS:vs

Cc: Eric Vondy, State Tax Program Coordinator



Janice K. Brewer Governor

Bryan Martyn Executive Director



Board Members

Alan Everett, Sedona, Chair Walter D. Armer, Jr., Vail Mark Brnovich, Phoenix R. J. Cardin, Phoenix Kay Daggett, Sierra Vista Larry Landry, Phoenix Vanessa Hickman, State Land Commissioner



February 24, 2014

Carol Shull Keeper of the National Register National Park Service 1201 Eye Street, NW 8th Floor (MS2280) Washington, D.C. 2005-5905

RE: AMENDMENTS TO NATIONAL REGISTER NOMINATIONS

Dear Ms. Shull:

Request for National Register Nomination amendments to:

- NORTH ENCANTO HISTORIC DISTRICT 1702 W. Flower, Phoenix AZ
- VILLA VERDE HISTORIC DISTRICT 1912 W Granada, Phoenix AZ
- RINCON HEIGHTS HISTORIC DISTRICT 316 N Cherry, Tucson AZ
- ARMORY PARK HISTORIC DISTRICT 383 S Stone, Tucson AZ 76000378

Accompanying documentation is enclosed, as required. Should you have any questions or concerns please contact me at wstrang@azstateparks.gov or at 602.542.4662.

Sincerely,

Vivia Strang, CPM

National Register Coordinator State Historic Preservation Office

Arizona State Parks

Enclosures