


Form No. 10-301a (Pev. 10-7.)

UNITED STATES DEPARTMENT OF THE INTERIOR NATIONAL PARK SERVICE

NATIONAL REGISTER OF HISTORIC PLACES PROPERTY PHOTOGRAPH FORM



SEE INSTRUCTIONS IN HOW TO COMPLETE NATIONAL REGISTER FORMS TYPE ALL ENTRIES ENCLOSE WITH PHOTOGRAPH

1 NAME

HISTORIC

Farallones, Farallone Islands, Los Farallones

AND/OR COMMON

South Farallons, Farallon Islands, Southeast Farallon

2	LOCATION								San			
	CITY, TOWN				VICINI			COUNTY	Franc	cisco	STATE CA	
	Approximately	28	miles	west	of	San	Francis	co				
3	PHOTO REFE	RE	NCE									
	PHOTO CREDIT U. S. Coast Gu	ard	E					DATE OF	РНОТО	1968	}	

NEGATIVE FILED AT

12th Coast Guard District, San Francisco, CA

4 IDENTIFICATION

DESCRIBE VIEW, DIRECTION, ETC. IF DISTRICT, GIVE BUILDING NAME & STREET

РНОТО NO. 1

The Southeast Farallons, looking west, northwest, with extensive U. S. Coast Guard navigational aid installations centered on level portion of main island.



Form No. 10-301a (Pev. 10-7 +)

> UNITED STATES DEPARTMENT OF THE INTERIOR NATIONAL PARK SERVICE

NATIONAL REGISTER OF HISTORIC PLACES PROPERTY PHOTOGRAPH FORM

FOR NPS USE	ONLY
RECEIVED	JUN 1 0 1976
	MAR 8 1977
DATE ENTERE	5 MAR 0 1971

San

DATE OF PHOTO

SEE INSTRUCTIONS IN HOW TO COMPLETE NATIONAL REGISTER FORMS TYPE ALL ENTRIES ENCLOSE WITH PHOTOGRAPH

1 NAME

HISTORIC

Farallones, Farallone Islands, Los Farallones

AND/OR COMMON

South Farallons, Farallon Islands, Southeast Farallon

2	LOCATION
· ·	

CITY, TOWN					OF	COUNTY	Francisco	STATE	CA
Approximately	28	miles	west	of	San	Francisco			

35 PHOTO REFERENCE

PHOTO CREDIT Richard D. Bauer

NEGATIVE FILED AT

San Francisco Bay National Wildlife Refuge


IDENTIFICATION

DESCRIBE VIEW, DIRECTION, ETC. IF DISTRICT, GIVE BUILDING NAME & STREET

рното но. 4

April 3, 1968

Steller sea lions hauled out on Southeast Farallon. In the early 1800's sea lions were hunted for their pelts.



Form No. 10-301a (Pev. 10-7))

> UNITED STATES DEPARTMENT OF THE INTERIOR NATIONAL PARK SERVICE

NATIONAL REGISTER OF HISTORIC PLACES PROPERTY PHOTOGRAPH FORM

FOF	R NP	SUSE	ON	LY				
			.88) 1 (40-		Da ^{da} en	
HE	EIVI	. U			197	6		
					بيدەر كە ئەر			
DA	TE EN	ITERE	D	MA	R 8	197	7	

SEE INSTRUCTIONS IN HOW TO COMPLETE NATIONAL REGISTER FORMS TYPE ALL ENTRIES ENCLOSE WITH PHOTOGRAPH

11 NAME

HISTORIC

Farallones, Farallone Islands, Los Farallones

AND/OR COMMON

South Farallons, Farallon Islands, Southeast Farallon

CITY, TOWN			V	CINIT	Y OF	COUNTY Francisco	STATE	CA	
Approximately	28	miles	west	of	San	Francisco			

PHOTO REFERENCE

PHOTO CREDIT

DATE OF PHOTO June 1960

San

Eugene Kridler

NEGATIVE FILED AT

San Francisco Bay National Wildlife Refuge

IDENTIFICATION

DESCRIBE VIEW, DIRECTION, ETC. IF DISTRICT, GIVE BUILDING NAME & STREET

рното но. 3


Common murre colony on Southeast Farallon. Murre eggs were a favorite of the egg collectors in the 1850's.



Form No. 10-301a (Pev. 10-7.)

UNITED STATES DEPARTMENT OF THE INTERIOR NATIONAL PARK SERVICE

NATIONAL REGISTER OF HISTORIC PLACES **PROPERTY PHOTOGRAPH FORM**



SEE INSTRUCTIONS IN HOW TO COMPLETE NATIONAL REGISTER FORMS. TYPE ALL ENTRIES ENCLOSE WITH PHOTOGRAPH

NAME

HISTORIC

Farallones, Farallone Islands, Los Farallones

AND/OR COMMON

PHOTO CREDIT

South Farallons, Farallon Islands, Southeast Farallon

2	LOCATION							San	•			
	CITY, TOWN			VI	CINITY	OF	COUNTY	Franc	cisco	STATE	CA	
	Approximately	28	miles	west	of	San	Francisco					

PHOTO REFERENCE

DATE OF PHOTO April 3, 1968

Richard D. Bauer

NEGATIVE FILED AT San Francisco Bay National Wildlife Refuge

IDENTIFICATION

DESCRIBE VIEW. DIRECTION. ETC. IF DISTRICT. GIVE BUILDING NAME & STREET

PHOTO NO 2

U. S. Coast Guard and Point Reyes Bird Observatory residences on Southeast Farallon with lighthouse and trail system in background. Birds in foreground are western gulls.