
## National Register of Historic Places Registration Form





This form is for use in nominating or requesting determinations for individual properties and districts. See instructions in *How to Complete the National Register of Historic Places Registration Form* (National Register Bulletin 16A). Complete each item by marking "x" in the appropriate box or by entering the information requested. If an item does not apply to the property being documented, enter "N/A" for "not applicable." For functions, architectural classification, materials, and areas of significance, enter only categories and subcategories from the instructions. Place additional entries and narrative items on continuation sheets (NPS Form 10-900a). Use a typewriter, word processor, or computer, to complete all items.

. Name of Property		
istoric name	Echo Methodist Episcopal Ch	urch
her names/site number	Echo Methodist Church (pref	erred titled for listing)
Location		
reet & number	1 Bonanza Street	N/A not for publication
y or town	Echo	N <u>∕</u> Avicinity
ateOregon	code_OR_countyUmatilla	code059
State/Federal Agency Cer	tification	
	July 1, 19	
Signature of certifying official/T	itle Deputy SHPO Date Descrit Preservation Office	
Signature of certifying official/T Oregon State Histo State of Federal agency and bo	itle Deputy SHPO Date Descrit Preservation Office	
Signature of certifying official/T Oregon State Histo State of Federal agency and bo	itle Deputy SHPO Date  pric Preservation Office  ureau  meets   does not meet the National Register crite	
Signature of certifying official/T  Oregon State Histo  State of Federal agency and be  In my opinion, the property  comments.)	itle Deputy SHPO Date  pric Preservation Office  ureau  meets   does not meet the National Register crite	
Signature of certifying official/T  Oregon State Histo State of Federal agency and be  In my opinion, the property comments.)  Signature of certifying official/T	itle Deputy SHPO Date  pric Preservation Office  ureau  meets   does not meet the National Register crite  itle Date  ureau	
Signature of certifying official/T  Oregon State Histo State of Federal agency and be  In my opinion, the property comments.)  Signature of certifying official/T  State or Federal agency and be  National Park Service Cert	itle Deputy SHPO Date  pric Preservation Office  ureau  meets   does not meet the National Register crite  itle Date  tification  Signature of the Keeter.	ria. ( See continuation sheet for additional
Signature of certifying official/T  Oregon State Histo State of Federal agency and be  In my opinion, the property comments.)  Signature of certifying official/T  State or Federal agency and be  National Park Service Certifying certify that the property is:	itle Deputy SHPO Date  pric Preservation Office  ureau  meets □ does not meet the National Register crite  itle Date  ureau  tification  Signature of the Keelet.	ria. ( See continuation sheet for additional
Signature of certifying official/T  Oregon State Histor  State of Federal agency and be  In my opinion, the property comments.)  Signature of certifying official/T  State or Federal agency and be  National Park Service Certifying certify that the property is:  entered in the National Register  determined eligible for the National Register	itle Deputy SHPO Date  pric Preservation Office  ureau  meets   does not meet the National Register crite  itle Date  ureau  tification  deter.  et.	ria. ( See continuation sheet for additional
Signature of certifying official/T  Oregon State Histor  State of Federal agency and be  In my opinion, the property comments.)  Signature of certifying official/T  State or Federal agency and be  National Park Service Certifying official/T  entered in the National Register certifying official/T  entered in the National Register certifying official/T  determined eligible for the National Register certifying official/T	itle Deputy SHPO Date  pric Preservation Office  ureau  meets   does not meet the National Register crite  itle Date  ureau  tification  deter.  et.	ria. ( See continuation sheet for additional

Name of Property		County and State	
5. Classification			
Ownership of Property (Check as many boxes as apply)	Category of Property (Chack only one box)	Number of Resources within Proper (Do not include previously listed resources in t	r <b>ty</b> the count.)
☑ private	⊠ building(s)	Contributing Noncontributing	
<ul><li>☐ public-local</li><li>☐ public-State</li></ul>	☐ district ☐ site	1	buildings
☐ public-Federal	□ structure □ object	· ·	sites
	□ object		structures
			objects
	•		Total
Name of related muitiple p (Enter "N/A" if property is not part		Number of contributing resources p in the National Register	oreviously listed
City of Echo and The M	eadows Historic Resourc	es N/A	
6. Function or Use			
Historic Functions (Enter categories from instructions)		Current Functions (Enter categories from instructions) Religion: religious facilit	
Religion: religious f	actificy	Nerigion. Terigious facilité	у
			4-30
er vil er de	್ ಕಡೆಯ (೧೯೬೯ ಕಡೆಯ ಕರ್ನಿಸಿಗಳು		****
			A+ 4.
		42.54	
7. Description			
Architectural Classification (Enter categories from instructions)		Materials (Enter categories from instructions)	
Late 19th and Early 20th Century Revivals:		foundation <u>stone</u>	
Gothic		walls <u>wood: weatherboard</u>	
		roof wood: shingle	
		other	

Umatilla County, Oregon

Echo Methodist Church

Narrative Description (Describe the historic and current condition of the property on one or more continuation sheets.)

### National Register of Historic Places Continuation Sheet

Section number7	Page <u>1</u>	

#### **SUMMARY**

The Echo Methodist Church was constructed in 1886 and remodeled in 1910 with characteristics of the Craftsman style. The building form changed from a rectangular shape in 1886 to a T-shaped building in the 1910 remodeling. A crenelated bell tower is added between the western part of the T-shaped configuration as part of the 1910 remodel. Arched windows embellish the north and west facades of the church. In good conditions, the building has minor alteration.

#### **SETTING**

The Echo Methodist Church is located on Lot 7 and 8 of Block 3 of the Koontz Addition to Echo. The building is situated on a flat lot on the eastern edge of downtown Echo on Bonanza Street. The fire station is located south of the building and a grassy field is located to the north and east. A line of conifers defines the northern property line and a row of lilacs define the eastern property line. A sidewalk abuts the building on the west. Residential dwellings are west of the building and the downtown district is southwest of the church.

#### **PLAN**

The two-story building measures 46 ft. (north-south) by 50 ft. (east-west). The main body of the church is T-shaped in plan. The corner tower measures approx. 10 ft. by 10 ft. and is in the northwest corner of the T. A one story addition had been added to the east elevation. The double-split exterior entrance staircase is finished with a high horizontal board wall. A wheel chair ramp has been added to the north side of the building.

The interior of the church is divided into the main chapel, on the south side, and auxiliary rooms on the north side. The church has a full basement that is divided into a fellowship room, kitchen, Sunday school rooms, and restrooms.

## National Register of Historic Places Continuation Sheet

Section number7	Page 2	
-----------------	--------	--

### **EXTERIOR**

The T-shaped building has a moderately pitched gable roof sheathed with wood shakes. A brick chimney is on the east elevation. A hip roof covers the east side addition and shed roofs cover the staircase on north elevation and the entrance door. The boxed eaves project over the main body of the church and a frieze board extends around the perimeter of the building. Clad with shiplap siding, the building is finished with cornerboards that have simple classical caps.

The majority of the windows are one over one double-hung wood sash windows and have projecting window cornices. Some of the windows have been boarded up and others replaced by stained glass windows. Two large arched windows are located on the north and west elevations. The arched window on the north elevation is composed of three one over one double-hung wood sash window and the west elevation arched window is composed of stained glass windows (installed in the 1950s). The stained glass windows are divided by three muntin bars; two vertically and one horizontally. Stained glass windows (installed in the 1980s) have also replaced three of the four south side one over one windows. The fourth window on the south elevation has been boarded up. Fixed pane windows have been added to the basement level on all elevations of the church. The building has a coursed sandstone ashlar foundation with raised beaded joints (reddish in hue).

The church has a crenelated corner tower that houses the entrance vestibule. Double wooden doors, with a cross design, open to the vestibule. Rectangular vents punctuate the upper elevations of the tower. The original 1886 church had a steeple, however, when the church was remodeled in 1910, the steeple was removed.

The main entrance doors and the basement doors are located on west elevation. The main entrance doors are covered with a shed roof supported with brackets. Another entrance is located on the rear (east) addition. This smaller hip roof addition has the brick chimney extending through the addition. Stairs descend from the back door of the addition to the back lot. Another stairway built on the north side of the rear addition accesses the basement. The staircase is enclosed and has a shed roof.

## National Register of Historic Places Continuation Sheet

#### **INTERIOR**

#### Main Floor

The main floor is divided into three areas; the main chapel, the activities rooms or "crying rooms", and the office. The rectangular chapel is the original part of the church and the north sections, the 1910 addition.

The sanctuary, at the east end of the chapel, is slightly elevated (two steps) above the main floor. An oak altar, and communion table are located in the sanctuary. The chapel has stained glass windows on the south and west elevations which were installed in the 1950s (large ached window on the west elevation) and the 1980s (south windows). The original walls have been covered with firtex wallboard and the ceiling covered with acoustic tiles. The floors are fir. Oak pews flank a central aisle. The pews, the oak altar, and communion table were donated by the Presbyterian Church in Pilot Rock when a new church was built. Three windows which surround the sanctuary are boarded-up. Original, wide sliding doors separate the main chapel with the other side rooms. The doors are clad with beaded boards. The staircase to the basement is in the northwest corner of the original portion of the church. The wall of the stair hall is clad with beaded boards.

The vestibule is a small room with doors to the main chapel and the adjacent auxiliary rooms. A window on the north wall lights the vestibule. The larger side room, east of the vestibule, has been divided into two smaller rooms. The walls have been covered with firtex wall board. The chimney is located on the east end of the room. A door in the northeast corner of the room leads to the office. The office has a door on the east elevation which leads to the back yard of the church.

#### **Basement**

The basement is divided into several rooms including the main fellowship hall, a kitchen, activities rooms, restrooms, and class rooms. The kitchen is located in the northwest corner of the room, the fellowship room (the largest room) encompasses the southern portion of the basement, an activity room on the north side, and restrooms and class rooms on the east side of the basement. Wide sliding doors separates the main fellowship

## **National Register of Historic Places Continuation Sheet**

Section number7	Page _4	
-----------------	---------	--

hall from the north side rooms. Knotty pine covers the north and east walls and wood paneling covers the south wall. Carpet covers the concrete floor. The basement was enlarged in 1948 which allowed construction of the fellowship hall, kitchen, and additional classrooms.

### **ALTERATIONS**

Historic alterations (1910) include removing the original steeple, enlarging the church, adding crenelated corner tower; addition of shed roof over entrance door; and addition of office.

Recent alterations include replacement of original glass with stained glass in the west arched window and some of the original one over one windows on the south elevation; some of the windows on the east and south elevations have been boarded up; top portion of the arched window on the north side boarded up; windows added to the basement; wheel chair ramp added in late 1980s to the north side of the building.

8. 9	Statement of Significance	
(Mark	licable National Register Criteria  ("x" in one or more boxes for the criteria qualifying the property	Areas of Significance (Enter categories from instructions)
tor N	ational Register listing.)	Architecture
	A Property is associated with events that have made a significant contribution to the broad patterns of our history.	
	Property is associated with the lives of persons significant in our past.	
<b>⊠</b> C	Property embodies the distinctive characteristics of a type, period, or method of construction or represents the work of a master, or possesses	
	high artistic values, or represents a significant and	Period of Significance
	distinguishable entity whose components lack individual distinction.	_083- <b>1910</b>
_		
	Property has yielded, or is likely to yield, information important in prehistory or history.	1000 (Cont. 4) 1000 1000
	eria Considerations ( "x" in all the boxes that apply.)	Significant Dates
(IVICIT	The all the boxes that appry.	1886 (date of construction) (info.only N/A)
Prop	perty is:	1910 (date of historic alteration to current
X A	owned by a religious institution or used for religious purposes.	configuration)
	removed from its original location.	Significant Person (Complete if Criterion B is marked above) N/A
	a birthplace or grave.	ŊA
		Cultural Affiliation
	a cemetery.	N/A
	a reconstructed building, object, or structure.	
□ F	a commemorative property.	
$\Box$ $c$	less than 50 years of age or achieved significance	Architect/Builder
	within the past 50 years.	Unknown
Narr (Expla	rative Statement of Significance ain the significance of the property on one or more continuation sheet	s.)
9. N	lajor Bibliographical References	
	lography the books, articles, and other sources used in preparing this form on	one or more continuation sheets )
•	vious documentation on file (NPS):	Primary location of additional data:
	preliminary determination of individual listing (36	☐ State Historic Preservation Office
	CFR 67) has been requested	☐ Other State agency
	previously listed in the National Register	☐ Federal agency
	previously determined eligible by the National	☐ Local government
_	Register	☐ University
	designated a National Historic Landmark recorded by Historic American Buildings Survey	☐ Other Name of repository:
	#	
	recorded by Historic American Engineering	

Echo Methodist	: Church	Umatilla County, Oregon
Name of Property		County and State
10. Geographicai	Data	
Acreage of Proper	rty 0.15 acres, approximately	Echo, Oregon 1:24000
UTM References (Place additional UTM	references on a continuation sheet.)	
1 1 1   3   2   9 Zone Easting 2	3 <sub>1</sub> 6 <sub>1</sub> 0   5 <sub>1</sub> 0 6 <sub>1</sub> 7 6 <sub>1</sub> 2 <sub>1</sub> 0  Northing	Zone Easting Northing  See continuation sheet
Verbal Boundary (Describe the boundaries	Description es of the property on a continuation sheet.)	
Boundary Justifica (Explain why the bound	ation daries were selected on a continuation sheet.)	
11. Form Prepare	ed By	
name/title	Sally Donovan/Marianne Kadas	
organization	Marianne Kadas Consulting	date December 15, 1996
street & number	3602 SE Alder Street	telephone 503/238-9859
city or town	Portland	stateOR zip code97214
Additional Docum		
Continuation Shee	ems with the completed form:	
Maps		
•	<b></b>	
A USGS m	nap (7.5 or 15 minute series) indicating the p	property's location.
A Sketch i	map for historic districts and properties having	ng large acreage or numerous resources.
Photographs		
Representa	ative black and white photographs of the p	roperty.
	or FPO for any additional items)	
Complete this item at	the request of SHPO or FPO.)	
(Complete this Rent at	,	
name	Echo Methodist Church	
street & number	PO Box 333	telephone N/A

Paperwork Reduction Act Statement: This information is being collected for applications to the National Register of Historic Places to nominate properties for listing or determine eligibility for listing, to list properties, and to amend existing listings. Response to this request is required to obtain a benefit in accordance with the National Historic Preservation Act, as amended (16 U.S.C. 470 et seq.).

Echo

city or town

**OR** 

state

97826

zip code

Estimated Burden Statement: Public reporting burden for this form is estimated to average 18.1 hours per response including time for reviewing instructions, gathering and maintaining data, and completing and reviewing the form. Direct comments regarding this burden estimate or any aspect of this form to the Chief, Administrative Services Division, National Park Service, P.O. Box 37127, Washington, DC 20013-7127; and the Office of Management and Budget, Paperwork Reductions Projects (1024-0018), Washington, DC 20503.

## National Register of Historic Places Continuation Sheet

Section number _	88	Page _1	

#### STATEMENT OF SIGNIFICANCE FOR THE ECHO METHODIST CHURCH

The Echo Methodist Church, the town's early Protestant church, is associated with the development of transportation and agriculture in the Echo and Meadows area. This development followed the completion of the Union Pacific railroad line through Echo in 1884 and allowed for the movement of cattle, sheep, grain, and other agricultural products to markets in many parts of the United States. Rail transportation continued to be a major source of business and income in Echo through the 1940s when new highway construction and improvements in barge traffic on the Columbia River signaled major changes in transportation patterns and the eclipse of the railroads.

The Echo Methodist Church, built in 1886 and modified in 1910, meets Criterion C as the best example, albeit a vernacular version, of late 19th-early 20th century Cothic Revival architecture.

The Echo Methodist-Episcopal Church was built in 1886 on two lots given to the church by James and Cynthia Koontz. At that time, the church was formally organized after holding informal meetings in a grove of trees called Spike's Grove on the Umatilla River. With the donation of property in the city, construction on the new building began immediately. Built in a traditional New England style, it was to be a small, rectangular building with four symmetrical double-hung windows on each side and a small, square tower with louvred windows and a spire. Funds for the building fell short of completion, however the national Methodist Church loaned the congregation \$250.00 to finish the building. The first minister of the new church was Rev. H.F. Williams, L.D., who traveled under the Elder Gascoin of The Dalles District.

In 1910 the Koontz family donated more land and a wing was added to accommodate the growing congregation. The old tower was removed and a new, larger tower with crenelated top was built which, with the added wing, resulted in an asymmetrical building. Two large windows were modified with an arched top light. In 1946 the church was officially reorganized as the Echo Community Methodist Church, reflecting its role as the only Protestant church in Echo.

## **National Register of Historic Places Continuation Sheet**

O 41		9		1
Section	number		Page	

#### **BIBLIOGRAPHY**

- Asay, Jeff. <u>Union Pacific, Northwest, A History</u>. Edmonds, Washington: Pacific Fast Mail, 1991.
- Alt, David D. and Donald W. Hyndman. Roadside Geology of Oregon. Missoula, Montana: Mountain Press Publishing Company, 1991.
- Berry, Diane. <u>History of the Echo Area.</u> City of Echo and the Echo Community Boosters, 1993.
- Corning, Howard McKinley. <u>Dictionary of Oregon History</u>. Portland, Oregon: Binford and Mort, 1989.
- Lewty, Peter J. <u>To the Columbia Gateway</u>. Pullman, Washington: Washington State University, 1987.
- Loy, William G. Atlas of Oregon. University of Oregon Press, 1976.
- McArthur, Lewis A. Oregon Geographic Names. Ann Arbor, Michigan: Edwards Brothers, 1981.
- Macnab, Gordon, editor. <u>East Oregonian</u>, 1875-1975. East Oregonian Publishing Company, 1975.
- Oliphant, Orin J. On the Cattle Ranges of the Oregon Country. Seattle, Washington: University of Washington Press, 1968.
- Parsons, Col. William and W. S. Shiach. <u>Illustrated History of Umatilla and Morrow Counties</u>. Spokane, Washington, W.A. Lever, 1902.
- Ruby, Robert H. and John A. Brown. <u>A Guide to the Indian Tribes of the Pacific Northwest</u>. Norman, Oklahoma: University of Oklahoma Press, 1981.
- Statewide Inventory of Historic Sites and Buildings, Oregon Department of Transportation, Umatilla County, 1986.
- Tolar, Bennie Lee Middleton. Echoes From the Past. 1980.
- Umatilla County Historical Society. <u>Umatilla County, A Backward Glance</u>. Umatilla County Historical Society, 1980.
- Victor, Frances Fuller. <u>The River of the West</u>. Missoula, Montana: Mountain Press Publishing Company, 1983.
- Winther, Oscar Osborn. The Great Northwest. New York: Alfred A. Knopf. 1952.
- Works Progress Administration. Oregon Historical Records Survey Project. 1937-1942.
- Wright, Patricia and Lisa B. Reitzes. "Tourtellotte & Hummel of Idaho".

# **National Register of Historic Places Continuation Sheet**

	9	2		
Section number.		Page		

"A Handbook of Information Regarding Umatilla County, the Richest Agricultural County in the State of Oregon".

Echo News. Echo, Oregon: 12/25/36.

Hermiston Herald. Hermiston, Oregon: 9/17/36.

# **National Register of Historic Places Continuation Sheet**

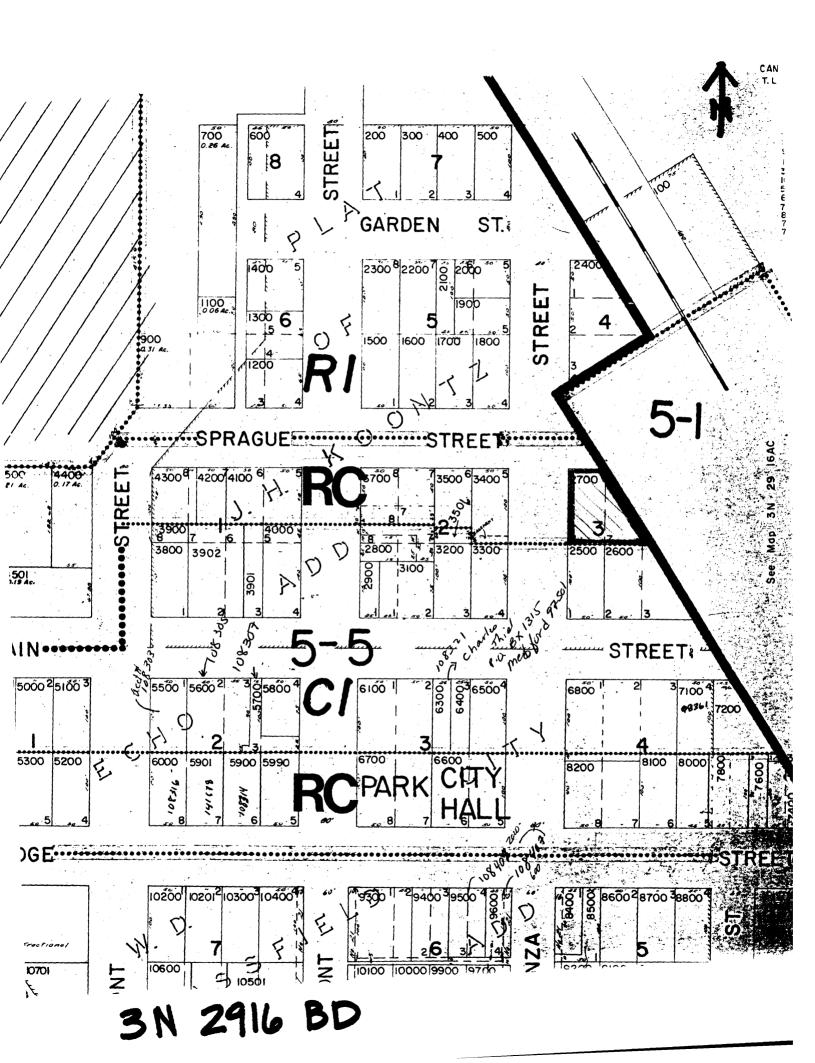
Section nu	ımber _	10	Page	_1
------------	---------	----	------	----

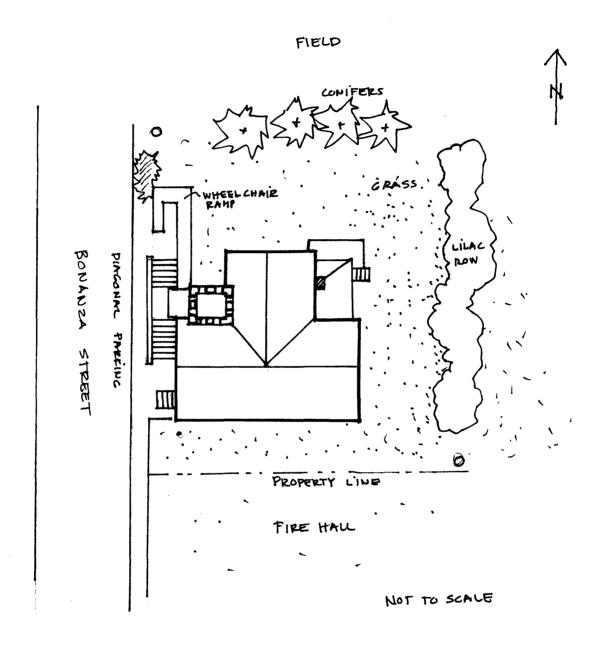
### VERBAL BOUNDARY DESCRIPTION

The nominated area is in Section 16, T3N, R29E, Willamette Meridian and is legally described as Lots 7 and 8 of Block 3, the Koontz Addition to Echo, Umatilla, Oregon. It is otherwise identified as Tax Lot 2700 at said location.

### **BOUNDARY JUSTIFICATION**

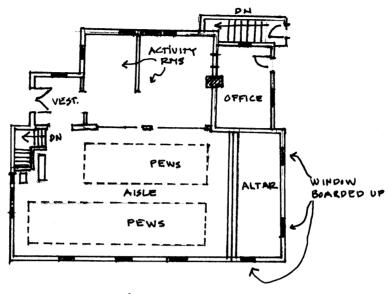
The nominated area defines the historic and current property boundary.



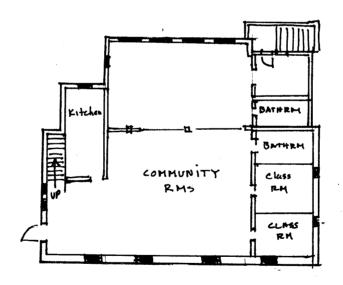


SITE PLAN
UNITED METHODIST CHURCH





HAIN FLOOR



BASEHENT

NOT TO SCALE

METHODIST CHURCH FLOOR PLANS

### United States Department of the Interior

National Park Service

## National Register of Historic Places Continuation Sheet

Section number

Photo

Page 1

### The following information is submitted for all photographs:

Property:

Echo Methodist Church

Address:

21 N. Bonanza Street

Echo, Umatilla Co., Oregon 97826

Photographer:

Sally Donovan

Date:

June 1996

Negatives:

Marianne Kadas

3602 SE Alder

Portland, OR. 97214

### Photographs:

Photo #1:

General view of church looking southeast from N. Bonanza.

Photo #2:

North and west elevations, looking southeast from N. Bonanza

Street.

Photo #3:

South elevation, looking northeast from N. Bonanza Street.

Photo #4:

North and east elevations; looking south.

Photo #5:

Interior view of chapel, looking east.

Photo #6:

Interior: view of church pew.