National Park Service

National Register of Historic Places Registration Form

This form is for use in nominating or requesting determinations for individual properties and districts. See instructions in National Register Bulletin, How to Complete the National Register of Historic Places Registration Form. If any item does not apply to the property being documented, enter "N/A" for "not applicable." For functions, architectural classification, materials, and areas of significance, enter only categories and subcategories from the instructions.

Signature of certifying official/Title:		
Virginia Department of Historic Resources State or Federal agency/bureau or Tribal Gov		
Virginia Department of Historic Resources	ernment	
Virginia Department of Historic Resources		
	Date	_
Julie O Yanaan	4/27/18	
nationalstatewideXloc Applicable National Register Criteria:X_ABCD	cal	
In my opinion, the property X meets does I recommend that this property be considered significal level(s) of significance:	cant at the following	a.
I hereby certify that this X nomination request the documentation standards for registering properties. Places and meets the procedural and professional request.	es in the National Register of Historic	
As the designated authority under the National Histo	ric Preservation Act, as amended,	
3. State/Federal Agency Certification		
Street & number: 135 Chapel Green Road City or town: Fredericksburg State: VA Cou Not For Publication: N/ Vicinity: X	unty: _Stafford	! L
2. Location	yerty moving	
(Enter "N/A" if property is not part of a multiple pro	nerty listing	
N/A	ž	+
Name of related multiple property listing:		-
	h and Cemetery Historic District	

Bethlehem Primitive Baptist Church and

Cemetery Historic District

Name of Property County and State 4. National Park Service Certification I hereby certify that this property is: X entered in the National Register determined eligible for the National Register determined not eligible for the National Register removed from the National Register ___ other (explain:) 5. Classification Ownership of Property (Check as many boxes as apply.) Private: Public - Local Public - State Public - Federal **Category of Property** (Check only one box.) Building(s) District Site Structure Object

Stafford County, VA

Bethlehem Primitive Baptist Chur Cemetery Historic District	ch and	Stafford County, VA
Name of Property		County and State
Number of Resources with (Do not include previously	hin Property listed resources in the count)	
Contributing	Noncontributing	
1	<u> </u>	buildings
<u> </u>	0	sites
<u> </u>	0	structures
<u> </u>	0	objects
<u>3</u>	0	Total
6. Function or Use Historic Functions (Enter categories from inst FUNERARY: cemetery	ructions.)	onai Register <u>o</u>
Current Functions		
(Enter categories from inst <u>FUNERARY</u> : cemetery	ructions.)	
RELIGION: religious faci	ity: church	

Materials: (enter categories from instructions.)

Bethlehem Primitive Baptist Church and	Stafford County, VA
Cemetery Historic District	
Name of Property	County and State
7. Description	
Architectural Classification	
(Enter categories from instructions.)	
LATE 19th CENTURY AND 20th CENTURY REVIV	VALS: Late Gothic Revival
OTHER	
	

Narrative Description

(Describe the historic and current physical appearance and condition of the property. Describe contributing and noncontributing resources if applicable. Begin with **a summary paragraph** that briefly describes the general characteristics of the property, such as its location, type, style, method of construction, setting, size, and significant features. Indicate whether the property has historic integrity.)

Principal exterior materials of the property: STUCCO; METAL; BRICK;

Summary Paragraph

The Bethlehem Primitive Baptist Church and Cemetery Historic District is located in northeastern Stafford County, Virginia. The church and cemetery were founded shortly after the Civil War by newly emancipated African Americans living in the area. The property includes three resources: the Bethlehem Primitive Baptist Church, constructed in 1951; the site of the original church building, constructed in 1870; and a cemetery that began with the earlier church and continues to be used by the congregation today. The cemetery, as the link between the extant church and the original church site, is being treated as the primary resource. It is well maintained and contains sixty (60) marked graves, a small number consisting of only a simple rock for a headstone, and approximately one hundred (100) unmarked visible grave shafts. The 1951 church building and the site of the earlier 1870 church are contributing. Collectively, the district conveys integrity of location, design, setting, materials, workmanship, feeling and association. The only major change, made outside of the period of significance, was to the façade of the 1951 church, when a universally accessible vestibule was added in 2008. Both the site of the 1870 church and the cemetery maintain integrity with little disturbance and the cemetery still conveys burial traditions of the community and congregation spanning the resource's period of significance. The district is an important local landmark that represents the efforts of African Americans to establish a social and cultural infrastructure that provided for the community

Bethlehem Primitive Baptist Church and
Cemetery Historic District
Name of Property

Stafford County, VA

County and State

during the eras of Reconstruction, Jim Crow segregation, and throughout the Civil Rights movement.

Narrative Description

Location and Setting

The Bethlehem Primitive Baptist Church and Cemetery Historic District is located in a serene pastoral setting of tall mature oak trees and green space in a backcountry rural area of Stafford County, Virginia. Woodlands and farms dominate the surrounding landscape while the remoteness of this area of Stafford County presses the adjacent line of King George County, lying approximately one mile to the east. The church and cemetery are north of Chapel Green Road which passing in front mimics that of a once ancient trail. Vehicle access is from Chapel Green Road. Spaces for parking flank both sides of the sanctuary with paved asphalt, including spaces reserved for handicap parking. An asphalt drive circles behind the church, connecting both parking areas.

Bethlehem Primitive Baptist Church Cemetery, Contributing Site

The Bethlehem Primitive Baptist Church Cemetery has been an integral part of the church property since the congregation organized in 1868. The earliest interments were former enslaved persons from Stafford County and more specifically the White Oak area. The vast majority of graves from this period are unmarked, while others employ a simple rock. Numerous depressions are clearly visible in the environs, indicating unmarked grave shafts. Most of these depressions are located in a distinctive green space just east of the site of an earlier 1870 church (no longer extant). Some depressions are confined so closely as to exhibit a large depression that may indicate a common family burial. In May 2017, a limited archaeological field survey was conducted to locate the site of the earlier 1870 church, at which time four clear unmarked grave shaft depressions were observed within the target area. These were flagged and avoided.

Additionally, in the immediate rear of the church another area of unmarked interments exists with depressions almost unrecognizable. Oral history relates that this area contains unmarked graves. Examination of the area revealed the broken fragment of a marker made of concrete containing only the name "ANDREW. The total number of unmarked graves in both the rear and east of the church is approximately one hundred (100). This number includes grave shafts that are clearly visible and others which are barely discernible. It would be reasonable to consider unmarked graves exist without a visible grave shaft depression.

With the exception of one marked grave dating to the late nineteenth century, marked graves only began to appear with twentieth-century interments. These markers are composed of a variety of materials. Examination revealed rock (4), concrete (14), cinder block (2), tin/metal staked plaque (9), granite (26), marble (2), and bronze (3). These culminate in a total of 60 marked graves.

Bethlehem Primitive Baptist Church	and
Cemetery Historic District	
Name of Property	

Stafford County, VA

County and State

There is complete absence of funerary art and no carved decorations exist on markers with one exception, this being the marker of "Mamie L. Morton April 14, 1878 Jan. 26, 1926 At Rest;" it is a granite marker with an arched top, adorned with a crown and cross flanked by ivy. The bottom of the marker contains a poem:

In the grave softly sleeping Where the flowers gently wave, Lies the one we love so dearly, In the silently, lonely grave.

Markers composed of concrete usually have a flat top with a smaller number having an arched top. Granite markers are predominately flat on grade or slighted slanted and being modern may contain decoration mechanically created.

There is a prominent absence of epitaph. Along with name, the marker usually possesses date of birth and death only. As an exception some may include, for example, "Beloved Mother," "Forever in our Hearts," "Trusting in God." Two examples of markers were found with names only, omitting the dates of birth and death. The cemetery containing markers, which are generally simple and lacking embellishment, reflect the nature of an African American rural church congregation with economic constraints.

Military burials exist with six (6) marked as such. In May 1983, the Quantico National Cemetery opened on the Quantico Marine Corp Base adjoining northern Stafford County. It may be noted that veterans who were members of Bethlehem Church opted for interment in Quantico where they would receive military fanfare and honors.

In 1951, a new church was built and subsequent interments of marked graves demonstrate a pattern of migrating to the northeast side and rear of this new edifice. The cemetery is maintained in the Christian tradition of graves facing eastward. Marked interments, beginning in 1887, continued to as recent as 2014. In the absence of funerary art, some more recent graves, eight (8) in number, have been enclosed with low fencing or a brick border containing small ornamentation or figurines such as little plastic angels, creating the sense of a funerary shrine with objects colorful and always neatly placed in remembrance of the departed loved one. Interestingly, this practice does not create an altar as associated with Catholicism or Eastern religions, rather an overall shrine encompassing the borders of the gravesite. Where this distinctive funerary shrine is observed, it is well maintained and demonstrates an artistic sense of reverence.

The cemetery is in good condition. No formal record exists for interments and no survey has been conducted. The following names of interred individuals are among those graves that are marked. It can be ascertained that interments include those born prior to the Civil War, although

Bethlehem Primitive Baptist Church and Cemetery Historic District

Stafford County, VA

Name of Property

County and State

it is not known if any of these individuals were enslaved. The cemetery also contains the graves of veterans of military service, as indicated below.

ELDER JOHN T. BROWN

Born 1854, Died 1945

In God He Trusted

Additional Information: 3rd Pastor of Bethlehem 1911-1936. Born during slavery.

GORDON WHITE, SR.

Born 1859, Died 1929

Additional Information: Born during slavery.

MARY SCOTT

Born Oct 4, 1870 Died Jan 19, 1887

MAMIE L. MORTON

April 14, 1878 Jan. 26, 1926

At Rest (followed by a poem)

ELDER ROLAND L. PRESTON

Dec 12, 1936 Dec 27, 2012

Loving Pastor, Husband, Father, Grandfather

Additional Information: 7th Pastor of Bethlehem 1986-2012.

RODNEY PRESTON

1958-1981

Additional Information: Rev. Preston's Son.

SIERRA BERNICE TIBBS

Jan 20, 1997 Feb 7, 2006

Our Beloved Singing Angel

Additional Information: Rev. Preston's Granddaughter.

KATHLEEN L. GREENHOW

July 27, 1964 June 20, 2012

In Loving Memory, Wife, Mother, Daughter, Sister, Friend

Additional Information: Rev. Preston's Daughter

SEAN KENYATTA EPPS

OCT 24, 1976 Jan 28, 2009

23rd Psalm (reference only, the Psalm is not written out)

JACK DANGERFIELD

Bethlehem Primitive Baptist Church and Cemetery Historic District

Cemetery Historic District
Name of Property

1916-1999

MARIEDA W. MILLS 1924-1994

Beloved Mother of James S. Wade, Jr.

RODERICK CARTER

1974-1990

Additional Information: He drowned in the Rappahannock River.

BERNARD STEWART

1904-1985

Uncle Buck

ALICE M. STEWART

Dec 23, 1923 Apr 22, 2000

Forever in our Hearts

ROBENER EDWARDS

1908-1952

HENRY M. EDWARDS, U.S. Army, WW II

May 18, 1918 April 14, 1987

Additional Information: Veteran

LLOYD D. EDWARDS SP5

86 Engineering BTN, Korea

April 12, 1930 Dec 28, 1959

Additional Information: Veteran

JOSEPH EDWARDS 'JON'

Jan 1872 Dec 24, 1953

ADELINE EDWARDS

Aug 17, 1882 Sept 4, 1963

LEROY GOLDEN

Died June 30, 1947

Trust in God

JOSEPH J. EDWARDS

3 Feb 1924 29 Mar 1941

Stafford County, VA

County and State

Bethlehem Primitive Baptist Church and Cemetery Historic District

Name of Property

MARY L. WHITE Jul 8, 1929 Dec 1, 2014

LUCY BEELLE CONWAY Jan 27, 1925 Jan 27, 2007 A Loving Mother

MITCHEL CONWAY 9/26/1918 - 9/22/1968

R. ANNA WILLIAMS 1899 - 1969

EDDIE WILLIAMS 1921 – 1961

JOSEPHINE WHITING LEWIS May 14, 1903 June 10, 1997 Mama, We Love You

SARAH E. HOWELL Dec 20, 1914 Oct 28, 2005 In God's Care

JOHN A. WHITE, SR. 1893 – 1975

HOWARD M. WHITE Enl. Aug 3, 1918, Disc. July 1, 1919 Born Jan 30, 1898 Died June 30, 1953 Additional Information: Veteran

MAMIE SIMMS 1898 – 1976

DAISY PRESTON 1906 – 1987

WILLIAM S. WHITE, SR. Pvt. U.S. Army WW I 1889 – 1977 Additional Information: Veteran Stafford County, VA

County and State

Bethlehem Primitive Baptist Church and Cemetery Historic District

Stafford County, VA

Name of Property

County and State

MARY WHITE July 4, 1904 Oct 4, 1994

BETTIE L. STEWART April 7, 1879 May 19, 1969 At Rest

WILLIAM WHITE, JR. PFC, U.S. ARMY, WW II Feb 17, 1923 Jan 18, 1965 Additional Information: Veteran

GORDON WHITE, JR. 1892 – 1964

LUCY WHITE 1892 – 1964

TAYTOR CONWAY 7-1-1955 TO 8-10-1955

Additional Information: The spelling of Taytor is as appears. A parent's joy and sorrow in little over a month. Son of Mitchel and Lucy Belle Conway.

MARGIE M. STREETS 1941 – 2002 Always in our Hearts

JAMES MCKENNY Nov 11, 1935 Oct 21, 1995

MAMIE MCKENNY THOMPSON 1907 – 1993

ASHTON B. MCKENNY No dates

ALLIE MCKENNY No dates

JAMES L. WHITE March 8, 1973 Feb 8, 1986 With God Now

Additional Information: Died in automobile accident. Grandson of James Louis White.

Bethlehem Primitive Baptist Church and Cemetery Historic District

County and State

Stafford County, VA

Name of Property

JAMES LOUIS WHITE
Pvt. U.S. Army, WW II
Mar 27, 1927 Oct 19, 2003
Our Beloved Big Daddy
Additional Information: Veteran

Six (6) grave markers were unreadable due to faded writing.

Bethlehem Primitive Baptist Church, Contributing Building

Bethlehem Primitive Baptist Church was built in 1951. It was constructed in the style of a rural Gothic Revival church of the second half of the 19th century and first half of the 20th century. The simple design reflects economy of construction for a small African American congregation during the pre-Civil Rights era. The building consists of a one-story sanctuary with a steeply pitched roof. Each side has four bays. On each side, three stained glass windows are distinguishing features especially in the absence of a belfry. The fourth bay has a window with a double hung, six-over-six, wooden sash that provides light to the interior nave. At the basement level, there are two modern two-light sliding window sash. The façade's gable end was originally frame construction with a wood porch. It was later enclosed in brick with brick steps leading directly into the sanctuary and having no narthex. In 2008, this brick enclosure and steps were replaced by an addition that created a foyer with side entrances. One side entrance accommodates universal access via an elevator. The opposite side entrance contains stairs that lead up to the sanctuary and down to the fellowship hall in the basement. Both of these side entrances are adorned with a gable dormer incorporated into a steeply pitched roof extension of the original sanctuary roof line. Atop each dormer is a cross.

The main church built in 1951 replaced an earlier 1870 frame church building. It is cinder block covered in stucco and measures 56' X 39' 6." A bronze metal plaque set in the exterior wall reads:

Bethlehem P. Baptist Church 1st Org. 1870 Rebuilt 1951 Elder H. B. Williams, Pastor

The six stained-glass windows were originally salvaged elements from a 1950 renovation of Fredericksburg Baptist Church on Princess Anne Street, City of Fredericksburg. They were purchased by Bethlehem and incorporated into the 1951 structure. The steeply pitched roof is covered in raised seam metal with a modern metal gutter. This metal roof replaced an earlier metal roof. Present are old snow guards possibly salvaged from the original roof. A square brick chimney penetrates the roof. A basement extending above grade accommodates the fellowship hall. When the sanctuary was built in 1951, there were no indoor restroom facilities included.

Bethlehem Primitive Baptist Church and Cemetery Historic District

Name of Property

Stafford County, VA

County and State

In 1976, an addition was added on the rear gable end, replacing wooden steps that provided an exterior access to the pastor's office and choir loft. The addition, also built of cinder block covered in stucco to match the original sanctuary, has a low hip roof covered with asphalt shingles and an attic fan. The addition measures 22' 10 ½" X 45' 7" and is inset with an exterior bronze metal plaque:

Annex 1976 Elder Sulva Warner Pastor

The length of the addition being greater than the width of the main sanctuary creates an ell on both sides. Both ells accommodate exterior entrances to the extended basement, which contains restrooms, a vestibule, and a storage closet. The three-bay rear addition has three windows featuring six-over-six double hung window sash. Underneath are two basement windows with two-light sliding sash. Above this addition, the original 1951 rear gable end is covered in asbestos siding.

The church front is composed of a 2008 addition with a façade of brick, with a large center window of stained glass, and a steeply pitched gable roof covered in metal. The front gable above the brick is covered in raised seam metal mimicking the roof; however, the seams are angled, creating a decorative slanted "V" pattern. The bricks below are also decorative. Upon eleven courses of American bond above grade, sits a soldier course followed above by a single course recessed with five courses of American bond above it. This is repeated five times to a recessed course with seven courses of American bond above. Another final recessed course is adorned by a soldier course. On the right side of the brick façade in large white lettering is "Bethlehem Primitive Baptist Church." The addition measures 48' 9 ½" X 14' 9" and is fronted by a concrete sidewalk.

The interior of the sanctuary has a low partially vaulted ceiling with suspended lighting. These are replacement fixtures. The floor is carpeted, probably covering the original wood floors. The oak pews are post-1951 and were padded later with upholstered material. The nave contains a center section for the choir and Baptismal pool. The left side has a small pastor's office and seating for deacons and choir. The right side has a choir room and stage area for musical instruments. The nave also contains an old "pastor's bench" with a matching chair. Both are from the original 1870 "old church." The foyer, sanctuary, and basement can be accessed by a modern interior elevator with three stops, making the building fully ADA accessible. The basement floor is concrete. Walls are covered in modern thin wood paneling painted white over cinderblock. The ceiling contains exposed ductwork. Present are a full kitchen with cabinets, a furnace room, and storage closets. The principal open space in the basement is set with tables and chairs for fellowship meals and church functions. Restroom facilities are located in the rear. Also in the basement are three wood primitive pews original to the 1870 church.

Bethlehem Primitive Baptist Church and Cemetery Historic District

Name of Property

Stafford County, VA

County and State

Along with the main sanctuary as built in 1951 were a well and pump house of the same construction date. The well has a concrete curb and concrete cover. The pump house nearby is a 6' 4" square cinder block one-bay structure painted white, with a low pitch roof covered in asphalt shingles. A plywood door provides access. The pump was later placed inside the well and the structure's current use is for storage. An electrical meter and panel are located on the exterior of the church. Outside are HVAC units, an oil tank for furnace heating, and a utility pole.

1870 Church Site, Contributing Site

In May of 2017, physical evidence of the location of the original Bethlehem Primitive Baptist Church was discovered. A professional archaeologist, Brian Schools, conducted the limited archaeological fieldwork with assistance from local historians Frank White and Norman Schools, who provided the background research and materials to guide the field survey. Prior to this investigation, no physical evidence of the original church site was known to remain. According to local historians and church members, and as represented in historic topographical maps, the original 1870 church building was located just to the east of the current church building. Archaeological field survey was confined to this vicinity with the direct objective to locate any physical evidence of the 1870 church building, as well as any contemporaneous features. During the survey one archaeological feature (Feature 1) was located, as well as a group of four unmarked burials. Methods of recovery and explanation are described below.

Field Survey

The limited field survey began by visually inspecting the target area east of the current church for any visible signs of the 1870 church site on the landscape. The area immediately east of the current church building and parking lot was a low cut grass covered field that is currently maintained by the church, and provided excellent visibility for observing any physical evidence that existed on the landscape. Approximately 200' east of the current church building and 60' north of Chapel Green Road, four clear unmarked grave shaft depressions were observed within the vicinity of a single headstone belonging to Mamie L. Morton, 1878-1926. According to historian Frank White, there are other known unmarked graves in relation to the cemetery and church grounds. The four grave shafts that were observed during this effort within the target area were marked with flagging, and avoided during any further efforts to locate evidence of the 1870 church site. No other physical evidence was initially observed on the landscape in the target area. A research plan to excavate judgmental shovel tests across the area had been initiated when Johnnie White, an 87-year-old church member, visited the site. He informed the field crew that he had helped tear down the original church and knew almost exactly where it had stood. He then stood at the spot and insisted that this was the location, where a single cobble could be seen just barely visible through the topsoil and grass cover. Careful troweling of the vicinity of the partially exposed cobble soon exposed brick and other stones, which was then assigned the name

¹ Brian Schools, "Archaeological Evidence of the 1870 era Bethlehem Primitive Baptist Church in Stafford County, Virginia" (July 2017).

Bethlehem Primitive Baptist Church ar	ıc
Cemetery Historic District	
Name of Property	

Stafford County, VA

County and State

Feature 1 for recording purposes. Due to this discovery, the remaining investigation focused on this feature, as described below.

Feature 1

Located roughly 150' from the current church building and 60' from the north edge of Chapel Green Road, Feature 1 was targeted for further investigation to define its limits vertically and horizontally on the landscape. A 4' x 4' area around Feature 1 was chosen for excavation in an effort to remove enough of the surrounding topsoil to expose what appeared to be an architectural feature lying just below the ground surface. Soils surrounding Feature 1 were carefully removed and trowel sorted for artifacts, with a total depth of 1 to 2 inches of soil removed across the surface. All soils were of the same consistency, labeled Stratum I. Stratum I is a topsoil layer of 10yr3/3 silty clay loam, with a slight mixture of 10yr6/6 silty clay. During excavation three brick fragments, two cut nails, and three window glass fragments were recovered. Upon completion of the removal of topsoil, Feature 1 appears to be an "L" shaped architectural footing for the corner of a building foundation, measuring roughly 3' long by 1' wide.

After soils had been removed and artifacts collected, the surface of Feature 1 was cleaned for a detailed recording that included measurements and observations of materials used during construction. Photos were taken and a detailed plan view was drawn. Two types of handmade brick are evident, as well as three types of stone including cobble, sandstone, and possible aquia stone. An indeterminate style of mortar was used to bond the different types of stone and brick, and is evident throughout portions of the feature. No builder's trench was observed adjacent to the feature, although soils are slightly more mixed with clay in the interior of the footing than to the exterior. Although the building materials appear to be of many types and dimensions, either whole, broken, or possibly salvaged, the dimensions of the footing are level and proportionate, indicating skilled labor during construction. A photo provided by historian Frank White depicts the 1870 church building, where a similar style and dimension of footing is depicted.

The similarities in the provided photo along with the contemporaneous artifacts recovered from Stratum I likely indicate that Feature 1 represents the southeast corner footing of the 1870 church building. Once the southeast corner of the building was established, projections were made on the estimated location of the other three corners, and in these areas small concentrations of brick and stone appear to exist just below the surface, indicating that more of the foundation footings likely remain archaeologically. While the wood frame structure appears to have been set atop brick and stone footings, it is possible that root cellars or other sub-floor components could exist within the building imprint, as well as related privies or wells outside the structure, when taking into account the preserved sub-surface integrity of the footing represented in Feature 1.

Bethlehem Primitive Baptist Church and Cemetery Historic District	Stafford County, VA
Name of Property	County and State
8. Statement of Significance	
Applicable National Register Criteria (Mark "x" in one or more boxes for the criteria qualifying the proplisting.)	erty for National Register
A. Property is associated with events that have made a sign broad patterns of our history.	gnificant contribution to the
B. Property is associated with the lives of persons signific	cant in our past.
C. Property embodies the distinctive characteristics of a transfer construction or represents the work of a master, or post or represents a significant and distinguishable entity windividual distinction.	sesses high artistic values,
D. Property has yielded, or is likely to yield, information history.	important in prehistory or
Criteria Considerations (Mark "x" in all the boxes that apply.)	
A. Owned by a religious institution or used for religious p	ourposes
B. Removed from its original location	
C. A birthplace or grave	
D. A cemetery	
E. A reconstructed building, object, or structure	
F. A commemorative property	
G. Less than 50 years old or achieving significance within	the past 50 years

thlehem Primitive Baptist Chu metery Historic District	urch and	Stafford County, VA
me of Property		County and State
Areas of Significance (Enter categories from ins ETHNIC HERITAGE: AS SOCIAL HISTORY		
Period of Significance 1870-1967		
Significant Dates 1870 1951 1960		
Significant Person (Complete only if Criterio N/A	on B is marked above.)	
Cultural Affiliation N/A		
Architect/Builder Smith, Charles		

Bethlehem Primitive Baptist Church and
Cemetery Historic District
Name of Property

Stafford County, VA

County and State

Statement of Significance Summary Paragraph (Provide a summary paragraph that includes level of significance, applicable criteria, justification for the period of significance, and any applicable criteria considerations.)

In 1870, Bethlehem Primitive Baptist Church and its cemetery were created under the auspices of the benevolent organization, the Union Branch of the True Vine. The organization itself was established shortly after the Civil War. The cemetery, along with the church and the site of the original 1870 church building, are locally significant under Criterion A in the areas of Social History and Ethnic Heritage: African American. The Bethlehem Primitive Baptist Church and Cemetery Historic District is eligible under Criteria Consideration A due to its historical importance as related to the history and development of the local African American community after the Civil War and through the Reconstruction, Jim Crow, and Civil Rights eras. The cemetery meets Criteria Consideration D due to its age, its design features, and its association with historic events. The period of significance begins in 1870 with the establishment and construction of the first church building and the cemetery and continues to 1962, incorporating the construction of the new church in 1951 and ending with the desegregation of Stafford County High School, an event for which the congregation provided crucial support during the Civil Rights era. Formerly enslaved individuals who were assisted by the Freedmen's Bureau founded the church. The original 1870 church building no longer stands, having been replaced by the present church building in 1951. This latter church building was the scene of the organization of the Stafford County Branch of the NAACP and, in 1960, meetings were held with Civil Rights lawyers to integrate Stafford's all-white schools. These meetings were the first of their kind in the Fredericksburg area and the unsuccessful integration attempts led by student members of the Bethlehem congregation resulted in a U.S. court ruling ordering school integration in the Fredericksburg area. Starting in 1870, the Bethlehem Primitive Baptist Church and Cemetery, as a district, represents a turning point in social history whereby African Americans could now worship freely and be buried in their own cemetery with funerals officiated by their own black pastor, and not by a white pastor as law had dictated prior to the Civil War.

Narrative Statement of Significance (Provide at least **one** paragraph for each area of significance.)

Bethlehem Primitive Baptist Church

Bethlehem Primitive Baptist Church is one of the earliest African American churches established in Stafford County, Virginia. The membership began to meet as early as 1868, comprised of free blacks and newly emancipated African Americans who separated themselves from White Oak Primitive Baptist Church in Stafford County, to organize a church of their own. The following statement is recorded in the February 1868 White Oak Primitive Baptist Church Minutes: "Resumed regular meetings, resolved to dismiss Colored members who desire separate organization." In May 1868, White Oak Primitive Baptist Church Minutes stated: "The Colored members who desire separate organization should be dismissed from this church. Of this group, fifty-nine members moved to Alexandria and Washington City and chose Fielding Robinson as

Bethlehem Primitive Baptist Church and	d
Cemetery Historic District	
Name of Property	

Stafford County, VA

County and State

preacher. York Johnson was chosen as preacher for the twenty-seven members who constituted Bethlehem Church for Colored in Stafford County."

Rev. York Johnson, with the assistance of the Freedmen's Bureau, started a benevolent organization named "The Union Branch of the True Vine" and it is still in existence today. The Union Branch organization helped free blacks and former slaves to survive during those difficult times after the Civil War, by assisting them in their everyday livelihood and providing both adults and children the opportunity to learn how to read and write. The name York Johnson was listed by the Freedman's Bureau as a "prominent citizen" living in Stafford County.

In 1939, Elder Harry B. Williams became pastor of Bethlehem. Rev. Williams was an inspirational leader and motivator, in both civil and religious endeavors. Under Rev. Williams' leadership the congregation grew, the church got its first piano, and in 1951, a new modern church was built on the same property as the original church, which was torn down. In many African American Baptist churches, the pastor has the final say as to what will or will not take place in that facility. Bethlehem, under the guidance of Rev. Williams, also became active in the Stafford County Civil Rights and school desegregation movements, at a time when pastors of other Stafford County churches were hesitant to get their churches involved for fear of possible reprisal from segregationists who might damage or destroy their church or church property.

Bethlehem Primitive Baptist Church is associated with important events and themes of the African American Civil Rights movement in the 20th Century as outlined in "Civil Rights in America, A Framework for Identifying Significant Sites." (National Historic Landmarks Program 2008).

The May 17, 1954, United States Supreme Court ruling, *Brown vs. Board of Education*, provided an opportunity for Rev. Williams and the members of Bethlehem to become involved in the Stafford County school desegregation and Civil Rights movements. In 1956, the Stafford Branch of the National Association for the Advancement of Colored People (NAACP) began at Bethlehem with a Bethlehem church member, Frank White Sr., selected as its first president. Additionally, in 1956, Gladys White, a Bethlehem member graduating from Walker Grant High School in Fredericksburg, Virginia, applied to be a commuter student at the then Mary Washington College (now University of Mary Washington) in Fredericksburg. The first African American known to apply to attend Mary Washington College, she was turned down because of her race.

In April of 1960, exact date unknown, Rev. Williams gave permission for NAACP State of Virginia Legal Defense Team lawyers from Richmond to meet with Stafford County parents and students at Bethlehem to develop strategies to attempt the integration of Stafford County public

²

² National Historic Landmarks Program, National Park Service, U.S. Department of the Interior. "Civil Rights in America: A Framework for Identifying Significant Sites." Washington, DC: National Park Service, 2002, Rev. 2008. Retrieved from https://www.nps.gov/nhl/learn/themes/civilrights_framework.pdf.

Bethlehem Primitive Baptist Church and Cemetery Historic District

Name of Property

Stafford County, VA

County and State

schools. One of the lawyers known to visit Bethlehem Primitive Baptist was Oliver White Hill, Sr. (1907-2007). Hill, a nationally-known Civil Rights lawyer, had been part of the legal team that won the landmark U.S. Supreme Court *Brown v. Board of Education* school desegregation case in 1954, which included Hill's case, *Davis v. County School Board of Prince Edward County [VA]*. He went on to lead major school desegregation and other civil rights efforts against Virginia's Massive Resistance segregationist legislation and his team filed suits in Norfolk, Charlottesville, Warren County, and Arlington. In 1960, the NAACP lawyers met at least twice at Bethlehem with various parents and students to discuss a legal strategy for dealing with the Virginia Pupil Placement Law, which was part of Massive Resistance. As a result of Hill's work with Stafford County civil rights activists, Federal Judge Oren R. Lewis of the U.S. District Court in Alexandria required the Stafford County School Board to adopt a three-step plan for integration.

In August 1960, high school student Bernard White led four other students up to Stafford High School in an unsuccessful attempt to integrate the school. White was a member of Bethlehem church. Two years later, when Stafford High School was integrated under pressure from the U.S. District Court, 30 African American students were the first to integrate the school. That first day, when the young men and women arrived at Stafford High School and were hesitant to leave their seats, one female student, a member of Bethlehem Primitive Baptist Church was the first to stand and the other students followed her into the building.

The contribution and importance of Bethlehem Baptist Church to the religious community of Stafford County and as an example of a Southern, rural African American church also are important. A small, rural African American church like Bethlehem would not have survived for 148 years by only opening its doors on Sunday morning. In order for a church to survive it must also have in addition to preaching of the gospel on Sunday, some type of community outreach or citizenship activities at various times during the rest of the week.

Bethlehem, founded immediately after the Civil War, not only functioned as a religious institution. It also was at times an educational, civic, benevolent, and quasi-political institution. The Union Branch School was organized to teach adults and children how to read and write, because of the fact that it had been against the law to teach slaves to read and write during slavery. Those who were unable to attend school during the week were often able to attend church school on Sundays. There they learned to count and read the Bible or other religious material.

Church members, by acting as deacons, trustees, presidents, secretaries, treasurers and other positions of authority of various church organizations, learned how to conduct meetings, record minutes, and handle money among other things. They held various events to raise money and learned how to use money wisely. These opportunities were not available to them in the outside world. Also on Sunday, farmers, housemaids, sharecroppers, laborers, etc. during the week could heighten their self-esteem by dressing up in their "Sunday go-to-meeting clothes." Men could wear their one suit, Sunday shoes, a necktie, a hat, and women could wear their best dress, hat,

Bethlehem Primitive Baptist Church and Cemetery Historic District

Name of Property

Stafford County, VA

County and State

shoes and gloves. There was nowhere else they could wear these clothes except to church on Sunday.

To supplement the pastor's meager income, various church members would give him hams, homemade canned goods, and other homemade goods throughout the year. The biggest Sunday of the year at Bethlehem was the first Sunday in September. That was homecoming Sunday. The churchyard would be packed. Relatives who had moved to various locations up north such as Washington D.C., Ohio, Maryland, Pennsylvania, etc., would drive or charter busses to attend. There would be revival services during the week and homecoming culminated with an all-day service on Sunday. Some people would take their annual vacation during that week and come down to stay with relatives. Then on Sunday, various families who had spent the majority of the day on Saturday cooking would bring their home cooked meals to the church. They would serve their families and relatives from out of town on tables built outside in the yard during the break between the morning and evening services. Folks would have genuine reunions, meeting and greeting folks they had not seen since the previous first Sunday in September.

Actions taken by Bethlehem members over the years have broadened the culture of its members and the community. The Bethlehem Church family has given high school seniors scholarships and provided school supplies to secondary school students. They have worked in the homeless shelter serving meals, and donating financial aid, clothing, and food baskets to the needy throughout the years. Bethlehem Church members have organized various singing groups, performed religious plays at other churches in the area, out of state, and at local correctional institutions. These activities gave members a chance to develop singing and acting talents, perform before the public, and spread the Gospel.

Bethlehem has been a shelter "out of the storm" where members could go to be refreshed by a fiery uplifting sermon, which would allow them to shed the burdens of tribulations and trials of the previous week or month, build up their strength, hold their head high, and "keep on keeping on." Sometimes members met to discuss a problem they were having in the schools or community and how it could best be handled or resolved. It is no coincidence that the Civil Rights Movement of the early 1950s began in the African American church. The church was the only institution where the key to the building stayed in the hands of African Americans.

Bethlehem Primitive Baptist Church Cemetery

Prior to the Civil War enslaved individuals were interred in cemeteries located on plantations. This identified an individual as a master's property in life and in death. Slave cemeteries were de-humanizing. Additionally, free blacks relegated to some remote section of a white cemetery or an isolated spot in the woods had no identity association with their own ethnic house of worship. In the post-Emancipation era, this changed in the area of Stafford County known as White Oak. Encouraged and assisted by the Freedmen's Bureau, 27 black members of White Oak Primitive Baptist Church sought to separate themselves from the white congregation. Through the creation by White Oak former slaves of a benevolent organization known as The

Bethlehem Primitive Baptist Church ar	nd
Cemetery Historic District	
Name of Property	

Stafford County, VA

County and State

Union Branch of the True Vine, a church was completed in 1870 for the newly organized congregation of Bethlehem Primitive Baptist Church. With a congregation and church edifice in place, a church cemetery would intrinsically follow to provide burials in the Christian tradition. The Union Branch of the True Vine provided assistance to families of the deceased with the funeral and burial arrangements.

During the antebellum years, White Oak Primitive Baptist Church was the only church in the White Oak area of Stafford County. This was a white church; however, blacks were allowed to attend. Enslaved individuals from surrounding plantations would only have this one choice to attend a service or they would have to cross the Rappahannock River into Fredericksburg to attend a service. Plantations that relied on an enslaved workforce in neighboring White Oak included Eastwood, Traveler's Rest, Sherwood Forrest, Little Falls, Hollywood, Chatham, Rumford, Ferry Farm, Chapel Green, Albion, and Snowden. After emancipation, the newly freed men and women desired their own house of worship and burial in a cemetery that represented their own collective identity rather than as property discarded by the master and hidden from sight behind the "big house." Their hopes for autonomy were in vivid contrast to antebellum practices, as Charles Emery Stevens, the biographer of Anthony Burns, showed with a description of burials of African American enslaved people on a plantation. Stevens obtained his information directly from interviewing Burns. Prior to his escape to Boston, Anthony Burns was an "exhorter" or unofficially ordained black preacher in Falmouth, near the White Oak area. Burns escaped from Falmouth but, upon his discovery in Boston, he was arrested, tried, and forcibly returned to Falmouth as required by the Fugitive Slave Act of 1850.³

If a slave died during the week, no funeral was allowed to interrupt the daily toil of the plantation. The body...was deposited in the ground without ceremony or delay, and a few shovelfuls of earth were thrown in, while the bereaved kindred went about their toil as usual. But on the following Sabbath, the whole body of slaves, attended by the master or the overseer, assembled to 'sod the grave.' With prayers, exhortations, and much singing of hymns...this final ceremony was completed. In death, as in life, the social distinctions of slavery are carefully maintained...the dead bodies of slaves never mingle their dust with that of the sovereign race. No monument, inscribed with the name of the deceased, ever marks the spot where he lies, as no legal sanction was ever given his name while he lived. A rough stone, gathered from the wayside, or a branch of cedar, soon to die, is his only monument.⁴

To some plantations owners, their enslaved workforce was of no human value and a deceased slave was simply property to be disposed of as unwanted refuse. In a letter written in response to being excommunicated (for the sin of seeking his freedom by stealing himself from his master) from Falmouth Union Church by the white congregants, Anthony Burns wrote, "You have thrust

³ Earl Maltz, "The Trial of Anthony Burns (1854)" (2017, November 14), in *Encyclopedia Virginia*.

Retrieved from http://www.EncyclopediaVirginia.org/Burns_Anthony_The_Trial_of_1854.

⁴ Anthony Burns, *A History by Charles Emery Stevens* (1856) as quoted in Norman Schools, *Virginia Shade, An African American History of Falmouth, Virginia* (Bloomington, Indiana: iUniverse, 2012).

Bethlehem Primitive Baptist Church and Cemetery Historic District

Name of Property

Stafford County, VA

County and State

me out of your church fellowship. So be it. You can do no more. You cannot exclude me from Heaven; you cannot hinder my daily fellowship with God." Prior to emancipation, the "social distinctions of slavery" were indeed carefully maintained. After emancipation, whites could not foil the desire by African Americans for their collective identity to be represented by their own sacred funerary rites associated with Christian belief in death, burial, and resurrection. Additionally, those African Americans who were former slaves could now embrace the prospect of having their funeral officiated by a black minister instead of a white minister. Before the Civil War, laws forbade blacks from being an ordained minister and blacks were to be ministered by a white pastor.

The marked graves of Elder John Brown (1854-1945) and of Gordon White (1859-1929) in the Bethlehem Primitive Baptist Cemetery, indicate they were born before Emancipation. It is not known if they were born into slavery or were free blacks. The first minister of Bethlehem Primitive Baptist Church, Reverend York Johnson, was a former slave and is believed to be buried in the church cemetery. An April 29, 1885, Fredericksburg Star newspaper obituary states, "York Johnson, a respected old colored Baptist minister, died at the residence of Jane Taylor, in Stafford County, on the 25th instant, at the advanced age of 88 years. He was widely known and bore a good character. He was once the slave of Dr. Hugh Morson, and had his full confidence. For several years he was in a helpless condition, and was kindly cared for by Jane Taylor and other members of Bethlehem church, of which he was pastor." The traditional relationship between a black pastor and the congregation of a black church is one in which the pastor was considered pastor up until the day he resigned or died. Although Rev. York Johnson's obituary does not say where he was buried, it does state that he was living with a Bethlehem member, he was pastor of Bethlehem Church, and he was being taken care of by other Bethlehem members. Bethlehem was Rev. York Johnson's home church, the church that he started. If a pastor died in the vicinity of his home church, and he was pastor of that church, he would be buried in the church cemetery.

There are two known Bethlehem pastors buried at Bethlehem. In addition to Elder John Brown, there is Elder Roland Preston whose tombstone is dated December 12, 1936 – December 2012. Elder Preston was quite sick during his last couple of years at Bethlehem and would often preach sitting down. Sometimes he would drag himself out of the house just to come to church and preach. The last Sunday he appeared at Bethlehem, he fell in the study on his way to come out to preach. The rescue squad took him to the hospital; however, he never came home again. He was considered pastor of Bethlehem up until the day he died. Due to the fact that two former pastors are buried in the Bethlehem church cemetery, there is a reasonable degree of certainty that Rev. York Johnson is also buried in the Bethlehem Church Cemetery.

Given the rural nature of the church, there was no registry of interments. It is believed that exslaves from King George County are also buried in the cemetery. Bethlehem Church is in close proximity to King George County and many residents of Stafford married those of King George and they all worshiped at Bethlehem. Some prominent King George names were Conway, White,

Bethlehem Primitive Baptist Church and
Cemetery Historic District
Name of Property

Stafford County, VA

County and State

Johnson, Brown, Taylor, and Walker. The majority of the Stafford/King George members of Bethlehem were kin.

1870 Church Site

The 1870 church was the first Bethlehem Primitive Baptist Church. It was razed in 1953 after the congregation moved into the 1951 building. The old church building having served for 81 years, its vision originated in 1868, with 27 African American members of a white church who desired to establish their own independent church. This was a bold step as up until that time formal social and cultural institutions were created by whites, run by whites, and could be dissolved by whites. The "social distinctions of slavery" included the church and these had been carefully maintained over decades. Coming so quickly on the heels of Emancipation, a new, independent, all-black church would have been a radical idea to many people in the South during the Reconstruction Era. Such a concept could originate out of a town, city, or wherever there was a large settlement of blacks living, but it was less likely for a black church to originate out of a back-country rural environment such as the White Oak area of Stafford County during the late 1860s.

Many whites in southern states facing new Reconstruction Era state constitutions saw the establishment of an all-black church as radical and they viewed such developments with skepticism, and even resentment. Some whites believed that freedom for blacks to congregate privately would breed rebellion against the prevailing social order and that the establishment of black churches was political rather than religiously motivated. An 1868 article in the *Richmond Times Dispatch* regarding an invitation of a Rev. T.H. Haynes to preach at Norfolk's Church Street Methodist Protestant Church included commentary calling it a disgrace how these "northern Methodist preachers should persist in their efforts to divide the Methodist Episcopal Church South and establish a political or negro Methodist church...under the pretense of a desire to spread the Gospel."⁵

For African Americans, the development of their own churches could be a dangerous undertaking and they rightly feared a backlash against their congregations, as evidenced by accounts of violence and destruction prompted by terrorist organizations like the Ku Klux Klan. Even in Washington DC, African American churches were not immune. In 1866, four black churches were destroyed by arson for no apparent reason other than fear and hatred.⁶ Cases of such destruction by these groups occurred throughout the southern states. Such events illustrate the struggle of African Americans to create communities during the era of Reconstruction. Even more often than overt violence, however, black churches faced skepticism, criticism, and

⁵ The Daily Dispatch, (Richmond [Va.]), 26 May 1868. Chronicling America: Historic American Newspapers. Lib. of Congress. http://chroniclingamerica.loc.gov/lccn/sn84024738/1868-05-26/ed-1/seq-3/.

⁶ The Daily Dispatch, (Richmond [Va.]), 20 Jan. 1866. Chronicling America: Historic American Newspapers. Lib. of Congress. http://chroniclingamerica.loc.gov/lccn/sn84024738/1866-01-20/ed-1/seq-3/.

Bethlehem Primitive Baptist Church and Cemetery Historic District

Name of Property

Stafford County, VA

County and State

resentment from whites. In an 1869 article in the *Richmond Times-Dispatch*, the small city of Salem, Virginia, was described as one of the "prettiest little towns in the valley;" yet further into the article, the author noted Salem "has two negro churches which are frequently rendered nuisances to the town by keeping up meetings all night," which "disturbs the slumbers of the whole community."⁷

Consequently, the site of the 1870 Bethlehem Primitive Baptist Church, as a church and at times used as an African American school, relates to newly freed people assisted by the Freedmen's Bureau who desired their own place of worship and sense of identity. The church provided a refuge from the intense pressures of transitioning from servile social status to personal independence and personal freedom. These African Americans now faced the responsibility for providing for family, care of the sick, and death of departed love ones. This occurred in the aftermath of an area completely devastated by war, depleted of resources, and amidst the bitter resentment and feelings of a defeated society that once benefited from the subjection of a people now becoming new citizens of a new America. With a long road ahead toward an equal footing with whites, the church played an important first step role in the transition to and journey toward citizenship. It has been said that history is merely the barest outline of what actually took place. What man is and what he becomes is in part due to his heritage. Behind them were ancestors, families, and former lives. The 1870 church site tells the story of people, of their love, honor, faith, and suffering; of birth and death, of hunger, thirst, and cold, of loneliness and sorrow. It is an American story of hope. The site relates to the history of a region where its prologue was that of slavery and Civil War, its story that of Reconstruction and Jim Crow. It laid the foundation upon which a new church edifice would play a future prominent role in the Civil Rights Movement and integration. There are no known similar sites in Stafford County.

Archaeological Potential

In May 2017, a limited archaeological field survey was conducted, resulting in locating the 1870 church through physical evidence. The discovery of the southeast corner (Feature 1) yielded two important facts. First, the site remains largely undisturbed and intact. Second, the diffusion of building material exhibits "make-do," an old African American saying when times were hard. Older members of the current congregation pleasantly experienced the recollection of their parents and the old folks expressing "make-do." Viewing the footing and seeing it composed of its assortment of materials utilized so that the African American community might have its own church brought back to them the memory of their heritage. Further, the composite of material suggests everyone pitched in including children with little stones gathered in a community endeavor. Considering the use of diffuse materials, the footing was astonishingly level, indicating a knowledge and expertise in the building trade in its construction. The integrity of the site has the potential to yield important information about human cultural history.

⁷ The Daily Dispatch, (Richmond [Va.]), 17 Aug. 1869. Chronicling America: Historic American Newspapers. Lib. of Congress. http://chroniclingamerica.loc.gov/lccn/sn84024738/1869-08-17/ed-1/seq-2/.

Bethlehem Primitive Baptist Church a	nc
Cemetery Historic District	

Stafford County, VA

Name of Property

County and State

Context

The cultural context of the site of the 1870 church is in Ethnic Heritage: Black and in Social History. The site is associated with the region's history of newly freed African Americans and the Reconstruction Era. It also relates to what is currently known of the region's history of the Union Branch of the True Vine, organized following the Civil War with aid from the Freedmen's Bureau. There are no known similar sites in Stafford County.

Information Potential

Through future investigations, information may be gained regarding the level of skilled workmanship possessed by a people formerly believed unable to create, build, or poses trades, without white supervision. Determining what level of workmanship and trades were obtained by African Americans while enduring slavery also may be discerned, as well as identifying the level of ingenuity in utilizing salvage materials and identifying "make do" and the determination to succeed with what one has.

The site is largely undisturbed and appears to be intact. The site has not been fully excavated. An archaeological report by Brian Schools, "Archaeological Evidence of the 1870 era Bethlehem Primitive Baptist Church in Stafford County, Virginia," was completed in July 2017. The report noted that Feature 1, identified during field survey, seems to correlate temporally and geographically with being the southeast corner footing of the 1870 era Bethlehem Primitive Baptist Church. Identification of the location by first-hand accounts, historical photo evidence, and contemporaneous artifacts tie the feature strongly to the context, while the construction of the footing itself represents possible salvaged materials being utilized by builders who were nonetheless skilled in their craft. Intact sub-surface features and diagnostic artifacts, along with materials and workmanship that may relate to an underrepresented data set archaeologically, that of the newly freed African American community in Stafford County, indicate that the site has potential to contain significant new archaeological data. Future archaeological investigation may identify additional unmarked burials. Other sites associated with both churches, such as privies or other outbuildings, also may be discovered through future work.

Bethlehem Primitive Baptist Church and	Stafford County, VA
Cemetery Historic District	
Name of Property	County and State

9. Major Bibliographical References

Bibliography (Cite the books, articles, and other sources used in preparing this form.)

- Bethlehem Primitive Baptist Church Anniversary Program 1868-2016. September 4, 2016. Copy in possession of Frank White, Trustee.
- Conner, Albert Z. Jr. A History of Our Own: Stafford County, Virginia. Virginia Beach, Virginia: Donning Company Publishers, 2003.
- The Daily Dispatch. (Richmond [Va.]). Various dates. Chronicling America: Historic American Newspapers. Lib. of Congress.
- Fitzgerald, Ruth Coder. A Different Story, A Black History of Fredericksburg, Stafford, and Spotsylvania, Virginia. Morris Plains, New Jersey: Union Publishing House, 1979.
- Fredericksburg Star. York Johnson Obituary, April 29, 1885. Virginiana Room, Rappahannock Regional Library, Fredericksburg, Virginia.
- Guild, June Purcell, L.L.M. Black Laws of Virginia, A Summary Of The Legislative Acts Of Virginia Concerning Negroes From Earliest Times To The Present. Lovettsville, Virginia: Willow Bend Books, 1996.
- Kosch, J.R. History of White Oak Primitive Baptist Church 1789-1989 (1989). Publisher unknown. Virginiana Room, Rappahannock Regional Library, Fredericksburg, Virginia.
- Maltz, Earl. "The Trial of Anthony Burns (1854)." (2017, November 14). In *Encyclopedia Virginia*. Retrieved from http://www.EncyclopediaVirginia.org/Burns_Anthony_The_Trial_of_1854.
- National Historic Landmarks Program, National Park Service, U.S. Department of the Interior. "Civil Rights in America: A Framework for Identifying Significant Sites." Washington, DC: National Park Service, 2002, Rev. 2008. Retrieved from https://www.nps.gov/nhl/learn/themes/civilrights_framework.pdf.
- Schools, Brian. "Archaeological Evidence of the 1870 era Bethlehem Primitive Baptist Church in Stafford County, Virginia." July 2017.
- Schools, Norman. *Virginia Shade, An African American History of Falmouth, Virginia*. Bloomington, Indiana: iUniverse, 2012.

Bethlehem Primitive Baptist Church and Cemetery Historic District	Stafford County, VA	
Name of Property	County and State	
Stafford County Deed Book 03, page 414, Deed dated May 1 1886, Stafford Stafford, Virginia.	d Court House,	
Stafford County Deed Book 25, page 373, Deed dated April 11, 1928, Stafford, Virginia.	ford Court House,	
Stevens, Charles Emery. <i>Anthony Burns: A History</i> . Boston: John P. Jewett 1856.	and Company,	
Virginia Freedmen's Bureau Record Group 393. National Archives, Washi	ngton, D.C.	
White, John. "A Brief History of the Union Branch of the True Vine." No of Primitive Baptist Church Archives, White Oak, Virginia.	late. Bethlehem	
Previous documentation on file (NPS):		
preliminary determination of individual listing (36 CFR 67) has been previously listed in the National Register previously determined eligible by the National Register designated a National Historic Landmark recorded by Historic American Buildings Survey #_ recorded by Historic American Engineering Record #_ recorded by Historic American Landscape Survey #_	ı requested	
Primary location of additional data:		
X State Historic Preservation Office		
Other State agency		
Federal agency		
Local government		
University X Other		
Name of repository: Department of Historic Resources, Richmond,	VA: Bethlehem	
Primitive Baptist Church Office Files		
Historic Resources Survey Number (if assigned): <u>DHR No. 089-0360</u>		
10. Geographical Data		
Acreage of Property 2.136		

Use either the UTM system or latitude/longitude coordinates

Bethlehem Primitive Baptist Church and Cemetery Historic District		Stafford County, VA
Name of Property		County and State
Latitude/Longitude Coordinate Datum if other than WGS84: (enter coordinates to 6 decimal p 1. Latitude: 38.294030		300
2. Latitude:	Longitude:	
3. Latitude:	Longitude:	
4. Latitude:	Longitude:	
Or UTM References Datum (indicated on USGS map)):	
NAD 1927 or x	NAD 1983	
1. Zone: Eas	sting:	Northing:
2. Zone: East	sting:	Northing:
3. Zone: East	sting:	Northing:
4. Zone: Eas	sting:	Northing:

Verbal Boundary Description (Describe the boundaries of the property.)

The Bethlehem Primitive Baptist Church Cemetery occupies a triangular parcel containing 2.136 acres and is one-half mile from the intersection of White Oak Road (State Route 218) and Chapel Green Road (State Route 602) in Stafford County. Traveling on Rt. 602, the King George County line is one mile east of the church. The southern edge of the church parcel, recorded as Parcel Number 56 107 by Stafford County, is fronted by State Route 602. The eastern boundary abuts the James Garfield Brown Family Cemetery. The western and northern boundaries abut privately owned parcels which are densely wooded. The 2.136-acre Plat Reference is Deed Book Number 03, page 414 and Deed Book Number 25, page 373. Records are located at Stafford County Courthouse. The true and correct historic boundaries are shown on the attached Tax Parcel Map.

Boundary Justification (Explain why the boundaries were selected.)

The boundaries were selected based on legally recorded boundary lines historically associated with the church property since 1870 and encompass all known associated historic resources as well as the property's historic setting.

Bethlehem Primitive Baptist Church a	and
Cemetery Historic District	
Name of Property	

Stafford County, VA

County and State

11. Form Prepared By

name/title: Frank White, Trustee, Norman Schools, Historian, and Brian Schools,

<u>Archaeologist</u>

organization: Bethlehem Primitive Baptist Church

street & number: 135 Chapel Green Rd.

city or town: Fredericksburg state: VA zip code: 22405

e-mail: fmwhit@cox.net telephone: 540-371-0366 date: 3 October 2017

Additional Documentation

Submit the following items with the completed form:

- Maps: A USGS map or equivalent (7.5 or 15 minute series) indicating the property's location.
- **Sketch map** for historic districts and properties having large acreage or numerous resources. Key all photographs to this map.
- Additional items: (Check with the SHPO, TPO, or FPO for any additional items.)

Photographs

Submit clear and descriptive photographs. The size of each image must be 1600x1200 pixels (minimum), 3000x2000 preferred, at 300 ppi (pixels per inch) or larger. Key all photographs to the sketch map. Each photograph must be numbered and that number must correspond to the photograph number on the photo log. For simplicity, the name of the photographer, photo date, etc. may be listed once on the photograph log and doesn't need to be labeled on every photograph.

Photo Log

Name of Property: Bethlehem Primitive Baptist Church and Cemetery Historic District

City or Vicinity: Fredericksburg vicinity

County: Stafford County State: Virginia

Photographer: Frank White, Normal Schools, Brian Schools

Date Photographed:

Bethlehem Primitive Baptist Church and	Stafford County, VA
Cemetery Historic District	·
Name of Property	County and State

Description of Photograph(s) and number, include description of view indicating direction of camera:

- 1 of 9. View of Bethlehem Primitive Baptist Church Cemetery showing historic grave markers, camera facing north/northwest.
- 2 of 9. View of Bethlehem Primitive Baptist Church Cemetery showing historic grave markers and more recent funerary adornments, camera facing west/northwest.
- 3 of 9. View of Bethlehem Primitive Baptist Church Cemetery showing a representative early twentieth century grave marker, camera facing northwest.
- 4 of 9. View of Bethlehem Primitive Baptist Church Cemetery showing partially sunken grave markers, camera facing north/northeast.
- 5 of 9. View of Bethlehem Primitive Baptist Church Cemetery showing detail of a handlettered grave marker, camera facing north.
- 6 of 9. View of Bethlehem Primitive Baptist Church Cemetery looking from cemetery toward rear of 1951 church sanctuary and 1976 rear annex, camera facing west/southwest.
- 7 of 9. View of 1870 church site, camera facing southwest.
- 8 of 9. View of Bethlehem Primitive Baptist Church showing 2008 front addition, camera facing northwest.
- 9 of 9. View of Bethlehem Primitive Baptist Church sanctuary, camera facing north.

Paperwork Reduction Act Statement: This information is being collected for applications to the National Register of Historic Places to nominate properties for listing or determine eligibility for listing, to list properties, and to amend existing listings. Response to this request is required to obtain a benefit in accordance with the National Historic Preservation Act, as amended (16 U.S.C.460 et seq.).

Estimated Burden Statement: Public reporting burden for this form is estimated to average 100 hours per response including time for reviewing instructions, gathering and maintaining data, and completing and reviewing the form. Direct comments regarding this burden estimate or any aspect of this form to the Office of Planning and Performance Management. U.S. Dept. of the Interior, 1849 C. Street, NW, Washington, DC.

Virginia Dept. of Historic Resources CRIS

Virginia Cultural Resource Information System

LOCATION MAP

Bethlehem Primitive Baptist Church and Cemetery Historic District Stafford County, VA DHR No. 089-0360

Latitude/Longitude Coordinates
Latitude: 38.294030

Longitude: -77.357300

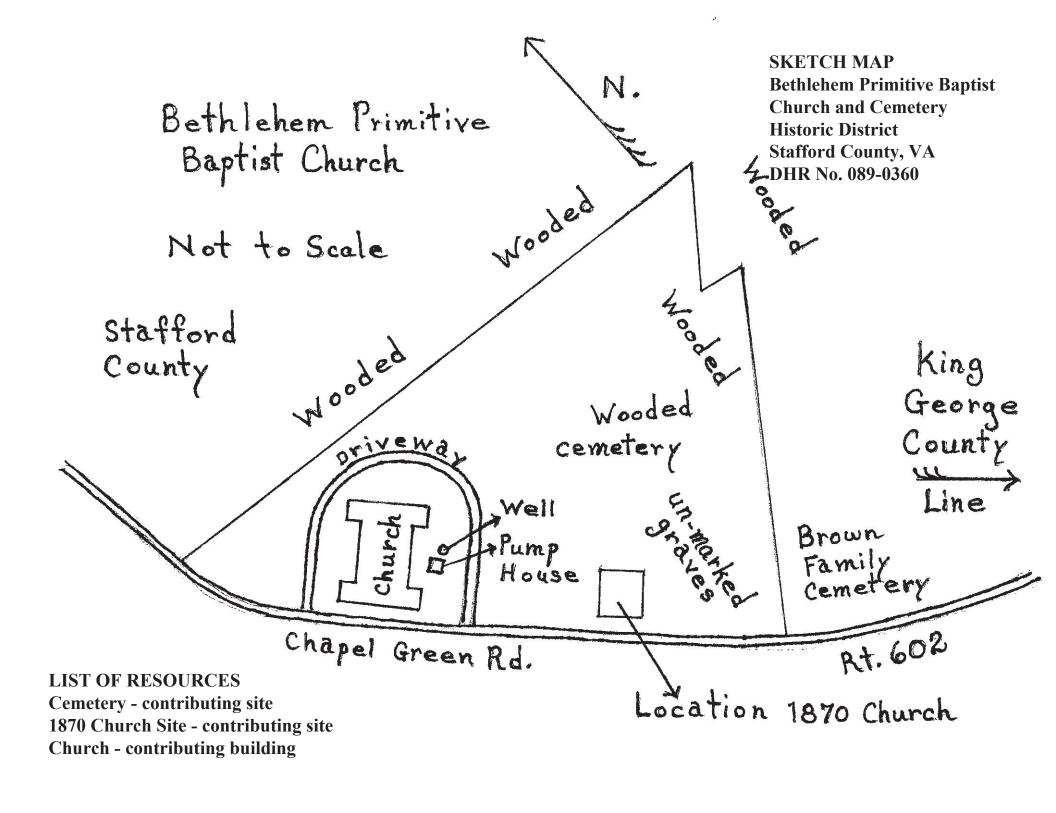


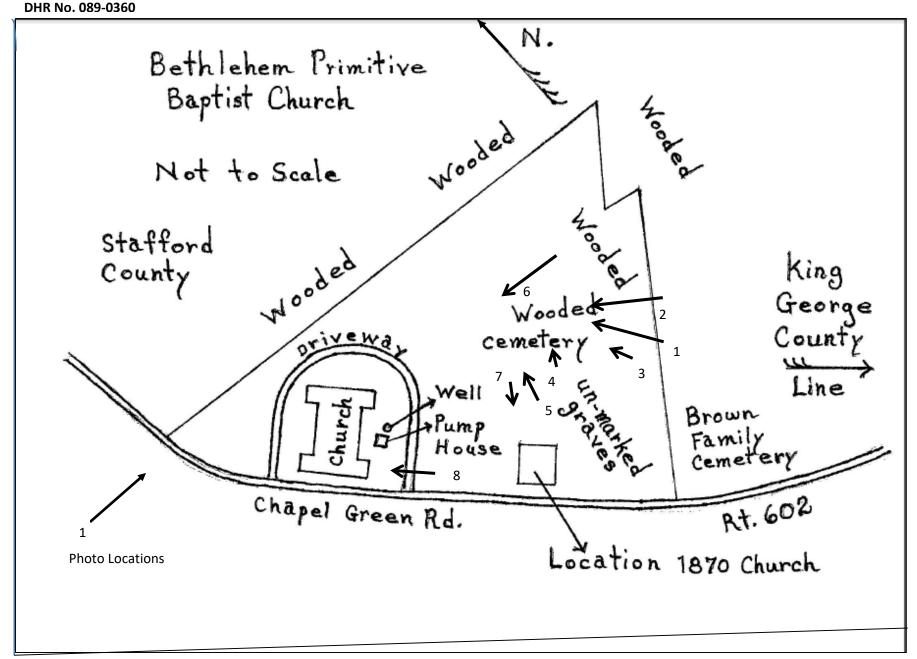
Feet

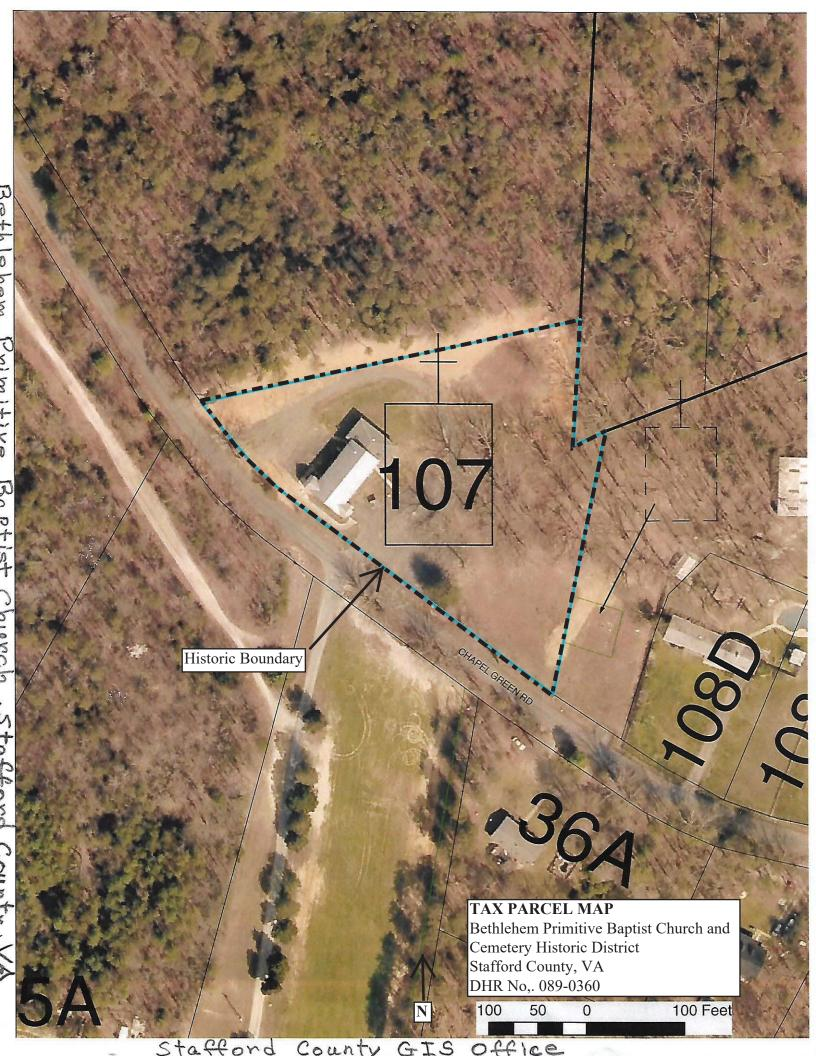
0 200 400 600 800 1:9,028 / 1"=752 Feet Title: Date: 1/24/2018

DISCLAIMER: Records of the Virginia Department of Historic Resources (DHR) have been gathered over many years from a variety of sources and the representation depicted is a cumulative view of field observations over time and may not reflect current ground conditions. The map is for general information purposes and is not intended for engineering, legal or other site-specific uses. Map may contain errors and is provided "as-is". More information is available in the DHR Archives located at DHR's Richmond office.

Notice if AE sites:Locations of archaeological sites may be sensitive the National Historic Preservation Act (NHPA), and the Archaeological Resources Protection Act (ARPA) and Code of Virginia §2.2-3705.7 (10). Release of precise locations may threaten archaeological sites and historic resources.

























National Register of Historic Places Memo to File

Correspondence

The Correspondence consists of communications from (and possibly to) the nominating authority, notes from the staff of the National Register of Historic Places, and/or other material the National Register of Historic Places received associated with the property.

Correspondence may also include information from other sources, drafts of the nomination, letters of support or objection, memorandums, and ephemera which document the efforts to recognize the property.

UNITED STATES DEPARTMENT OF THE INTERIOR NATIONAL PARK SERVICE

NATIONAL REGISTER OF HISTORIC PLACES EVALUATION/RETURN SHEET

Requested Action:	Resubmission		
Property Name:	Bethlehem Primitive Baptist Church	n Cemetery	
Multiple Name:			
State & County:	VIRGINIA, Stafford		
Date Recei 5/7/201		Date of 16th Day: Date of 45th Day: Date 6/21/2018	of Weekly List:
Reference number:	RS100002206		
Nominator:	State		
Reason For Review	1		
X Accept	Return Reje	ect <u>6/21/2018</u> Date	
Abstract/Summary Comments:			
Recommendation/ Criteria			
Reviewer Julie Er	rnstein Anhi Hanton	Discipline Archeologist	
Telephone (202)35	54-2217	Date 6 24 18	
DOCUMENTATION	: see attached comments : No	see attached SLR : No	

If a nomination is returned to the nomination authority, the nomination is no longer under consideration by the

National Park Service.



COMMONWEALTH of VIRGINIA

Department of Historic Resources

Matt Strickler Secretary of Natural Resources 2801 Kensington Avenue, Richmond, Virginia 23221

January 29, 2018



Tel: (804) 367-2323 Fax: (804) 367-2391 www.dhr.virginia.gov

Mr. Paul Loether
Chief, National Register of Historic Places and National Historic Landmarks Programs
National Park Service 2280
National Register of Historic Places
Mail Stop 7228
1849 C St., NW
Washington, D.C. 20240

Re: Bethlehem Primitive Baptist Church Cemetery, Stafford County, Virginia

Dear Mr. Loether:

The enclosed disk contains the true and correct copy of the nomination for the **Bethlehem Primitive Baptist Church Cemetery** to the National Register of Historic Places. Submitted for your review, the nomination has been considered, and approved, by the State Review Board and the Virginia SHPO has recommended it for listing. Any letters of comment or objection have been copied at the end of the nomination material, along with any FPO notification letters.

Should you have any questions, please do not hesitate to contact me. My direct phone line is 804-482-6439.

Sincerely,

Lena Sweeten McDonald National/State Register Historian

Enclosures

Western Region Office 962 Kime Lane Salem, VA 24153 Tel: (540) 387-5443 Fax: (540) 387-5446 Northern Region Office 5357 Main Street PO Box 519 Stephens City, VA 22655 Tel: (540) 868-7029 Fax: (540) 868-7033 Eastern Region Office 2801 Kensington Avenue Richmond, VA 23221 Tel: (804) 367-2323 Fax: (804) 367-2391

Title:

National Register of Historic Places Registration Form

This form is for use in nominating or requesting determinations for individual properties and districts. See instructions in National Register D 228 Bulletin, How to Complete the National Register of Historic Places Registration Form. If any item does not apply to the property being documented, enter "N/A" for "not applicable." For functions, architectural classification, materials, and areas of significance, enter only categories and subcategories from the instructions. FEB - 1 2018 1. Name of Property Historic name: Bethlehem Primitive Baptist Church Cemetery Other names/site number: DHR# 089-0360 Name of related multiple property listing: (Enter "N/A" if property is not part of a multiple property listing 2. Location Street & number: 135 Chapel Green Road City or town: Fredericksburg County: Stafford State: VA Not For Publication: Vicinity: 3. State/Federal Agency Certification As the designated authority under the National Historic Preservation Act, as amended, I hereby certify that this X nomination request for determination of eligibility meets the documentation standards for registering properties in the National Register of Historic Places and meets the procedural and professional requirements set forth in 36 CFR Part 60. In my opinion, the property X does not meet the National Register Criteria. I recommend that this property be consider significant at the following level(s) of significance: national statewide Applicable National Register Criteria: X Signature of certifying official/Title: Date Virginia Department of Historic Resources State or Federal agency/bureau or Tribal Government In my opinion, the property meets does not meet the National Register criteria. Signature of commenting official: Date

State or Federal agency/bureau

or Tribal Government

Bethlehem Primitive Baptist Church Cemetery Name of Property

Stafford County, VA
County and State

4. National Park Ser	vice Certification	
I hereby certify that thi	is property is:	
entered in the Natio	onal Register	
determined eligible	e for the National Register	
determined not elig	gible for the National Register	
removed from the l	National Register	
other (explain:)		
Signature of the Ke	eeper	Date of Action
5. Classification		
Ownership of Proper	ty	
(Check as many boxes	as apply.)	
Private:	X	
Public – Local	\(\frac{1}{2}\)	
Public – State		
ruone – State		•
Public – Federal	as apply.) X D O O O O O O O O O O O O	
Category of Property		
(Check only one box.)		
Building(s)		
District		
Site	х	
Structure		
Object		

Bethlehem Primitive Baptist Church Cemetery

Name of Property

Stafford County, VA
County and State

Do not include previously list Contributing	Noncontributing	
<u> </u>	0	buildings
<u> </u>	0	sites
<u> </u>	0	structures
0	0	objects
<u>3</u>	<u>0</u>	Total
. Function or Use Iistoric Functions Enter categories from instruc	etions.)	onal Register <u>0</u>
Number of contributing resounce. Function or Use Historic Functions Enter categories from instructions FUNERARY: cemetery		onal Register <u>0</u>
6. Function or Use Historic Functions Enter categories from instruc	Q _x	onal Register <u>0</u>
Eurrent Functions Enter categories from instructions Current Functions Enter categories from instructions	etions.)	onal Register <u>0</u>
Function or Use Historic Functions Enter categories from instructions UNERARY: cemetery Current Functions	etions.)	onal Register <u>0</u>

Bethlehem Primitive Baptist Church Cemetery

Name of Property

Stafford County, VA	
County and State	

7. Description

Architectural Classifica	ation		
(Enter categories from in	structions.)		
LATE 19th CENTURY A	AND 20 th CENTURY	REVIVALS: Lat	te Gothic Reviva
OTHER			
	_		

Materials: (enter categories from instructions.)

Principal exterior materials of the property: STUCCO; METAL; BRICK;

Narrative Description

(Describe the historic and current physical appearance and condition of the property. Describe contributing and noncontributing resources of applicable. Begin with a summary paragraph that briefly describes the general characteristics of the property, such as its location, type, style, method of construction, setting, size, and significant features. Indicate whether the property has historic integrity.)

Summary Paragraph

The Bethlehem Primitive Baptist Church Cemetery is an African American cemetery in Stafford County, Virginia. The cemetery was started shortly after the Civil War. It is well maintained and contains sixty (60) marked graves, a small number consisting with only a simple rock for a headstone, and approximately one hundred (100) unmarked visible grave shafts. Contributing secondary resources include Bethlehem Primitive Baptist Church and the site of an earlier 1870 church. The cemetery possesses historic integrity related to its association with the desire of newly freed slaves and free blacks to embrace their own ethnic and racial identity in funerary aspects. The church possesses historic integrity by association with the 1960s Civil Rights Movement. The site of the 1870 church possesses historic integrity related to its information potential as an archaeological site.

Narrative Description

Location and Setting

Bethlehem Primitive Baptist Church Cemetery is located in a serene pastoral setting of tall mature oak trees and green space in a backcountry rural area of Stafford County, Virginia. Woodlands and farms dominate the surrounding landscape while the remoteness of this area of Stafford County presses the adjacent line of King George County, lying approximately one mile to the east. The church and cemetery are north of Chapel Green Road which passing in front

Bethlehem Primitive Baptist Church Cemetery

Stafford County, VA
County and State

Name of Property

mimics that of a once ancient trail. Vehicle access is from Chapel Green Road. Spaces for parking flank both sides of the sanctuary with paved asphalt, including spaces reserved for handicap parking. An asphalt drive circles behind the church connecting both parking areas.

Bethlehem Primitive Baptist Church Cemetery, Contributing Site

The Bethlehem Primitive Baptist Church Cemetery is an integral part of the Bethlehem Primitive Baptist Church property since the congregation organized in 1868. The earliest interments would be former slaves from Stafford County and more specifically the White Oak area. The vast majority of graves are unmarked while others employ a simple rock. Numerous depressions are clearly visible indicating unmarked grave shafts. The majority of these depressions are located in a distinctive green space just east of the site of an earlier 1870 church (no longer extant). Some depressions are confined so closely as to exhibit a large depression that may indicate a common family burial. In May 2017, an archeological field survey was conducted to locate the site of the earlier 1870 church and four clear unmarked grave shaft depressions were observed within the target area. These were flagged and avoided.

Additionally, in the immediate rear of the church another area of unmarked interments exists with depressions almost unrecognizable. Only history relates that this area contains unmarked graves. Examination of the area revealed the boken fragment of a marker made of concrete containing only the name "ANDREW. The total number of unmarked graves in both the rear and east of the church is approximately one hundred (400). This number includes grave shafts that are clearly visible and others which are barely discertible. It would be reasonable to consider unmarked graves exist without a visible grave shaft depression.

With the exception of one marked grave dating to the late nineteenth century, marked graves only began to appear with twentieth century interments. These markers are composed of a variety of materials. Examination revealed rock (4), concrete (14), cinder block (2), tin/metal staked plaque (9), granite (26), marble (2), and bronze (3). These culminate in a total of 60 marked graves.

There is complete absence of funerary art and no carved decorations exist on markers with one exception, this being the marker of "Mamie L. Morton April 14, 1878 Jan. 26, 1926 At Rest;" it is a granite marker with an arched top, adorned with a crown and cross flanked by ivy. The bottom of the marker contains a poem:

In the grave softly sleeping Where the flowers gently wave, Lies the one we love so dearly, In the silently, lonely grave.

Bethlehem Primitive Baptist Church Cemetery

Stafford County, VA
County and State

Name of Property

Markers composed of concrete usually have a flat top with a smaller number having an arched top. Granite markers are predominately flat on grade or slighted slanted and being modern may contain decoration mechanically created.

There is a prominent absence of epitaph. Along with name, the marker usually possesses date of birth and death only. As an exception some may include for example, "Beloved Mother," "Forever in our Hearts," "Trusting in God." Two examples of markers were found with names only, omitting the dates of birth and death. The cemetery containing markers, which are generally simple and lacking embellishment, reflect the nature of an African American rural church congregation with economic constraints.

Military burials exist with six (6) marked as such. In May 1983, the Quantico National Cemetery opened on the Quantico Marine Corp Base adjoining northern Stafford County. It may be noted that veterans who were members of Bethlehem Church opted for interment in Quantico where they would receive military fanfare and honors.

In 1951, a new church was built and subsequent interments of marked graves demonstrate a pattern of migrating to the northeast site and rear of this new edifice. The cemetery is maintained in the Christian tradition of graves facing eastward. Marked interments, beginning in 1887, continued to as recent as 2014. In the absence of funerary art, some more recent graves, eight (8) in number, have been enclosed with low fencing or a brick border containing small ornamentation or figurines such as little plastic argels, creating the sense of a funerary shrine with objects colorful and always neatly placed in terrembrance of the departed loved one. Interestingly, this practice does not create an altar as associated with Catholicism or Eastern religions, rather an overall shrine encompassing the border of the gravesite. Where this distinctive funerary shrine is observed, it is well maintained and demonstrates an artistic sense of reverence.

The cemetery is in good condition. No formal record exists for interments and no survey has been conducted. The following names of interred individuals are among those graves that are marked. It can be ascertained that interments include those born prior to the Civil War, although it is not known if any of these individuals were enslaved. The cemetery also contains the graves of veterans of military service.

ELDER JOHN T. BROWN Born 1854, Died 1945 In God He Trusted

Additional Information: 3rd Pastor of Bethlehem 1911-1936. Born during slavery.

GORDON WHITE, SR. Born 1859, Died 1929

Additional Information: Born during slavery.

MARY SCOTT

Bethlehem Primitive Baptist Church Cemetery

Name of Property

Born Oct 4, 1870 Died Jan 19, 1887

MAMIE L. MORTON April 14, 1878 Jan. 26, 1926 At Rest (followed by a poem)

ELDER ROLAND L. PRESTON

Dec 12, 1936 Dec 27, 2012

Loving Pastor, Husband, Father, Grandfather

Additional Information: 7th Pastor of Bethlehem 1986-2012.

RODNEY PRESTON

1958-1981

Additional Information: Rev. Preston's Son.

SIERRA BERNICE TIBBS

Jan 20, 1997 Feb 7, 2006

Our Beloved Singing Angel

Additional Information: Rev. Preston nddaughter.

KATHLEEN L. GREENHOW
July 27, 1964 June 20, 2012
In Loving Memory, Wife, Mother, Daughter, Sister, Friend

Additional Information: Rev. Preston's Daughter

SEAN KENYATTA EPPS

OCT 24, 1976 Jan 28, 2009

23rd Psalm (reference only, the Psalm is not written out)

JACK DANGERFIELD

1916-1999

MARIEDA W. MILLS

1924-1994

Beloved Mother of James S. Wade, Jr.

RODERICK CARTER

1974-1990

Additional Information: He drowned in the Rappahannock River.

BERNARD STEWART

1904-1985

Uncle Buck

Stafford County, VA

County and State

Stafford County, VA

County and State

Bethlehem Primitive Baptist Church Cemetery

Name of Property

ALICE M. STEWART Dec 23, 1923 Apr 22, 2000 Forever in our Hearts

ROBENER EDWARDS 1908- 1952

HENRY M. EDWARDS, U.S. Army, WW II May 18, 1918 April 14, 1987 Additional Information: Veteran

LLOYD D. EDWARDS SP5 86 Engineering BTN, Korea April 12, 1930 Dec 28, 1959 Additional Information: Veteran

JOSEPH EDWARDS 'JON' Jan 1872 Dec 24, 1953

ADELINE EDWARDS Aug 17, 1882 Sept 4, 1963

LEROY GOLDEN Died June 30, 1947 Trust in God

JOSEPH J. EDWARDS 3 Feb 1924 29 Mar 1941

MARY L. WHITE Jul 8, 1929 Dec 1, 2014

LUCY BEELLE CONWAY Jan 27, 1925 Jan 27, 2007 A Loving Mother

MITCHEL CONWAY 9/26/1918 - 9/22/1968

R. ANNA WILLIAMS 1899 - 1969

EDDIE WILLIAMS 1921 – 1961 PORUMON

Bethlehem Primitive Baptist Church Cemetery

Name of Property

Stafford County, VA
County and State

JOSEPHINE WHITING LEWIS May 14, 1903 June 10, 1997 Mama, We Love You

SARAH E. HOWELL Dec 20, 1914 Oct 28, 2005 In God's Care

JOHN A. WHITE, SR. 1893 – 1975

HOWARD M. WHITE Enl. Aug 3, 1918, Disc. July 1, 1919 Born Jan 30, 1898 Died June 30, 1953 Additional Information: Veteran

MAMIE SIMMS 1898 – 1976

DAISY PRESTON 1906 – 1987

WILLIAM S. WHITE, SR. Pvt. U.S. Army WW I 1889 – 1977 Additional Information: Veteran

MARY WHITE July 4, 1904 Oct 4, 1994

BETTIE L. STEWART April 7, 1879 May 19, 1969 At Rest

WILLIAM WHITE, JR. PFC, U.S. ARMY, WW II Feb 17, 1923 Jan 18, 1965 Additional Information: Veteran

GORDON WHITE, JR. 1892 – 1964

LUCY WHITE 1892 – 1964 POKUMOO

Bethlehem Primitive Baptist Church Cemetery

Name of Property

Stafford County, VA
County and State

TAYTOR CONWAY

7-1-1955 TO 8-10-1955

Additional Information: The spelling of Taytor is as appears. A parent's joy and sorrow in little over a month. Son of Mitchel and Lucy Belle Conway.

MARGIE M. STREETS 1941 – 2002 Always in our Hearts

JAMES MCKENNY Nov 11, 1935 Oct 21, 1995

MAMIE MCKENNY THOMPSON 1907 – 1993

ASHTON B. MCKENNY No dates

ALLIE MCKENNY No dates

JAMES L. WHITE March 8, 1973 Feb 8, 1986 With God Now

Additional Information: Died in automobile accident. Grandson of James Louis White.

JAMES LOUIS WHITE Pvt. U.S. Army, WW II Mar 27, 1927 Oct 19, 2003 Our Beloved Big Daddy Additional Information: Veteran

Six (6) grave markers were unreadable due to faded writing.

Bethlehem Primitive Baptist Church, Contributing Building

Bethlehem Primitive Baptist Church was built in 1951. It was constructed in the style of a rural Gothic Revival church of the second half of the 19th century and first half of the 20th century. The simple design reflects economy of construction for a small African American congregation during the pre-Civil Rights era. The building consists of a one-story sanctuary with a steeply pitched roof. Each side has four bays. On each side three stained glass windows are distinguishing features especially in the absence of a belfry. The fourth bay is a simple double hung six-over-six wooden window that provides light to the interior nave. At the basement level,

Bethlehem Primitive Baptist Church Cemetery
Name of Property

Stafford County, VA
County and State

there are two modern double light sliding windows. The façade's gable end was originally frame construction with a wood porch. It was later enclosed in brick with brick steps leading directly into the sanctuary and having no narthex. This brick enclosure and steps more recently have been replaced by a more recent addition creating a foyer with side entrances. One side entrance accommodates the handicapped and elderly access by an elevator. The opposite side entrance contains stairs to either the sanctuary or the fellowship hall in the basement. Both of these side entrances are adorned with a gable dormer incorporated into a steeply pitched roof extension of the original sanctuary roof line. Atop each dormer is a cross.

The main church built in 1951 replaced an earlier 1870 frame church building. It is cinder block covered in stucco measuring 56' X 39' 6." A bronze metal plaque set in the exterior wall reads:

Bethlehem P. Baptist Church 1st Org. 1870 Rebuilt 1951 Elder H. B. Williams, Pastor

The six stained-glass windows were originally salvaged elements from a 1950 renovation of Fredericksburg Baptist Church on Princess Anne Street, City of Fredericksburg. They were purchased by Bethlehem and incorporated into the 1951 structure. The steeply pitched roof is covered in raised seam metal with a modern retal gutter. This metal roof replaced an earlier metal roof. Present are old snow guards possibly salvaged from the original roof. A square brick chimney penetrates the roof. A basement extending above grade accommodates the fellowship hall. When the sanctuary was built in 1951, there were no restroom facilities.

An addition was added on the rear gable end, replacing vo den steps that provided an exterior access to the pastor's office and choir loft. The addition, also built of cinder block covered in stucco to match the original sanctuary, has a low hip roof covered with asphalt shingles and an attic fan. The addition measures 22' 10 ½" X 45' 7" and is inset with an exterior bronze metal plaque:

Annex 1976 Elder Sulva Warner Pastor

The length of the addition being greater than the width of the main sanctuary creates an ell on both sides. Both ells accommodate exterior entrances to the extended basement, which contains restrooms, a vestibule, and a storage closet. The rear of the addition is three bays featuring six-over-six double hung windows. Underneath are two basement windows with double lights that slide horizontally. Above this addition, the original 1951 rear gable end is covered in asbestos siding.

The church front is a modern addition with a façade of brick, with a large center window of stained glass, and a steeply pitched gable roof covered in metal. The front gable above the brick is covered in raised seam metal mimicking the roof; however, the seams are angled, creating a

Bethlehem Primitive Baptist Church Cemetery

Name of Property

Stafford County, VA
County and State

decorative slanted "V" pattern. The bricks below are also decorative. Upon eleven courses of American bond above grade, sits a soldier course followed above by a single course recessed with five courses of American bond above it. This is repeated five times to a recessed course with seven courses of American bond above. Another final recessed course is adorned by a soldier course. On the right side of the brick façade in large white lettering is "Bethlehem Primitive Baptist Church." The addition, built in 2008, measures 48' 9 ½" X 14' 9" with a front concrete sidewalk.

The interior of the sanctuary has a low partially vaulted ceiling with suspended lighting. These are replacement fixtures. The floor is carpeted, probably covering the original wood floors. The oak pews are post-1951 and were padded later with upholstered material. The nave contains a center section for the choir and Baptismal pool. The left side has a small pastor's office and seating for deacons and choir. The right side has a choir room and stage area for musical instruments. The nave also contains an old "pastor's bench" with a matching chair. Both are from the original 1870 "old church." The foyer, sanctuary, and basement can be accessed by a modern interior elevator with three stops, making the building fully ADA accessible. The basement floor is concrete. Walls are covered in modern thin wood paneling painted white over cinderblock. The ceiling contains expected ductwork. Present is a full kitchen with cabinets, a furnace room, and storage closets. The hair floor area of the basement is set with tables and chairs for fellowship meals and church functions. Restroom facilities are located in the rear. In the basement are three wood primitive pews original to the 1870 church.

Along with the main sanctuary as built in 1951 were, well and pump house of the same construction date. The well is concrete curb lined with concrete top cover. The pump house nearby is a 6' 4" square cinder block one-bay structure air led white, with a low pitch roof covered in asphalt shingles. A plywood door provides access. The pump was later placed inside the well and the structure's current use is for storage. An electrical meter and panel are located on the exterior of the church. Outside are HVAC units, an oil tank for furnace heating, and a utility pole.

1870 Church Site, Contributing Site

In May of 2017, physical evidence of the location of the original Bethlehem Primitive Baptist Church was discovered. A professional archeologist, Brian Schools, conducted archaeological fieldwork with assistance from local historians Frank White and Norman Schools, who provided the background research and materials to guide the field survey. Prior to this investigation, no physical evidence of the original church site was known to remain. According to local historians and church members, and as represented in historic topographical maps, the original 1870 church building was located just to the east of the current church building. Archaeological field survey was confined to this vicinity with the direct objective to locate any physical evidence of the 1870 church building, as well as any contemporaneous features. During the survey one archaeological feature (Feature 1) was located, as well as a group of four unmarked burials. Methods of recovery and explanation are described below.

Bethlehem Primitive Baptist Church Cemetery Name of Property

Stafford County, VA County and State

Field Survey

The field survey began by visually inspecting the target area east of the current church for any visible signs of the 1870 church site on the landscape. The area immediately east of the current church building and parking lot was a low cut grass covered field that is currently maintained by the church, and provided excellent visibility for observing any physical evidence that existed on the landscape. Approximately 200' east of the current church building and 60' north of Chapel Green Road, four clear unmarked grave shaft depressions were observed within the vicinity of a single headstone belonging to Mamie L. Morton, 1878-1926. According to historian Frank White, there are other known unmarked graves in relation to the cemetery and church grounds. The four grave shafts that were observed during this effort within the target area were marked with flagging, and avoided during any further efforts to locate evidence of the 1870 church structure. No other physical evidence was initially observed on the landscape in the target area. A research plan to excavate judgmental shovel tests across the area had been initiated when Johnnie White, an 87-year-old church member, visited the site. He informed the field crew that he had helped tear down the original church and knew almost exactly where it had stood. He then stood at the spot and insisted that this was the location, where a single cobble could be seen just barely visible through the topsoil and grass cover. Careful troweling of the vicinity of the partially exposed cobble soon exposed brick and other stones, which was then assigned the name Feature 1 for recording purposes. Efforts to be the feature 1 are described below.

Feature 1

Located roughly 150' from the current church building and 60' from the north edge of Chapel

Green Road, Feature 1 was targeted for further investigation to define its limits vertically and horizontally on the landscape. A 4' x 4' area around Featur 1 was chosen for excavation in an effort to remove enough of the surrounding topsoil to expose what appeared to be an architectural feature lying just below the ground surface. Soils surrounding Feature 1 were carefully removed and trowel sorted for artifacts, with a total depth of 1 to 2 inches of soil removed across the surface. All soils were of the same consistency, labeled Stratum I. Stratum I is a topsoil layer of 10yr3/3 silty clay loam, with a slight mixture of 10yr6/6 silty clay. During excavation three brick fragments, two cut nails, and three window glass fragments were recovered. Upon completion of the removal of topsoil, Feature 1 appears to be an "L" shaped architectural footing for the corner of a building foundation, measuring roughly 3' long by 1' wide.

After soils had been removed and artifacts collected, the surface of Feature 1 was cleaned for a detailed recording that included measurements and observations of materials used during construction. Photos were taken and a detailed plan view was drawn. Two types of handmade brick are evident, as well as three types of stone including cobble, sandstone, and possible aquia stone. An indeterminate style of mortar was used to bond the different types of stone and brick, and is evident throughout portions of the feature. No builder's trench was observed adjacent to the feature, although soils are slightly more mixed with clay in the interior of the footing than to the exterior. Although the building materials appear to be of many types and dimensions, either whole, broken, or possibly salvaged, the dimensions of the footing are level and proportionate,

Bethlehem Primitive Baptist Church Cemetery

Stafford County, VA
County and State

Name of Property

indicating skilled labor during construction. A photo provided by historian Frank White depicts the 1870 church building, where a similar style and dimension of footing is depicted.

The similarities in the provided photo along with the contemporaneous artifacts recovered from Stratum I likely indicate that Feature 1 represents the southeast corner footing of the 1870 church building. Once the southeast corner of the building was established, projections were made on the estimated location of the other three corners, and in these areas small concentrations of brick and stone appear to exist just below the surface, indicating that more of the foundation footings likely remain archaeologically. While the wood frame structure appears to have been set atop brick and stone footings, it is possible that root cellars or other sub-floor components could exist within the building imprint, as well as related privies or wells outside the structure, when taking into account the preserved sub-surface integrity of the footing represented in Feature 1.



Bethlehem Primitive Baptist Church Cemetery

Name	of	Pro	pertv

Stafford County, VA
County and State

8. Statement of Significance **Applicable National Register Criteria** (Mark "x" in one or more boxes for the criteria qualifying the property for National Register listing.) A. Property is associated with events that have made a significant contribution to the Χ broad patterns of our history. B. Property is associated with the lives of persons significant in our past. C. Property embodies the distinctive characteristics of a type, period, or method of construction or represents the work of a master, or possesses high artistic values, or represents a significant and distinguishable entity whose components lack individual distinction. Χ D. Property has yielded, or is likely to yield, information important in prehistory or POKUMOO history. **Criteria Considerations** (Mark "x" in all the boxes that apply.) A. Owned by a religious institution or used for religious purposes B. Removed from its original location C. A birthplace or grave D. A cemetery E. A reconstructed building, object, or structure F. A commemorative property

G. Less than 50 years old or achieving significance within the past 50 years

Bethlehem Primitive Baptist Church Cemetery

Name of Property

Stafford County, VA County and State

Areas of Significance
(Enter categories from instructions.)
ETHNIC HERITAGE: African American
SOCIAL HISTORY
ARCHAEOLOGY – Historic – Non-Aboriginal
Period of Significance
1870-1967
~
Significant Dates
Significant Dates
1870
1951
1960
Significant Dates 1870 1951 1960 Significant Person (Complete only if Criterion B is marked above.)
Significant Person (Complete only if Criterion B is marked above.)
N/A
<u>N/A</u>
,
Cultural Affiliation
Cultural Affiliation
African American
A
Architect/Builder
Smith, Charles

Bethlehem Primitive Baptist Church Cemetery
Name of Property

Stafford County, VA
County and State

Statement of Significance Summary Paragraph (Provide a summary paragraph that includes level of significance, applicable criteria, justification for the period of significance, and any applicable criteria considerations.)

In 1870, Bethlehem Primitive Baptist Church and its cemetery were created under the auspices of the benevolent organization, the Union Branch of the True Vine. The organization itself was established shortly after the Civil War. The cemetery, along with the church, and the site of the old 1870 church are locally significant under Criterion A in the areas of Social History and Ethnic History: African American. The property is eligible under Criteria Consideration A due to its historical importance as related to the history and development of the local African American community after the Civil War and through the Reconstruction, Jim Crow, and Civil Rights eras. The property also is significant under Criterion D in the area of Archaeology – Historic – Non-Aboriginal because the 1870 church site has potential to yield information important to the understanding of the White Oak area's African American community, particularly during the Reconstruction era through the mid-20th century, and it has potential to contain a significant underrepresented dataset archeologically, that of a newly freed African American community. The cemetery meets Criteria Consideration D due to its age, its design features, and its association with historic events. The period of significance begins in 1870 with the establishment and construction of the first church building and the cemetery and continues to 1967, encompassing the construction of the new carrier in 1951 and ending with the traditional 50-year cutoff for properties where significant activities have continued into the more recent past. Former enslaved individuals who were assisted by the creedmen's Bureau founded the church. The original 1870 church building no longer stands, having been replaced by the present church building in 1951. This latter church building was the some of the organization of the Stafford County Branch of the NAACP and in 1960, meetings were keld with Civil Rights lawyers to integrate Stafford's all-white schools. These first meetings of their kind in the Fredericksburg area and the unsuccessful integration attempts led by student members of the Bethlehem congregation led to a U.S. court ruling resulting in school integration in the Fredericksburg area. Starting in 1870, Bethlehem Primitive Baptist Church Cemetery represents a turning point in social history whereby African Americans could now be buried in their own cemetery with funerals officiated by their own black pastor, and not by a white pastor as law had dictated prior to the Civil War.

Narrative Statement of Significance (Provide at least one paragraph for each area of significance.)

Bethlehem Primitive Baptist Church

Bethlehem Primitive Baptist Church is one of the earliest African American churches established in Stafford County, Virginia. The membership began to meet as early as 1868, comprised of free blacks and former slaves who separated themselves from White Oak Primitive Baptist Church in Stafford County, to organize a church of their own. The following statement is recorded in the February 1868 White Oak Primitive Baptist Church Minutes: "Resumed regular meetings, resolved to dismiss Colored members who desire separate organization." Again, in May 1868, White Oak Primitive Baptist Church Minutes: "The Colored members who desire separate

Bethlehem Primitive Baptist Church Cemetery

County and State

Stafford County, VA

Name of Property

organization should be dismissed from this church. Of this group, fifty-nine members moved to Alexandria and Washington City and chose Fielding Robinson as preacher. York Johnson was chosen as preacher for the twenty-seven members who constituted Bethlehem Church for Colored in Stafford County."

Rev. York Johnson, with the assistance of the Freedmen's Bureau, started a benevolent organization named "The Union Branch of the True Vine" and it is still in existence today. The Union Branch organization helped free blacks and former slaves to survive during those difficult times after the Civil War, by assisting them in their everyday livelihood and providing both adults and children the opportunity to learn how to read and write. The name York Johnson was listed by the Freedman's Bureau as a "prominent citizen" living in Stafford County.

In 1939, Elder Harry B. Williams became pastor of Bethlehem. Rev. Williams was an inspirational leader and motivator, in both civil and religious endeavors. Under Rev. Williams' leadership the congregation grew, the church got its first piano, and in 1951, a new modern church was built on the same property as the original church, which was torn down. In many African American Baptist churches, the pastor has the final say as to what will or will not take place in that facility. Bethlehem, under the guidance of Rev. Williams, also became active in the Stafford County Civil Rights and school desegregation movements, at a time when pastors of other Stafford County churches were hestalt to get their churches involved for fear of possible damage or destruction of their church or church property.

Bethlehem Primitive Baptist Church is associated with important events and themes of the African American Civil Rights Movement in the 20th Century as outlined in "Civil Rights in America, A Framework for Identifying Significant Sites."

The May 17, 1954, United States Supreme Court ruling, *Brown vs. Board of Education*, provided an opportunity for Rev. Williams and the members of Bethlehem to become involved in the Stafford County school desegregation and Civil Rights Movement. In 1956, the Stafford Branch of the National Association for the Advancement of Colored People (NAACP) began in Bethlehem with a Bethlehem member selected as its first president. Additionally, in 1956, a Bethlehem member graduating from Walker Grant High School in Fredericksburg, Virginia, applied to be a commuter student at the then Mary Washington College (now University of Mary Washington) in Fredericksburg. As the first African American to apply to attend Mary Washington College, she was turned down because of her race.

In April 1960, Rev. Williams gave permission for NAACP State of Virginia Legal Defense Team lawyers from the Richmond law firm of Tucker, Hill, and Marsh, to meet with Stafford County parents and students at Bethlehem to develop strategies to attempt the integration of Stafford County public schools. The NAACP lawyers met at least twice at Bethlehem with various parents and students to discuss legal ways to deal with the Virginia Pupil Placement Law. As a result, Federal Judge Oren R. Lewis of the U.S. District Court in Alexandria required the Stafford County School Board to adopt a three-step plan for integration.

Bethlehem Primitive Baptist Church Cemetery
Name of Property

Stafford County, VA
County and State

In August 1960, the high school student who led four other students up to Stafford High School in an unsuccessful attempt to integrate the school was a member of Bethlehem. Two years later when Stafford High School was integrated under pressure from the U.S. District Court, the first student who walked through the door was a female member of Bethlehem. When the African American students arrived at Stafford High School and were hesitant to get out of the vehicle and leave their seats, the young female student got up and the other students followed her. Because of the initial first steps to have their own congregation in 1868, and of the initial civil rights meetings at Bethlehem Church, by 1962, the church members' work meant that Stafford County began to comply with the integration of its public schools.

The contribution and importance of Bethlehem Baptist Church to the religious community of Stafford County and as an example of a Southern, rural African American church also are important. A small, rural African American church like Bethlehem would not have survived for 148 years by only opening its doors on Sunday morning. In order for a church to survive it must also have in addition to preaching of the gospel on Sunday, some type of community outreach or citizenship activities at various times during the rest of the week.

Bethlehem, founded immediately after the Civil War, not only functioned as a religious institution. It also was at times an educational, civic, benevolent, and quasi-political institution. The Union Branch School was organized to teach adults and children how to read and write, because of the fact that it had been against the law to teach slaves to read and write during slavery. Those who were unable to attend school during the week were often able to attend church school on Sundays. There they learned to coult and read the Bible or other religious material.

Church members, by acting as deacons, trustees, presidents, secretaries, treasurers and other positions of authority of various church organizations, learned how to conduct meetings, record minutes, and handle money among other things. They held various events to raise money and learned how to use money wisely. These opportunities were not available to them in the outside world. Also on Sunday, farmers, housemaids, sharecroppers, laborers, etc. during the week could heighten their self-esteem by dressing up in their "Sunday go-to-meeting clothes." Men could wear their one suit, Sunday shoes, a necktie, a hat, and women could wear their best dress, hat, shoes and gloves. There was nowhere else they could wear these clothes except to church on Sunday.

To supplement the pastor's meager income, various church members would give him hams, homemade canned goods, and other homemade goods throughout the year. The biggest Sunday of the year at Bethlehem was the first Sunday in September. That was homecoming Sunday. The churchyard would be packed. Relatives who had moved to various locations up north such as Washington D.C., Ohio, Maryland, Pennsylvania, etc., would drive or charter busses to attend. There would be revival services during the week and homecoming culminated with an all-day service on Sunday. Some people would take their annual vacation during that week and come down to stay with relatives. Then on Sunday, various families who had spent the majority of the day on Saturday cooking would bring their home cooked meals to the church. They would serve

Bethlehem Primitive Baptist Church Cemetery Name of Property

Stafford County, VA
County and State

their families and relatives from out of town on tables built outside in the yard during the break between the morning and evening services. Folks would have genuine reunions, meeting and greeting folks they had not seen since the previous first Sunday in September.

Actions taken by Bethlehem members over the years have broadened the culture of its members and the community. The Bethlehem Church family has given high school seniors scholarships and provided school supplies to secondary school students. They have worked in the homeless shelter serving meals, and donating financial aid, clothing, and food baskets to the needy throughout the years. Bethlehem Church members have organized various singing groups, performed religious plays at other churches in the area, out of state, and at local correctional institutions. These activities gave members a chance to develop singing and acting talents, perform before the public, and spread the Gospel.

Bethlehem has been a shelter "out of the storm" where members could go to be refreshed by a fiery uplifting sermon, which would allow them to shed the burdens of tribulations and trials of the previous week or month, build up their strength, hold their head high, and "keep on keeping on." Sometimes members met to discuss a problem they were having in the schools or community and how it could best be haded or resolved. It is no coincidence that the Civil Rights Movement of the early 1950s began in the African American church. The church was the only institution where the key to the building tayed in the hands of African Americans.

Bethlehem Primitive Baptist Church possesses nisteric integrity for its role in the Civil Rights Movement of the 1950s and 1960s. The church exhibits Criterion A, Social History: the history of efforts to promote the welfare of society; the history of society and the lifeways of its social groups.

Bethlehem Primitive Baptist Church Cemetery

Prior to the Civil War enslaved individuals were interred in cemeteries located on plantations. This identified an individual as a master's property in life and in death. Slave cemeteries were de-humanizing. Additionally, free blacks relegated to some remote section of a white cemetery or an isolated spot in the woods had no identity association with their own ethnic house of worship. In the post-Emancipation era, this changed in the area of Stafford County known as White Oak. Encouraged and assisted by the Freedmen's Bureau, 27 black members of White Oak Primitive Baptist Church sought to separate themselves from the white congregation. Through the creation by White Oak former slaves of a benevolent organization known as The Union Branch of the True Vine, a church was completed in 1870 for the newly organized congregation of Bethlehem Primitive Baptist Church. With a congregation and church edifice in place, a church cemetery would intrinsically follow to provide burials in the Christian tradition. The Union Branch of the True Vine provided assistance to families of the deceased with the funeral and burial arrangements.

During the antebellum years, White Oak Primitive Baptist Church was the only church in the White Oak area of Stafford County. This was a white church; however, blacks were allowed to

Bethlehem Primitive Baptist Church Cemetery Name of Property

Stafford County, VA
County and State

attend. Enslaved individuals from surrounding plantations would only this one choice to attend a service or had to cross the Rappahannock River into Fredericksburg to attend a service. Plantations that relied on and enslaved workforce in neighboring White Oak included Eastwood, Traveler's Rest, Sherwood Forrest, Little Falls, Hollywood, Chatham, Rumford, Ferry Farm, Chapel Green, Albion, and Snowden. Newly freed slaves desired their own house of worship and burial in a cemetery that represented their own collective identity rather than as property discarded by the master and hidden from sight behind the "big house." Charles Emery Stevens, the biographer of Anthony Burns, provides a description of African American burials on a plantation. Stevens obtained his information directly from interviewing Burns. Prior to his escape to Boston, Anthony Burns was an "exhorter" or unofficially ordained black preacher in Falmouth, near the White Oak area. Burns escaped from Falmouth but, upon his discovery in Boston, he was arrested, tried, and forcibly returned to Falmouth as required by the Fugitive Slave Act of 1950.¹

If a slave died during the week, no funeral was allowed to interrupt the daily toil of the plantation. The body...was deposited in the ground without ceremony or delay, and a few shovelfuls of earth were thrown in, while the bereaved kindred went about their toil as usual. But on the following Sabbath, the whole body of slaves, attended by the master or the overseer, assembled to 'sod the grave.' With prayers, exhortations, and much singing of typing...this final ceremony was completed. In death, as in life, the social distinctions of slavery are carefully maintained...the dead bodies of slaves never mingle their dust with that of the sovereign race. No monument, inscribed with the name of the deceased, ever marks the spot where he lies, as no legal sanction was ever given his name while he lived. A rough stone, gathered from the wayside, or a branch of cedar, look to die, is his only monument.²

To some plantations owners, their enslaved workforce was of no human value and a deceased slave was simply property to be disposed of as unwanted refuse. In a letter written in response to being excommunicated (for the sin of seeking his freedom by stealing himself from his master) from Falmouth Union Church by the white congregants, Anthony Burns wrote, "You have thrust me out of your church fellowship. So be it. You can do no more. You cannot exclude me from Heaven; you cannot hinder my daily fellowship with God." Prior to emancipation, the "social distinctions of slavery" were indeed carefully maintained. After emancipation, whites could not foil the desire by African Americans for their collective identity to be represented by their own sacred funerary rites associated with Christian belief in death, burial, and resurrection. Additionally, those African Americans who were former slaves could now embrace the prospect of having their funeral officiated by a black minister instead of a white minister. Before the Civil War, laws forbade blacks from being an ordained minister and blacks were to be ministered by a white pastor

_

¹ Earl Maltz, "The Trial of Anthony Burns (1854)." (2017, November 14). In *Encyclopedia Virginia*. Retrieved from http://www.Encyclopedia/Virginia.org/Burns Anthony The Trial of 1854.

² Anthony Burns, A History by Charles Emery Stevens (1856) as quoted in Norman Schools, Virginia Shade, An African American History of Falmouth, Virginia (Bloomington, Indiana: iUniverse, 2012).

Bethlehem Primitive Baptist Church Cemetery Name of Property

Stafford County, VA
County and State

The marked graves of Elder John Brown (1854-1945) and of Gordon White (1859-1929) in the Bethlehem Primitive Baptist Cemetery, indicate they were born before Emancipation. It is not known if they were born into slavery or were free blacks. The first minister of Bethlehem Primitive Baptist Church, Reverend York Johnson, was a former slave and is believed to be buried in the church cemetery. An April 29, 1885, Fredericksburg Star newspaper obituary states, "York Johnson, a respected old colored Baptist minister, died at the residence of Jane Taylor, in Stafford County, on the 25th instant, at the advanced age of 88 years. He was widely known and bore a good character. He was once the slave of Dr. Hugh Morson, and had his full confidence. For several years he was in a helpless condition, and was kindly cared for by Jane Taylor and other members of Bethlehem church, of which he was pastor." The traditional relationship between a black pastor and the congregation of a black church is one in which the pastor was considered pastor up until the day he resigned or died. Although Rev. York Johnson's obituary does not say where he was buried, it does state that he was living with a Bethlehem member, he was pastor of Bethlehem Church, and he was being taken care of by other Bethlehem members. Bethlehem was Rev. York Johnson's home church, the church that he started. If a pastor died in the vicinity of his home church, and he was pastor of that church, he would be buried in the church cemetery.

There are two known Bethlehem pastors buried at Bethlehem. In addition to Elder John Brown, there is Elder Roland Preston whose tomostore is dated December 12, 1936 – December 2012. Elder Preston was quite sick during his last couple of years at Bethlehem and would often preach sitting down. Sometimes he would drag himself out of the house just to come to church and preach. The last Sunday he appeared at Bethlehem, be fell in the study on his way to come out to preach. The rescue squad took him to the hospital; however, he never came home again. He was considered pastor of Bethlehem up until the day he died Die to the fact that two former pastors are buried in the Bethlehem church cemetery, there is a reasonable degree of certainty that Rev. York Johnson is also buried in the Bethlehem Church Cemetery.

Given the rural nature of the church, there was no registry of interments. It is believed that exslaves from King George County are also buried in the cemetery. Bethlehem Church is in close proximity to King George County and many residents of Stafford married those of King George and they all worshiped at Bethlehem. Some prominent King George names were Conway, White, Johnson, Brown, Taylor, and Walker. The majority of the Stafford/King George members of Bethlehem were kin.

The Bethlehem Primitive Baptist Church Cemetery possesses historic integrity representing Ethnic Heritage: the history of persons having a common ethnic or racial identity.

1870 Church Site

The 1870 church was the first Bethlehem Primitive Baptist Church. It was razed in 1953 after the congregation moved into the 1951 building. The old church building having served for 81 years, its vision originated in 1868, with 27 African American members of a white church who desired to establish their own independent church. This was a bold step as up until that time formal

Bethlehem Primitive Baptist Church Cemetery

Name of Property

3/>.

Stafford County, VA
County and State

social and cultural institutions were created by whites, run by whites, and could be dissolved by whites. The "social distinctions of slavery" included the church and these had been carefully maintained over decades. Coming so quickly on the heels of Emancipation, a new, independent, all-black church would have been a radical idea to many people in the South during the Reconstruction Era. Such a concept could originate out of a town, city, or wherever there was a large settlement of blacks living, but it was less likely for a black church to originate out of a back-country rural environment such as the White Oak area of Stafford County during the late 1860s.

Many whites in southern states facing new Reconstruction Era state constitutions saw the establishment of an all-black church as radical and they viewed such developments with skepticism, and even resentment. Some whites believed that freedom for blacks to congregate privately would breed rebellion against the prevailing social order and that the establishment of black churches was political rather than religiously motivated. An 1868 article in the *Richmond Times Dispatch* regarding an invitation of a Rev. T.H. Haynes to preach at Norfolk's Church Street Methodist Protestant Church included commentary calling it a disgrace how these "northern Methodist preachers should persist in their efforts to divide the Methodist Episcopal Church South and establish a political art egro Methodist church...under the pretense of a desire to spread the Gospel."

For African Americans, the development of their own churches could be a dangerous undertaking and they rightly feared a backlash against their congregations, as evidenced by accounts of violence and destruction prompted by terorist organizations like the Ku Klux Klan. Even in Washington DC, African American churches were not immune. In 1866, four black churches were destroyed by arson for no apparent reason of her than fear and hatred. Cases of such destruction by these groups occurred throughout the southern states. Such events illustrate the struggle of African Americans to create communities during the era of Reconstruction. Even more often than overt violence, however, black churches faced skepticism, criticism, and resentment from whites. In an 1869 article in the *Richmond Times-Dispatch*, the small city of Salem, Virginia, was described as one of the "prettiest little towns in the valley;" yet further into the article, the author noted Salem "has two negro churches which are frequently rendered nuisances to the town by keeping up meetings all night," which "disturbs the slumbers of the whole community."

The Daily Dispatch, (Richmond [Va.]), 26 May 1868. Chronicling America: Historic American Newspapers. Lib. of Congress. <a href="http://chroniclingamerica.loc.gov/lccn/sn84024738/1868-05-26/ed-1/seq

⁴ The Daily Dispatch, (Richmond [Va.]), 20 Jan. 1866. Chronicling America: Historic American Newspapers. Lib. of Congress. http://chroniclingamerica.loc.gov/lccn/sn84024738/1866-01-20/ed-1/seq-3/.

⁵ The Daily Dispatch, (Richmond [Va.]), 17 Aug. 1869. Chronicling America: Historic American Newspapers. Lib. of Congress. http://chroniclingamerica.loc.gov/lccn/sn84024738/1869-08-17/ed-1/seq-2/.

Bethlehem Primitive Baptist Church Cemetery

Stafford County, VA County and State

Name of Property

Consequently, the site of the 1870 Bethlehem Primitive Baptist Church, as a church and at times used as an African American school, relates to newly freed people assisted by the Freedmen's Bureau who desired their own place of worship and sense of identity. The church provided a refuge from the intense pressures of transitioning from servile social status to personal independence and personal freedom. These African Americans now faced the responsibility for providing for family, care of the sick, and death of departed love ones. This occurred in the aftermath of an area completely devastated by war, depleted of resources, and amidst the bitter resentment and feelings of a defeated society that once benefited from the subjection of a people now becoming new citizens of a new America. With a long road ahead toward an equal footing with whites, the church played an important first step role in the transition to and journey toward citizenship. It has been said that history is merely the barest outline of what actually took place. What man is and what he becomes is in part due to his heritage. Behind them were ancestors, families, and former lives. The 1870 church site tells the story of people, of their love, honor, faith, and suffering; of birth and death, of hunger, thirst, and cold, of loneliness and sorrow. It is an American story of hope. The site relates to the history of a region where its prologue was that of slavery and Civil War, its story that of Reconstruction and Jim Crow. It laid the foundation upon which a new church edifice would play a future prominent role in the Civil Rights Movement and integration. There are 10 known similar sites in Stafford County.

Archaeological Significance.

The 1870 Church site is locally significant under Criterion D in the area of Archaeology – Historic – Non-Aboriginal. In May 2017, a restrained archeological field survey was conducted resulting in locating the 1870 church through physical vidence. The discovery of the southeast corner (Feature 1) yielded two important facts. First, the six remains undisturbed and intact. Second, the diffusion of building material exhibits "make-do," an old African American saying when times were hard. Older members of the current congregation pleasantly experienced the recollection of their parents and the old folks expressing "make-do." Viewing the footing and seeing it composed of its assortment of materials utilized so that the African American community might have its own church brought back to them the memory of their heritage. Further, the composite of material suggests everyone pitched in including children with little stones gathered in a community endeavor. Considering the use of diffuse materials, the footing was astonishingly level, indicating a knowledge and expertise in the building trade in its construction. The integrity of the site has the potential to yield important information about human cultural history as required under Criterion D.

Context

The cultural context of the site of the 1870 church is in Ethnic Heritage: Black and in Social History. The site is associated with the region's history of newly freed African Americans and the Reconstruction Era. It also relates to what is currently known of the region's history of the Union Branch of the True Vine, organized following the Civil War with aid from the Freedmen's Bureau. There are no known similar sites in Stafford County.

Information Potential

Bethlehem Primitive Baptist Church Cemetery

Name of Property

Stafford County, VA
County and State

Information may be gained regarding the level of skilled workmanship possessed by a people formerly believed unable to create, build, or poses trades, without white supervision. Determining what level of workmanship and trades were obtained by African Americans while enduring slavery also may be discerned, as well as identifying the level of ingenuity in utilizing salvage materials and identifying "make do" and the determination to succeed with what one has.

The site is undisturbed and appears to be intact. The site has not been fully excavated. An Archeological Report, "Archeological Evidence of the 1870 era Bethlehem Primitive Baptist Church in Stafford County, Virginia," was completed in July 2017. The report noted that Feature 1, identified during field survey, seems to correlate temporally and geographically with being the southeast corner footing of the 1870 era Bethlehem Primitive Baptist Church. Identification of the location by first-hand accounts, historical photo evidence, and contemporaneous artifacts tie the feature strongly to the context, while the construction of the footing itself represents possible salvaged materials being utilized by builders who were nonetheless skilled in their craft. Intact sub-surface features and diagnostic artifacts, along with materials and workmanship that may relate to an underrepresented data set archaeologically, that of the newly freed African American community in Stafford County, indicate that the site has potential to contain significant new archeological data.

9. Major Bibliographical References

- **Bibliography** (Cite the books, articles, and other sources used in preparing this form.)
- Bethlehem Primitive Baptist Church Anniversary Program 1868-2016. September 4, 2016. Copy in possession of Frank White, Trustee.
- Conner, Albert Z. Jr. A History of Our Own: Stafford County, Virginia. Virginia Beach, Virginia: Donning Company Publishers, 2003.
- The Daily Dispatch. (Richmond [Va.]). Various dates. Chronicling America: Historic American Newspapers. Lib. of Congress.
- Fitzgerald, Ruth Coder. A Different Story, A Black History of Fredericksburg, Stafford, and Spotsylvania, Virginia. Morris Plains, New Jersey: Union Publishing House, 1979.
- Fredericksburg Star. York Johnson Obituary, April 29, 1885. Virginiana Room, Rappahannock Regional Library, Fredericksburg, Virginia.
- Guild, June Purcell, L.L.M. Black Laws of Virginia, A Summary Of The Legislative Acts Of Virginia Concerning Negroes From Earliest Times To The Present. Lovettsville, Virginia: Willow Bend Books, 1996.
- Kosch, J.R. History of White Oak Primitive Baptist Chu ch 1789-1989 (1989). Publisher unknown. Virginiana Room, Rappahannock Regional Library, Fredericksburg, Virginia.
- Maltz, Earl. "The Trial of Anthony Burns (1854)." (2017, November 14). In *Encyclopedia Virginia*. Retrieved from http://www.EncyclopediaVirginia.org/Burns_Anthony_The_Trial_of_1854.
- Schools, Brian. "Archeological Evidence of the 1870 era Bethlehem Primitive Baptist Church in Stafford County, Virginia." July 2017.
- Schools, Norman. *Virginia Shade, An African American History of Falmouth, Virginia*. Bloomington, Indiana: iUniverse, 2012.
- Stafford County Deed Book 03, page 414, Deed dated May 1 1886, Stafford Court House, Stafford, Virginia.
- Stafford County Deed Book 25, page 373, Deed dated April 11, 1928, Stafford Court House, Stafford, Virginia.

United States Department of the Interior National Park Service / National Register of Historic Places Registration Form NPS Form 10-900 OMB No. 1024-0018

Bethlehem Primitive Baptist Church Cemetery	Stafford County, VA
Name of Property	County and State
Stevens, Charles Emery. <i>Anthony Burns: A History</i> . Boston: John P. 1856.	Jewett and Company,
Virginia Freedmen's Bureau Record Group 393. National Archives,	Washington, D.C.
White, John. "A Brief History of the Union Branch of the True Vine Primitive Baptist Church Archives, White Oak, Virginia.	." No date. Bethlehem
Previous documentation on file (NPS):	
preliminary determination of individual listing (36 CFR 67) has	as been requested
previously listed in the National Register	
previously determined eligible by the National Register	
designated a National Historic Landmark	
recorded by Historic American Buildings Survey #	
recorded by Historic American Engineering Record #	
recorded by Historic America Dandscape Survey #	<u></u>
Duimany location of additional data	
Primary location of additional data: X State Historic Preservation Office Other State agency Federal agency Local government University	
X State Historic Preservation Office	
Other State agency Federal agency	
Local government	
University	
X Other	
Name of repository: <u>Department of Historic Resources</u> , Richi	mond, VA; Bethlehem
Primitive Baptist Church Office Files	
Historic Resources Survey Number (if assigned): <u>DHR No. 089</u>	0-0360
10. Geographical Data	
G 1	
Acreage of Property 2.136	
Use either the UTM system or latitude/longitude coordinates	
Latitude/Longitude Coordinates	
Datum if other than WGS84:	
(enter coordinates to 6 decimal places)	
1. Latitude: 38.294030 Longitude: -77.357300	

United States Department of the Interior
National Park Service / National Register of Historic Places Registration Form
NPS Form 10-900
OMB No. 1024-0018

Bethlehem Primitive Baptist Church Cemetery Stafford County, VA Name of Property County and State 2. Latitude: Longitude: 3. Latitude: Longitude: 4. Latitude: Longitude: Or **UTM References** Datum (indicated on USGS map): NAD 1983 NAD 1927 1. Zone: Easting: Northing: 2. Zone: Easting: Northing: 3. Zone: Northing: 4. Zone: Northing: Verbal Boundary Description (Describe in boundaries of the property.) The Bethlehem Primitive Baptist Church Cemete y occupies a triangular parcel containing 2.136 acres and is one-half mile from the intersect of White Oak Road (State Route 218) and Chapel Green Road (State Route 602) in Stafford County. Traveling on Rt. 602, the King George County line is one mile east of the church. The southern edge of the church parcel, recorded as Parcel Number 56 107 by Stafford County, is fronted by State Route 602. The eastern boundary abuts the James Garfield Brown Family Cemetery. The western and northern boundaries abut privately owned parcels which are densely wooded. The 2.136-acre Plat Reference is Deed Book Number 03, page 414 and Deed Book Number 25, page 373. Records are located at Stafford County Courthouse. The true and correct historic boundaries are shown on the attached Tax Parcel Map.

Boundary Justification (Explain why the boundaries were selected.)

The boundaries were selected based on legally recorded boundary lines historically associated with the church property since 1870 and encompass all known associated historic resources as well as the property's historic setting.

11. Form Prepared By

name/title: Frank White, Trustee, Norman Schools, Historian, and Brian Schools,

Archaeologist

organization: Bethlehem Primitive Baptist Church

street & number: 135 Chapel Green Rd.

United States Department of the Interior
National Park Service / National Register of Historic Places Registration Form
NPS Form 10-900

OMB No. 1024-0018

Bethlehem Primitive Baptist Church Cemetery

Name of Property

Stafford County, VA
County and State

city or town: Fredericksburg state: VA zip code: 22405

e-mail: fmwhit@cox.net telephone: 540-371-0366 date: 3 October 2017

Additional Documentation

Submit the following items with the completed form:

- Maps: A USGS map or equivalent (7.5 or 15 minute series) indicating the property's location.
- **Sketch map** for historic districts and properties having large acreage or numerous resources. Key all photographs to this map.
- Additional items: (Check with the SHPO, TPO, or FPO for any additional items.)

Photographs

Submit clear and descriptive photographs. The size of each image must be 1600x1200 pixels (minimum), 3000x2000 preferred, at 300 ppi (pixels per inch) or larger. Key all photographs to the sketch map. Each photograph must be numbered and that number must correspond to the photograph number on the photo log. For simplicity, the name of the photographer, photo date, etc. may be listed once on the photograph log and doesn't need to be labeled on every photograph.

Photo Log

Name of Property: Bethlehem Primitive Baptist Church Cemetery

City or Vicinity: Fredericksburg vicinity

County: Stafford County State: Virginia

Photographer: Frank White, Normal Schools, Brian Schools

Date Photographed:

Description of Photograph(s) and number, include description of view indicating direction of camera:

1 of 9. View of Bethlehem Primitive Baptist Church Cemetery showing historic grave markers, camera facing north/northwest.

United States Department of the Interior
National Park Service / National Register of Historic Places Registration Form
NPS Form 10-900
OMB No. 1024-0018

Bethlehem Primitive Baptist Church Cemetery

Name of Property

Stafford County, VA

County and State

- 2 of 9. View of Bethlehem Primitive Baptist Church Cemetery showing historic grave markers and more recent funerary adornments, camera facing west/northwest.
- 3 of 9. View of Bethlehem Primitive Baptist Church Cemetery showing a representative early twentieth century grave marker, camera facing northwest.
- 4 of 9. View of Bethlehem Primitive Baptist Church Cemetery showing partially sunken grave markers, camera facing north/northeast.
- 5 of 9. View of Bethlehem Primitive Baptist Church Cemetery showing detail of a handlettered grave marker, camera facing north.
- 6 of 9. View of Bethlehem Primitive Baptist Church Cemetery looking from cemetery toward rear of 1951 church sanctuary and 1976 rear annex, camera facing west/southwest.
- 7 of 9. View of 1870 church site, camera facing southwest.
- 8 of 9. View of Bethlehem Primitive Raptist Church showing 2008 front addition, camera facing northwest.

9 of 9. View of Bethlehem Primitive Baptist Church sanctuary, camera facing north.

Paperwork Reduction Act Statement: This information is being collected for applications to the National Register of Historic Places to nominate properties for listing or determine eligibility for listing, to list properties, and to amend existing listings. Response to this request is required to obtain a benefit in accordance with the National Historic Preservation Act, as amended (16 U.S.C.460 et seq.).

Estimated Burden Statement: Public reporting burden for this form is estimated to average 100 hours per response including time for reviewing instructions, gathering and maintaining data, and completing and reviewing the form. Direct comments regarding this burden estimate or any aspect of this form to the Office of Planning and Performance Management. U.S. Dept. of the Interior, 1849 C. Street, NW, Washington, DC.

Virginia Cultural Resource Information System

LOCATION MAP

Bethlehem Primitive Baptist Church

Cemetery

Stafford County, VA DHR No. 089-0360

Latitude/Longitude Coordinates

Latitude: 38.294030 Longitude: -77.357300



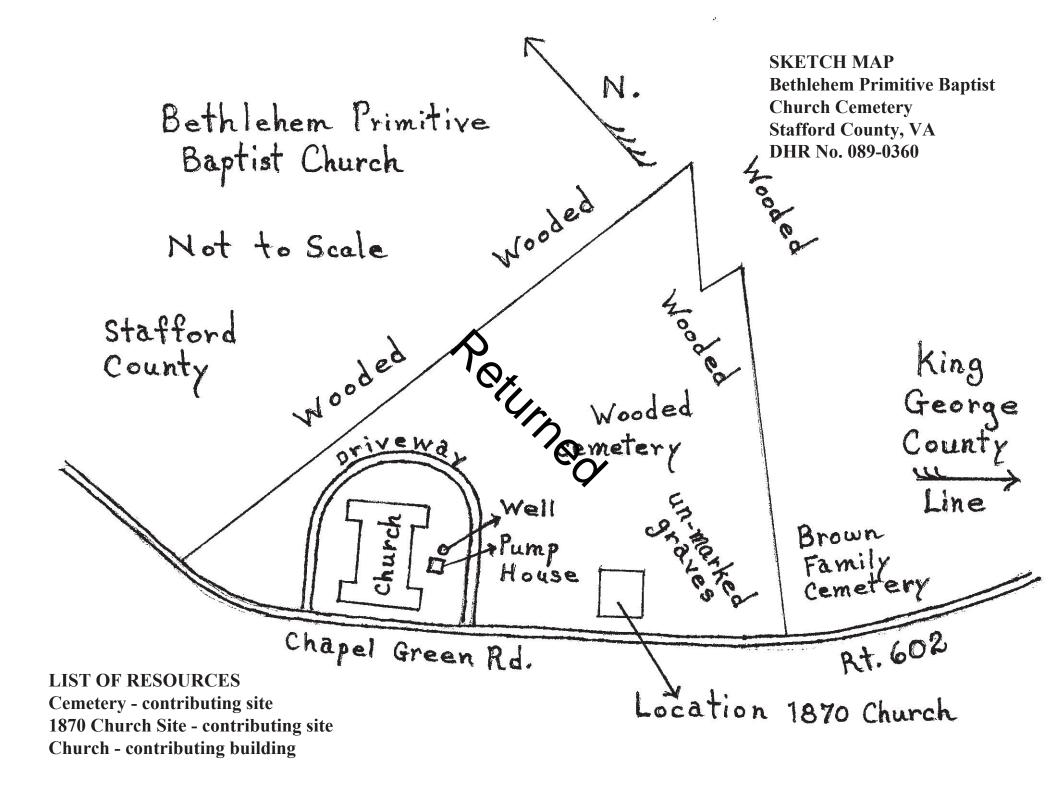


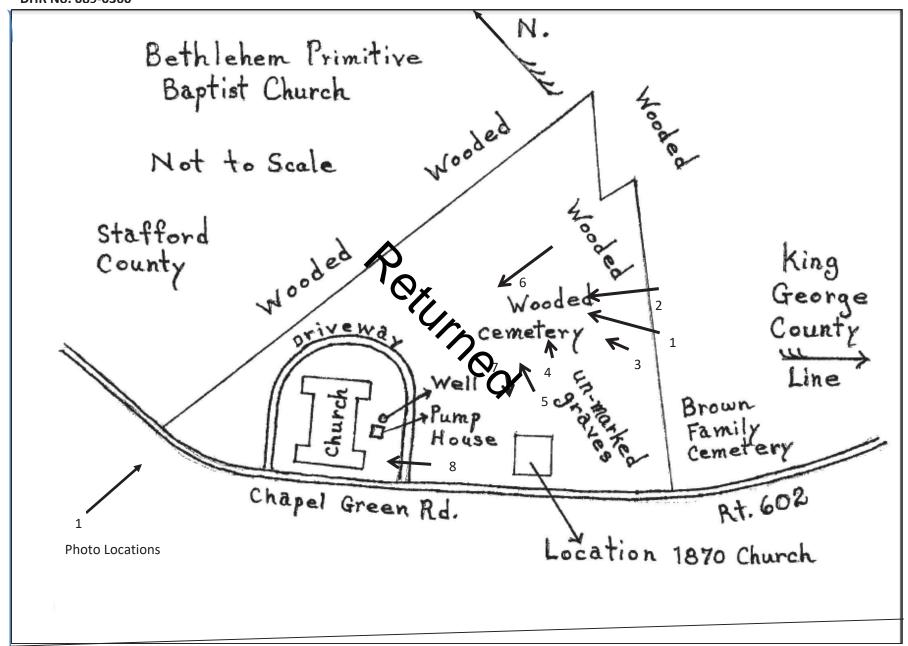
Feet

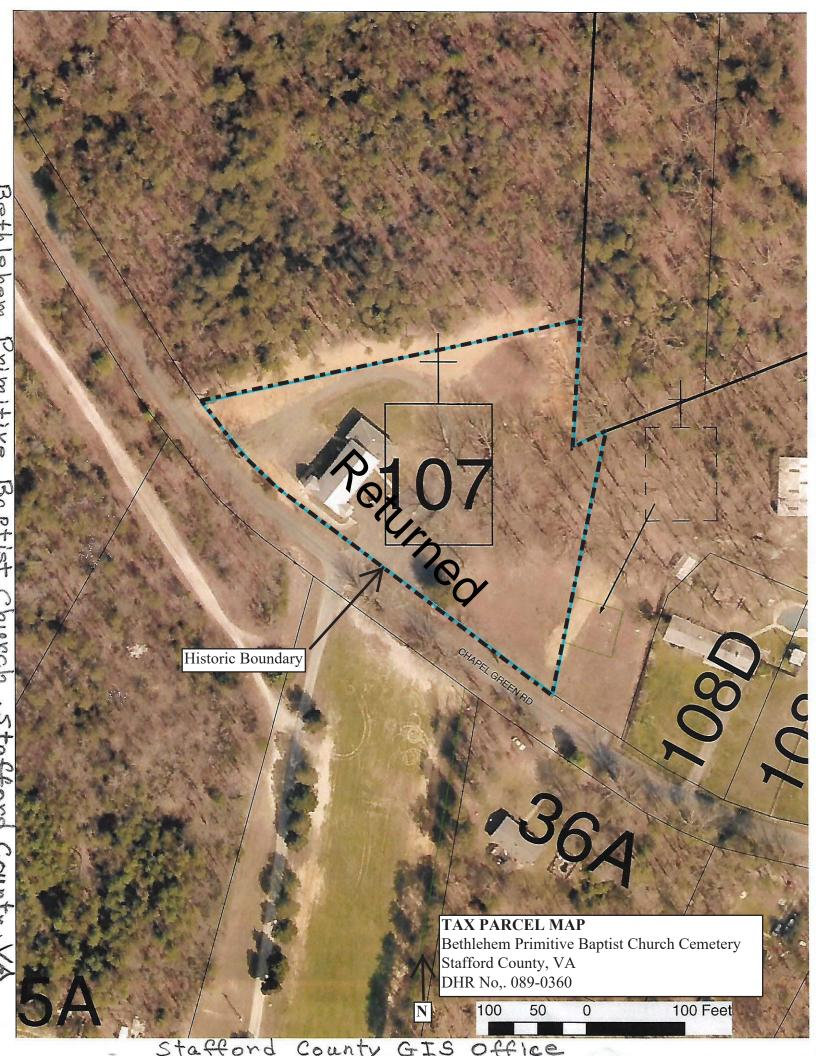
0 200 400 600 800 1:9,028 / 1"=752 Feet Title: Date: 1/24/2018

DISCLAIMER: Records of the Virginia Department of Historic Resources (DHR) have been gathered over many years from a variety of sources and the representation depicted is a cumulative view of field observations over time and may not reflect current ground conditions. The map is for general information purposes and is not intended for engineering, legal or other site-specific uses. Map may contain errors and is provided "as-is". More information is available in the DHR Archives located at DHR's Richmond office.

Notice if AE sites:Locations of archaeological sites may be sensitive the National Historic Preservation Act (NHPA), and the Archaeological Resources Protection Act (ARPA) and Code of Virginia §2.2-3705.7 (10). Release of precise locations may threaten archaeological sites and historic resources.







UNITED STATES DEPARTMENT OF THE INTERIOR NATIONAL PARK SERVICE

NATIONAL REGISTER OF HISTORIC PLACES EVALUATION/RETURN SHEET

Requested Action:	Nomination				
Property Name:	Bethlehem Primitive Baptist Church Cemetery				
Multiple Name:					
State & County:	VIRGINIA, Stafford				
Date Rece 2/1/201					
Reference number:	: SG100002206				
Nominator:	State				
Reason For Review	:				
Appea	1	PDIL		Text/Data Issue	
SHPO	Request	Landsca	ре	Photo	
Waiver		National		Map/Boundary	
Resubmission		Mobile R	desource	Period	
X Other		_TCP ·		Less than 50 years	
		CLG			
Accept	X R	Return Reject	3/19	/2018 Date	
Abstract/Summary Comments:					
Recommendation/ Criteria					
Reviewer Julie Ernstein Julie Archeologist Discipline Archeologist		Archeologist			
Telephone (202)3	54-2217		Date	3/19/16	
DOCUMENTATION	: see atta	ached comments : Yes	see attached S	SLR : No	

If a nomination is returned to the nomination authority, the nomination is no longer under consideration by the National Park Service.

United States Department of the Interior National Park Service National Register of Historic Places

Evaluation/Return Sheet

Property Name:

Bethlehem Primitive Baptist Church Cemetery

Property Location: Fredericksburg, Stafford Co., Virginia

Reference Number: SG 100002206

Date of Comments: 3/23/2018

Overview

The Bethlehem Primitive Baptist Church Cemetery, located in Stafford County, Virginia, consists of two contributing sites (i.e., the site of the original 1870 church and the associated historic cemetery) and one contributing building (i.e., the 1951 church). The site (more accurately identified as a district, more below) is nominated under significance criteria A & D in the areas of Ethnic Heritage: Black, Social History, and Archeology: Historic-Non-Aboriginal. The site (district) is significant at the local level of significance with a broad period of significance, spanning 1870 until the Civil Rights era of the 1960s.

The nomination is being returned for a number of substantive and technical errors, each of which is outlined below.

Substantive Matters

Integrity

In several places in the nomination the word "integrity" is used when what is actually being identified is "significance." This occurs twice in Section 7, p. 4, in Section 8, p. 20, and in Section 8, p. 22.

Given the preceding point, the authors suggest that the site of the 1870 Bethlehem Primitive Baptist Church likely possesses good (intact) subsurface integrity; however, there is no discussion of the seven aspects of integrity (i.e., location, design, setting, material, workmanship, feeling, and association) in relation to the district as a whole. Useful guidance for discussing integrity can be found on pp. 44-45 of National Register Bulletin 15: How to Apply the National Register Criteria for Evaluation. This document can be downloaded from our website at https://www.nps.gov/nr/publications/index.htm

Description of Archeological Survey

It is unclear from the discussion provided in Section 7, pp. 13-14 whether the archeological survey was a pedestrian survey (walk over with no digging) or whether shovel test pits (STPs) were dug. The first paragraph in the "Field Survey" section suggests there was a plan in place to place an unspecified number of STPs, but it is unclear once Mr. Johnnie White showed up and pointed out the location of the former 1871 church location, whether the subsurface examination United States Department of the Interior

NPS/NRHP

Evaluation/Draft NR Nomination Comment Sheet

Property Name: Bethlehem Primitive Baptist Church Cemetery

Property Location: Fredericksburg, Virginia

Reference Number: SG 100002206 Date of Comments: 03-23-18

was abandoned. Similarly, the phrase "restrained archeological survey," used on Section 8, p. 24 is not familiar to us. Do the authors perhaps mean a "limited archeological survey"?

Statement of Archeological Significance and Research Questions

The Archeological Significance discussion in Section 8, pp. 24-25 could use a little bolstering and elaboration. That is, how exactly will archeology speak to the level of skilled workmanship discussed at the top of the page? What artifacts will tie the feature to the historic context? Perhaps the best way to get at this is to identify three or four research questions that the archeology at this site could reasonably be expected to resolve. The point here is that for sites to be significant under Criterion D, it is not a matter of presence or absence of artifacts. Instead, things are eligible for listing under Criterion D because they possess information that is significant—that is, that tells us something we do not know through some other means. It is quite possible that the historic photos referenced in the last paragraph of the nomination pose interesting questions about the development of the Church that can only be resolved via archeology. If so, please elaborate on what those questions are and how archeological information might resolve them.

Technical Matters

Property Name

The nomination calls the property the "Bethlehem Primitive Baptist Church Cemetery;" however, it is more accurately the "Bethlehem Primitive Baptist Church and Cemetery" as it is not only the cemetery that is proposed for listing in the National Register.

The nomination identifies three contributing resources—two sites (i.e., the site of the 1870 church and the cemetery) and one building (i.e., the 1951 church). Given that it is more than just the cemetery, it should be identified as a District in Box 5 (Category of Property) and not a site. Also, is there a photograph available of the original 1870 church that could be included in the nomination?

Window Terminology

We are uncertain what "double light sliding windows" are (S. 7, p. 11). Might the authors mean 9/9 double-hung windows? If so, please substitute that term.

Archeological Clarifications

Without knowing the precise construction history of the new (1951) church, the fact that it was originally constructed without restroom facilities, as is noted in Section 7, p. 11, suggests that there were one or more privies in use on the site. (We are not suggesting they be dug, just noting that such a feature or possible features could be depressions that were encountered in the course of the archeological survey.)

United States Department of the Interior

NPS/NRHP

Evaluation/Draft NR Nomination Comment Sheet

Property Name: Bethlehem Primitive Baptist Church Cemetery

Property Location: Fredericksburg, Virginia

Reference Number: SG 100002206 Date of Comments: 03-23-18

The spelling of the words archeology/archaeology and archeologist/archaeologist needs to be standardized throughout the document. It is currently inconsistent.

The second sentence below the header "1870 Church Site, Contributing Site" in Section 7, p. 12 should insert a citation to the report generated as a result of the archeological survey. Thus, the second sentence should read: "A professional archeologist, Brian Schools, conducted archeological fieldwork with assistance from local historians Frank White and Norman Schools, who provided the background research and materials to guide the field survey (Schools 2017)."

Refining & Justifying the End Date for the Period of Significance

The context provided for the church's role in the civil rights movement would benefit from some additional specifics. For example, the discussion in Section 8, p. 18 should specify the dates on which the NAACP lawyers met with parents and students. Likewise, the attorneys' names should be specified, if known. Similarly, the names of the two high school students referenced at the top of Section 8, p. 19 should be identified. And finally, the latter of the two dates for these events should provide the end date for the district's period of significance and should be offered as the rationale for same in Section 8.

Editorial Items

There appear to be words missing from the following sentence at the top of Section 8, p. 19: "Enslaved individuals from surrounding plantations would only this one choice to attend a service or had to cross the Rappahannock River into Fredericksburg to attend a service." Perhaps instead of "would," it should read "...had only this one choice"?

The reference to the Fugitive Slave Act of 1950 on Section 8, p. 19 should read 1850.

The final sentence at the bottom of Section 8, p. 19 should end with a period.

Each time the nomination states that the site (of the 1870 church) "remains undisturbed" should be edited to read "remains largely undisturbed" if it has undergone subsurface excavation. Excavation is, of course, a form of disturbance. A global find-and-replace should do the trick.

Summary

Thank you for the opportunity to read about these properties important in the Commonwealth of Virginia's nineteenth- and twentieth-century history. Collectively, these properties tell an important story and, with a few corrections, the nomination will accurately reflect this.

Please do not hesitate to contact us if you have any questions regarding these comments. We can be reached by phone at 202.354.2218 (Patrick), 202.354.2217 (Julie) or email as follows: Patrick andrus@nps.gov and julie ernstein@nps.gov

United States Department of the Interior

NPS/NRHP

Evaluation/Draft NR Nomination Comment Sheet

Property Name: Bethlehem Primitive Baptist Church Cemetery

Property Location: Fredericksburg, Virginia

Reference Number: SG 100002206 Date of Comments: 03-23-18

Sincerely,

Patrick Andrus Historian, National Register of Historic Places

and

Julie H. Ernstein, Ph.D., RPA Supervisory Archeologist, National Register of Historic Places



COMMONWEALTH of VIRGINIA

Department of Historic Resources

Matt Strickler Secretary of Natural Resources

2801 Kensington Avenue, Richmond, Virginia 23221

MAY - 7 2018

WEGISTER OF HISTORIC PLACES

WITHOUGH PARK SERVICE

Tel: (804) 367-2323 Fax: (804) 367-2391 www.dhr.virginia.gov

May 4, 2018

Mr. Paul Loether
Chief, National Register of Historic Places and National Historic Landmarks Programs
National Park Service 2280
National Register of Historic Places
Mail Stop 7228
1849 C St., NW
Washington, D.C. 20240

Re: Bethlehem Primitive Baptist Church and Cemetery Historic District, Stafford County, Virginia, resubmission

Dear Mr. Loether:

The enclosed nomination, referenced above, is being re-submitted for inclusion in the National Register of Historic Places. The nomination was returned in March 2018 for substantial and technical reasons. As requested, the property name has been revised to include the church and cemetery and the words "historic district" to capture the entirety of resources within the historic boundaries more effectively. The nomination has been revised to correct the use of "integrity" and "significance" throughout the nomination. Other edits to correct terminology, such as window sash type and spelling of "archaeology," also have been made. Typographical errors found by NPS review staff have been corrected. Additional details about the persons involved with the property's activities during the Civil Rights movement have been provided when available. Justification for the property's period of significance also is revised.

NPS reviewers identified several substantive shortcomings regarding discussion of the limited archaeological investigation undertaken at the property. Due to the lack of any information beyond what was included in the original nomination, and the slim likelihood that any future investigations are forthcoming, we have removed Criterion D and Archaeology – Historic – Non-Aboriginal from the property's criteria and areas of significance. This is not to foreclose the property's potential for future investigations, but only to acknowledge that currently there are no plans for such to take place. The available information does have value and has been retained with slight revisions in the nomination.

This historic district includes property owned by 1 property owner. No letters of objection were received concerning this nomination.

Should you have any questions, please do not hesitate to contact me. My direct phone line is 804-482-6439.

Sincerely,

Lena Sweeten McDonald National/State Register Historian

Enclosures

Western Region Office 962 Kime Lane Salem, VA 24153 Tel: (540) 387-5443 Fax: (540) 387-5446 Northern Region Office 5357 Main Street PO Box 519 Stephens City, VA 22655 Tel: (540) 868-7029 Fax: (540) 868-7033 Eastern Region Office 2801 Kensington Avenue Richmond, VA 23221 Tel: (804) 367-2323 Fax: (804) 367-2391