

KENTUCKY HERITAGE COUNCIL STATE HISTORIC PRESERVATION OFFICE FRANKFORT, KENTUCKY 40601
Name_ Flemingsburg Historic District
Location West Main & Water St.
Photographer Terry Applegate
Date Taken December, 1984
Negative Location BTADD Maysville,Ky
View_ East

Photo <u># 1</u>



È	KENTUCKY HERITAGE COUNCIL STATE HISTORIC PRESERVATION OFFICE FRANKFORT, KENTUCKY 40601
Name	Flemingsburg Historic District
Locatio	on 165 West Main St.
	apher_ Terry Applegate
Date Ta	aken December. 1984
Negativ	ve LocationBTADD Mavsville, Ky.
	Southeast
Photo <u>#</u>	2



KENTUCKY HERITAGE COUNCIL STATE HISTORIC PRESERVATION OFFICE FRANKFORT, KENTUCKY 40601 Flemingsburg Historic District
Location 159 West Main St.
Photographer Terry Applegate
Date Taken Pecember, 1984
Negative LocationBTADD Wayeville Ky
ViewSo**th
Photo # 3





Name Flemingsburg Historic District Location 145,143 West Main St. Photographer Terry Applegate Date Taken December 1984 Negative Location BTADD Maysville Ky. View\_ Southeast

Photo #



KENTUCKY HERITAGE COUNCIL STATE HISTORIC PRESERVATION OFFICE FRANKFORT, KENTUCKY 40601
Name Flemingsburg Historic District
Location_144 West Main St.
Photographer Terry Applegate
Date Taken December 1984
Negative Location_BTADD Maysville, Ky.
View_ Northeast
Photo # 5
· ·





Name Flemingsburg Historic District Location 135,133 West Main St. Photographer Terry Applegate Date Taken \_\_\_\_\_ March, 1985 Negative Location\_BTADD Maysville, Ky. View Southeast



Ш	KENTUCKY HERITAGE COUNCIL STATE HISTORIC PRESERVATION OFFICE FRANKFORT, KENTUCKY 40601
Name	Flemingsburg Historic District
Locatio	n 130,128 West Main St.
	apher_Terry Applegate
_	ken December, 1984
	e Location_BTADD Maysville, Ky.
View	Northwest





Name Flemingsburg Historic District
Location 117 West Main St.
Photographer Terry Applegate
Date Taken March, 1985
Negative Location BTADD Maysville, Ky.
ViewSouthwest
Photo # 8



Name	KENTUCKY HERITAGE COUNCIL STATE HISTORIC PRESERVATION OFFICE FRANKFORT, KENTUCKY 40601 Flemingsburg Historic District
Locatio	n 122,120 West Main St.
Photogr	apher_ Terry Applegate
Date Ta	kenMarch 1985
Negativ	e LocationBTADD Maysville, Ky.
View	Northwest
Photo <u>#</u>	9



S	KENTUCKY HERITAGE COUNCIL TATE HISTORIC PRESERVATION OFFICE RANKFORT, KENTUCKY 40601
Name	Flemingsburg Historic District
Location	115 West Main St.
Photogra	pher Terry Applegate
Date Tak	Marrah 1095
	LocationBTADD Maysville Ky.
View S	Southeast

Photo <u># 10</u>



KENTUCKY HERITAGE COUNCIL STATE HISTORIC PRESERVATION OFFICE FRANKFORT, KENTUCKY 40601
Name Flemingsburg Historic District
Location <u>ll6 West Main St.</u> Terry Applegate
March 1985
Negative LocationBTADD Maysville Ky ViewNorth
 Photo <u># 11</u>



Kentucky Heritage Council State Historic Preservation Office FRANKFORT, KENTUCKY 40601NameFlemingsburg Historic District
Location 201 Court Sq.
Photographer Terry Applegate
Date Taken <u>March 1985</u>
Negative Location_BTADD Maysville KY. West View
Photo <u>#</u> 12



KENTUCKY HERITAGE COUNCIL STATE HISTORIC PRESERVATION OFFICE FRANKFORT, KENTUCKY 40601 Flemingsburg Historic District
Location 207 Court Sq.
Photographer Terry Applegate
Date Taken March 1985
Negative LocationBTADD Maysville Ky.
ViewNorth
Photo <u>#</u> 13



KENTUCKY HERITAGE COUNCIL STATE HISTORIC PRESERVATION OFFICE FRANKFORT, KENTUCKY 40601
Name Flemingsburg Historic District 211,217 Mt. Carmel Ave.
Terry Applegate Photographer Date Taken March 1985
Negative Location BTADD Maysville Ky.
View



S'	ENTUCKY HERITAGE COUNCIL TATE HISTORIC PRESERVATION OFFICE RANKFORT, KENTUCKY 40601
Name Fl	emingsburg Historic District
Location.	217 Mt. Carmel Ave.
Photograp	Torry Applegate
Date Take	March 1095
	Location BTADD Maysville Ky.
	borth



KENTUCKY HERITAGE COUNCIL STATE HISTORIC PRESERVATION OFFICE FRANKFORT, KENTUCKY 40601
Name Flemingsburg Historic District
Location 222,218,216 Mt. Carmel Ave. Terry Applegate Photographer Date Taken
Negative Location <u>BTADD Maysville Ky.</u> South View
Photo # 16



1.11

 Name
 Flemingsburg Historic District

 Location
 115,111 West Williams St.

 Photographer
 Terry Applegate

 Date Taken
 March 1985

 Negative Location
 BTADD Maysville Ky.

 ...
 Southwest

View



 Name
 Flemingsburg Historic District

 117 West Williams St.

 Location

 Photographer

 Terry Applegate

 Date Taken

 Negative Location

 BTADD Maysville Kentucky

 View

 South





Name Flemingsburg Historic District
Location 122 West Williams St.
Photographer Terry Applegate March 1985 Date Taken
Negative Location BTADD Maysville Ky. North

Photo # 19



KENTUCKY HERITAGE COUNCIL STATE HISTORIC PRESERVATION OFFICE FRANKFORT, KENTUCKY 40601 Flemingsburg Historic District
Name
Location 127,121 West Williams St.
Photographer Terry Applegate March 1985
Date Taken
Negative Location BTADD Maysville Ky.
ViewSoutheast
Let Transfer B. Deskinder
Photo # 20



KENTUCKY HERITAGE COUNCIL STATE HISTORIC PRESERVATION OFFICE FRANKFORT, KENTUCKY 40601
Name Flemingsburg Historic District Location 312,306,300 Mt. Carmel Ave.
Photographer Terry Applegate Date Taken March 1985
Negative Location <u>BTADD Maysville Ky.</u> View <u>North</u>
later and an it was not a main and

Photo <u># 21</u>



KENTUCKY HERITAGE COUNCIL STATE HISTORIC PRESERVATION OFFICE FRANKFORT, KENTUCKY 40601 Flemingsburg Historic District
Location 309 Mt. Carmel Ave.
Photographer Terry Applegate
Date Taken <u>March 1985</u>
Negative Location <u>BTADD Maysville Ky.</u> View <u>West</u>
Photo <u>#</u> 22



	the planet Level Parelies
Ш	KENTUCKY HERITAGE COUNCIL STATE HISTORIC PRESERVATION OFFICE FRANKFORT, KENTUCKY 40601
Name	Flemingsburg Historic District
	n 405,411 Mt. Carmel Ave.
Photogr Date Ta	apher_Terry Applegate kenMarch 1985
Negativ	e Location <u>BTADD Maysville Ky.</u>
View	North

1 1

. .

Photo <u># 23</u>



Ш	KENTUCKY HERITAGE COUNCIL STATE HISTORIC PRESERVATION OFFICE FRANKFORT, KENTUCKY 40601
Name	Flemingsburg Historic District
Locatio	n 421,425 Mt. Carmel Ave.
Photogr	apher Terry Applegate
Date Ta	Maracia 1005
Negativ	e Location_BTADD Maysville Ky.
View	North

## Photo <u>#</u> 24



KENTUCKY HERITAGE COUNCIL STATE HISTORIC PRESERVATION OFFICE FRANKFORT, KENTUCKY 40601
Name Flemingsburg Historic District Location 429,431 Mt. Carmel Ave.
Photographer <u>Terry Applegate</u> Date Taken March 1985

Negative Location\_BTADD Maysville Ky.

View Southwest

Photo # 25



KENTUCKY HERITAGE COUNCIL STATE HISTORIC PRESERVATION OFFICE FRANKFORT, KENTUCKY 40601 Flemingsburg Historic District
Location 101 Court Sq. Photographer Terry Applegate
Date Taken March 1985
Negative Location_BTADD Maysville Ky ViewNorth
Photo <u>#</u> 26
Photo # 20



KENTUCKY HERITAGE COUNCIL STATE HISTORIC PRESERVATION OFFICE FRANKFORT, KENTUCKY 40601 Flemingsburg Historic District
Location 107 East Main St.
Photographer Terry Applegate
Date Taken March 1985
Negative LocationBTADD Maysville Ky.
View_ North east
Photo # 27



1		$\sim$	
4	-		7

Name

KENTUCKY HERITAGE COUNCIL STATE HISTORIC PRESERVATION OFFICE FRANKFORT, KENTUCKY 40601

Flemingsburg Historic District

Location 111,115,119 East Main St.

Photographer Terry Applegate

Date Taken Marhc 1985

Negative Location\_\_\_\_BTADD Maysville Ky.

View Northeast

Photo # 28



	STATE HISTORIC PRESERVATION OFFICE FRANKFORT, KENTUCKY 40601
Name	Flemingsburg Historic District
Locatio	on 114,120 East Main St.
Photogr	apher Terry Applegate
Date Ta	aken <u>March 1985</u>
Negativ	ve Location BTADD Maysville KY.
Tion	Southeast



KENTUCKY HERITAGE COUNCIL STATE HISTORIC PRESERVATION OFFICE FRANKFORT, KENTUCKY 40601 Flemingsburg Historic District
Location 140 East Main St.
Photographer_Terry Applegate
Date Taken March 1985
Negative Location BTADD Maysville KY.
ViewSoutheast
Photo <u>#</u> 30



KENTUCKY HERITAGE COUNCIL STATE HISTORIC PRESERVATION OFFICE FRANKFORT, KENTUCKY 40601 Flemingsburg Historic District
Location 131,135,129,125 East Main St.
PhotographerTerry Applegate
Date Taken March 1985
Negative LocationBTADD Maysville KY.
ViewNorthwest
Photo # 31



KENTUCKY HERITAGE COUNCIL STATE HISTORIC PRESERVATION OFFICE FRANKFORT, KENTUCKY 40601Name
Location 125 East Main St.
Photographer Terry Applegate
Date Taken March 1985
Negative Location_BTADD Maysville KY.
ViewSouthwest
Photo <u># 32</u>



KENTUCKY HERITAGE COUNCIL STATE HISTORIC PRESERVATION OFFICE FRANKFORT, KENTUCKY 40601 Flemingsburg Historic District
Location 205 East Main St.
Photographer Terry Applegate
Date Taken March 1985
Negative Location_BTADD Maysville Ky.
ViewNorth
Photo # 33



Name Flemingsburg Historic District
Location 214 Foxspring Ave.
PhotographerMarch 1985 Date Taken
Negative Location BTADD Maysville KY.
ViewSoutheast
Photo <u># 34</u>



KENTUCKY HERITAGE COUNCIL STATE HISTORIC PRESERVATION OFFICE FRANKFORT, KENTUCKY 40601 Flemingsburg Historic District
Location 220.224 Foxspring Ave.
Photographer Terry Applegate
Date Taken Marhc 1985
Negative Location BTADD Maysville KY.
ViewNortheast
Photo <u># 35</u>



Ê	KENTUCKY HERITAGE COUNCIL STATE HISTORIC PRESERVATION OFFICE FRANKFORT, KENTUCKY 40601
Name	Flemingsburg Historic District
Locatio	n 225,221,217.213 Foxapring Ave.
Photogr	apher Terry Applegate
Date Ta	kenMarch 1985
Negativ View	e Location_BTADD Maysville KY. Southwest
	·
Photo #_	36



倒	KENTUCKY HERITAGE COUNCIL STATE HISTORIC PRESERVATION OFFICE FRANKFORT, KENTUCKY 40601
Name	Flemingsburg Historic District
Locatio	n 228,302,306,310 Foxspring Ave.
Photogr	apherTerry Applegate
Date Ta	ken March 1985
Negativ	e Location_BTADD Maysville KY.
	Northeast
6.000	
Photo #	37



## 307 211 315 Encorings Street

Ê	KENTUCKY HERITAGE COUNCIL STATE HISTORIC PRESERVATION OFFICE FRANKFORT, KENTUCKY 40601
Name	Flemingsburg Historic District
Locatio	n 307,311,315 Foxspring Ave.
Photogra	apher Terry Applegate
Date Tal	ken March 1985
Negativ	e Location_BTADD Maysville KY.
View_	North
Photo #_	38



1			
L	_	`	1

KENTUCKY HERITAGE COUNCIL STATE HISTORIC PRESERVATION OFFICE FRANKFORT, KENTUCKY 40601

Name Flemingsburg Historic District

Location 131 East Elm St.

Photographer <u>Terry Applegate</u> March 1985

Date Taken\_

Negative Location BTADD Maysville KY.

View North



KENTUCKY HERITAGE COU STATE HISTORIC PRESERVA	ATION OFFICE
Name Flemingsburg Histo	pric District
Location 207 East Main S	t.
Photographer Terry Appl	egate
Date Taken March 1985	
Negative Location BTADD M	aysville KY.
ViewNorth East	
Photo # 40	



KENTUCKY HERITAGE COUNCIL STATE HISTORIC PRESERVATION OFFICE FRANKFORT, KENTUCKY 40601
Name Flemingsburg Historic District
Location 126 East Main St.
Photographer Terry Applegate
Date Taken March 1985
Negative Location BTADD Maysville KY.
View Southwest
Photo # 41



KENTUCKY HERITAGE COUNCIL STATE HISTORIC PRESERVATION OFFICE FRANKFORT, KENTUCKY 40601
Name Flemingsburg Historic District
Location 122,120 Foxspring Ave.
Photographer 'Terry Applegate
Date Taken March 1985
Negative Location BTADD Maysville KY.
ViewSouth
Photo #



KENTUCKY HERITAGE COUNCIL STATE HISTORIC PRESERVATION OFFICE FRANKFORT, KENTUCKY 40601
NameFlemingsburg Historic District
Location 121,105 Foxspring Ave.
Photographer Terry Applegate
Date Taken March 1985
Negative Location_BTADD Maysville Ky.
View_Southwest



KENTUCKY HERITAGE COUNCIL STATE HISTORIC PRESERVATION OFFICE FRANKFORT. KENTUCKY 40601 Flemingsburg Historic District	nghw.ay)
Location110,112 Dudley Alley	
PhotographerTerry Applegate	
Date Taken March 1985	
Negative Location_BTADD Maysville KY.	
ViewNortheast	
Photo #	



企	KENTUCKY HERITAGE COUNCIL STATE HISTORIC PRESERVATION OFFICE FRANKFORT, KENTUCKY 40601
Name	Flemingsburg Historic District
	on <u>East Water St.</u> grapher <u>Terry Applegate</u> aken <u>March 1985</u>
	ve Location BTADD Maysville KY. Northeast



KENTUCKY HERITAGE COUNCIL STATE HISTORIC PRESERVATION OFFICE FRANKFORT, KENTUCKY 40601 Flemingsburg Historic District
Location 149,151 East Water ST.
PhotographerTerry Applegate
Date Taken March 1985
Negative LocationBTADD Maysville KY.
ViewEast
Photo <u>#</u> 46



KENTUCKY HERITAGE COUNCIL STATE HISTORIC PRESERVATION OFFICE FRANKFORT, KENTUCKY 40601 Flemingsburg Historic District	
Location East Water Street	
Photographer Terry Applegate	
Date Taken March 1985	
Negative LocationBTADD Maysville KY.	
View North	

Photo <u># 47</u>



KENTUCKY HERITAGE COUNCIL STATE HISTORIC PRESERVATION OFFICE FRANKFORT, KENTUCKY 40601
Name Flemingsburg Historic District
Location 150 East Water St.
Photographer Terry Applegate
Date Taken March 1985
Negative LocationBTADD Maysville KY.
ViewSouth
Photo <u># 48</u>



KENTUCKY HERITAGE COUNCIL STATE HISTORIC PRESERVATION OFFICE FRANKFORT, KENTUCKY 40601 Flemingsburg Historic District
133 East Water St.
Photographer Terry Applegate
Date Taken March 1985
Negative Location <u>BTADD Maysville KY.</u> ViewNorth
Photo <u>#</u> 49



KENTUCKY HERITAGE COUNCIL STATE HISTORIC PRESERVATION OFFICE FRANKFORT, KENTUCKY 40601
Name Flemingsburg Historic District
Location 142 East Water St.
Photographer <u>Terry Applegate</u> Date Taken <u>March 1985</u>
Negative Location BTADD Maysville KY.
ViewSouthwest
Photo <u># 50</u>





 Name\_Flemingsburg\_Historic\_District

 Location\_\_\_\_\_\_134,132
 East Water St.

 Photographer\_\_\_\_\_\_Terry Applegate

 Date Taken\_\_\_\_\_\_

 March 1985

 Negative Location\_\_\_\_\_\_BTADD Maysville KY.

 View\_\_\_\_\_\_\_



	KENTUCKY HERITAGE COUNCIL STATE HISTORIC PRESERVATION OFFICE FRANKFORT, KENTUCKY 40601
ш	FRANKFORT, KENTUCKY 40601

Name Flemingsburg Historic District
Location 131 East Water St.
Photographer Terry Applegate
Date TakenMarhc 1985
Negative Location BTADD Maysville KY.
ViewNorth

Photo <u>#</u>52





 Name\_\_\_\_\_\_Flemingsburg Historic\_District

 Location\_\_\_\_\_\_\_124,122,120 East Water St.

 Photographer\_\_\_\_\_\_Terry Applegate

 Date Taken\_\_\_\_\_\_March 1985

 Negative Location\_\_\_\_\_BTADD Maysville Ky.

 View\_\_\_\_\_\_Southwest

-53 Photo #



KENTUCKY HERITAGE COUNCIL STATE HISTORIC PRESERVATION OFFICE FRANKFORT, KENTUCKY 40601
Name Flemingsburg Historic District
Location 121 - 101 East water St.
Photographer Terry Applegate
Date Taken March 1985
Negative Location_BTADD Maysville KY.
ViewNorthwest
Photo #54





Name\_\_\_\_\_Flemingsburg Historic District Location\_\_\_\_\_\_100 - 112 East Water St. Photographer\_\_\_\_Terry Applegate Date Taken\_\_\_\_\_\_March 1985 Negative Location\_\_\_BTADD Maysville KY. View\_\_\_West

Photo # 55



KENTUCKY HERITAGE COUNCIL STATE HISTORIC PRESERVATION OFFICE FRANKFORT, KENTUCKY 40601	
--	--

 Name
 Flemingsburg Historic District

 Location
 101 -116 North Main Cross St.

 Photographer
 Terry Applegate

 Date Taken
 March 1985

 Negative Location
 BTADD Maysville KY.

 View
 Northeast





 Name\_\_\_\_\_\_Flemingsburg Historic District

 Location\_\_\_\_\_\_115 - 123 North Main Cross St.

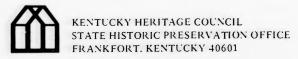
 Photographer\_\_\_\_\_Terry Applegate

 Date Taken\_\_\_\_\_March 1985

 Negative Location\_\_\_\_BTADD Maysville KY.

 View\_\_\_\_\_Northwest





Name <u>Flemingsburg Historic District</u> Location <u>Courthouse-Court Sq.</u> Photographer <u>Terry Applegate</u> Date Taken <u>March 1985</u> Negative Location <u>BTADD Maysville KY.</u> View North

.



KENTUCKY HERITAGE COUNCIL STATE HISTORIC PRESERVATION OFFICE FRANKFORT, KENTUCKY 40601

 Name\_\_\_\_\_\_Flemingsburg\_Historic\_Distict

 Location\_\_\_\_\_\_127,129

 Location\_\_\_\_\_\_\_Terry\_Applegate

 Photographer\_\_\_\_\_\_Terry\_Applegate

 Date Taken\_\_\_\_\_\_March 1985

 Negative Location\_\_\_\_BTADD Maysville KY.

 View\_\_\_\_\_\_Northwest



ST	NTUCKY HERITAGE COUNCIL ATE HISTORIC PRESERVATION OFFICE ANKFORT. KENTUCKY 40601
Name <u>F</u>	lemingsburg Historic District 108 Court Sq.
Photograph	nerTerry Applegate
Date Taken	
Negative L ViewS	Location BTADD Maysville KY.

Photo #\_\_\_\_

60



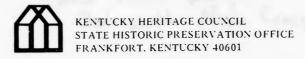


Name\_\_\_\_Flemingsburg Historic District Location\_\_\_\_103 - 111 North Main Cross St.\_\_\_\_ Photographer\_\_\_\_\_Terry Applegate Date Taken\_\_\_\_\_March 1985

Negative Location BTADD Maysville Ky.

View Northwest





Name_Flemingsburg Historic District
Location 103 -119 West Water St.
Photographer Terry Applegate
Date Taken March 1985
Negative LocationBTADD Maysville KY.
View_West

Photo #\_\_\_\_62



KENTUCKY HERITAGE COUNCIL STATE HISTORIC PRESERVATION OFFICE FRANKFORT, KENTUCKY 40601
Name Flemingsburg Historic District Location 106,110,114,120 West Water St.
Photographer Terry Applegate
Date Taken March 1985
Negative LocationBTADD Maysville KY
View

Photo #\_\_\_\_\_63



KENTUCKY HERITAGE COUNCIL STATE HISTORIC PRESERVATION OFFICE FRANKFORT, KENTUCKY 40601
Name Flemingsburg Historic District
Location 134,128,126,124 West Water St.
Photographer Terry Applegate
Date Taken March 1985
Negative Location BTADD Maysville KY.
View Southeast

Photo #\_\_\_\_64





Name	Flemingsburg Historic District
Location_	133,129,127,121 West Water St.
Photograph	nerTerry Applegate
Date Taker	March 1985
	ocation_BTADD Maysville KY
View Sou	
Photo #	65



Photo #

66





KENTUCKY HERITAGE COUNCIL STATE HISTORIC PRESERVATION OFFICE FRANKFORT, KENTUCKY 40601

Name Flemingsburg Historic District

Location 147 West Water St

Photographer<u>Terry Applegate</u> March 1985 Date Taken

Negative Location BTADD Maysville KY.

View Southwest



ST	NTUCKY HERITAGE COUNCIL ATE HISTORIC PRESERVATION OFFICE ANKFORT, KENTUCKY 40601
Name Fle	<u>mingsburg Historic District</u>
Location	153 West Water St.

Photographer Terry Applegate Date Taken March 1985

Negative Location BTADD Maysville KY.

View Southwest





KENTUCKY HERITAGE COUNCIL STATE HISTORIC PRESERVATION OFFICE FRANKFORT, KENTUCKY 40601

Name <u>Flemingsburg Historic</u> Location 150 West Water St.	District
PhotographerTerry Applegate	
Date Taken March 1985	
Negative Location_BTADD Maysville View_North	KY.



Ш	KENTUCKY HERITAGE COUNCIL STATE HISTORIC PRESERVATION OFFICE FRANKFORT, KENTUCKY 40601
Name	Flemingsburg Historic District
Locatio	n 166,160 West Water St.

Photographer Terry Applegate

Date Taken March 1985

Negative Location\_\_\_BTADD Maysville KY.

View Southeast



KENTUCKY HERITAGE COUNCIL STATE HISTORIC PRESERVATION OFFICE FRANKFORT, KENTUCKY 40601 Flemingsburg Historic District
Location 165,163,161,157 West Water St. Photographer Terry Applegate
Date Taken March 1985
Negative Location_BTADD Maysville KY. View



Ê	KENTUCKY HERITAGE COUNCIL STATE HISTORIC PRESERVATION OFFICE FRANKFORT, KENTUCKY 40601
	Flemingsburg Historic District 202 West Water St.
Locatio	n
Photogr	apherTerry Applegate
	ken <u>March 1985</u>
Negativ	e Location_BTADD Maysville KY.
View	Northwest

Photo <u># 72</u>

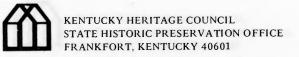




KENTUCKY HERITAGE COUNCIL STATE HISTORIC PRESERVATION OFFICE FRANKFORT, KENTUCKY 40601

Name Flemingsburg Historic District Location 115 - 107 South Main Cross & 10 Terry Applegate Photographer Date Taken \_\_\_\_ March 1985 Negative Location BTADD Maysville KY. View Northeast 73 Photo #





Name Flemingsburg Historic District Location 123 South Main Cross Photographer Terry Applegate Date Taken March 1985 Negative Location BTADD Maysville Ky. View East





KENTUCKY HERITAGE COUNCIL STATE HISTORIC PRESERVATION OFFICE FRANKFORT, KENTUCKY 40601

Name Flemingsburg Historic District Location 116-110 South Main Cross & 107,103Wa Photographer Terry Applegate Date Taken March 1985 Negative Location BTADD Maysville KY. View North 75 Photo #



-		2	
f	4	$\mathbf{r}$	
L			

KENTUCKY HERITAGE COUNCIL STATE HISTORIC PRESERVATION OFFICE FRANKFORT, KENTUCKY 40601

Name\_\_\_\_Flemingsburg Historic District

Location Depot- Electric Ave.

Photographer Terry Applegate

Date Taken <u>March 1985</u>

Negative Location\_BTADD Maysville KY.

View Northwest



KENTUCKY HERITAGE COUNCIL STATE HISTORIC PRESERVATION OFFICE FRANKFORT. KENTUCKY 40601
Name Flemingsburg Historic District
Location 210 South Main Cross
Photographer Terry Applegate
Date Taken March 1985
Negative Location_ BTADD Maysville KY.
View Northwest
Photo # 77



Ê	KENTUCKY HERITAGE COUNCIL STATE HISTORIC PRESERVATION OFFICE FRANKFORT, KENTUCKY 40601
Name	Flemingsburg Historic District
Location	320 South Main Cross
Photogra Date Tal	apher <u>Terry Applegate</u> March 1985
Negative View	e Location <u>BTADD Maysville KY.</u> North
Photo #_	78



KENTUCKY HERITAGE COUNCIL STATE HISTORIC PRESERVATION OFFICE FRANKFORT, KENTUCKY 40601
Name Flemingsburg Historic District
Location <u>111 Pumphrey AVE.</u> Photographer <u>Terry Applegate</u> Date Taken <u>March 1985</u>
Negative Location BTADD Maysville KY.
View South
Photo #79



KENTUCKY HERITAGE COUNCIL STATE HISTORIC PRESERVATION OFFICE FRANKFORT, KENTUCKY 40601
Name Flemingsburg Historic District
Location 119,115 Pumphrey Ave.
Photographer Terry Applegate
Date Taken March 1985
Negative Location BTADD Maysville KY.
View_South
Photo #80



KENTUCKY HERITAGE COUNCIL STATE HISTORIC PRESERVATION OFFICE FRANKFORT, KENTUCKY 40601Name
Location 320,308 South Main Cross & Ky. Utilities
Photographer Terry Applegate Date Taken March 1985
Negative Location <u>BTADD Maysville KY.</u> View <u>North</u>
Photo <u># 81</u>



Name KENTUCKY HERITAGE COUNCIL STATE HISTORIC PRESERVATION OFFICE FRANKFORT, KENTUCKY 40601 Flemingsburg Historic District	
Location 406 South Main Cross & 101 Mills A	ve.
Photographer Terry Applegate	
Date Taken March 1985	
Negative LocationBTADD Maysville KY.	
ViewSouthwest	
21.40	



KENTUCKY HERITAGE COUNCIL STATE HISTORIC PRESERVATION OFFICE FRANKFORT, KENTUCKY 40601 Flemingsburg Historic District
Location 110 Mills Ave.
Photographer <u>Terry Applegate</u> Date Taken <u>March 1985</u>
Negative Location <u>BTADD Maysville KY.</u> View <u>West</u>
Photo <u>#</u> 83



Name	KENTUCKY HERITAGE COUNCIL STATE HISTORIC PRESERVATION OFFICE FRANKFORT, KENTUCKY 40601 Flemingsburg Historic District
	n_ 119 Mills Ave
	apherTerry Applegate
	ken March 1985
	e Location_BTADD Maysville KY.
	Southwest
Photo #_	84



KENTUCKY HERITAGE COUNCIL STATE HISTORIC PRESERVATION OF FRANKFORT, KENTUCKY 40601 Flemingsburg Historic Dis	
Location 123,127,133 Mills Ave	•
Photographer Terry Applegat	e
Date Taken March 1985	
Negative LocationBTADD Maysvi	lle Ky.
ViewSouthwest	
-	
Photo <u># 85</u>	



KENTUCKY HERITAGE COUNCIL STATE HISTORIC PRESERVATION OFFICE FRANKFORT, KENTUCKY 40601
Name Flemingsburg Historic District
Location 118,114 Mills Ave
Photographer Terry Applegate Date Taken
Negative Location_BTADD Maysville KY Northeast View
Photo <u># 86</u>



S F	KENTUCKY HERITAGE COUNCIL STATE HISTORIC PRESERVATION OFFICE FRANKFORT, KENTUCKY 40601 Flemingsburg Historic District	
Location	126,122 Mills Ave	
Photogra	Torra Applocate	
Date Tak	March 1985	
Negative	Location BTADD Maysville KY.	
View	North	



KENTUCKY HERITAGE COUNCIL STATE HISTORIC PRESERVATION OFFICE FRANKFORT, KENTUCKY 40601
Name Flemingsburg Historic District
Location 326 Weddle St.
Photographer Terry Applegate
Date Taken March 1985
Negative Location BTADD Maysville KY.
ViewNorthwest
Photo <u># 88</u>



Name	KENTUCKY HERITAGE COUNCIL STATE HISTORIC PRESERVATION OFFICE FRANKFORT, KENTUCKY 40601 Flemingsburg Historic District
Locatio	n 322,318 Weddle St.
Photogr Date Ta	apher <u>Terry Applegate</u> ken <u>March 1985</u>
Negativ	re Location_BTADD Maysville KY. West

Photo <u># 89</u>



Ê	KENTUCKY HERITAGE COUNCIL STATE HISTORIC PRESERVATION OFFICE FRANKFORT, KENTUCKY 40601
Name	Flemingsburg Historic District
Locatio	n Electric Ave (3 warehouses)
Photogra	apher Terry Applegate
Date Tal	March 1095
	e Location BTADD Maysville KY.
View	East
View	East

Photo <u># 90</u>



Name_       Railroad St. (Warehouse)         Location	KENTUCKY HERITAGE COUNCIL STATE HISTORIC PRESERVATION OFFICE FRANKFORT, KENTUCKY 40601 Flemingsburg Historic District
PhotographerTerry Applegate Date TakenMarch 1985 Negative LocationBTADD Maysville KY.	Dailmand Ct (Warehouse)
Date Taken <u>March 1985</u> Negative Location <u>BTADD Maysville KY</u> .	
Date Taken <u>March 1985</u> Negative Location <u>BTADD Maysville KY</u> .	Photographer Terry Applegate
Negative LocationBTADD Maysville KY.	Date Taken March 1985
ViewEast	DUADD MOTOTII DO KV
· · · · · · · · · · · · · · · · · · ·	View East

Photo <u># 91</u>



STAT FRAN	TUCKY HERITAGE COUNCIL E HISTORIC PRESERVATION OFFICE IKFORT, KENTUCKY 40601 Mingsburg Historic District
	128,130 Electric Ave.
Photographe	rTerry Applegate
Date Taken	March 1985
Negative Lo	BTADD Maysville KY.
View	South
Photo <u>#</u> 9	2



-	5	2	
f	1	7	ł

KENTUCKY HERITAGE COUNCIL STATE HISTORIC PRESERVATION OFFICE FRANKFORT, KENTUCKY 40601

Flemingsburg Historic District Name 101,111,117,119 Mt. Sterling Ave. Location Photographer Terry Applegate March 1985 Date Taken Negative Location\_BTADD Maysville KY. View\_\_\_\_East

Photo # 93



Ш	KENTUCKY HERITAGE COUNCIL STATE HISTORIC PRESERVATION OFFICE FRANKFORT, KENTUCKY 40601
Name	Flemingsburg Historic District
Locatio	n 200,202,206 Mt. Sterling Ave.
Date Ta	apher <u>Terry Applegate</u> ken <u>March 1985</u>
Negativ	e LocationBTADD Maysville Ky.
View	

Photo <u># 94</u>



KENTUCKY HERITAGE COUNCIL STATE HISTORIC PRESERVATION OFFICE FRANKFORT, KENTUCKY 40601
Name Flemingsburg Historic District
Location 201,207 Mt. Sterling Ave.
Photographer Terry Applegate
Date Taken March 1985
Negative LocationBTADD Maysville KY.
View South
Photo # 95



KENTUCKY HERITAGE COUNCIL STATE HISTORIC PRESERVATION OFFICE FRANKFORT, KENTUCKY 40601 Flemingsburg Historic District
Location 212,218,222 Mt. Sterling Ave.
Photographer Terry Applegate
Date Taken March 1985
Negative Location BTADD Maysville KY.
ViewSouthwest
Photo <u># 96</u>



пп	KENTUCKY HERITAGE COUNCIL STATE HISTORIC PRESERVATION OFFICE FRANKFORT, KENTUCKY 40601
Name	Flemingsburg Historic District
Location	219,217,211 Mt. Sterling AVe.
Photogra	apherTerry Applegate
Date Tal	March 1985
Negative	e LocationBTADD Maysville KY.
View	East

Photo # 97



ੰੀ	KENTUCKY HERITAGE COUNCIL STATE HISTORIC PRESERVATION OFFICE FRANKFORT, KENTUCKY 40601
Name	Flemingsburg Historic District
Locatio	225,231 Mt Sterling Ave.
Photogr	apher Terry Applegate
	ken March 1985
Negativ	re Location BTADD Maysville KY.
View	South

Photo <u># 98</u>



Name I I callingsboard I into conno and	rict
Location 228,232 Mt. Sterling Ave.	
Photographer <u>Terry Applegate</u>	
Date Taken <u>March 1985</u>	
Negative LocationBTADD Maysville	KY.
View West	

Photo <u># 99</u>



KENTUCKY HERITAGE COUNCIL STATE HISTORIC PRESERVATION OFFICE FRANKFORT, KENTUCKY 40601 Flemingsburg Historic District
Location 242,250 Mt. Sterling Ave.
Photographer Terry Applegate
Date Taken March 1985
Negative LocationBTADD Maysville KY.
ViewWest



KENTUCKY HERITAGE COUNCIL STATE HISTORIC PRESERVATION OFFICE FRANKFORT, KENTUCKY 40601
Name Flemingsburg Historic District
Location 256,262,270 Mt. Sterling Ave.
Photographer Terry Applegate
Date Taken March 1985
Negative Location BTADD Maysville Ky.
View Southwest
Photo # 101