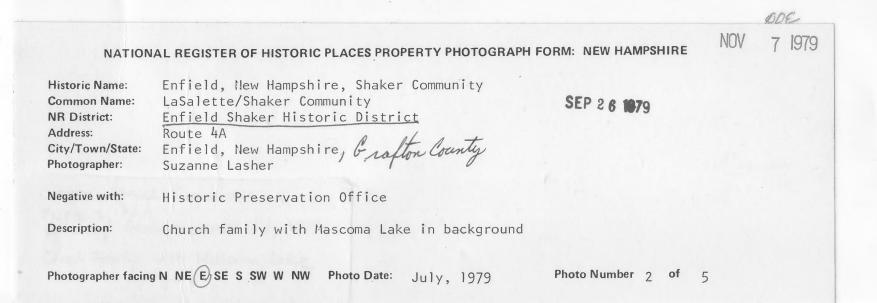


NATIONAL REGISTER OF HISTORIC PLACES PROPERTY PHOTOGRAPH FORM: NEW HAMPSHIRE SEP 2 6 1979 Historic Name: Enfield, New Hampshire, Shaker Community Common Name: LaSalette/Shaker Community NR District: Enfield Shaker Historic District Address: Route 4A afton County City/Town/State: Enfield, New Hampshire, **Photographer:** Suzanne Lasher Negative with: Historic Preservation Office Description: 1 to r: 10. Mary Keane Memorial Chapel; 9. Great Stone Dwellinghouse Photographer facing N NE E SE S SW W NW Photo Date: July, 1979 Photo Number .] of 5







Historic Name: Enfield, New Hampshire, Shaker Community **Common Name:** LaSalette/Shaker Community SEP 2 6 1979

NATIONAL REGISTER OF HISTORIC PLACES PROPERTY PHOTOGRAPH FORM: NEW HAMPSHIRE

NR District: Address: City/Town/State: Photographer: Enfield Shake Historis District Route 4A Enfield, New Hampshire, Shofton County Suzanne Lasher

Negative with: Description:

Historic Preservation Office

l to r: Mary Keane House, 14; Great Stone Dwellinghouse, 9; Tardif Hall, 15; Church Family Dairy and Laundry Complex, 16.

Photographer facing N NE E SE S SW W NW Photo Date:

^{e:} July, 1979

Photo Number 3 of

5

NOV



NATIONAL REGISTER OF HISTORIC PLACES PROPERTY PHOTOGRAPH FORM: NEW HAMPSHIRE

Enfield, New Hampshire, Shaker Community Historic Name: LaSalette/Shaker Community Enfield Shaker Historic District Common Name: **NR** District:

Address: City/Town/State: Photographer:

1

Route 4A Enfield, New Hampshire, Grafton County SEP 26 1979 Suzanne Lasher

Negative with: Historic Preservation Office

Description: Hay or sheep barn site, noted on sketch map as archaeological site E.

Photographer facing N NE E SE S SW W NW Photo Date:

July, 1979

Photo Number 1 of

5



NATION	IAL REGISTER OF HISTORIC PLACES PROPERTY PHOTOGRAPH FORM: NEW HAMPS	SHIRE NOV 7 1979
Historic Name: Common Name:	Enfield, New Hampshire, Shaker Community LaSalette/Shaker Community <u>Enfield Shaker Historic District</u> Route 4A Enfield, New Hampshire, <i>Grafton County</i> Suzanne Lasher	SEP 2 6 1979
Negative with:	Historic Preservation Office	
Description:	Mill site, noted on sketch map as archaeological site H.	
Photographer faci	ng N NE E SE S W NW Photo Date: July, 1979 Photo Number	5 of 5



PROPERTY OF THE NATIONAL REGISTER Haran -

PROFESSI L.

SHARER: ENFIRED, NºH #6?

(GRAFTON CO.) CHURCH KAMILY OWALING NOUSE BEDROOM BUILT-INS 10-77

PHOTOGRAPH BY WALTER SMALLING, JR.



PROPERTY OF THE NATIONAL REGISTER

SHAKER: ENFIELD, N.H. (GRAFTON CO.)

MINISTRY SHOP

10/72

PHOTOGRAPH BY WAY TER CMALLING, JR.



PROPERTY OF THE NATIONAL REGISTR


SWAKER: ENFIELD, N.H. (GRAFTON CO.)

MACHINE SHOP

PHOTOGRAPH BY 10/77 WALTER SMALLING, JR.



SNAKER: ENFIELD, N.H. (GRAFTON CO.) COVRCN FAMILY DWALING NOUSE CUPOLA STAIR



PROPERTY OF THE NATIONAL REGISTER PROPERTY ST THE REPORT OF

> SHAKER ENFLORD, N.18. (GRAFTON CO.) CHURCH FAMILY America House NORTH ENTRY 10-77

. . 2

WALTER SMALLING, JR.

P.C.C.

.



SHARER: ENFIELD, N.H. (CRAFTON CO.) DURLING HOUSE

PHOT

10/27

LING, JR.

PROPERTY OF THE MATIONAL REGISTER



NPS Number Title: Loc. ENFIELD, N.H SHAKER (GRAFTON CO.) MACHINE SHOP # 13 101 177 PHOTOGRAPH BY WALTER SMALLING, JR. PROPERTY OF THE HATCHINE PE



SHAKER: ENFIELD, NIA (GRAFFON CO.) CHURCH FAMILY TRUSTER'S OFFICE (FROM SW) 10-77

VIL REGISTER

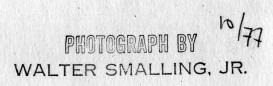
PROPERTY OF THE

PROPERTY OF THE NATIONAL REGISTER

PHOTOGRAPH BY WALTER SMALLING, JR.



PROPERTY OF THE NATIONAL REGISTER PROPERTY OF THE NATIONAL REGISTER



SHAKER ENFLEED, N.12. (GRAFTON CO.)