

UNITED STATES DEPARTMENT OF THE INTERIOR NATIONAL PARK SERVICE

## NATIONAL REGISTER OF HISTORIC PLACES PROPERTY PHOTOGRAPH FORM

FOR NPS USE ONLY

RECEIVEDAPR 1 1 1975

DATE ENTERED

MAY 2 8 1975

SEE INSTRUCTIONS IN HOW TO COMPLETE NATIONAL REGISTER FORMS

TYPE ALL ENTRIES -- ENCLOSE WITH PHOTOGRAPH

1 NAME

HISTORIC

AND/OR COMMON

St. Johnsbury Main Street Historic District

2 LOCATION

CITY, TOWN

St. Johnsbury

\_\_\_VICINITY OF

COUNTY

Caledonia

STATE Vermont

3 PHOTO REFERENCE

PHOTO CREDIT

Courtney Fisher

**DATE OF PHOTO** 

March 1975

**NEGATIVE FILED AT** 

Vermont Division of Historic Sites, Pavilion Building, Montpelier, Vt.

4 IDENTIFICATION

DESCRIBE VIEW, DIRECTION, ETC. IF DISTRICT, GIVE BUILDING NAME & STREET
View looking northeast across Arnold Park from in front of no. 85.

РНОТО НО.

1 / 42

INT: 2983-75

VERMONT DIVISION OF HISTORIC SITES COUNTY CAREACTICA TOWN A Johnshur SUBJECT CAMPAGE TOWN A Johnshur SUBJECT COURTNEY FISHER CREDIT COURTNEY FISHER

NPS Number State Co. Manual Loc. Mental Lo



UNITED STATES DEPARTMENT OF THE INTERIOR NATIONAL PARK SERVICE

## NATIONAL REGISTER OF HISTORIC PLACES PROPERTY PHOTOGRAPH FORM

FOR NPS USE ONLY

RECEIVED APR 1 1 1975

DATE ENTERED

MAY 2 8 1975

SEE INSTRUCTIONS IN HOW TO COMPLETE NATIONAL REGISTER FORMS

TYPE ALL ENTRIES -- ENCLOSE WITH PHOTOGRAPH

1 NAME

HISTORIC

AND/OR COMMON

St. Johnsbury Main Street Historic District

2 LOCATION

CITY, TOWN

St. Johnsbury

\_\_\_VICINITY OF

COUNTY

Caledonia

STATE

Vermont

3 PHOTO REFERENCE

PHOTO CREDIT

Courtney Fisher

DATE OF PHOTO

March 1975

**NEGATIVE FILED AT** 

Vermont Division of Historic Sites, Pavilion Building, Montpelier, Vt.

4 IDENTIFICATION

DESCRIBE VIEW, DIRECTION, ETC. IF DISTRICT, GIVE BUILDING NAME & STREET

PHOTO NO.

2 /42

View looking southeast across Arnold Park to the left and the northern end of Main Street from in front of no. 88.

INT: 2983-75

VERMONT DIV. SION OF H.STORIC SITES

COUNTY CA LEDON LA H.STORIC SITES

SUBJECT ALMODAL BATK

COURTNEY FISHER

VIEW SOUTHEAST

NPS Number

TITLE: A General Co. Person

E Landtoneschan est of me to the top me to t



VERMONT DIVIS	ION OF HISTORIC SITES	
COUNTY Caledo	nia TOWNSt. Johnshury As Dust	
	Main Street	
DATE 2/75 FO	rm No. 10-301a	
CREDIT CO (R)	UNITED STATES DEPARTMENT OF THE INTERIOR NATIONAL PARK SERVICE	FOR NPS USE ONLY
VIEW IVOPOL	NATIONAL REGISTER OF HISTORIC PLACES PROPERTY PHOTOGRAPH FORM	DATE ENTERED 1 1 1975
	SEE INSTRUCTIONS IN HOW TO COMPLETE NATA TYPE ALL ENTRIES ENCLOSE W	
	1 NAME HISTORIC	
	AND/OR COMMON St. Johnsbury Main Street Historic Di	strict
	2 LOCATION  CITY, TOWN St. Johnsbury —	COUNTY Caledonia STATE Vermont
	PHOTO REFERENCE  Courtney Fisher  NEGATIVE FILED AT Vermont Division of Historic Sites, Pa	DATE OF PHOTO March 1975 vilion Building, Montpelier, Vt.
NPS Number	4 IDENTIFICATION	
Title: St. John Cals Loc. View of a	DESCRIBE VIEW, DIRECTION, ETC. IF DISTRICT. GIVE BUILDING NAME & STREET  View of the west (main) and south elevations of t	PHOTO NO. 3 4/2 the Estabrooks House (4).
	rooks House (4)	
9		

3 af 42



VEDMO	NIT DUMBER				( 0
AFIGIAIO	MI DIVISION	CF HISTORIC	SITES	0.	1 1
20	011.		0.1.20	(1)	DIST
COUNTY	valedonia	TOWN St. Tal	inshin	His	
SHDIFAT	115 + 111	A SILVERIA DE LA CONTRACTOR DE LA CONTRA	IN LOCAL DE LA	/\	
SUBJECT	140 7 114	Main Stree	, T		

DATE Form No. 10-301a

CREDIT .....

VIEW M

UNITED STATES DEPARTMENT OF THE INTERIOR NATIONAL PARK SERVICE

NATIONAL REGISTER OF HISTORIC PLACES PROPERTY PHOTOGRAPH FORM

FOR NPS USE ONLY RECEIVED APR 1 1 1975 DATE ENTERED MAY 2 8 1975

SEE INSTRUCTIONS IN HOW TO COMPLETE NATIONAL REGISTER FORMS TYPE ALL ENTRIES -- IENCLOSE WITH PHOTOGRAPH

NAME

HISTORIC

AND/OR COMMON

St. Johnsbury Main Street Historic District

LOCATION

CITY. TOWN St. Johnsbury

\_VICINITY OF

COUNTY Caledonia

STATE Vermont

**PHOTO REFERENCE** 

PHOTO CREDIT Courtney Fisher

DATE OF PHOTO March 1975

Vermont Division of Historic Sites, Pavilion Building, Montpelier, Vt.

**IDENTIFICATION** 

DESCRIBE VIEW, DIRECTION, ETC. IF DISTRICT, GIVE BUILDING NAME & STREET

PHOTO NO. 4 1/2

View looking northeast across Main Street at the Ephraim Paddock House (7) and the Jewett-Ide House (8).

INT: 2983-75

Jewell - Ide House (8).

MPS 1



UNITED STATES DEPARTMENT OF THE INTERIOR NATIONAL PARK SERVICE

### NATIONAL REGISTER OF HISTORIC PLACES PROPERTY PHOTOGRAPH FORM

FOR NPS USE ONLY RECEIVED APR 1 1 1975 MAY 28 1975 DATE ENTERED

SEE INSTRUCTIONS IN HOW TO COMPLETE NATIONAL REGISTER FORMS TYPE ALL ENTRIES -- ENCLOSE WITH PHOTOGRAPH

NAME

HISTORIC

AND/OR COMMON

St. Johnsbury Main Street Historic District

LOCATION

CITY, TOWN

\_VICINITY OF

COUNTY

STATE

St. Johnsbury

Caledonia

Vermont

PHOTO REFERENCE

PHOTO CREDIT

Courtney Fisher

DATE OF PHOTO March 1975


NEGATIVE FILED AT Vermont Division of Historic Sites, Pavilion Building, Montpelier, Vt.

**IDENTIFICATION** 

DESCRIBE VIEW, DIRECTION, ETC. IF DISTRICT, GIVE BUILDING NAME & STREET View of the south and east (main) elevations of the Stevens House (83).

5 of 42 PHOTO NO.

H.STORIC SITES #75 # <u>L</u> 111 VERMONT DIVISION





UNITED STATES DEPARTMENT OF THE INTERIOR NATIONAL PARK SERVICE

## NATIONAL REGISTER OF HISTORIC PLACES PROPERTY PHOTOGRAPH FORM

FOR NPS USE ONLY

RECEIVED APR 1 1 1975
.....

DATE ENTERED MAY 2 8 1975

SEE INSTRUCTIONS IN HOW TO COMPLETE NATIONAL REGISTER FORMS

TYPE ALL ENTRIES -- LENCLOSE WITH PHOTOGRAPH

1 NAME

HISTORIC

AND/OR COMMON

St. Johnsbury Main Street Historic District

2 LOCATION

CITY, TOWN

\_\_\_VICINITY OF

COUNTY

STATE

Caledonia

Vermont

3 PHOTO REFERENCE

PHOTO CREDIT Courtney Fisher

St. Johnsbury

DATE OF PHOTO March. 1975

NEGATIVE FILED AT Vermont Division of Historic Sites, Pavilion Building, Montpelier, Vt.

4 IDENTIFICATION

DESCRIBE VIEW, DIRECTION, ETC. IF DISTRICT, GIVE BUILDING NAME & STREET

PHOTO NO.

6 4/2

View looking northeast across Main Street at the Fletcher Houses (11 and 12).

INT: 2983-75

VERMONT DIVISION OF HISTORIC SITES COUNTY Caledonia TOWNST Tehnsburg SUBJECT 110 Main Street

DATE 2/75 FILE # 76- 4-12

CREDIT COURTNEY EISHER

VIEW NOOTHWEST

To Company of the Com



UNITED STATES DEPARTMENT OF THE INTERIOR NATIONAL PARK SERVICE

## NATIONAL REGISTER OF HISTORIC PLACES PROPERTY PHOTOGRAPH FORM

FOR NPS USE ONLY

RECEIVEDAPR 1 1 1975

DATE ENTERED

MAY 2 8 1975

SEE INSTRUCTIONS IN HOW TO COMPLETE NATIONAL REGISTER FORMS

TYPE ALL ENTRIES -- ENCLOSE WITH PHOTOGRAPH

1 NAME

HISTORIC

AND/OR COMMON

St. Johnsbury Main Street Historic District

2 LOCATION

CITY, TOWN

St. Johnsbury

\_\_\_VICINITY OF

county Caledonia

STATE Vermont

3 PHOTO REFERENCE

PHOTO CREDIT Courtney Fisher

DATE OF PHOTO March 1975

NEGATIVE FILED AT Vermont Division of Historic Sites, Pavilion Building, Montpelier, Vt.

4 IDENTIFICATION

DESCRIBE VIEW, DIRECTION, ETC. IF DISTRICT, GIVE BUILDING NAME & STREET


PHOTO NO.

7 m/42

View looking northwest across Main Street at the Dana House (78) and no. 100 Main Street (79).

INT: 2983-75

VERMONT DIVISION OF HISTORIC SITTE COUNTY Caledania TOWNStalahuse
SUBJECT 28 + 100 Main Street
DATE 2/75 FILE # 75- A-12
CREDIT COURTNEY FISHER
VIEW NORTHWEST





> UNITED STATES DEPARTMENT OF THE INTERIOR NATIONAL PARK SERVICE

#### NATIONAL REGISTER OF HISTORIC PLACES PROPERTY PHOTOGRAPH FORM

FOR NPS USE ONLY

RECEIVEDAPR 1 1 1975

DATE ENTERED

MAY 2 8 1975

SEE INSTRUCTIONS IN HOW TO COMPLETE NATIONAL REGISTER FORMS TYPE ALL ENTRIES -- ENCLOSE WITH PHOTOGRAPH

NAME

HISTORIC

AND/OR COMMON

St. Johnsbury Main Street Historic District

LOCATION

CITY, TOWN

\_VICINITY OF

COUNTY

STATE

St. Johnsbury

Caledonia

Vermont

**PHOTO REFERENCE** 

Courtney Fisher PHOTO CREDIT

March 1975 DATE OF PHOTO

Vermont Division of Historic Sites, Pavilion Building, Montpelier, Vt. NEGATIVE FILED AT

**IDENTIFICATION** 


DESCRIBE VIEW, DIRECTION, ETC. IF DISTRICT, GIVE BUILDING NAME & STREET

PHOTO NO.

View looking west across the Summer Street Common at the east (main) elevation of the Summer Street School (77).

INT: 2983-75

SITES 40 COURTNEY VERMONT DIVISION





> UNITED STATES DEPARTMENT OF THE INTERIOR NATIONAL PARK SERVICE

### NATIONAL REGISTER OF HISTORIC PLACES PROPERTY PHOTOGRAPH FORM

FOR NPS USE ONLY RECEIVED APR 1 1 1975 MAY 2 8 1975 DATE ENTERED

SEE INSTRUCTIONS IN HOW TO COMPLETE NATIONAL REGISTER FORMS TYPE ALL ENTRIES -- ENCLOSE WITH PHOTOGRAPH

NAME

HISTORIC

AND/OR COMMON

St. Johnsbury Main Street Historic District

**LOCATION** 

CITY, TOWN

\_VICINITY OF

COUNTY

Caledonia

STATE

Vermont

PHOTO REFERENCE

PHOTO CREDIT Courtney Fisher

St. Johnsbury

March 1975 DATE OF PHOTO


NEGATIVE FILED AT Vermont Division of Historic Sites, Pavilion Building, Montpelier, Vt.

**IDENTIFICATION** 

DESCRIBE VIEW, DIRECTION, ETC. IF DISTRICT, GIVE BUILDING NAME & STREET PHOTO NO. Wiew looking southwest across Winter Street at no. 6 (75) and no. 10 (76) Winter Street.

INT: 2983-75

OF HISTORIC SITES FISHER COURTNEY VERMONT DIVISION SUBJECT CREDIT VIEW





UNITED STATES DEPARTMENT OF THE INTERIOR
NATIONAL PARK SERVICE

## NATIONAL REGISTER OF HISTORIC PLACES PROPERTY PHOTOGRAPH FORM

FOR NPS USE ONLY
RECEIVEDAPR 1 1 1975

MAY 2 8 1975
DATE ENTERED

SEE INSTRUCTIONS IN HOW TO COMPLETE NATIONAL REGISTER FORMS

TYPE ALL ENTRIES -- ENCLOSE WITH PHOTOGRAPH

1 NAME

HISTORIC

AND/OR COMMON

St. Johnsbury Main Street Historic District

2 LOCATION

CITY, TOWN

\_\_\_\_VICINITY OF

COUNTY

STATE

Caledonia

Vermont

3 PHOTO REFERENCE

PHOTO CREDIT Courtney Fisher

St. Johnsbury

рате огрното Ма

March 1975


NEGATIVE FILED AT Vermont Division of Historic Sites, Pavilion Building, Montpelier, Vt.


4 IDENTIFICATION

DESCRIBE VIEW, DIRECTION, ETC. IF DISTRICT, GIVE BUILDING NAME & STREET

PHOTO NO. 10 2/2

View looking northwest across Main Street at St. John's Catholic Church (74) .







11.

VERMONT DIVISION OF HISTORIC SITES	0
COUNTY Caledonia TOWN St Johnsburg	Hist, I
SUBJECT North Congregational Church	
D. TE 3/75 FIE #	
CREDIT Courtney Lisher	
VIEW Northwest	

# PROPERTY OF THE NATIONAL PROCEEN

NPS Number 5/28/75 Title: At Johnsburg gran Ct. Hist Wit. Caledonia Co. Vernot 600. Vien Jorking Nu serves main St. at north Congregational Church (71)

UNITED STATES DEPARTMENT OF THE INTERIOR
NATIONAL PARK SERVICE

## NATIONAL REGISTER OF HISTORIC PLACES PROPERTY PHOTOGRAPH FORM

FOR NPS USE ONLY

RECEIVEDAPR 1 1 1975

DATE ENTERED MAY 2 8 1975

SEE INSTRUCTIONS IN HOW TO COMPLETE NATIONAL REGISTER FORMS

TYPE ALL ENTRIES -- ENCLOSE WITH PHOTOGRAPH

1 NAME

HISTORIC

AND/OR COMMON

St. Johnsbury Main Street Historic District

2 LOCATION

CITY, TOWN

St. Johnsbury

\_\_\_VICINITY OF

COUNTY

Caledonia

STATE

Vermont

3 PHOTO REFERENCE

PHOTO CREDIT Courtney Fisher

DATE OF PHOTO March 1975

NEGATIVE FILED AT Vermont Division of Historic Sites, Pavilion Building, Montpelier, Vt.

4 IDENTIFICATION

DESCRIBE VIEW, DIRECTION, ETC. IF DISTRICT, GIVE BUILDING NAME & STREET

PHOTO NO.

11 0/12

View looking northwest across Main Street at North Congregational Church (71).



UNITED STATES DEPARTMENT OF THE INTERIOR NATIONAL PARK SERVICE

### NATIONAL REGISTER OF HISTORIC PLACES PROPERTY PHOTOGRAPH FORM

FOR NPS USE ONLY RECEIVED APR 1 1 1975 MAY 28 1975 DATE ENTERED

SEE INSTRUCTIONS IN HOW TO COMPLETE NATIONAL REGISTER FORMS TYPE ALL ENTRIES -- ENCLOSE WITH PHOTOGRAPH

NAME

HISTORIC

AND/OR COMMON

St. Johnsbury Main Street Historic District

LOCATION

CITY, TOWN

St. Johnsbury

\_VICINITY OF

COUNTY Caledonia STATE Vermont

**PHOTO REFERENCE** 

Courtney Fisher PHOTO CREDIT

March 1975 DATE OF PHOTO

NEGATIVE FILED AT Vermont Division of Historic Sites, Pavilion Building, Montpelier, Vt.

**IDENTIFICATION** 

DESCRIBE VIEW, DIRECTION, ETC. IF DISTRICT, GIVE BUILDING NAME & STREET

12 4/2 PHOTO NO.

· View looking northeast across Main Street at the Brooks House (17) and the North Congregational Manse (18).

INT: 2983-75

CF H.STORIC SITES FISHER FIE COURTNEY VERMONT DIVISION VIEW



UNITED STATES DEPARTMENT OF THE INTERIOR NATIONAL PARK SERVICE

## NATIONAL REGISTER OF HISTORIC PLACES PROPERTY PHOTOGRAPH FORM

FOR NPS USE ONLY

RECEIVED APR 1 1 1975

DATE ENTERED

MAY 2 8 1975

SEE INSTRUCTIONS IN HOW TO COMPLETE NATIONAL REGISTER FORMS

TYPE ALL ENTRIES -- LENCLOSE WITH PHOTOGRAPH

1 NAME

HISTORIC

AND/OR COMMON

St. Johnsbury Main Street Historic District

2 LOCATION

CITY, TOWN

St. Johnsbury

\_\_\_VICINITY OF

COUNTY

Caledonia

STATE Vermont

3 PHOTO REFERENCE

PHOTO CREDIT

Courtney Fisher

DATE OF PHOTO March 1975


NEGATIVE FILED AT Vermont Division of Historic Sites, Pavilion Building, Montpelier, Vt.


4 IDENTIFICATION

DESCRIBE VIEW, DIRECTION, ETC. IF DISTRICT, GIVE BUILDING NAME & STREET

PHOTO NO. 13 4

View of the west (main) elevation of the Fairbanks Museum of Natural History (19).







> UNITED STATES DEPARTMENT OF THE INTERIOR NATIONAL PARK SERVICE

### NATIONAL REGISTER OF HISTORIC PLACES PROPERTY PHOTOGRAPH FORM

FOR NPS USE ONLY RECEIVEDAPR 1 1 1975 MAY 2 8 1975 DATE ENTERED

SEE INSTRUCTIONS IN HOW TO COMPLETE NATIONAL REGISTER FORMS TYPE ALL ENTRIES -- IENCLOSE WITH PHOTOGRAPH

NAME

HISTORIC

AND/OR COMMON

St. Johnsbury Main Street Historic District

LOCATION

CITY, TOWN

St. Johnsbury

\_VICINITY OF

COUNTY

Caledonia

STATE

Vermont

**PHOTO REFERENCE** 

Courtney Fisher PHOTO CREDIT

DATE OF PHOTO

March 1975


Vermont Division of Historic Sites, Pavilion Building, Montpelier, Vt.


**IDENTIFICATION** 

DESCRIBE VIEW, DIRECTION, ETC. IF DISTRICT, GIVE BUILDING NAME & STREET

PHOTO NO.

14 My2 View looking south along Main Street at the Athenaeum (62) with the Church of Christ Scientist (23) on the left and the Colonial Apartments (70) on the right.







UNITED STATES DEPARTMENT OF THE INTERIOR NATIONAL PARK SERVICE

## NATIONAL REGISTER OF HISTORIC PLACES PROPERTY PHOTOGRAPH FORM

RECEIVED APR 1 1 1975

DATE ENTERED MAY 2 8 1975

SEE INSTRUCTIONS IN HOW TO COMPLETE NATIONAL REGISTER FORMS

TYPE ALL ENTRIES -- ENCLOSE WITH PHOTOGRAPH

1 NAME

HISTORIC

AND/OR COMMON

St. Johnsbury Main Street Historic District

2 LOCATION

CITY, TOWN

St. Johnsbury

\_\_\_VICINITY OF

COUNTY

STATE

Vermont

**PHOTO REFERENCE** 

PHOTO CREDIT Courtney Fisher

DATE OF PHOTO March 1975

Caledonia


NEGATIVE FILED AT Vermont Division of Historic Sites, Pavilion Building, Montpelier, Vt.

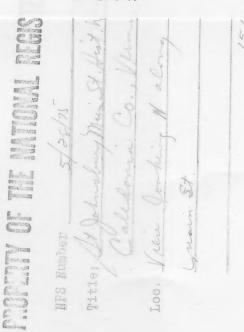
4 IDENTIFICATION


DESCRIBE VIEW, DIRECTION, ETC. IF DISTRICT, GIVE BUILDING NAME & STREET

PHOTO NO. .. 15 the

View looking north along Main Street from in front of the Athenaeum (62) toward the Peabody House (1).







UNITED STATES DEPARTMENT OF THE INTERIOR NATIONAL PARK SERVICE

## NATIONAL REGISTER OF HISTORIC PLACES PROPERTY PHOTOGRAPH FORM

FOR NPS USE ONLY

RECEIVED APR 1 1 1975

DATE ENTERED

MAY 2 8 1975

SEE INSTRUCTIONS IN HOW TO COMPLETE NATIONAL REGISTER FORMS

TYPE ALL ENTRIES -- LENCLOSE WITH PHOTOGRAPH

1 NAME

HISTORIC

AND/OR COMMON

St. Johnsbury Main Street Historic District

2 LOCATION

CITY, TOWN

St. Johnsbury

\_\_\_VICINITY OF

COUNTY

Caledonia

STATE

Vermont

3 PHOTO REFERENCE

PHOTO CREDIT Courtney Fisher

DATE OF PHOTO

March 1975


NEGATIVE FILED AT


Vermont Division of Historic Sites, Pavilion Building, Montpelier, Vt.

4 IDENTIFICATION

DESCRIBE VIEW, DIRECTION, ETC. IF DISTRICT, GIVE BUILDING NAME & STREET

View of the south and east (main) elevations of St. Andrew's Episcopal Church (69).







UNITED STATES DEPARTMENT OF THE INTERIOR NATIONAL PARK SERVICE

## NATIONAL REGISTER OF HISTORIC PLACES PROPERTY PHOTOGRAPH FORM

FOR NPS USE ONLY

RECEIVED APR 1 1 1975

DATE ENTERED MAY 2 8 1975

SEE INSTRUCTIONS IN HOW TO COMPLETE NATIONAL REGISTER FORMS

TYPE ALL ENTRIES -- LENCLOSE WITH PHOTOGRAPH

1 NAME

HISTORIC

AND/OR COMMON

St. Johnsbury Main Street Historic District

2 LOCATION

CITY, TOWN

St. Johnsbury

\_\_\_VICINITY OF

COUNTY

Caledonia

STATE

Vermont

3 PHOTO REFERENCE

PHOTO CREDIT Courtney Fisher

DATE OF PHOTO March 1975


NEGATIVE FILED AT Vermont Division of Historic Sites, Pavilion Building, Montpelier, Vt.


4 IDENTIFICATION

DESCRIBE VIEW, DIRECTION, ETC. IF DISTRICT, GIVE BUILDING NAME & STREET

PHOTO NO. 17 1/42

View looking northeast across Main Street at the commercial blocks (24-29) along the east side of Main Street south of the Church of Christ Scientist (23).







UNITED STATES DEPARTMENT OF THE INTERIOR NATIONAL PARK SERVICE

# NATIONAL REGISTER OF HISTORIC PLACES PROPERTY PHOTOGRAPH FORM

FOR NPS USE ONLY
RECEIVED APR 1 1 1975
DATE ENTERED MAY 2 8 1975

SEE INSTRUCTIONS IN HOW TO COMPLETE NATIONAL REGISTER FORMS

TYPE ALL ENTRIES -- ENCLOSE WITH PHOTOGRAPH

1 NAME

HISTORIC

AND/OR COMMON

St. Johnsbury Main Street Historic District

2 LOCATION

CITY, TOWN

St. Johnsbury

\_\_VICINITY OF

COUNTY

Caledonia

STATE

Vermont

3 PHOTO REFERENCE

PHOTO CREDIT Courtney Fisher

DATE OF PHOTO March 1975

NEGATIVE FILED AT Vermont Division of Historic Sites, Pavilion Building, Montpelier, Vt.

4 IDENTIFICATION

DESCRIBE VIEW, DIRECTION, ETC. IF DISTRICT, GIVE BUILDING NAME & STREET

PHOTO NO. 18 MAY

View of the south (main) and east elevations of the Grace United Methodist Church (66).

INT: 2983-75

VERMONT DIVISION OF HISTORIC SITES COUNTY CARE OF TOWN & John & Lown & John & Land & L

	144, B.	Verment	(-)	Inter	5/546
373875	Suny Main D	lower E.	Musi X	In from	Church Co
I.	+ Jahra	Jules	7 3	e alon	though
NPS Number	T1110:	4	Loc. Lee	93	25



UNITED STATES DEPARTMENT OF THE INTERIOR NATIONAL PARK SERVICE

### NATIONAL REGISTER OF HISTORIC PLACES PROPERTY PHOTOGRAPH FORM

FOR NPS USE ONLY

RECEIVED APR 1 1 1975

DATE ENTERED MAY 2 8 1975

SEE INSTRUCTIONS IN HOW TO COMPLETE NATIONAL REGISTER FORMS TYPE ALL ENTRIES -- ENCLOSE WITH PHOTOGRAPH

NAME

HISTORIC

AND/OR COMMON

St. Johnsbury Main Street Historic District

LOCATION

CITY, TOWN

St. Johnsbury

\_VICINITY OF

COUNTY Caledonia STATE Vermont

**PHOTO REFERENCE** 

Courtney Fisher PHOTO CREDIT


DATE OF PHOTO March 1975


NEGATIVE FILED AT Vermont Division of Historic Sites, Pavilion Building, Montpelier, Vt.

**IDENTIFICATION** 

19 0/42 DESCRIBE VIEW, DIRECTION, ETC. IF DISTRICT, GIVE BUILDING NAME & STREET PHOTO NO. View looking northwest across Main Street at the Athenaeum (62), the Municipal Building (63), the Fairbanks Block (64) and the St. Johnsbury House (65).

INT: 2983-75







VERMONT DIVISION OF HISTORIC SITES	
COUNTY Caledonia TOWN Sol Johnshury Hist Dist.	
SUBJECT Fairbanks Block + St. House	
DATE 2/75 FILE # 75-4-9 APR 17 1980	APP
CREDIT COURTNEY FISHER	
VIEW NNW	

### PROPERTY OF THE MATIONAL REGISTER

NPS Number 5/28/75
Title: St. Shelway Main St. This Dist
Caledonia Co., Vermont
1.00. Looking NW. serons main St. at
Friedrick Block & St.
2 p of 4

UNITED STATES DEPARTMENT OF THE INTERIOR
NATIONAL PARK SERVICE

## NATIONAL REGISTER OF HISTORIC PLACES PROPERTY PHOTOGRAPH FORM

FOR NPS USE ONLY

RECEIVED APR 1 1 1975

DATE ENTERED MAY 2 8 1975

SEE INSTRUCTIONS IN HOW TO COMPLETE NATIONAL REGISTER FORMS

TYPE ALL ENTRIES -- ENCLOSE WITH PHOTOGRAPH

1 NAME

HISTORIC

AND/OR COMMON

St. Johnsbury Main Street Historic District

2 LOCATION

CITY, TOWN

St. Johnsbury

\_\_\_VICINITY OF

COUNTY

Caledonia

STATE Vermont

3 PHOTO REFERENCE

PHOTO CREDIT Courtney Fisher

DATE OF PHOTO

March 1975

NEGATIVE FILED AT Vermont Division of Historic Sites, Pavilion Building, Montpelier, Vt.

4 IDENTIFICATION

DESCRIBE VIEW, DIRECTION, ETC. IF DISTRICT, GIVE BUILDING NAME & STREET

PHOTO NO. 2

20 of 42

View looking northwest across Main Street at the Fairbanks Block (64) and the St. Johnsbury House (65).



UNITED STATES DEPARTMENT OF THE INTERIOR NATIONAL PARK SERVICE

# NATIONAL REGISTER OF HISTORIC PLACES PROPERTY PHOTOGRAPH FORM

RECEIVEDAPR 1 1 1975

MAY 2 8 1975

DATE ENTERED

SEE INSTRUCTIONS IN HOW TO COMPLETE NATIONAL REGISTER FORMS

TYPE ALL ENTRIES -- LENCLOSE WITH PHOTOGRAPH

1 NAME

HISTORIC

AND/OR COMMON

St. Johnsbury Main Street Historic District

2 LOCATION

CITY, TOWN St. Johnsbury

\_\_\_VICINITY OF

COUNTY C

Caledonia

STATE Vermont

3 PHOTO REFERENCE

PHOTO CREDIT

Courtney Fisher

DATE OF PHOTO

March 1975

**NEGATIVE FILED AT** 

Vermont Division of Historic Sites, Pavilion Building, Montpelier, Vt.

4 IDENTIFICATION

DESCRIBE VIEW, DIRECTION, ETC. IF DISTRICT, GIVE BUILDING NAME & STREET


View of the east (main) and north elevations of the Athenaeum (62).

PHOTO NO. 21 0/42

INT: 2983-75

VERMONT DIVISION OF HISTORIC SITES
COUNTY Caledonia TOWNSt. Tehnsburg
SUBJECT Atherewm.

D. TE 2/75 FILE #75-4-6
CREDIT COUPTINE TISHER
VIEW SOUTHWEST





UNITED STATES DEPARTMENT OF THE INTERIOR NATIONAL PARK SERVICE

### NATIONAL REGISTER OF HISTORIC PLACES PROPERTY PHOTOGRAPH FORM

FOR NPS USE ONLY RECEIVED APR 1 1 1975 MAY 2 8 1975 DATE ENTERED

SEE INSTRUCTIONS IN HOW TO COMPLETE NATIONAL REGISTER FORMS TYPE ALL ENTRIES -- ENCLOSE WITH PHOTOGRAPH

NAME

HISTORIC

AND/OR COMMON

St. Johnsbury Main Street Historic District

**LOCATION** 

CITY, TOWN

St. Johnsbury

VICINITY OF

COUNTY Caledonia

STATE Vermont

**PHOTO REFERENCE** 

PHOTO CREDIT

Courtney Fisher


March 1975 DATE OF PHOTO


NEGATIVE FILED AT Vermont Division of Historic Sites, Pavilion Building, Montpelier, Vt.

**IDENTIFICATION** 

22 4/12 PHOTO NO. DESCRIBE VIEW, DIRECTION, ETC. IF DISTRICT, GIVE BUILDING NAME & STREET View looking northeast across Main Street at the Bank Block (30) on the corner of Main Street and Eastern Avenue.

INT: 2983-75







UNITED STATES DEPARTMENT OF THE INTERIOR NATIONAL PARK SERVICE

## NATIONAL REGISTER OF HISTORIC PLACES PROPERTY PHOTOGRAPH FORM

FOR NPS USE ONLY

RECEIVED APR 1 1 1975

DATE ENTERED MAY 2 8 1975

SEE INSTRUCTIONS IN HOW TO COMPLETE NATIONAL REGISTER FORMS

TYPE ALL ENTRIES -- ENCLOSE WITH PHOTOGRAPH

1 NAME

HISTORIC

AND/OR COMMON

St. Johnsbury Main Street Historic District

2 LOCATION

CITY, TOWN

St. Johnsbury

\_\_\_VICINITY OF

Caledonia

STATE

Vermont

3 PHOTO REFERENCE

PHOTO CREDIT Courtney Fisher

DATE OF PHOTO March 1975

NEGATIVE FILED AT Vermont Division of Historic Sites, Pavilion Building, Montpelier, Vt.

4 IDENTIFICATION

DESCRIBE VIEW, DIRECTION, ETC. IF DISTRICT. GIVE BUILDING NAME & STREET

View looking north along Main Street with the towers of the Episcopal (69) and North Congregational (71) Churches on the left, the Bank Block (30) in the center and the YMCA (31) on the right.

VERWONT DIVISION LF H STORIC SITES
COUNTY Caledonia TOWN St. The
SUBJECT toward Bank Block
D. Te. 2/75 FILE # 75-4-9
CREDIT COURTNEY FISHER
VIEW W

NPS Number 52871

Title: H. Amelini G. Munit

Loc. Jeen Branch Many Many M.



UNITED STATES DEPARTMENT OF THE INTERIOR NATIONAL PARK SERVICE

## NATIONAL REGISTER OF HISTORIC PLACES PROPERTY PHOTOGRAPH FORM

FOR NPS USE ONLY
RECEIVED APR 1 1 1975

DATE ENTERED

MAY 2 8 1975

SEE INSTRUCTIONS IN HOW TO COMPLETE NATIONAL REGISTER FORMS

TYPE ALL ENTRIES -- ENCLOSE WITH PHOTOGRAPH

1 NAME

HISTORIC

AND/OR COMMON

St. Johnsbury Main Street Historic District

2 LOCATION

CITY, TOWN St. Johnsbury

\_\_\_VICINITY OF

county Caledonia

STATE Vermont

3 PHOTO REFERENCE

PHOTO CREDIT Courtney Fisher

DATE OF PHOTO March 1975

NEGATIVE FILED AT Vermont Division of Historic Sites, Pavilion Building, Montpelier, Vt.

4 IDENTIFICATION

DESCRIBE VIEW, DIRECTION, ETC. IF DISTRICT, GIVE BUILDING NAME & STREET

View of the south (main) elevation of the YMCA (31).


рното NO. 24 м/ 12

INT: 2983-75

VERMONT DIVISION OF HISTORIC SITES
COUNTY CALEDONIA. TOWNST. JOHNSBURY
SUBJECT Y MCA

DATE 2/75 FILE # 75- A- 6

CREDIT COULTHRY FISHER
VIEW NOLTHRASH





UNITED STATES DEPARTMENT OF THE INTERIOR NATIONAL PARK SERVICE

## NATIONAL REGISTER OF HISTORIC PLACES PROPERTY PHOTOGRAPH FORM

FOR NPS USE ONLY

RECEIVED APR 1 1 1975

DATE ENTERED MAY 2 8 1975

SEE INSTRUCTIONS IN HOW TO COMPLETE NATIONAL REGISTER FORMS

TYPE ALL ENTRIES -- ENCLOSE WITH PHOTOGRAPH

1 NAME

HISTORIC

AND/OR COMMON

St. Johnsbury Main Street Historic District

2 LOCATION

CITY, TOWN

St. Johnsbury

\_\_\_VICINITY OF

COUNTY

Caledonia

Vermont

3 PHOTO REFERENCE

PHOTO CREDIT

Courtney Fisher

DATE OF PHOTO March 1975

NEGATIVE FILED AT Vermont Division of Historic Sites, Pavilion Building, Montpelier, Vt.

4 IDENTIFICATION

DESCRIBE VIEW, DIRECTION, ETC. IF DISTRICT, GIVE BUILDING NAME & STREET

View looking west along Eastern Avenue with the Athenaeum (62) at the head of the street, the YMCA (31) in the center and the Pythian Block (32) on the extreme right.

INT: 2983-75


VERMONT DIVISION OF HISTORIC SITES

COUNTY CA JEACHIA TOWN SE JOHN
SUBJECT FAMARY SET HOUSE

DATE 2/75 FILE # 75-4-9

CREDIT COURTNEY FISHER

VIEW NWW





UNITED STATES DEPARTMENT OF THE INTERIOR NATIONAL PARK SERVICE

# NATIONAL REGISTER OF HISTORIC PLACES PROPERTY PHOTOGRAPH FORM

FOR NPS USE ONLY

RECEIVED APR 1 1 1975

DATE ENTERED MAY 2 8 1975

SEE INSTRUCTIONS IN HOW TO COMPLETE NATIONAL REGISTER FORMS

TYPE ALL ENTRIES -- LENCLOSE WITH PHOTOGRAPH

1 NAME

HISTORIC

AND/OR COMMON

St. Johnsbury Main Street Historic District

2 LOCATION

CITY, TOWN

St. Johnsbury

\_\_\_VICINITY OF

Caledonia

STATE

Vermont

3 PHOTO REFERENCE

PHOTO CREDIT

Courtney Fisher

DATE OF PHOTO

March 1975


**NEGATIVE FILED AT** 

Vermont Division of Historic Sites, Pavilion Building, Montpelier, Vt.

4 IDENTIFICATION

View looking north along Main Street toward the St. Johnsbury House (65) on the left and the Bank Block (30) on the right, with the Caledonia County Courthouse (33) on the extreme right.

VERMONT DIVISION OF HISTORIC SITES COUNTY Caledonia TOWN Off Johnshum SUBJECT Eastern Quenue DATE 2/15 FILE # 75-4-11 CREDIT COURTNEY FISHER





UNITED STATES DEPARTMENT OF THE INTERIOR NATIONAL PARK SERVICE

## NATIONAL REGISTER OF HISTORIC PLACES PROPERTY PHOTOGRAPH FORM

FOR NPS USE ONLY

RECEIVED APR 1 1 1975

MAY 2 8 1976

DATE ENTERED

SEE INSTRUCTIONS IN HOW TO COMPLETE NATIONAL REGISTER FORMS

TYPE ALL ENTRIES -- LENCLOSE WITH PHOTOGRAPH

1 NAME

HISTORIC

AND/OR COMMON

St. Johnsbury Main Street Historic District

2 LOCATION

CITY, TOWN

St. Johnsbury

\_\_\_VICINITY OF

Caledonia

STATE Vermont

3 PHOTO REFERENCE

PHOTO CREDIT Courtney Fisher

DATE OF PHOTO March 1975

NEGATIVE FILED AT Vermont Division of Historic Sites, Pavilion Building, Montpelier, Vt.

4 IDENTIFICATION


DESCRIBE VIEW, DIRECTION, ETC. IF DISTRICT, GIVE BUILDING NAME & STREET

PHOTO NO. 27 4/2

View of the 1867 Civil War Monument with the statue of "America" by Larkin Mead (32a).

INT: 2983-75

VERMONT DIVISION OF HISTORIC SITES COUNTY CALEDONIA TOWN St. Zelas SUBJECT COURT Square Monowment DATE 2/15 # 75-A-10 CREDIT COURTNEY FISHER





UNITED STATES DEPARTMENT OF THE INTERIOR NATIONAL PARK SERVICE

### NATIONAL REGISTER OF HISTORIC PLACES PROPERTY PHOTOGRAPH FORM

FOR NPS USE ONLY

APR 1 1 1975 RECEIVED

DATE ENTERED

MAY 2 8 1975

SEE INSTRUCTIONS IN HOW TO COMPLETE NATIONAL REGISTER FORMS TYPE ALL ENTRIES -- IENCLOSE WITH PHOTOGRAPH

NAME

HISTORIC

AND/OR COMMON

St. Johnsbury Main Street Historic District

LOCATION

CITY, TOWN

St. Johnsbury

VICINITY OF

COUNTY Caledonia STATE Vermont

**PHOTO REFERENCE** 

PHOTO CREDIT

Courtney Fisher

DATE OF PHOTO

March 1975

**NEGATIVE FILED AT** 

Vermont Division of Historic Sites, Pavilion Building, Montpelier, Vt.


**IDENTIFICATION** 

DESCRIBE VIEW, DIRECTION, ETC. IF DISTRICT, GIVE BUILDING NAME & STREET

28442

View looking southeast along Main Street at the Caledonia County Courthouse (33), the New England Telephone Building (34), South Congregational Church (35) and the St. Johnsbury Academy Buildings (36-39). INT: 2983-75

SITES OF HISTORIC COURTNEY VERMONT DIVISION U S





UNITED STATES DEPARTMENT OF THE INTERIOR NATIONAL PARK SERVICE

### NATIONAL REGISTER OF HISTORIC PLACES PROPERTY PHOTOGRAPH FORM

FOR NPS USE ONLY

RECEIVED APR 1 1 1975

DATE ENTERED

MAY 2 8 1975

SEE INSTRUCTIONS IN HOW TO COMPLETE NATIONAL REGISTER FORMS

TYPE ALL ENTRIES -- ENCLOSE WITH PHOTOGRAPH

1 NAME

HISTORIC

AND/OR COMMON

St. Johnsbury Main Street Historic District

2 LOCATION

CITY, TOWN

St. Johnsbury

\_\_\_VICINITY OF

COUNTY

Caledonia

STATE

Vermont

**3 PHOTO REFERENCE** 

PHOTO CREDIT

Courtney Fisher

DATE OF PHOTO

March, 1975

**NEGATIVE FILED AT** 

Vermont Division of Historic Sites, Pavilion Building, Montpelier, Vt.

4 IDENTIFICATION

DESCRIBE VIEW, DIRECTION, ETC. IF DISTRICT, GIVE BUILDING NAME & STREET


PHOTO NO.

29 %

View of the west (main) and south elevations of South Congregational Church (35).

INT: 2983-75

VERMONT DIVISION OF HISTORIC SITES COUNTY CALEDONIA TOWNST. JOHNSBUK SUBJECT SOUTH CONCREGATIONAL CHURC DATE A 25 - 11 CREDIT COURTNEY FISHER VIEW NOORTHEAST





> UNITED STATES DEPARTMENT OF THE INTERIOR NATIONAL PARK SERVICE

### NATIONAL REGISTER OF HISTORIC PLACES PROPERTY PHOTOGRAPH FORM

FOR NPS USE ONLY

RECEIVED APR 1 1 1975

MAY 2 8 1975 DATE ENTERED

SEE INSTRUCTIONS IN HOW TO COMPLETE NATIONAL REGISTER FORMS TYPE ALL ENTRIES -- ENCLOSE WITH PHOTOGRAPH

**NAME** 

HISTORIC

AND/OR COMMON

St. Johnsbury Main Street Historic District

LOCATION

CITY, TOWN

\_VICINITY OF St. Johnsbury

COUNTY

Caledonia

STATE

Vermont

**PHOTO REFERENCE** 

PHOTO CREDIT

Courtney Fisher

DATE OF PHOTO

March 1975

**NEGATIVE FILED AT** 

Vermont Division of Historic Sites, Pavilion Building, Montpelier, Vt.

**IDENTIFICATION** 

DESCRIBE VIEW, DIRECTION, ETC. IF DISTRICT, GIVE BUILDING NAME & STREET


PHOTO NO.

30 442

View of the south and east (main) elevations of the Hall-Farmer House (61).

INT: 2983-75

ERMONT DIVISION





UNITED STATES DEPARTMENT OF THE INTERIOR
NATIONAL PARK SERVICE

## NATIONAL REGISTER OF HISTORIC PLACES PROPERTY PHOTOGRAPH FORM

FOR NPS USE ONLY
RECEIVED APR 1 1 1975
DATE ENTERED MAY 2 8 1975

SEE INSTRUCTIONS IN HOW TO COMPLETE NATIONAL REGISTER FORMS

TYPE ALL ENTRIES -- ENCLOSE WITH PHOTOGRAPH

1 NAME

HISTORIC

AND/OR COMMON

St. Johnsbury Main Street Historic District

2 LOCATION

CITY, TOWN

St. Johnsbury

\_\_\_VICINITY OF

COUNTY

Caledonia

STATE

Vermont

3 PHOTO REFERENCE

PHOTO CREDIT

Courtney Fisher

DATE OF PHOTO

March 1975

**NEGATIVE FILED AT** 

Vermont Division of Historic Sites, Pavilion Building, Montpelier, Vt.

4 IDENTIFICATION

DESCRIBE VIEW, DIRECTION, ETC. IF DISTRICT, GIVE BUILDING NAME & STREET

View looking southwest across Main Street at nos. 12, 14 and 16 Main Street (57, 58 and 59).

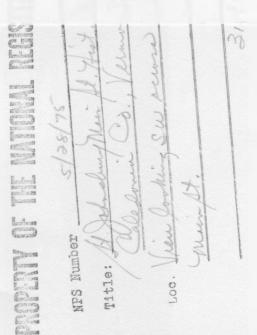
INT: 2983-75

VERMONT DIVISION OF HISTORIC SITES COUNTY Calledonia TOWN S& Johnson
SUBJECT 12 14 + 16 Main Street

DATE 2/75 FILE # 75-4-11

CREDIT COURTNEY FISHER

VIEW Southwest





VERMONT DIVE	SION OF HISTORIC SITES	
COUNTY Caled	onia TOWN St. Johnsbury List, Dist,	
SUBJECT 2+4	Main Street	
1	FILE #75-A-11	
CREDIT COUR	RTNEY FISHER	
MEW Mord	L	
\$ 18 months on the control of the security of the control of the second	Form No. 10-301a (Rev. 10-74)	
	UNITED STATES DEPARTMENT OF THE INTERIOR NATIONAL PARK SERVICE	FOR NPS USE ONLY
	NATIONAL REGISTER OF HISTORIC PLACES PROPERTY PHOTOGRAPH FORM	RECEIVED APR 1 1 1975  DATE ENTERED NAY 2 8 1975
	SEE INSTRUCTIONS IN HOW TO COMPLETE NAT TYPE ALL ENTRIES ENCLOSE W	
	1 NAME HISTORIC	
	AND/OR COMMON St. Johnsbury Main Street Historic I	District
nnanthty	2 LOCATION	
	CITY. TOWNVICINITY OF	Caledonia STATE Vermont
NPS Numb	3 PHOTO REFERENCE	
Title:	PHOTO CREDIT Courtney Fisher	DATE OF PHOTO March 1975
	NEGATIVE FILED AT  Vermont Division of Historic Sites, Pa	vilion Building, Montpelier, Vt.
Loc.	4 IDENTIFICATION	
n	DESCRIBE VIEW, DIRECTION, ETC. IF DISTRICT, GIVE BUILDING NAME & STREET  View looking northwest across Main Street at the Ti Charlotte Fairbanks Cottage (42).	nker House (43) and the



UNITED STATES DEPARTMENT OF THE INTERIOR NATIONAL PARK SERVICE

# NATIONAL REGISTER OF HISTORIC PLACES PROPERTY PHOTOGRAPH FORM

FOR NPS USE ONLY

RECEIVED APR 1 1 1975

DATE ENTERED

MAY 2 8 1975

SEE INSTRUCTIONS IN HOW TO COMPLETE NATIONAL REGISTER FORMS

TYPE ALL ENTRIES -- LENCLOSE WITH PHOTOGRAPH

1 NAME

HISTORIC

AND/OR COMMON

St. Johnsbury Main Street Historic District

2 LOCATION

CITY, TOWN

St. Johnsbury

\_\_\_VICINITY OF

COUNTY

Caledonia

STATE

Vermont

3 PHOTO REFERENCE

PHOTO CREDIT

Courtney Fisher

DATE OF PHOTO

March 1975

**NEGATIVE FILED AT** 

Vermont Division of Historic Sites, Pavilion Building, Montpelier, Vt.

4 IDENTIFICATION

DESCRIBE VIEW, DIRECTION, ETC. IF DISTRICT, GIVE BUILDING NAME & STREET

400

PHOTO NO. 33 0/42

View of the west (main) elevation of the Headmaster's House (40).

INT: 2983-75





A THE REPORT OF THE PARTY OF TH	
VERMONT	DIVISION OF HISTORIC SITES
COUNTYCa	ledonia TOWN NO DO 1/1
SUBJECT	Dranture,
DATE 2	75 FILE # 75-A-1/
CREDIT	COURTNEY FISHER
VIEW S	outh



APR | 7 1981

4

# PROPERTY OF THE NATIONAL PROCEED.

NPS	Number _	5/28/	75	le salved and the salved
Tit.	le:	Includ M	rin It.	Miller.
110	(Oak	come C	D. V.	mmt
	1/	family (	n.	
Loc	· View	. 1 R		· (41)
	eleve	in y	euncur.	and a second
				24242

UNITED STATES DEPARTMENT OF THE INTERIOR
NATIONAL PARK SERVICE

## NATIONAL REGISTER OF HISTORIC PLACES PROPERTY PHOTOGRAPH FORM

FOR NPS USE ONLY

RECEIVED APR 1 1 1975

DATE ENTERED MAY 2 8 1975

SEE INSTRUCTIONS IN HOW TO COMPLETE NATIONAL REGISTER FORMS

TYPE ALL ENTRIES -- ENCLOSE WITH PHOTOGRAPH

1 NAME

HISTORIC

AND/OR COMMON

St. Johnsbury Main Street Historic District

2 LOCATION

CITY, TOWN

St. Johnsbury

\_\_\_VICINITY OF

Caledonia

STATE Vermont.

3 PHOTO REFERENCE

PHOTO CREDIT

Courtney Fisher

**DATE OF PHOTO** 

March 1975

**NEGATIVE FILED AT** 

Vermont Division of Historic Sites, Pavilion Building, Montpelier, Vt.

4. IDENTIFICATION

DESCRIBE VIEW, DIRECTION, ETC. IF DISTRICT, GIVE BUILDING NAME & STREET View of the north (main) elevation of Brantview (41).

PHOTO NO. 34 0 € 12



UNITED STATES DEPARTMENT OF THE INTERIOR NATIONAL PARK SERVICE.

#### NATIONAL REGISTER OF HISTORIC PLACES PROPERTY PHOTOGRAPH FORM

RECEIVED APR 1 1 1975

DATE ENTERED MAY 2 8 1975

SEE INSTRUCTIONS IN HOW TO COMPLETE NATIONAL REGISTER FORMS

TYPE ALL ENTRIES -- ENCLOSE WITH PHOTOGRAPH

1 NAME

HISTORIC

AND/OR COMMON

St. Johnsbury Main Street Historic District

2 LOCATION

CITY, TOWN

St. Johnsbury

\_\_\_VICINITY OF

County Caledonia

STATE Vermont

3 PHOTO REFERENCE

PHOTO CREDIT

Courtney Fisher

DATE OF PHOTO

March 1975


**NEGATIVE FILED AT** 


Vermont Division of Historic Sites, Pavilion Building, Montpelier, Vt.

4 IDENTIFICATION

DESCRIBE VIEW, DIRECTION, ETC. IF DISTRICT, GIVE BUILDING NAME & STREET

View looking southwest along Park Street at the Edward Fairbanks House (44) and the Fairbanks-Turner House (46).







UNITED STATES DEPARTMENT OF THE INTERIOR NATIONAL PARK SERVICE

## NATIONAL REGISTER OF HISTORIC PLACES PROPERTY PHOTOGRAPH FORM

FOR NPS USE ONLY

RECEIVEDAPR 1 1 1975

DATE ENTERED

MAY 2 8 1975

SEE INSTRUCTIONS IN HOW TO COMPLETE NATIONAL REGISTER FORMS

TYPE ALL ENTRIES -- ENCLOSE WITH PHOTOGRAPH

1 NAME

HISTORIC

AND/OR COMMON

St. Johnsbury Main Street Historic District

2 LOCATION

CITY, TOWN

St. Johnsbury

\_\_\_VICINITY OF

COUNTY

Caledonia

STATE

Vermont

3 PHOTO REFERENCE

PHOTO CREDIT

Courtney Fisher

DATE OF PHOTO

March 1975

**NEGATIVE FILED AT** 

Vermont Division of Historic Sites, Pavilion Building, Montpelier, Vt.

4 IDENTIFICATION


DESCRIBE VIEW, DIRECTION, ETC. IF DISTRICT, GIVE BUILDING NAME & STREET

View of the north (main) and west elevations of the Edward Fairbanks House (44).

Note the bird house on the extreme right next to the pine tree.

INT: 2983-75

VERMONT DIVISION OF HISTORIC SITES
COUNTY Caledonia TOWN SY ATHM
SUBJECT 6 Park Syreet
DO TE 2/75 FILE # 75-A-9
CREDIT COURTNEY FISHER
VIEW SE





UNITED STATES DEPARTMENT OF THE INTERIOR NATIONAL PARK SERVICE

### NATIONAL REGISTER OF HISTORIC PLACES PROPERTY PHOTOGRAPH FORM

FOR NPS USE ONLY

RECEIVED APR 1 1 1975

DATE ENTERED MAY 2 8 1975

SEE INSTRUCTIONS IN HOW TO COMPLETE NATIONAL REGISTER FORMS

TYPE ALL ENTRIES -- ENCLOSE WITH PHOTOGRAPH

1 NAME

HISTORIC

AND/OR COMMON

St. Johnsbury Main Street Historic District

2 LOCATION

CITY, TOWN

St. Johnsbury

\_\_\_VICINITY OF

COUNTY

Caledonia

STATE V

Vermont

**3 PHOTO REFERENCE** 

PHOTO CREDIT

Courtney Fisher

DATE OF PHOTO

March 1975

NEGATIVE FILED AT


Vermont Division of Historic Sites, Pavilion Building, Montpelier, Vt.

4 IDENTIFICATION

DESCRIBE VIEW, DIRECTION, ETC. IF DISTRICT, GIVE BUILDING NAME & STREET

View of the west and north (main) elevations of no. 9 Park Street (45).

VERMONT DIVISION OF HISTORIC SITES COUNTY CARLACTE TOWN AL Johnshun SUBJECT TOATE STREET SUBJECT TO A STREET CREDIT COURTNEY FISHER VIEW MONTHEAST





UNITED STATES DEPARTMENT OF THE INTERIOR NATIONAL PARK SERVICE

#### NATIONAL REGISTER OF HISTORIC PLACES PROPERTY PHOTOGRAPH FORM

EOR NES USE ONLY

RECEIVEDAPR 1 1 1975

MAY 28 1975 DATE ENTERED

SEE INSTRUCTIONS IN HOW TO COMPLETE NATIONAL REGISTER FORMS TYPE ALL ENTRIES -- ENCLOSE WITH PHOTOGRAPH

NAME

HISTORIC

AND/OR COMMON

St. Johnsbury Main Street Historic District

**LOCATION** 

CITY, TOWN

St. Johnsbury

\_VICINITY OF

COUNTY Caledonia STATE Vermont

**PHOTO REFERENCE** 

PHOTO CREDIT

Courtney Fisher

DATE OF PHOTO March 1975

**NEGATIVE FILED AT** 


Vermont Division of Historic Sites, Pavilion Building, Montpelier, Vt.

**IDENTIFICATION** 

PHOTO NO. 38 4/2 DESCRIBE VIEW, DIRECTION, ETC. IF DISTRICT, GIVE BUILDING NAME & STREET View of the north (main) and west elevations of the Fairbanks-Turner House (46).

INT: 2983-75

HISTORIC SITES 0 e donia VERMONT DIVISION 1 B EW





UNITED STATES DEPARTMENT OF THE INTERIOR NATIONAL PARK SERVICE

## NATIONAL REGISTER OF HISTORIC PLACES PROPERTY PHOTOGRAPH FORM

FOR NPS USE ONLY

RECEIVED APR 1 1 1975

DATE ENTERED MAY 2 8 1975

SEE INSTRUCTIONS IN HOW TO COMPLETE NATIONAL REGISTER FORMS

TYPE ALL ENTRIES -- ENCLOSE WITH PHOTOGRAPH

1 NAME

HISTORIC

AND/OR COMMON

St. Johnsbury Main Street Historic District

2 LOCATION

CITY, TOWN

St. Johnsbury

\_\_\_VICINITY OF

County Caledonia

STATE Vermont

39 442

3 PHOTO REFERENCE

PHOTO CREDIT

Courtney Fisher

DATE OF PHOTO March 1975


**NEGATIVE FILED AT** 


Vermont Division of Historic Sites, Pavilion Building, Montpelier, Vt.

4 IDENTIFICATION

DESCRIBE VIEW, DIRECTION, ETC. IF DISTRICT, GIVE BUILDING NAME & STREET

View of the north (main) elevation of the South Congregational Manse (52).







UNITED STATES DEPARTMENT OF THE INTERIOR
NATIONAL PARK SERVICE

### NATIONAL REGISTER OF HISTORIC PLACES PROPERTY PHOTOGRAPH FORM

FOR NPS USE ONLY

RECEIVEDAPR 1 1 1975

DATE ENTERED

MAY 2 8 1975

SEE INSTRUCTIONS IN HOW TO COMPLETE NATIONAL REGISTER FORMS

TYPE ALL ENTRIES -- LENCLOSE WITH PHOTOGRAPH

1 NAME

HISTORIC

AND/OR COMMON

St. Johnsbury Main Street Historic District

2 LOCATION

CITY, TOWN St. Johnsbury

\_\_\_VICINITY OF

Caledonia

STATE

Vermont

3 PHOTO REFERENCE

PHOTO CREDIT Courtney Fisher

DATE OF PHOTO March 1975


NEGATIVE FILED AT Vermont Division of Historic Sites, Pavilion Building, Montpelier, Vt.

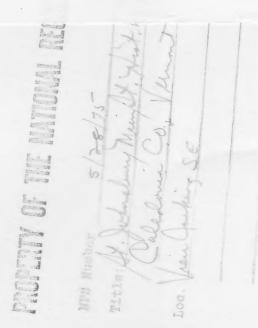
4 IDENTIFICATION

DESCRIBE VIEW, DIRECTION, ETC. IF DISTRICT, GIVE BUILDING NAME & STREET

PHOTO NO. 40 of fr

View looking southeast across Belvidere Street at the two Gothic Revival style cottages located at nos. 4 and 6 Belvidere Street (51 and 50).







UNITED STATES DEPARTMENT OF THE INTERIOR NATIONAL PARK SERVICE

### NATIONAL REGISTER OF HISTORIC PLACES PROPERTY PHOTOGRAPH FORM

FOR NPS USE ONLY

APR 1 1 1975

RECEIVED

MAY 2 8 1975

SEE INSTRUCTIONS IN HOW TO COMPLETE NATIONAL REGISTER FORMS

TYPE ALL ENTRIES -- ENCLOSE WITH PHOTOGRAPH

1 NAME

HISTORIC

AND/OR COMMON

St. Johnsbury Main Street Historic District

2 LOCATION

CITY, TOWN

St. Johnsbury

\_\_\_\_VICINITY OF

Caledonia

STATE Vermont

3 PHOTO REFERENCE

PHOTO CREDIT

Courtney Fisher

DATE OF PHOTO Marc

March 1975

NEGATIVE FILED AT

Vermont Division of Historic Sites, Pavilion Building, Montpelier, Vt.

4. IDENTIFICATION

DESCRIBE VIEW, DIRECTION, ETC. IF DISTRICT, GIVE BUILDING NAME & STREET

PHOTO NO.

41 1/42

View looking south across Western Avenue at nos. 14 and 16/18 Western Avenue (54 and 55).

INT: 2983-75


VERMONT DIVISION OF HISTORIC SITES

COUNTY Ca edania town Statabashy
SUBJECT 12 + 14/16 Western Avenue

DATE 2/25 FILE #75-A-9

CREDIT COURTNEY FISHER

VIEW SOUTH





UNITED STATES DEPARTMENT OF THE INTERIOR NATIONAL PARK SERVICE

#### NATIONAL REGISTER OF HISTORIC PLACES PROPERTY PHOTOGRAPH FORM

FOR NPS USE ONLY

RECEIVED APR 1 1 1975

DATE ENTERED MAY 2 8 1975

SEE INSTRUCTIONS IN HOW TO COMPLETE NATIONAL REGISTER FORMS

TYPE ALL ENTRIES -- ENCLOSE WITH PHOTOGRAPH

1 NAME

HISTORIC

AND/OR COMMON

St. Johnsbury Main Street Historic District

2 LOCATION

CITY, TOWN

St. Johnsbury

\_\_\_VICINITY OF

COUNTY

Caledonia

STATE Vermont

3 PHOTO REFERENCE

PHOTO CREDIT Courtney Fisher


DATE OF PHOTO March 1975


NEGATIVE FILED AT Vermont Division of Historic Sites, Pavilion Building, Montpelier, Vt.

4 IDENTIFICATION

DESCRIBE VIEW, DIRECTION, ETC. IF DISTRICT, GIVE BUILDING NAME & STREET

View of the north (main) elevation of the B.P.O.E. Lodge/Pinehurst (56).







UNITED STATES DEPARTMENT OF THE INTERIOR NATIONAL PARK SERVICE

# NATIONAL REGISTER OF HISTORIC PLACES PROPERTY PHOTOGRAPH FORM

FOR NPS USE ONLY

RECEIVED JUN 1 0 1975

DATE ENTERED

SEE INSTRUCTIONS IN HOW TO COMPLETE NATIONAL REGISTER FORMS

TYPE ALL ENTRIES -- ENCLOSE WITH PHOTOGRAPH

1 NAME

HISTORIC

St. Johnsbury Main Street Historic District - Amendment

AND/OR COMMON

2 LOCATION

CITY, TOWN

St. Johnsbury

\_\_\_\_VICINITY OF

COUNTY Caledonia

STATE Vermont

3 PHOTO REFERENCE

PHOTO CREDIT Courtney Fisher

DATE OF PHOTO May 1975

**NEGATIVE FILED AT** 


Vermont Division for Historic Preservation


4 IDENTIFICATION

DESCRIBE VIEW, DIRECTION, ETC. IF DISTRICT, GIVE BUILDING NAME & STREET

PHOTO NO. 1 43

View looking east along Eastern Avenue from the intersection of Eastern Avenue and Main Street toward the Chateauesque configuration of former St. Johnsbury Hospital. Y.M.C.A. is in center of photograph with roof of St. John's Rectory between Y.M.C.A. and former hospital.







UNITED STATES DEPARTMENT OF THE INTERIOR NATIONAL PARK SERVICE

#### NATIONAL REGISTER OF HISTORIC PLACES PROPERTY PHOTOGRAPH FORM

FOR NPS USE ONLY RECEIVED JUN 1 0 1975

DATE ENTERED

SEE INSTRUCTIONS IN HOW TO COMPLETE NATIONAL REGISTER FORMS TYPE ALL ENTRIES -- ENCLOSE WITH PHOTOGRAPH

NAME

HISTORIC St. Johnsbury Main Street Historic District - Amendment

AND/OR COMMON

**LOCATION** 

CITY, TOWN St. Johnsbury VICINITY OF

COUNTY Caledonia

DATE OF PHOTO

STATE Vermont

**PHOTO REFERENCE** 

PHOTO CREDIT Courtney Fisher NEGATIVE FILED AT


Vermont Division For Historic Preservation


**IDENTIFICATION** 

2 0/3 PHOTO NO. DESCRIBE VIEW, DIRECTION, ETC. IF DISTRICT, GIVE BUILDING NAME & STREET View looking north across Prospect Street at main (southwest) and southeast elevations of St. John's Rectory.

INT: 2983-75

May 1975







UNITED STATES DEPARTMENT OF THE INTERIOR NATIONAL PARK SERVICE

#### NATIONAL REGISTER OF HISTORIC PLACES PROPERTY PHOTOGRAPH FORM

FOR NPS USE ONLY RECEIVED JUN 1 0 1975 DATE ENTERED

SEE INSTRUCTIONS IN HOW TO COMPLETE NATIONAL REGISTER FORMS TYPE ALL ENTRIES -- ENCLOSE WITH PHOTOGRAPH

NAME

HISTORIC

St. Johnsbury Main Street Historic District - Amendment

AND/OR COMMON

LOCATION

CITY, TOWN

St. Johnsbury

VICINITY OF

COUNTY

STATE

PHOTO NO.

3 4/3

Caledonia

DATE OF PHOTO

Vermont

**PHOTO REFERENCE** 

PHOTO CREDIT

Courtney Fisher

NEGATIVE FILED AT

Vermont Division For Historic Preservation

**IDENTIFICATION** 

DESCRIBE VIEW, DIRECTION, ETC. IF DISTRICT, GIVE BUILDING NAME & STREET

View looking south across Prospect Street at main (northeast) and

northwest elevations of former St. Johnsbury Hospital.

INT: 2983-75

May 1975

