Na Inv

OMB No.	1024-0018
Expires	10-31-87

National Par	rk Service				For NPS use only	
Nationa	I Registe	r of Hist	oric Pla	aces	received FEB	5 1987
Invento	ry—Nomi	nation F	orm		date entered	
	s in <i>How to Comple</i> —complete applicat		ter Forms		MA	K 6 198
1. Nam						
historic	Copple, Simp	son, House	No. of		features: 1	
and or common	Same		noof	non-contribut	ing features:	1
2. Loca	ation					
street & number	911 Montello	Avenue			<u>N∕A</u> not for pub	lication
city, town	Hood River	N/A vie	inity of Seco	nd Congressiona	al District	
state	Oregon	code 41	county H	ood River	code	027
3. Clas	sification					
Category district building(s)	Ownership public _X_ private	Status _X occupi unocc		Present Use agriculture commercial	museur park	n
structure site object	both Public Acquisition _N/Ain process _N/Abeing considere	_X yes: re	e stricted	educational entertainment government industrial military	_X private religiou scientif transpo other:	s ic
4. Own	er of Prop	erty				
name	Stephen Datno	off				
street & number	911 Montello	Avenue				
city, town	Hood River	N/A_ vic	inity of	stat	te Oregon 970	31
5. Loca	ntion of Le	gal Des	criptio	n		
courthouse, regis	stry of deeds, etc.	Hood Riv	ver County	Courthouse		
street & number		N/A		·		
city, town		Hood Riv	er	stat	e Oregon 9703	1
6. Repr	resentatio	n in Exis	iting S	urveys	-	_
	de Inventory of c Proeprties		has this prope	rty been determined	eligible? ye	es _X_ no
date 1986	<u></u>			federal _X	state county	local

depository for survey records State Historic Preservation Office, 525 Trade Street_SE

state Oregon 97310

Salem

citv.	town

7. Description

Condition excellent deteriorated good ruins fair unexposed	Check one unaltered altered	Check one _X_ original site moved date	N/A
--	-----------------------------------	--	-----

Describe the present and original (if known) physical appearance

The Copple House is located on a corner lot high on the bluff overlooking the Columbia River and downtown area of Hood River. This single family residence is located in the Waucoma Park Addition, recorded in the Hood River County Records in 1900. The property was originally part of the Donation Land Claim of Nathaniel Coe.

Exterior

The house plan is a large square mass with projecting wings, and a wrap-around porch. The overall square is about 30 x 30 feet. Two and one-half stories in height, the main volume is covered by a hipped roof. The two and one-half story projecting wings on the Montello Avenue (north) elevation and the 10th Street (west) elevation have gabled roofs which intersect the main hip. On the southeast side of the building there is another two and one-half story gabled section, however, it is flush with the face of the house. On the southwest side of the building is a one-story section of the house under a hipped roof measuring approximately 19 feet long by 16 feet wide. This section of the house, though appearing on the 1909 Sanborn Fire Insurance Maps, is different in scale and design from the rest of the house. A brick facing on the west and south side of this portion of the house indicates that there may have been some later alteration, though the main structure appears to have been built within the historic period of significance.

The current Colonial Revival-style porch appears on the 1928 Sanborn maps and thus is within the historic period of significance, though it may not be the original porch. The 1909 Sanborn map indicates a slightly different porch configuration, one that does not project beyond the face of the house as does the current porch. The porch has clearly acquired significance in its own right, and thus the owner has chosen to restore the porch to match the existing.


The two-story, wrap-around porch located on the northwest corner of the house has round porch columns which are set on square brick pedestals at the ground level. The porch railing is simple and has square balusters. The second story porch rail has square porch posts which are topped with a ball-shaped ornament and square balusters. Currently, the two story porch is undergoing rstoration to match its existing design.

Continued

National Register of Historic Places Inventory—Nomination Form

Continuation sheet SIMPSON COPPLE HOUSE

Item number



Page

The house is covered with shiplap siding and finished with corner boards. The gabled ends on Montello and 10th Street are covered with square wood shingling and one horizontal row of round shingles as decorative accent. Each of these gabled ends are also ornamented by a round-arched windows with decorative face and a curvilinear gingerbread pattern in the tip. Below the eave is a wide architrave. The corners of the Montello Street wing are clipped to create a bay window off the living room. The corner is decorated with scroll bracketing and a round pendant.

The main entry door to the house is a compatible but non-original multi-paned glass door with transom above. Windows are primarily one over one double hung with a few exceptions; the west picture window was a later addition. The current owner plans to restore this window to the original which was a pair of double hung windows. Also the two pair of sixteen paned fixed windows on the rear section of the 10th Street elevation differ from others in the house.

The roof material is three tab asphalt shingles. The foundation is a rough textured cast stone under the main house and concrete slab under the rear addition. The central chimney, as shown in historic photo #16 dated approximately 1910, shows corbelling which has subsequently deteriorated due to weathering.

The house is in very sound condition except for the rear section of the house which has foundation and drainage problems. Also fire damage has occurred on the interior of this portion of the building.

The garage/shed is located approximately eight feet south of the existing south wing of the house and is in the far southeast corner of the property. It is rectangular in plan, approximately 18' in length (E.- W.) and 16' in width (N.-S.). The garage/shed was likely constructed between 1909 and 1928 as the 1928 Sanborn map indicates a building at this location of approximately this size The 1909 Sanborn, however, indicates a somewhat different configuration shifted to the west which was perhaps an earlier carraige house. The garage is covered with shiplap siding. The garage shed is of wood stud construction and has a concrete slab floor. Its entry faces west and has three wood and glass paneled doors which swing open for auto entry and an additional identical single door for alternative entry. The doors have a four paned glass window over three wood panels.

7

National Register of Historic Places Inventory—Nomination Form

Continuation sheet SIMPSON COPPLE HOUSE

Item number

7



INTERIOR

The floor plan layout is simple and the main square of the house is basically divided into four sections, each being a designated room. On the ground floor to the northwest is the main entry and stairway leading to the second floor. To the northeast is the living room with projecting bay. To the southeast is the dining room, and to the southwest is what may have been the original kitchen. The rear or south wing of the house may have been the summer kitchen originally and is currently the kitchen in the house.

The major decorative features on the ground floor are the stairway balustrade and end post. The stairway is U shaped with three steps on the ground level gracefully welcoming one to ascend. The chamfered stair posts are ornamented with garland wreaths. Balusters are turned and the balustrade and steps have a clear wood finish. The fireplace is located in the living room, and it is on an 45 degree angle in the southwest corner of the room. The wood mantel is simple and elegant, enhanced by the maroon colored tile face and hearth. Above and attached to the mantel is a two section beveled mirror. The original picture molding, wood base boards, wood paneled doors and steel and enameled hardware still exists in most of the house. The wood floors in the living and dining room have been covered with a modern linoleum but the original wood floor exists in most of the other rooms on the first and second floor.

The second floor has three bedrooms and a bath which is located on the southwest portion of the house. Original colored pattered linoleum inset in the wood floors of all three bedrooms is a flavorful and special decorative feature of the Copple House.

8. Significance

PeriodAreas of Significance—Cprehistoricarcheology-prehistoric1400-1499archeology-historic1500-1599agriculture1600-1699architecture1700-1799art1800-1899commerceX1900communications	community planning conservation economics education engineering exploration/settlement	military music philosophy politics/government	 religion science sculpture social/ humanitarian theater transportation other (specify)
---	--	--	---

Builder/Architect

Unknown

Statement of Significance (in one paragraph)

1906

Specific dates

The Simpson Copple House, constructed in 1906, is the best preserved vernacular Queen Anne style residence of seven in Hood River, Oregon dating from the early 20th century. It occupies a site on the bluff overlooking the Columbia River at the southeast corner of the intersection of Montello Avenue and 10th Street in the Waucoma Addition to the city. The two and one-half story house is distinctive among comparable examples locally because of its size, the quality of detail work in gable ends, and because of its overall state of preservation. It meet National Register Criterion C.

The house displays the asymmetrical massing, combination of hip and gable roof forms, varied window groupings and patterned shingle cladding in gable ends which typify the vernacular, or belated Queen Anne style. The body of the house is clad with drop, or channel siding. An especially fine gable ornament of curvilinear tracery and spindlework, and the gable lunettes surrounded by scrolled tabernacle frames, are noteworthy. A prominent exterior feature is the angular wrap-around veranda at the northwest corner which has seven Tuscan columns supporting a classical entablature and balustraded upper deck. The Colonial Revival-style veranda, an early modification of the original corner porch, apparently, is in the process of being restored. It appears to have been in place by about 1910.

Noteworthy features of the interior are the staircase and a ceramic tile fireplace surround and chimneypiece with mirrored overmantel. Baseboards, window and door trim, door hardware and picture molding are intact. Minor alterations and losses are those associated with the lean-to kitchen on the south end, substitution of a picture window for paired windows in the west elevation, and deterioration of the central brick chimney which originally had a corbelled cap. The detached shed/garage at the south end of the property is believed to date from the period 1909-1928, but is not counted as a contributing feature.

While significant primarily as a locally distinctive example of vernacular architecture, the property is noteworthy also for its association with its original occupant. The house is believed to have been built for land speculator Robert Rand, but it was sold shortly after its construction to Simpson S. Copple (1842-1933), a pioneer Hood River fruit grower who arrived in the Valley in 1886 and prospered in the orchard industry which he did so much to develop locally. Copple occupied the house from 1906 to the time of his death in 1933. There are no other buildings in Hood River more importantly associated with Copple. The house remained in the ownership of his heirs until 1947.

The Queen Anne style of architecture was a popular style of the late Victorian era. "The Queen Anne style was inspired by the manor houses of the English

9. Major Bibliographical References

Sanborn Maps, Portland State University Library. Hood River County Deed Records. Coon, Mrs. D. M., <u>History of Early Pioneer Families of Hood River, Oregon</u>. Oregon Historical Society, Portland, Oregon. n.d.

10. Geographical Data

Acreage of nominated property <u>less than one</u> Quadrangle name <u>Hood River</u>, <u>Oregon</u>-Washington UTM References

Quadrangle scale __1:62500_

A 110 6 115 21510 510 612 11510 Zone Easting Northing C 1

 B
 L
 L
 L
 L
 L
 L
 L
 L
 L
 L
 L
 L
 L
 L
 L
 L
 L
 L
 L
 L
 L
 L
 L
 L
 L
 L
 L
 L
 L
 L
 L
 L
 L
 L
 L
 L
 L
 L
 L
 L
 L
 L
 L
 L
 L
 L
 L
 L
 L
 L
 L
 L
 L
 L
 L
 L
 L
 L
 L
 L
 L
 L
 L
 L
 L
 L
 L
 L
 L
 L
 L
 L
 L
 L
 L
 L
 L
 L
 L
 L
 L
 L
 L
 L
 L
 L
 L
 L
 L
 L
 L
 L
 L
 L
 L
 L
 L
 L
 L
 L
 L
 L
 L
 L
 L
 L
 L
 L
 L
 L
 L
 L
 L
 L
 L
 L
 L
 L
 L
 L
 L
 L
 L
 L
 L
 L
 L
 L
 L
 L
 L
 L
 L
 L
 L</t

Verbal boundary description and justification The nominated property is located in NW^{$\frac{1}{4}$} Sec. 36, Township 3N, Range 10E, Willamette Meridian, and occup s Lots 10, 11 and 12 of Block 2, Waucoma Park Addition to the City of Hood River, in Hood River County, Oregon. It is otherwise described as Tax Lot 10500.

	NI / A	aada			·
state	N/A	code	county		code
state	N/A	code	county		code
11. For	m Prep	ared B	<u>y</u>	- 	
name/title	Karen Zis	man and Barb	ara Grimala		
organization	Historic I	Dimensions C	onsulting	date	August 14, 1986
street & number	8949 SW 9	th Drive		telephone	(503) 234-4801
city or town	Portland			state	Oregon 97219
12. Sta	te Hist	oric Pre	eservatio	n Offic	er Certification
	_ national	state		Historic Prese	rvation Act of 1966 (Public Law 89-
65), I hereby non according to the c	_ national I State Historic ninate this prop criteria and proc	Preservation Off erty for inclusion cedures set forth	local	Historic Presentister and certif	vation Act of 1966 (Public Law 89– y that it has been evaluated
As the designated 655), I hereby non according to the o State Historic Pre	national State Historic ninate this prop criteria and proc servation Office	state Preservation Off erty for inclusion cedures set forth er signature	<u>X</u> local licer for the National n in the National fig	ister and certif	vation Act of 1966 (Public Law 89- y that it has been evaluated M date Janaury 27, 1987
As the designated 65), I hereby non according to the o State Historic Pre- itle For NPS use o I hereby cer	<u>national</u> d State Historic ninate this prop criteria and prod servation Office Deputy Sta		<u>X</u> local ficer for the National n in the National fig by the National Pa	pister and certif Service Officer pister	y that it has been evaluated
As the designated (65), I hereby non (ccording to the c State Historic Pre (tte For NPS use c I hereby cer	_ national d State Historic ninate this prop criteria and prod servation Office Deputy Sta only rtify that this pro-		<u>X</u> local ficer for the National in the National Fe by the National P Preservation	pister and certif Service Officer pister	y that it has been evaluated M date Janaury 27, 1987

National Register of Historic Places Inventory—Nomination Form



Continuation sheet SIMPSON COPPLE HOUSE Item number 8 Page 2

architect Richard Norman Shaw (1831-1912) and was introduced to the United States by the Philadelphia Centennial Exhibition of 1876 where the British government buildings in this style were among the most popular structures. In Oregon, as in other states, industrialization created a new monied generation. To display their wealth, leading citizens built the fanciest, largest houses they could afford."² Typical also of the Queen Anne style was the use of pattern books to supply ideas for plan and ornament that "fanned the desire for splendor and individualism in design."³ The Copple House may have been a speculative venture planned with the use of available pattern books.

Prior to the 1880s, Hood River was accessible mainly through steamers on the Columbia River, a fact which inhibited settlers from coming to the Hood River Valley to farm. In 1882 the Oregon Railway and Navigation Company completed its line connecting Portland to Walla Walla, Washington. This allowed for easier access into the rich farmlands of the Hood River area.⁴ Simpson Copple was one of the earlier settlers to take advantage of this new access and arrived in Hood River on October 10, 1886. Another pioneer migrating to Hood River at about the same time was Robert Rand. Entrepreneur and speculator, Rand would eventually purchase and sell the property at 911 Montello Avenue to Copple. (continued)

National Register of Historic Places Inventory—Nomination Form

Continuation sheet	SIMPSON COPPLE HOUSE	Item number	8	Page 3

Simpson Copple came to Oregon from the Midwest. He was born in Marion County, Illinois on July 12th. 1842. As a young man he fought in the Civil War and later obtained an honorable discharge in Vicksburg on August 15, 1864. He went on to Indianapolis where he attended school studying to become a teacher. Subsequently, he taught and farmed in various places in Illinois. He remained in Illinois until 1886 when he sold his property and came west to Hood River with his wife Alice, formerly Alice F. Williamson. (5)

Simpson Copple took advantage of the new industry of fruit growing and went on to become one of the more prominent farmers in the valley. Fruit growing, particulary apples and pears would develop into one of the major exports from the valley and Copple proved to be a forerunner in the field. (6) Copple moved to the Copple house at the present location after he became a success as a farmer. The site overlooks the Columbia River and would seem a logical choice for Copple to invest his money and display his wealth and sense of achievement.

Simpson S. Copple purchased the property from Robert Rand who also was a significant contributor to Hood River history. The services of Robert Rand were used to sell plots of land, and he also gambled on the future of Hood River. Rand was active in helping to plat the townsite in 1891 and in the selling of many lots in Waucoma Park Addition which included 911 Montello Street. He probably never envisioned that the development of agricultural production of apples, strawberries and pears would bring such wealth to the Hood River valley when he first moved to the area. In 1904 Rand built the Wau Gwin-Gwin hotel on the falls at the present site of the Columbia Gorge Hotel, just one and one half miles west of Hood River along the Columbia River. (7)

The Copple House may have some historical connection with the Hibbard House located at 813 Montello, one block east. The Hibbard House may also have been a speculative venture. It shares almost exactly the same floor plan and similar detailing to the Copple House. As described in the comparative analysis section of this document below, the Hibbard House has been covered with a non-compatible siding diminishing its integrity at this time. The original shiplap siding is intact underneath the pressed wood board siding.

In conclusion, the Copple house is a vivid reminder of two facets of Hood River history: the role of the pioneer families that shaped the agricultural history of the valley and as a strong reflection of the Vernacular Queen style so very popular in rural Oregon communities at the late 19th and early 20th century.

National Register of Historic Places Inventory—Nomination Form



Continuation sheet SIMPSON COPPLE HOUSE Item number 8 Page

COMPARATIVE ANALYSIS

The Copple House is one of seven Vernacular Queen Anne style buildings located in Hood River. Thorough research was conducted to locate all Vernacular Queen Anne style buildings for comparison of historic architectural quality and integrity with the Copple House in Hood River. After analysis it is the contention of this Nomination that the Copple House is the best preserved example of the Vernacular Queen Anne style in Hood River. The other six buildings of this style are as follows:


1) <u>313 W. Eugene, Hood River</u> Located uphill from the Columbia River, date of construction is unknown, one and one half stories. modified version of Vernacular Queen Anne. This single family residence has a hipped roof with intersecting gabled wing. The hip is surmounted by a central hipped semi-circular dormer. The front porch has double rounded columns. Alterations include a shed wing to the west and a west side addition. This house differs significantly in scale and plan form 911 Montello. It is somewhat reminiscent of the Queen Anne Cootage style. and its modifications are not in keeping with the Vernacular Queen Anne style. There are no known historic associations at this time.

2) <u>425 Prospect. Hood River</u> - Located uphill from river, date of construction is unknown, two and one half stories, modified version of the Vernacular Queen Anne style. This single family residence has a cross gable with large projecting front wing, a second story rounded bay over the main entry and a semi circular front porch. Alterations include non-compatible window changes in the east side gable and the addition on first floor of the east elevation. The building plan is considerably different in layout then 911 Montello. There are no known historic associations at this time.

3)<u>311 Montello, Hood River</u> - Owner: Bruce and Susan Shaull Located just east of 911 Montello, date of construction is approximately 1908, two and one half stories. This single family residence has a main square volume with hipped roof intersected by two bay wings with gabled roofs. A wraparound porch with hipped roof and turned posts surmounts the northwest corner of the house. The building has been significantly compromised by the addition of pressed masonite siding over the original siding. The original back porch has been removed. Alterations also include the remodeling of the kitchen and family room. There are no known historic association at this time. (8)

National Register of Historic Places Inventory—Nomination Form

Continuation sheet SIMPSON COPPLE HOUSE Item number



8

4) <u>813 Montello, Hood River</u> - Owner: William Gatchell Located one block east of 911 Montello, date of construction is 1901 (9), two and one half stories. This single family residence has a main square volume with two projecting gabled wings. The bays have clipped corners on the ground floor. A wraparound porch is located on the northwest corner of the house. The floor plan is virtually the same as 911 Montello though the house has some minor modifications for the conversion of a portion of the second floor into an apartment. Also the main entry of the house was partially closed off to allow for a separate entry to the second floor.

Detailing such as the round porch posts and the rounded arched window in the gable end is similar to that of the Copple House. The house has been comprimised by the addition of a non-compatible wood siding over the original shiplap siding. An elongated shed has been enclosed on the southwest portion of the house creating a very disproportionate scale to the west elevation of the house. The house is associated with Henry J. Hibbard, prominent businessman and skillful farmer of Wasco County. Hibbard was the building's first owner.

5)821 Oak Street. Hood River - Located west of downtown near the Columbia River, date of construction is unknown, two and one half stories. This single family residence is of a rectangular plan with one projecting gable bay. The front porch has been modified and is awkward in scale and proportion with the house. The rear section of the house appears to have been added or modified. The house is painted a non-compatible purple.

6)601 Oak Street, Hood River - Owner: Eric Skemp

Located just west of downtown near the Columbia River, date of construction is unknown, two and one half stories, Vernacular Queen Anne/Vernacular Gothic style. This single family residence has two gabled wings projecting from a truncated hipped volume. Detailing is far simpler than the other Vernacular Queen Anne style buildings in Hood River and might be categorized as Vernacular Gothic style due to its simple farmhouse type appearance. A stone foundation and two story bay window are distinguishing features of this house. The two story bay may have been added later. Continuation sheet

United States Department of the Interior National Park Service

National Register of Historic Places Inventory—Nomination Form



Item number

8

Page 5a

COPPLE, SIMPSON, HOUSE 911 Montello Avenue Hood River County Oregon

Simpson Copple and the Hood River Valley Orchard Industry - A Summary Review

The community of Hood River was incorporated in 1894 and grew at a slow but steady pace until the advent of the orchard industry shortly before the turn of the century. The primary fruit crops of the area were apples, pears and strawberries. Nathaniel Coe had introduced apples to the Hood River Valley as early as 1851, and Thomas Coon introduced strawberries in 1883.⁴

The Hood River Apple Growers Association, organized in 1903, had a major impact on the success of the local fruit industry. The association developed standards of culture, packing, shipping and marketing for the fledgling industry. The efforts of the Apple Growers Association were so successful that by 1906 apple growing was a lucrative venture for farmers. Hood River apples were shipped down the Columbia River from the port of Hood River to destinations in the eastern United States, Europe and China. The Hood River Valley was described in a brochure published by the local Commercial Club in 1907 as "...the greatest apple-growing section of the Great Pacific Northwest." The industry began with two box car loads in 1900 and grew to over 4,000 car loads by 1924.

Simpson Copple played an important role in the expansion of the industry. When he arrived in the area in 1886, he settled first at Odell, just southwest of the city of Hood River, and there established an apple orchard. After decades of successful operation, Copple moved into the city in 1907. He continued farming, however, until about 1911 or 1912. He had contributed substantially to the rise of apple growing as a base industry of the valley by his early and assiduous efforts.⁶

D. W. Powers, Deputy

State Historic Preservation Officer


January 30, 1987

National Register of Historic Piaces Inventory—Nomination Form



Continuation she	SIMPSON	COPPLE HOUSE	item number	8	Page	6
		FUC	DINOTES			
1		es of Rand and Cor r, Oregon, File 2		Historical	Museum	
2		salind, <u>Architectu</u> nal Book Center, 1			Oregon:	
3	Ibid.					
4)		County Archives o riter's project A, egon.				
5)		D.M., <u>History of</u> gon, Oregon Histo				
6)	Hood River	• Historical Museu	m Files, op. cit			
7)	Ibid.					
8)	Oral inter Karen Zism	view with Bruce S an.	haul on August 1	0, 1986 com	nducted	
9)	Hood River	County Deed Book	30, p. 336			
		OTHER_REFE	RENCE MATERIAL			
1)		ps, Portland Stat , 1909, 1913, 192		rtland, Ore	egon,	
2)	"A Histori	cal Sketch WPA Pr	oject", Hood Riv	er County,	Oregon.	
3)	Hood River Courthouse	County Records a	nd Deed Books, H	ood River (County	
4)	Wasco Coun	ty Records and De	ed Books, Wasco	County, Ore	egon.	

National Register of Historic Places Inventory—Nomination Form



9

Item number

COPPLE, SIMPSON, HOUSE 911 Montello Avenue Hood River County Oregon

Continuation sheet

Shaver, F. A., <u>An Illustrated History of Central Oregon</u> (Spokane, Washington: Western Historical Publishing Company, 1905), 311.

History of Hood River County (Hood River, Oregon: Hood River Historical Society, 1982.

Commercial Club of Hood River, "A Brief Description of the Hood River Valley: Finest Fruit Growing District in the World," Hood River, Oregon, 1907.

