Form No. 10-300 REV. (9/77)

UNITED STATES DEPARTMENT OF THE INTERIOR NATIONAL PARK SERVICE

NATIONAL REGISTER OF HISTORIC PLACES INVENTORY -- NOMINATION FORM

Frankfort

	- C
FOR NPS USE ONI	

RECEIVED JAN 2 9 1980

Kentucky

DATE ENTERED

APR / 1980

NAME				
HISTORIC	Exp	anded		
	reet District, 31 6-	-328 Block		
AND/OR COMMON	C			
	of Louisville, Mai	n Street District		
LOCATION		`		
STREET & NUMBER	224 220 Magt Mai	n Ctwoot		
CITY, TOWN	, 324, 328 West Mai	II SLIEEL	NOT FOR PUBLICATION CONGRESSIONAL DISTRI	СТ
Louisvil	le	VICINITY OF	3 and 4	
STATE		CODE	COUNTY	CODE
Kentucky CLASSIFICAT)21	Jefferson	111
CATEGORY	OWNERSHIP	STATUS	PRESI	ENT USE
	PUBLIC		AGRICULTURE	MUSEUM
	PRIVATE BOTH	UNOCCUPIED WORK IN PROGRESS	<u>X</u> COMMERCIAL	-PARK
SITE	PUBLIC ACQUISITION			PRIVATE RESIDEN
OBJECT	IN PROCESS	YES: RESTRICTED	GOVERNMENT	SCIENTIFIC
_	BEING CONSIDERED	X YES: UNRESTRICTED	INDUSTRIAL	TRANSPORTATION
		NO	MILITARY	OTHER:
OWNER OF P	ROPERTY /			
- NAME Actor's T	V	2. * 2.		
STREET & NUMBER				
	est Main Street			
CITY, TOWN	and a second		STATE	1
Louisvill	e	VICINITY OF Kentuck	y 40202	(continued)
LOCATION O	F LEGAL DESCR	IPTION		
COURTHOUSE, REGISTRY OF DEEDS,ETC.	Jefferson County	Courthouse		
	Jefferson County 517 West Jefferso			
REGISTRY OF DEEDS, ETC.	517 West Jefferso	on Street	STATE	
REGISTRY OF DEEDS,ETC. STREET & NUMBER CITY, TOWN	517 West Jefferso Louisville, Kentu	on Street ucky 40202	STATE	
REGISTRY OF DEEDS, ETC. STREET & NUMBER CITY, TOWN REPRESENTA	517 West Jefferso	on Street ucky 40202	STATE	
REGISTRY OF DEEDS,ETC. STREET & NUMBER CITY, TOWN	517 West Jefferso Louisville, Kentu	on Street ucky 40202	STATE	
REGISTRY OF DEEDS, ETC. STREET & NUMBER CITY, TOWN REPRESENTA	517 West Jefferso Louisville, Kentu ATION IN EXIST Kentucky Survey o	on Street acky 40202 ING SURVEYS of Historic Sites		
REGISTRY OF DEEDS, ETC. STREET & NUMBER CITY, TOWN REPRESENTA TÎTLE	517 West Jefferso Louisville, Kentu ATION IN EXIST Kentucky Survey o 1978	on Street acky 40202 ING SURVEYS of Historic Sites FEDERAL _X	STATE	
REGISTRY OF DEEDS, ETC. STREET & NUMBER CITY, TOWN REPRESENTA TÎTLE DATE	517 West Jefferso Louisville, Kentu ATION IN EXIST Kentucky Survey o	on Street acky 40202 ING SURVEYS of Historic Sites FEDERAL _X		

7' DESCRIPTION

COND	OITION	CHECK ONE	CHECK ONE
XEXCELLENT GOODA	DETERIORATED RUINS UNEXPOSED	-XUNALTERED -XALTERED	XORIGINAL SITE MOVED DATE

DESCRIBE THE PRESENT AND ORIGINAL (IF KNOWN) PHYSICAL APPEARANCE

West Main Street grew to be the principal street in Louisville early in the nineteenth centruy. The street contains one of the finest cast-iron warehouse districts in the country. The 500, 600, 700 and 800 blocks form a contiguous district. The 400 block is totally new construction, separating the structures visually though not historically from similar architectural components. Four structures in the 300 block of Main, Nos. 316 - 330, should be considered as a small district. Number 300 West Main, one of Louisville's finest Richardsonian Romanesque structures, is separated from these buildings by a parking lot and has been nominated individually.

The Actors Theatre Complex, at 316-320 West Main Street, contains two structures. On the west side of the site is the building constructed for the Bank of Louisville during the years 1835 to 1837. It now serves as the lobby for Actors Theatre. On the east side of the bank building is a four-story brick structure formerly a commercial building, now adapted for use by Actors Theatre.

The Bank of Louisville is a handsome Greek Revival structure, built of brick and limestone. The facade contains two fluted Doric columns "in antis," set between massive battered walls. A three-course architrave and extended stone course make up the simple entablature. A row of dentils underscores the extended cornice.

The roof is unpedimented, but culminates in a metal acroterion with a large, fan-like anthemion. Stylized honeysuckle vines loop and curl beneath and to each side. This anthemion and vine motif is repeated in the balteus of the column capitals.

Within the portico are white-painted doors of Greek Revival style. The single panels contain carved trim similar to the roof ornament, and the pediment above the door is topped with a similar stylized design. A large, multi-paned window is above the doorway and at either side is a narrow vertical window having 15 panes. The inner side walls of the porch have niches containing large stone urns, not original.

The building on the east side of the site is a four-story, brick structure with trim now painted dark brown. The first story contains large, plate-glass windows separated by pilasters.

The facade above the first story contains six bays on each story. These windows are composed of two vertical sections, each section having three panes, with a half-circle top pane which has a tracery design. The windows on the second story are slightly taller than those on the third and fourth stories. All windows have round-arched tops. Above the windows are arched moldings with carved pendent supports and an acanthus-like ornament at the top of each arch.

There is a brick course above the fourth story. The extended roof cornice has a row of dentils beneath it, interspersed with large, carved brackets.

8 SIGNIFICANCE

PERIOD	AF	EAS OF SIGNIFICANCE CH	IECK AND JUSTIFY BELOW	
PREHISTORIC	ARCHEOLOGY-PREHISTORIC	COMMUNITY PLANNING	LANDSCAPE ARCHITECTURE	RELIGION
1400-1499	ARCHEOLOGY-HISTORIC	CONSERVATION	LAW	SCIENCE
1500-1599		ECONOMICS	LITERATURE	SCULPTURE
1600-1699	ARCHITECTURE	EDUCATION	MILITARY	SOCIAL/HUMANITARIAN
1700-1799	ART	ENGINEERING	MUSIC	THEATER
1800-1899	COMMERCE	EXPLORATION/SETTLEMENT	PHILOSOPHY	TRANSPORTATION
1900-	COMMUNICATIONS	INDUSTRY	POLITICS/GOVERNMENT	OTHER (SPECIFY)

SPECIFIC DATES

BUILDER/ARCHITECT

STATEMENT OF SIGNIFICANCE

Main Street has been a part of the urban center of Louisville for two hundred vears. The area has served many purposes including the residential, commercial and financial facets of the community. Louisville's growth as the eighteenth largest city in the country by the 1890's was due to its burgeoning development as a commercial center. The wealth of this commercial community was reflected in the finely ornamented cast-iron and masonry structures which lined Main Street for over ten blocks. Louisville's Main Street today survives as one of the finest and most varied nineteenth century commercial districts in the United States. The 300 block of Main has been isolated from the more architecturally compact areas by new construction. The structures of 316-330 West Main do form an important visual continuation of the commercial architecture and are one of the most unique composites of nineteenth century architecture on Main Street.

Number 320 West Main is the Old Bank of Louisville designed by New Orleans architect, James Dakin in 1837. The structure, a National Historic Landmark, has been called one of the least archeological designs of Greek Revival in the country.

The brick structure to the east of the bank building, Number 316 and Number 328 are among the few structures on Main Street which represent the architectural development of the 1860's. The most prominent features on both structures are the richly decorated arched terra-cotta lintels. Number 316 was built by Joshua Bowles and housed a leather goods company, Mooney, Mantel and Cowan and later a carpeting firm, J.G. Mathers. Number 328 housed McKnight Carpet in the 1860's.

Number 324 was designed by the prominent local architect C.J. Clarke (<u>Inland Architect and Builder</u>, February 1886). Clarke was responsible for the design of the Carter Dry Goods Building in the 700 block of West Main Street, Levy Brothers Store (National Register, Mar., 1978) and the old Louisville Medical School (National Register, July, 1975). This structure exemplifies the vigor and richness of decoration found in Louisville's Victorian architecture of the 1880's.

Numbers 316-330 West Main Street form a cohesive but diverse architectural composite of Louisville's architectural and historical heritage.

9 MAJOR BIBLIOGRAPHICAL REFERENCES

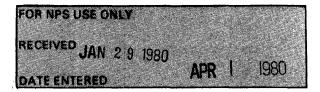
Historic Landmarks and Preservation Districts Commission. "West Main Street, 300 Block, Designation Report," typewritten, 1977.

Inland Architect and News Record. February, 1886, p.13.

	UTM NOT VERIFIED
10 GEOGRAPHICAL DATA ACREAGE OF NOMINATED PROPERTY <u>less than one act</u> QUADRANGLE NAME New Albany, IndKy.	ACREAGE NOT VERIFIED
QUADRANGLE NAME New Albany, IndKy. UTM REFERENCES A 116 6 018 8 610 412 314 7170 ZONE EASTING NORTHING C 1 1 1	QUADRANGLE SCALE 1:24000 B I I ZONE EASTING NORTHING D I I
ELLI LILLI LILLI	
VERBAL BOUNDARY DESCRIPTION see continuation street	
LIST ALL STATES AND COUNTIES FOR PROPERTIES	S OVERLAPPING STATE OR COUNTY BOUNDARIES
STATE CODE	COUNTY CODE
STATE CODE	COUNTY CODE
Interpretation Research Director ORGANIZATION ORGANIZATION	7/20/ 9
Louisville Landmarks Commission	502-587 -3501
street&number 727 West Main Street	TELEPHONE
CITY OR TOWN Louisville Kentucky	STATE
12 STATE HISTORIC PRESERVATION	OFFICER CERTIFICATION
THE EVALUATED SIGNIFICANCE OF TH	IIS PROPERTY WITHIN THE STATE IS:
NATIONAL STATE_	
As the designated State Historic Preservation Officer for the Nat hereby nominate this property for inclusion in the National Reg criteria and procedures set forth by the National Park Service.	A
STATE HISTORIC PRESERVATION OFFICER SIGNATURE	is Wonellon
TITLE State Historic Preservation O	fficer pare 9-80
FOR NPS USE ONLY I HEREBY CERTIFY THAT THIS PROPERTY IS INCLUDED IN	41.60
ATTEST: Vristin O'COURIL	DATE 7/1/80 DATE 8/18/80
CHIEF OF REGISTRATION	1 1 2

GPO 921-803

NATIONAL REGISTER OF HISTORIC PLACES INVENTORY -- NOMINATION FORM




Old Bank of Louisville, Main Street District

CONTINUATION SHEET	ITEM NUMBER	4	PAGE	2		

 \checkmark

324-330 West Main Street - owner: Hubbuch of Kentucky 324 West Main Street Louisville, KY 40202


NATIONAL REGISTER OF HISTORIC PLACES INVENTORY -- NOMINATION FORM



	old Bank of Louisville			
	West Main Street District ITEM NUMBER	6		2
CONTINUATION SHEET	ITEM NUMBER		PAGE	

National Register of Historic Places National Historic Landmark Old Bank of Louisville 320 West Main Street Louisville, Kentucky entered August, 1971

NATIONAL REGISTER OF HISTORIC PLACES INVENTORY -- NOMINATION FORM



Old Bank of Louisville, Main Street District CONTINUATION SHEET ITEM NUMBER 7 PAGE 2

The architect of this building is not as yet known. It is of the Victorian style common to many commercial buildings on Main Street.

Number 324 West Main Street is the site of Hubbuch in Kentucky. The firm actually occupies two adjacent structures which are utilized as showrooms and company offices. They have been visually unified at the street level by some remodeling.

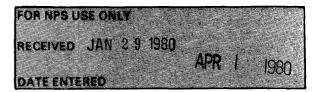
The structure to the east (no. 324) is a five-story, masonry and cast-iron warehouse constructed in 1886 for the carpet wholesale firm of William H. McKnight. The first story is composed of cast-iron supports with brick infill. Two tiers of partly fluted square, cast-iron column/capital/cornice ensembles set within a framework of two, two-story brick pilasters with Ionic capitals comprises the second and third stories. These brick pilasters support a wide third story cornice which spans the facade, dividing the upper stories. The fourth and fifth stories are similarly constructed with a cast-iron inner grid, and enframing brick pilasters, here with incised patterns. An egg and dart motif marks the upper horizontal of the fifth floor grid. Crowning the structure is a sculptural roofline cornice with shell motifs and a large pair of brackets.

Several sources, which include a building report in the <u>Inland Architect and Builder</u>, of February, 1886, and Young E. Allison's <u>The City of Louisville and a Glimpse of</u> <u>Kentucky</u>, published in 1887, mention esteemed local architect Charles J. Clarke in connection with the construction of number 324.

Hubbuch's western structure is a three-story, storefront, commercial edifice which dates stylistically from the late 1860's to the middle 1870's.

The building has a symmetrical design. The ground floor has been remodeled, similarly to that of the adjacent structure to the east. The upper stories have six, segmentally arched windows with curved caps and brackets. Attic level vents and corner quoining (in addition to the use of stone) make number 328 quite similar to the Andrewartha designed structures at number 123 and number 124-127 West Main Street, built in 1869-70, and 1868-69.

NATIONAL REGISTER OF HISTORIC PLACES INVENTORY -- NOMINATION FORM




Old Bank of Louisville, Main Street District

|--|

Scully, Arthur, Jr. James Dakin, Architect. Baton Rouge: Louisiana State University Press. 1973.

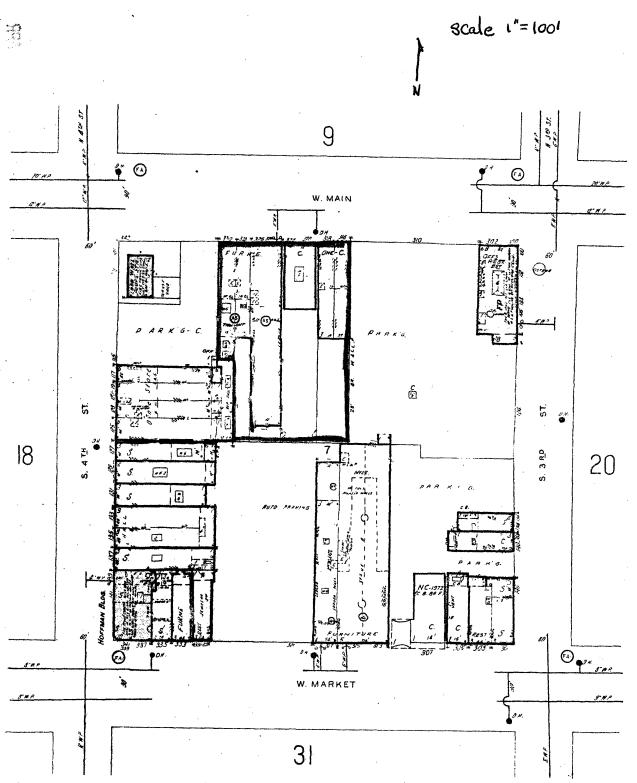
NATIONAL REGISTER OF HISTORIC PLACES INVENTORY -- NOMINATION FORM



Old Bank of Louisville, Main Street District CONTINUATION SHEET ITEM NUMBER 10 PAGE 2

Beginning at a point approximately 175' west of the southwest corner of Third and Main Streets, the line proceeds south for approximately 210' along the east property line of Block 14E Lot 231 (316 West Main) thence west approximately 115'9" along the south property lines of Block 14E Lots 227, 228, 229, 230, 231 (316-326 West Main), thence north approximately 85' along the west property line of Block 14E Lot 226, thence west approximately 17'6" along the south property line of Block 14E Lot 226 (328 West Main), thence north approximately 134' along the south side of West Main to the point of origin.

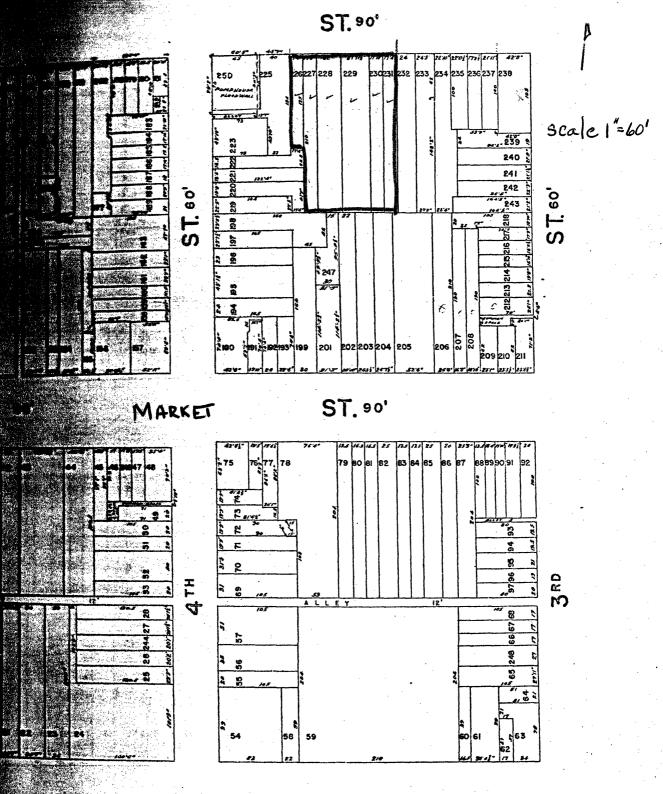
All block and lot numbers refer to the Jefferson County Plat Book)



Old Bank of Louisville Main Street District Sanborn Map Co.(1972) Philadelphia, Pennsylvania Map 2. Sanborn Map JAN 291980 688

APR





14-E



12.5

old Bank of Louisvillle West Main Street District Louisville, Jefferson, Kentucky Jefferson County Real Estate Atlas

Map 3.

JAN 29 1980

- dente