

ANSLEY PARK HISTORIC DISTRICT Atlanta, Fulton County, Georgi APR 20 1979 Photograph #1425 Photographer: RandolphCC.MMarks FEB 14 1979 Date: March, 1976 Negatives filed Ga. Dept. of Natural Resources Photograph: Rooming House, 1 Peachtree Circle. Front facade; photographer facing northeast.



ANSLEY PARK HISTORIC DISTRICT Atlanta, Fulton County, Georgia APR 20 1979

Photograph #2*9125* Photographer: Randol_AC. Marks Date: March, 1976 FEB 1 4 1979 Negatives filed Ga. Dept. of Natural Resources Photograph: Residence, 178 Fifteenth Street Front facade, with view of northwest side; photographer facing northeast.



ANSLEY PARK HISTORIC DISTRICT ANSLEY PARK HISTORIC COUNTY, Georgia Atlanta, Fulton County, Georgia APR 20 1979 Photograph #3 1/25 Photographer: Randol & C. MarkFEB 1 4 1979 Date: March, 1976 Negatives filed Ga. Dept. of Natural Resources Photograph: Residence, 186 Fifteenth Street. Front facade; photographer facing northeast.



ANSLEY PARK HISTORIC DISTRICT Atlanta, Fulton County, Georgia APR 20 1979


Photograph #4 #25 Photographer: Randolate C. Marks FEB 1 4 1979 Date: March, 1976 Negatives filed Ga. Dept. of Natural Resources Photograph: Residences (from left to right): 207, 201, 197 and 193 Fifteenth Street (Colony Square high-rise development in background). Photographer facing southwest.



ANSLEY PARK HISTORIC County, Georgia Atlanta, Fulton County, Georgia APR 20 1979 ANSLEY PARK HISTORIC DISTRICT Photograph #5925 Photographer: Randol, C. Marks Date: March. 1976 Negatives filed Ga. Dept. of Natural Resources Photograph: Residence, 218 Fifteenth Street. Front facade; photographer facing north. FFB 1 4 1979



ANSLEY PARK HISTORIC DISTRICT Atlanta, Fulton County, Georgia APR 20 1979 Photograph #6*725* Photographer: Rando1_赤 C. Marks Date: March, 1976 Negatives filed Ga. Dept. of Natural Resources Photograph: Residence (originally the E.H. Inman carriage house); photographer facing FFB 1 4 1979 south.




ANSLEY PARK HISTORIC DISTRICT Atlanta, Fulton County, Georgia

Photograph #7725 AFR 20 1979 Photographer: Randola C. Marks Date: March, 1976 Negatives filed Ga. Dept. of Natural Resources Photograph: Headquarters of the Atlanta Chapter of the Daughters of the American Revolu-tion, 1204 Piedmont Avenue. Front facade; photographer facing west. **FEB 1 4 1979**



ANSIEY PARK HISTORIC DISTRICT Atlanta, Fulton County, Georgia HFK 20 1979 Photograph #8 $\frac{4}{25}$ Photographer: Randolph C. Marks Date: March, 1976 Negatives filed Ga. Dept. of Natural Resources Photograph: Häbersham Memorial Hall, 270 Fifteenth Street. Front facade; photographer facing northwest.

FEB 1 4 1979



ANSLEY PARK HISTORIC DISTRICT Atlanta, Fulton County, Georgia APR 20 1979 Photograph ## 9925 Photographer: James R. Lockhart Date: November, 1978 Negatives filed Ga. Dept. of Natural Resources Photograph: Lafayette Apartments, 67 Lafayette Drive; photographer looking southwest. FEB 1 4 1379



ANSLEY PARK HISTORIC DISTRICT Atlanta, Fulton County, Georgia APR 20 1979 Photograph 🚛 10 \$25 Photographer: James R. Lockhart Date: November, 1978 Negatives filed Ga. Dept. of Natural Resources Photograph: Ansley House (condominiums), 116-124 Lafayette Drive. Front facade; photographer FFB 1 4 1979 facing northeast.




ANSLEY PARK HISTORIC DISTRICT Atlanta, Fulton County, GeorgiaAPR 20 1979

Photograph # 11 125 FEB 14 13/9 Photographer: James R. Lockhart Date: November, 1978 Negatives filed Ga. Dept. of Natural Resources Photograph: Lafayette Apartments, 55 Lafayette Drive; photographer looking southwest.



ANSLEY PARK HISTORIC DISTRICTAPR 2 0 1979 Atlanta, Fulton County, Georgia FEB 1 4 1979 Photograph # 12 425 Photographer: Randol & C. Marks Date: March, 1976 Negatives filed Ga. Dept. of Natural Resources Photograph: Residence, 68 Peachtree Circle. Front facade; photographer facing west.




ANSLEY PARK HISTORIC DISTRICT APR 2 0 1979 ANSLEY PARK DISTORTS DESCRIPTION FEB 1 4 1979 Photograph # 13725 Photographer: Randol*ph*C. Marks Date: March. 1976 Negatives filed Ga. Dept. of Natural Resources Photograph: Winn Park (west end). Photographer facing east.



ANSLEY PARK HISTORIC DISTRICT Atlanta, Fulton County, Georgia APR 20 1979 Photograph # M $q \gtrsim S$ Photographer: Randol f C. Marks Date: March, 1976 Negatives filed Ga. Dept. of Natural Resources Photograph: Winn Park (middle). Photographer facing north.

FEB 1 4 1979



ANSLEY PARK HISTORIC DISTRICT Atlanta, Fulton County, Georgia APR 20 1979 Photograph 🖛 150725 Photographer: RandolshC. MarkEEB 1 4 1979 Date: March, 1976 Negatives filed Ga. Dept. of Natural Resources Photograph: Residence, 227 Peachtree Circle. Front facade; photographer facing north.



ANSLEY PARK HISTORIC DISTRICT APR 20 1979 Atlanta, Fulton County, Georgia

Photograph #16 # 25 Photographer: Randol #hC. Marks FEB 1 4 1979 Date: March, 1976 Negatives filed Ga. Dept. of Natural Resources Photograph: Residence, 205 Peachtree Circle. Front facade; photographer facing northeast.




ANSLEY PARK HISTORIC DISTRICT APR 20 1979 Atlanta, Fulton County, Georgia

FFB 1 4 1979 Photograph #174 25 Photographer: Randolph C. Marks Date: March, 1976 Negatives filed Ga. Dept. of Natural Resources Photograph: McClatchy Park (north end); photographer facing southwest.



ANSLEY PARK HISTORIC DISTRICT Atlanta, Fulton County, Georgia

Photograph #18 125 FEB 1 4 1979 Photographer: Randolah C. Marks HER 20 1979 Date: March, 1976 Negatives filed Ga. Dept. of Natural Resources Photograph: The Villa Apartments, 200 Montgomery Ferry Drive. Front facade/main entrance; photographer facing northwest.



ANSLEY PARK HISTORIC DISTRICT Atlanta, Fulton County, Georgia APR 20 1979

Photograph # 19 1/25 Photographer: James R. Lockha EB 1 4 1979 Date: November, 1978 Negatives filed Ga. Dept. of Natural Resources Photograph: Residence, 65 Avery Drive. Front facade; photographer facing north.



ANSLEY PARK HISTORIC DISTRICT APR 20 1979 Atlanta, Fulton County, Georgia

FEB 1 4 1979 Photograph # 20 \$ 25 Photographer: James R. Lockhart Date: November, 1978 Negatives filed Ga. Dept. of Natural Resources Photograph: Residences, 85 East Park Lane (center) and adjoining; photographer facing northeast.




ANSLEY PARK HISTORIC DISTRICT APR 20 1979 Atlanta, Fulton County, Georgia

Photograph 2/ 25 FEB 1 4 1979 Photographer: RandolfkC. Marks Date: March, 1976 Negatives filed Ga. Dept. of Natural Resources Photograph: Residence, 131 Montgomery Ferry Drive; photographer facing southwest.



ANSLEY PARK HISTORIC DISTRICT Atlanta, Fulton County, Georgia APR 20 1979

Photograph # 22925 FEB 1 4 1979 Photographer: Randolph C. Marks Date: March, 1976 Negatives filed Ga. Dept. of Natural Resources Photograph: Residence, 108 Seventeenth Street. Front facade; photographer facing northeast.




APR 20 1979 ANSLEY PARK HISTORIC DISTRICT Atlanta, Fulton County, Georgia FEB 1 4 1979' Photograph 🛲 23 925 Photographer: Randola C. Marks Date: March, 1976 Negatives filed Ga. Dept. of Natural Resources Photograph: Residence, 15 Inman Circle. Front facade and east side; photographer facing southwest.



ANSLEY PARK HISTORIC DISTRICT APR 20 1979 Atlanta, Fulton County, Georgia

Photograph ## 24 125 Photographer: Randol C. Marks FEB 1 4 1979 Date: March. 1976 Negatives filed Ga. Dept. of Natural Resources Photograph: Residences (right to left): 209, 217,221,227 Peachtree Circle; photographer facing northwest.



ANSLEY PARK HISTORIC DISTRICT Atlanta, Fulton County, Georgia Photograph # 250/25 APR 20 1979 Photographer: James R. Lockhart Date: November, 1978 Negatives filed Ga. Dept. of Natural Resources Photograph: First Church of Christ, Scientist 1235 Peachtree Road. Front facade; photographer facing north. FEB 1.4 1979