Form 10-300 (July 1969)

2

Z

ш ш

## UNITED STATES DEPARTMENT OF THE INTERIOR NATIONAL PARK SERVICE

STATE:	
	Montana
COUNTY	

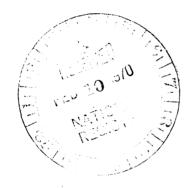
NATIONAL	REGISTER	OF HIST	ORIC	PLACES
INVEN	ITORY - N	OMINATIO	ON FO	RM

Madison

FOR NPS USE ONLY

			ENTRY NUMBER	DATE		
(Type all entries	(Type all entries - complete applicable sections) 70.2.25.000 2/1/					
1. NAME				7 7		
Beaverhead Roand/or Historic:	ock - Lew <b>is</b>	& Clark Exped	lition	-		
2. LOCATION						
STREET AND NUMBER:						
T5S, R7W, Sec	ct. 22 (NW )	1/4, & north h	nalf of SW 1/4)		_	
Approximately	v 14 miles NJ	E of Dillon				
STATE		CODE COUNTY:	· · · · · · · · · · · · · · · · · · ·	COD	DE	
Montana		25	Madison	057	7	
3. CLASSIFICATION			$\sim$ $\sim$	$\sim$		
CATEGORY (Check One)	OWN	IERSHIP	SYATIOS RECTO	ACCESSIBLE	ik	
☐ District ☐ Building ☐ Site ☐ Structure ☐ Object	Public Public Public Public Private	blic Acquisition:  In Process Being Considered	☐ Unoccupied ☐ ☐ Preservation work	Yes/() Restricted Whrestricted	. / 1	
PRESENT USE (Check One or M	ore as Appropriate)		V/Asia	5519	$\neg$	
	litary Re	ark rivate Residence eligious :ientific	Other (Specity) X	Comments See ttachme	<u>n</u> t	
4. OWNER OF PROPERTY					$\equiv$	
OWNER'S NAME:					(v)	
Bureau of La	nd Managemen	t / Norman A	shcraft .		Monta	
CITY OR TOWN:		STATI	<u> </u>	CODE	na	
Billings /	Dillon		Montana	25		
5. LOCATION OF LEGAL DESC	RIPTION					
COURTHOUSE, REGISTRY OF D	EEDS, ETC:				<b>3</b> 0	
Madison Coun	ty Court Hou	se			Madis	
CITY OR TOWN:		STATE	-	CODE	유	
				CODE		
Virginia Cit  6. REPRESENTATION IN EXIST	<u>Y</u>		Montana	25		
TITLE OF SURVEY:	ING SURVETS			7-30-00-00-0		
	~ · · ·				ENTRY	
State Invent DATE OF SURVEY: Septem DEPOSITORY FOR SURVEY REC	ber, 1968 C	Federal X Stat	e County L	əcal	RY NUMBER	
Montana Fish	and Game De	partment	·		PS USE	
Mitchell Bui	lding			1	9	
CITY OR TOWN:		STATE	:	CODE	ONL Y	
Helena		Mo	ontana	25	D A -1	

ESCRIPTION			*	1. j. 1.			Marian di		
				(Chec	k One)				
CONDITION	Excellent	, [] Good	∑ Fair	Dete	eriorated	☐ Ruins	Un	exposed	
CONDITION	(Check One)			1		•	hock Ono)		
	Altered X Unaltered					Moved	(X) Original Site		
SCRIBE THE P	RESENT AND OF	RIGINAL (II kn	own) PHYSICA	L APPEA	RANCE				
			•						
	Massive	stone ou	itcrop.	Unch	nanged	since	first	viewed	
by Le	wis & Cl	ark.							
			· · · · · · · · · · · · · · · · · · ·						
81 y			·						
41 g	2 <b>6</b>		- 1						
41 <u>7</u> 1	:		·	, .					



-

PERIOD (Check One or More as	Appropriate)		
Pre-Columbian	16th Contury	18th Century	20th Century
15th Century	☐ 17th Century	🔀 19th Century	
PECIFIC DATE(S) (If Applicat	le and Known) Aug	ust, 1805	
REAS OF SIGNIFICANCE (Ch.	eck One or More as Appropr	iate)	
Abor iginal	Education	☐ Political	Urban Planning
Prehistoric	Engineering	Religion/Phi-	Other (Specify)
, 🔀 Historic	☐ Industry	losophy	
Agriculture	Invention	Science	
☐ Architecture	Landscape	Sculpture	
☐ Art	Architecture	Social/Human-	
Commerce	Literature	itarian	
Communications	Militory	☐ Theater	
Conservation	Music	Transportation	

STATEMENT OF SIGNIFICANCE

Always a prominent landmark in the community, this rock was first of note because it was the first landmark recognized by Sacajawea, August 8, 1805 on the Lewis & Clark trip west. This marked the margins of the range of the Shoshoni at that time, and for the first time on the trip, she became of some value in the capacity of a guide while in immediate Shoshoni country. Sacajawea's people were soon found and much needed horses were first obtained, in friendly trading. The horses were a critical factor which, if not obtained, would not have enabled the Lewis & Clark expedition to continue to the Pacific Ocean.



9.	MAJOR	BIBLIOGRA	APHICAL R	EFERENC	ES							
		De V	ot <b>e</b> , B	ernard	T.e	wic	<b>-</b> 2	nd Cla	rk To	. בר מימני		
		DC V	OCQ, D	ELHALU	, 116	WIS	aı	id CIa	IK JOU	irnais	5_	
		Vari	ous Le	wis an	d Cl	ark '	Tr	cail p	ublica	tions	š .	
								r			, •	
				•								
									<del>ng mang at an mang</del>		11:31	
10		RAPHICAL				<u> </u>	-	<del></del>	ATITUDE	A S	771055 200050	
			AND LONGITY			-	٥		INING THE	CENTER	PONTOE A PROP	
	CORNER	LAT	ITUDE	Loi	NGITUD	E	R CATITUDE: A. O LONGITU					
	-		utes Seconds					<b></b>	Minutes	Seconds/	Degrees Minutes	Seconds
	NW		3' 37"	112°	27'	49"		0	1	\\\\\\\\\\\\\\\\\\\\\\\\\\\\\\\\\\\\\\		,
	NE	ľ	3' 37"	112	27'	11"			./			
	SE	45° 2	2' 58" 2. 58.	117	27	T T*		ĺ		1	TT181)	
	SW APPROXI		EAGE OF NO	MINATED P	27.	49• I		240 ac	3200			
ı	LIST ALL	STATES AN	ND COUNTIE	S FOR PRO	PERTI	ES OVER			TES	UNTY BO	UNDARIES	
	STATE:	• 1				CODE		COUNTY				CODE
	·					·	1					
	STATE:					CODE	┦ '	COUNTY:				CODE
	STATE:	<del></del>				CODE	1	COUNTY:				CODE
	SIAIL:				İ	CODE	┨	COONTT.				CODE
-	STATE:	· · · · · · · · · · · · · · · · · · ·				CODE	+.	COUNTY:				CODE
						.,	7					
11	FORM	PREPAREC	) BY									
	NAME AN	D TITLE:										
	ORGANIZ		pert A.	<u> Murra</u>	iy, I	Histo	r	ical (	Consuli	tant	DATE	
	ORGANIZ		otono II	idah am		- m - D					9-68	
	STREET	1OM BENUN DNA	ntana F	<u>isn</u> an	ia Ge	ame_D	ej	partme	ent		1 3 00	
	•	Mit	tchell	Buildi	.ng							
	CITY OR	TOWN:					STATE					CODE
		Hel	lena,				1		Monta			25
12.	STATE	LIAISON C	FFICER C	ERTIFICA	110N		NATIONAL REGISTER VERIFICATION					
İ												
			State Liais				I hereby certify that this property is included in the					
			eservation A				National Register.					
- }		•	nominate thi				$\alpha$					
- }			egister and o				Lunt May Charach 11					
	evaluated according to the criteria and procedures set forth by the National Park Service. The recommended						. I must ceed coolean					
	level of significance of this nomination is:						Chief, Office of Archeology and Historic Preservation					
	National X State Local L						FEB 1 1 1970					
		-0.1	و په رسید		1		Date					
	Name Wesley R. Woodgerd							ATTEST	<b>.</b>			
		Wesley	R. Wo	odgeŕd	Ļ			11351	A .	_	$\mathcal{C}$	
	Trial-	State	Liaiso	n Offi	cer			//	1211	- ( <u>)</u>	1 A	2
	illie .						- Willey / nulley					
							Keeper of The National Register					
Tanuary 27 1070								<b>.</b> .		FF	2 i 1 1070	ĺ

Harold G. Stearns of Harlowton, Member of the Historical Society Board of Trustees and Director of the Ding Darling Foundation, among other Montanans, is disturbed by the removal of rock for riprapping purposes from the Beaverhead Rock near Dillon, Montana.

The following was dictated by Mr. Stearns:

This rock is one of the major landmarks of the Lewis and Clark expedition and is highly important in that it was recognized by the Indian woman, Sacajawea, as the area in which her people, the Shoshones, had been when she was kidnapped as a child some years before.

Quotation from THE JOURNALS OF LEWIS AND CLARK, Houghton-Mifflin edition of 1953, edited by Bernard DeVoto, page 181, quoting from the journal of Thursday, August 8, 1805:

The Indian woman recognized the point of a high plain to our right which she informed us was not very distant from the summer retreat of her nation on a river beyond the mountains which runs to the west. this hill she says her nation calls the beaver's head from a conceived re(se)mblance of it's figure to the head of that animal. she assures us that we shall either find her people on this river or on the river immediately west of it's source; which from it's present size cannot be distant. as it is now all important with us to meet with those people as soon as possible I determined to proceed tomorrow with a small party to the source of the principal stream of this river and pass the mountains to the Columbia; and down that river untill I found the Indians; in short it is my resolution to find them or some others, who have horses if it should cause me a trip of one month. for without horses we shall be obliged to leave a great part of our stores, of which, it appears to me that we have a stock already sufficiently small for the length of the voyage before us.

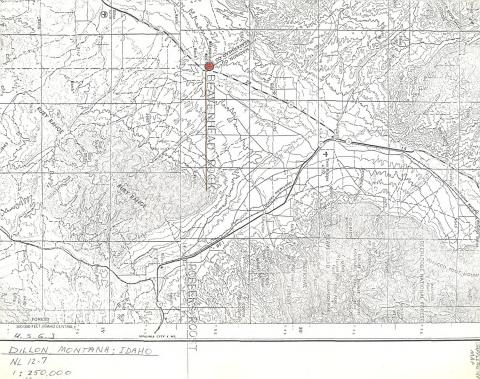
As a result of having discovered the Beaverhead Rock, Lewis and Clark were able to find their bearings and shortly afterwards met with Sacajawea's people and obtained the horses which were needed to enable them to go on to the Pacific Ocean.

At the Arch in St. Louis is a large painting by John K. Ralston which depicts the crucial meeting between the explorers and the

Shoshones. The significance of Beaverhead Rock in leading to the obtaining of the horses may well have been the point of no return for the expedition which meant so much to the creation of the United States from the Atlantic Ocean to the Pacific Ocean.

We deem the preservation of this rock as of the utmost significance. Designation of Beaverhead Rock as a national landmark has too long been delayed.





Form 10-301 (Dec. 1968)

## UNITED STATES DEPARTMENT OF THE INTERIOR NATIONAL PARK SERVICE

## NATIONAL REGISTER OF HISTORIC PLACES

PROPERTY MAP FORM

(Type all entries - attach to or enclose with map)

STATE Montana COUNTY

Madison

RECIDIL

FOR NPS USE ONLY ENTRY NUMBER DATE

NAME

5 Z

0

U

 $\neg$ 

20

S

Z

ш

ш

S

Beaverhead Rock - Lewis & Clark Expedition AND/OR HISTORIC:

LOCATION

STREET AND NUMBER:

T5S, R7W, Sect. 22 (NW 1/4, & north half of SW 1/4)

CITY OR TOWN:

Approximately 14 miles NE of Dillon

STATE: CODE COUNTY:

25 Madison

CODE 057

Montana 3. MAP REFERENCE

SOURCE:

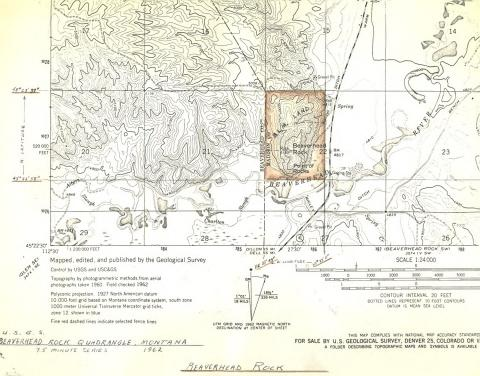
U. S. Geological Survey, Beaverhead Rock, Montana, O oundrangle

7.5 minute series (Topographic) 1:24,000 1962 DATE:

4. REQUIREMENTS

TO BE INCLUDED ON ALL MAPS

- 1. Property broundaries where required. \*
- 2. North arrow.
- 3. Latitude and longitude reference. \*



Form 10-301 (Dec. 1968)

ш

UNITED STATES DEPARTMENT OF THE INTERIOR

## NATIONAL REGISTER OF HISTORIC PLACES PROPERTY MAP FORM

Montana
county
Madison
FOR NPS USE ONLY

(Type all entries - attach to or enclose with map)

1. NAME Beaverhead Rock - Lewis & Clark Expedition COMMON AND/OR HISTORIC: 2. LOCATION STREET AND NUMBER: T5S, R7W, Sect. 22 (NW 1/4, & north half of SW 1/4) CITY OR TOWN: Approximately 14 miles NE of Dillon STATE: COUNTY CODE CODE Montana 25 Madison 057 3. MAP REFERENCE SOURCE U. S. Geological Survey, Beaverhead Rock, Montana, Ouadrangle 7.5 minute series (Topographic) 1:24.000 SCALE. 1962 DATE 4. REQUIREMENTS TO BE INCLUDED ON ALL MAPS

- 1. Property broundaries where required.
- 2. North arrow. \*
- 3. Latitude and longitude reference. \*