

Form	No.	10-301a
17/72	1	

### UNITED STATES DEPARTMENT OF THE INTERIOR NATIONAL PARK SERVICE

STATE		
	Utah	
COUNTY		


## NATIONAL REGISTER OF HISTORIC PLACES

#### PROPERTY PHOTOGRAPH FORM

(Type all entries - attach to or enclose with photograph)

Salt Lake	
FOR NPS USE ONL	Υ
ENTRY NUMBER	DATE

соммон:	Fort Douglas		
AND/OR HISTORIC	Fort Douglas		
LOCATION			
STREET AND NUME	BER:		
	Fort Douglas		
CITY OR TOWN:			
	Salt Lake City		
STATE:		CODE COUNTY:	
	Utah	Salt Lake	
PHOTO REFEREN			
PHOTO CREDIT:	George R. Adams	AASLH	
DATE OF PHOTO:	April 1974		
NEGATIVE FILED		storic Sites Survey, NPS	
		00 L St., N.W., Washington,	D.C.
IDENTIFICATION			
DESCRIBE VIEW,	DIRECTION, ETC.		
		ficers' Quarters (#5). Fro	



Fort Douglas, (Sandstone Officers' Duplexes), Salt Lake City, Utah
Photograph by George R. Adams (AASLH) for NPS 1974



Form No. 10-301a (7/72)

#### UNITED STATES DEPARTMENT OF THE INTERIOR NATIONAL PARK SERVICE

NATIONAL REGISTER OF HISTORIC PLACES

T74 -	1
Uta	I

U	t	a	h
	_	-	_

CO

STATE

U	N	T	Y	

salt Lake


FOR NPS USE ONLY

ENTRY NUMBER

### PROPERTY PHOTOGRAPH FORM

-	COMMON:	Fort Dou	alas				
	AND/OR HISTORIC:						
2000	***************************************	FOIL DOU	gras				
2.	LOCATION						
	STREET AND NUMBE						
		Fort Dou	glas				
	CITY OR TOWN:						
		Salt Lak	e City				
	STATE:			CODE	COUNTY:		cc
		Utah			Salt Lake		
3.	PHOTO REFERENC	E					
	PHOTO CREDIT:	George R	. Adams,	AASLH			
	DATE OF PHOTO:	April 19	74				
	NEGATIVE FILED A	T:	Histor	ic Sit	es Survey, NPS		
					N.W., Washington	n. D.C.	
	IDENTIFICATION						

Old Enlisted Men's Barracks (#31, 32). Front and southwest side.



Form No. 10-301a (7/72)


### UNITED STATES DEPARTMENT OF THE INTERIOR NATIONAL PARK SERVICE

NATIONAL	REGISTER	OF HIST	ORIC P	LACES
PROPER	TY PHOTO	GRAPH	FORM	

(Type all entries - attach to or enclose with photograph)

STATE	
Utah	-
COUNTY	
Salt Lake	
FOR NPS USE ONL	Υ
ENTRY NUMBER	DATE

NAME			
COMMON:	Fort Douglas		
AND/OR HISTORIC:	Fort Douglas		
LOCATION			
STREET AND NUMBE	ER:		
	Fort Douglas		
CITY OR TOWN:			
	Salt Lake Cit	y	
STATE:		CODE COUNTY:	COL
	Utah	Salt Lake	
HOTO REFERENC	E		
PHOTO CREDIT:	George R. Ada	ms, AASLH	
DATE OF PHOTO:	April 1974		
NEGATIVE FILED A	Т:	Historic Sites Survey, NPS	
		1100 L St., N.W., Washingto	n. D.C.
IDENTIFICATION			•
DESCRIBE VIEW,	DIRECTION, ETC.		
	Chapel (#S48)	. Front and southeast side	
	(1127		



Fort Douglas, (Old Enlisted Men's Barracks), Salt Lake City, Utah
Photograph by George R. Adams (AASLH) for NPS 1974



Form No. 10-301a (7/72)

#### UNITED STATES DEPARTMENT OF THE INTERIOR NATIONAL PARK SERVICE

NATIONAL REGISTER	OFH	STORIC	PLACES
-------------------	-----	--------	--------

#### PROPERTY PHOTOGRAPH FORM

STATE	
Utah	
OUNTY	
Salt Lak	e
FOR NPS USE ON	
ENTRY NUMBER	DATE

COMMON: FORT Douglas  AND/OR HISTORIC: FORT DOUGLAS  2. LOCATION  STREET AND NUMBER:  FORT DOUGLAS  CITY OR TOWN:  Salt Lake City  STATE:  Utah  Salt Lake  3. PHOTO REFERENCE  PHOTO CREDIT: George R. Adams, AASLH  DATE OF PHOTO: April 1974  NEGATIVE FILED AT: Historic Sites Survey, NPS  1100 L St., N.W., Washington, D.C.  4. IDENTIFICATION  DESCRIBE VIEW, DIRECTION, ETC.	1.	NAME		1	
2. LOCATION  STREET AND NUMBER:  Fort Douglas  CITY OR TOWN:  Salt Lake City  STATE:  Utah  Salt Lake  3. PHOTO REFERENCE  PHOTO CREDIT: George R. Adams, AASLH  DATE OF PHOTO: April 1974  NEGATIVE FILED AT: Historic Sites Survey, NPS  1100 L St., N.W., Washington, D.C.		COMMON:	Fort Douglas		
Fort Douglas  CITY OR TOWN:  Salt Lake City  STATE:  Utah  3. PHOTO REFERENCE  PHOTO CREDIT: George R. Adams, AASLH  DATE OF PHOTO: April 1974  NEGATIVE FILED AT: Historic Sites Survey, NPS  1100 L St., N.W., Washington, D.C.		AND/OR HISTORIC:	Fort Douglas		
Fort Douglas  CITY OR TOWN:  Salt Lake City  STATE:  Utah  Salt Lake  3. PHOTO REFERENCE  PHOTO CREDIT: George R. Adams, AASLH  DATE OF PHOTO: April 1974  NEGATIVE FILED AT: Historic Sites Survey, NPS  1100 L St., N.W., Washington, D.C.	2.	LOCATION	7.00		
Salt Lake City  STATE:  Utah  Salt Lake  ODE COUNTY:  Salt Lake  3. PHOTO REFERENCE  PHOTO CREDIT: George R. Adams, AASLH  DATE OF PHOTO: April 1974  NEGATIVE FILED AT: Historic Sites Survey, NPS  1100 L St., N.W., Washington, D.C.	-	STREET AND NUMBE	ER:		
Salt Lake City  STATE:  Utah  Salt Lake  3. PHOTO REFERENCE  PHOTO CREDIT: George R. Adams, AASLH  DATE OF PHOTO: April 1974  NEGATIVE FILED AT: Historic Sites Survey, NPS  1100 L St., N.W., Washington, D.C.			Fort Douglas		
Utah  Salt Lake  PHOTO REFERENCE  PHOTO CREDIT: George R. Adams, AASLH  DATE OF PHOTO: April 1974  NEGATIVE FILED AT: Historic Sites Survey, NPS  1100 L St., N.W., Washington, D.C.		CITY OR TOWN:			
Utah  3. PHOTO REFERENCE  PHOTO CREDIT: George R. Adams, AASLH  DATE OF PHOTO: April 1974  NEGATIVE FILED AT: Historic Sites Survey, NPS  1100 L St., N.W., Washington, D.C.			Salt Lake City		
3. PHOTO REFERENCE  PHOTO CREDIT: George R. Adams, AASLH  DATE OF PHOTO: April 1974  NEGATIVE FILED AT: Historic Sites Survey, NPS  1100 L St., N.W., Washington, D.C.  4. IDENTIFICATION		STATE:		CODE COUNTY:	CODE
PHOTO CREDIT: George R. Adams, AASLH  DATE OF PHOTO: April 1974  NEGATIVE FILED AT: Historic Sites Survey, NPS  1100 L St., N.W., Washington, D.C.  4 IDENTIFICATION			Utah	Salt Lake	
DATE OF PHOTO: April 1974  NEGATIVE FILED AT: Historic Sites Survey, NPS  1100 L St., N.W., Washington, D.C.  4 IDENTIFICATION	3.	PHOTO REFERENC	E		
NEGATIVE FILED AT: Historic Sites Survey, NPS 1100 L St., N.W., Washington, D.C. 4 IDENTIFICATION		PHOTO CREDIT:	George R. Adams,	AASLH	
1100 L St., N.W., Washington, D.C. 4 IDENTIFICATION		DATE OF PHOTO:	April 1974		
4. IDENTIFICATION		NEGATIVE FILED A	T: Histor	ic Sites Survey, NPS	
			1100 L	St., N.W., Washington, D.	C.
DESCRIBE VIEW DIRECTION, ETC.	4	DENTIFICATION			
		DESCRIBE VIEW,	DIRECTION, ETC.		
			Dands Come Office	rs' Duplexes (#6, 7, 8).	



Form No. 10-301a (7/72)

z o

ш

## UNITED STATES DEPARTMENT OF THE INTERIOR NATIONAL PARK SERVICE

NATIONAL	REGISTER	OF HIS	TORIC	PLACES
PROPER	тү рното	GRAPH	FORM	

STATE				
Utah				
COUNTY				
Salt Lake				
FOR NPS USE ONLY				
ENTRY NUMBER	DATE			

(Type all entries - attach to or enclose with photograph)

NAME	Fort 1	Douglas				
COMMON:		Douglas				
AND/OR HISTORIC:	Fort 1	Douglas				
LOCATION						
STREET AND NUMBE	ER:					
	Fort I	Douglas				
CITY OR TOWN:						
	Salt	Lake City				
STATE:			CODE	COUNTY:		CODE
	Utah			Salt	Lake	
PHOTO REFERENC						
PHOTO CREDIT:	George	e R. Adams	AASLH			
DATE OF PHOTO:	April	1974				
NEGATIVE FILED A	т:				urvey, NPS , Washingtor	D.C.
IDENTIFICATION						
DESCRIBE VIEW,	DIRECTION	, ETC.				· · · · · · · · · · · · · · · · · · ·
	Frame	Officers'	Duplexe	s (#17)	). Front.	
			•			



Form No.	10-301a
(7/72)	

### UNITED STATES DEPARTMENT OF THE INTERIOR NATIONAL PARK SERVICE

	Utah		
COUNTY			
	Salt	Lake	

FOR NPS USE ONLY

DATE

ENTRY NUMBER

# NATIONAL REGISTER OF HISTORIC PLACES

#### PROPERTY PHOTOGRAPH FORM

(Type all entries - attach to or enclose with photograph)

1. NAME					
COMMON:	Fort Dou	glas			
AND/OR HISTORIC	Fort Dou	qlas			
. LOCATION					
STREET AND NUME	BER:				
	Fort Dou	glas			
CITY OR TOWN:					
	Salt Lak	e City			
STATE:			CODE	COUNTY:	CODE
	Utah			Salt Lake	
. PHOTO REFEREN	ÇĒ				
PHOTO CREDIT:	George R	. Adams,	AASLH		
DATE OF PHOTO:	April 19				
NECATIVE ELLED			- 0:4-	C Currer NDC	•

4. IDENTIFICATION

ш

DESCRIBE VIEW, DIRECTION, ETC.

Enlisted Men's Barracks (#108). Front view.

1100 L St., N.W., Washington, D.C.



Form	No.	10-301a
(7/72	)	

S

#### UNITED STATES DEPARTMENT OF THE INTERIOR NATIONAL PARK SERVICE

IAII	-	
	Utah	
OUN	TY	
	Salt Lake	

DATE

## NATIONAL REGISTER OF HISTORIC PLACES

#### PROPERTY PHOTOGRAPH FORM


FOR NPS USE ONLY ENTRY NUMBER

(Type all entries - attach to or enclose with photograph)

1.	NAME					
	COMMON:	Fort Douglas				
	AND/OR HISTORIC:	Fort Douglas				
2.	LOCATION					
-	STREET AND NUMBE	ER:				
		Fort Douglas				
	CITY OR TOWN:					
		Salt Lake City				
	STATE:		CODE	COUNTY:		CODE
		Utah		Salt Lake	9	
3.	PHOTO REFERENC	E				
	PHOTO CREDIT:	George R. Adams,	AASLH			
	DATE OF PHOTO:	April 1974				
	NEGATIVE FILED A	T: His	toric	Sites Survey	, NPS	
				NW. Wash		

4. IDENTIFICATION DESCRIBE VIEW, DIRECTION, ETC.

> Old Commanding Officer's Residence (#55). Front and northwest side.



Camp Douglas (later Fort Douglas). Utah. 1864. View of post headquarters and officers quarters. Signal Corps photograph, National Archives.