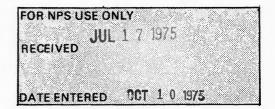


> UNITED STATES DEPARTMENT OF THE INTERIOR NATIONAL PARK SERVICE

NATIONAL REGISTER OF HISTORIC PLACES PROPERTY PHOTOGRAPH FORM

porch and members of the family.



SEE INSTRUCTIONS IN HOW TO COMPLETE NATIONAL REGISTER FORMS TYPE ALL ENTRIES -- IENCLOSE WITH PHOTOGRAPH


1 NAME				
HISTORIC				
	Hikes-Hunsinger	House		
AND/OR COMMO	^N Same			
2 LOCATIO	ON			
CITY, TOWN		VICINITY OF	COUNTY	STATE
	Louisville		Jefferson	Kentucky
	REFERENCE Unknown		DATE OF PHOTO Ca	. 1892
NEGATIVE FILED A	at Unknown			
4 IDENTIF	ICATION	÷		
DESCRIBE VIEW, I		, GIVE BUILDING NAME & STREET		PHOTO NO. 1 M 10
	View of front (s	southwest elevation)ca	. 1892, showing Gree	ek Revival

INT: 2983-75



> UNITED STATES DEPARTMENT OF THE INTERIOR NATIONAL PARK SERVICE

NATIONAL REGISTER OF HISTORIC PLACES PROPERTY PHOTOGRAPH FORM



SEE INSTRUCTIONS IN HOW TO COMPLETE NATIONAL REGISTER FORMS TYPE ALL ENTRIES -- ENCLOSE WITH PHOTOGRAPH


1. NAME			
HISTORIC Hikes-Hunsinger 1	House		
and/or common Same			
2 LOCATION			
CITY, TOWN	VICINITY OF	COUNTY	STATE
Louisville		Jefferson	Kentucky
PHOTO REFERENCE			
PHOTO CREDIT Caufield and Sh	ook, Louisville	DATE OF PHOTO 19	973
Metropolitan Preservation	Plan (Louisville: FOM	COG, 1973).	
NEGATIVE FILED AT Kentuckiana R	egional Planning Deve	lopment Agency, Loui	isville
IDENTIFICATION			
DESCRIBE VIEW, DIRECTION, ETC. IF DISTRI	CT, GIVE BUILDING NAME & STREE	r	PHOTO NO. 2

Left front corner of the house from the west.



> UNITED STATES DEPARTMENT OF THE INTERIOR NATIONAL PARK SERVICE

NATIONAL REGISTER OF HISTORIC PLACES PROPERTY PHOTOGRAPH FORM



SEE INSTRUCTIONS IN HOW TO COMPLETE NATIONAL REGISTER FORMS TYPE ALL ENTRIES -- ENCLOSE WITH PHOTOGRAPH

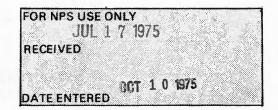
AND/OR COMMON Same LOCATION		······································
CITY. TOWNVICINITY C Louisville	of county Jefferson	state Kentucky
PHOTO REFERENCE		
PHOTO CREDIT Caufield and Shook, Louisville Metropolitan Preservation Plan (Louisville	DATE OF PHOTO e: FOMCOG, 1973).	o 1973
Kentuckiana Regional Plannin	ng Development Agency,	Louisville, Kentucky

and farm implements have since been stolen).



> UNITED STATES DEPARTMENT OF THE INTERIOR NATIONAL PARK SERVICE

NATIONAL REGISTER OF HISTORIC PLACES PROPERTY PHOTOGRAPH FORM



SEE INSTRUCTIONS IN HOW TO COMPLETE NATIONAL REGISTER FORMS TYPE ALL ENTRIES -- ENCLOSE WITH PHOTOGRAPH

NAME				
HISTORIC Hikes-H	lunsinger House			
and/or common Same				
LOCATION			_	-
CITY, TOWN Louisvi		VICINITY OF	county Jefferson	state Kentucky
PHOTO REFE	RENCE			
PHOTO CREDIT C. E.	Stephens		DATE OF PHOTO	March, 1975
NEGATIVE FILED AT C.	E. Stephens, 243	32 Merriwood Dr	rive, Jeffersontown	, Kentucky 40029

IDENTIFICATION

DESCRIBE VIEW, DIRECTION, ETC. IF DISTRICT, GIVE BUILDING NAME & STREET

PHOTO NO. 4 07/6

View of exterior from the west showing front and side of ell. The Victorian porch is at left; 20th-century porch at right.

INT: 2983-75



> UNITED STATES DEPARTMENT OF THE INTERIOR NATIONAL PARK SERVICE

NATIONAL REGISTER OF HISTORIC PLACES PROPERTY PHOTOGRAPH FORM

FOR NPS USE ONL	
RECEIVED	7 1975
	OCT 1 0 1975
DATE ENTERED	

1	NAME			
	HISTORIC			
		Hikes-Hunsinger House		
	AND/OR COM	NON Same		
2	LOCAT	ION		
	CITY, TOWN		соилту Jefferson	state Kentucky
3	РНОТС	REFERENCE		
	PHOTO CREDIT	C. E. Stephens	DATE OF PHOTO	March, 1975
	NEGATIVE FILE	C. E. Stephens, 2432 Merriwood Drive Jeffersontown, Kentucky 40029		
4	IDENTI	FICATION		, 11.
	DESCRIBE VIEN	V. DIRECTION, ETC. IF DISTRICT, GIVE BUILDING NAME & STREET		рното NO. 5 0 10
	Front e	ntrance from inside (original except for weath	ner-stripping)).



UNITED STATES DEPARTMENT OF THE INTERIOR NATIONAL PARK SERVICE

NATIONAL REGISTER OF HISTORIC PLACES PROPERTY PHOTOGRAPH FORM

FOR NPS USE OF	VLY
RECEIVED	1 7 1975
DATE ENTERED	OCT 1 0 1975

1 NAME				
HISTORIC				
	Hikes-Hunsinger Hou	ISE		
AND/OR COMM	-			
	Same			
2 LOCAT	ION			
CITY, TOWN		VICINITY OF	COUNTY	STATE
	Louisville		Jefferson	Kentucky
	REFERENCE C. E. Stephens		DATE OF PHOTO	March, 1975
NEGATIVE FILE	Jeffersontown,	2432 Merriwood Drive Kentucky 40029		
IDENTI	FICATION			
DESCRIBE VIEW	, DIRECTION, ETC. IF DISTRICT, GI	VE BUILDING NAME & STREET		рното NO. 6. 6. 16
Detail o	of scrollwork on stri	ngers of stairs in front	hall.	



> UNITED STATES DEPARTMENT OF THE INTERIOR NATIONAL PARK SERVICE

NATIONAL REGISTER OF HISTORIC PLACES PROPERTY PHOTOGRAPH FORM

FOR NPS USE ONLY	1975
RECEIVED	
DATE ENTERED	

NAME				
HISTORIC				
	Hikes-Hunsinger H	ouse		
AND/OR COM	Same			
LOCAT	ION			
CITY, TOWN		VICINITY OF	COUNTY	STATE
	Louisville		Jefferson	Kentucky
	REFERENCE			1075
PHOTO CREDI	C. E. Stephens		DATE OF PHOTO	March, 1975
NEGATIVE FILI	ED AT C. E. Stephen Jeffersontown,	s, 2432 Merriwood Drive Kentucky 40029		
IDENT	IFICATION			
DESCRIBE VIE	W, DIRECTION, ETC. IF DISTRICT.	GIVE BUILDING NAME & STREET		PHOTO NO. 7 of 1
Stair land	ling in side hall.			




> UNITED STATES DEPARTMENT OF THE INTERIOR NATIONAL PARK SERVICE

NATIONAL REGISTER OF HISTORIC PLACES PROPERTY PHOTOGRAPH FORM

FOR NPS USE ONLY	
JUL 1 7 1975	
OCT 1 0 1975	
DATE ENTERED	•

NAME				
HISTORIC				
	Hikes-Hunsinger House			
AND/OR COM	NON Same			
LOCAT	ION			
CITY, TOWN	VI	CINITY OF	COUNTY	STATE
	Louisville		Jefferson	Kentucky
	C. E. Stephens		DATE OF PHOTO	March, 1975
	DAT C. E. Stephens, 2432 Jeffersontown, Kentud			
IDENT	FICATION			
DESCRIBE VIEW	V, DIRECTION, ETC. IF DISTRICT, GIVE BUILD	ING NAME & STREET		рното NO. 8 🥳
One	of four identical windows in	the front parlor		



> UNITED STATES DEPARTMENT OF THE INTERIOR NATIONAL PARK SERVICE

NATIONAL REGISTER OF HISTORIC PLACES PROPERTY PHOTOGRAPH FORM

OR NPS				
RECEIVE	JUL	17	1975	
ECEIVE	5			

1	NAME				
	HISTORIC	Hikes-Hunsinger How	use		
	AND/OR COMM	on Same			
2	LOCAT	ION			
	CITY, TOWN	Louisville	VICINITY OF	county Jefferson	state Kentucky
3	РНОТО	REFERENCE			
	PHOTO CREDIT	C. E. Stephens		DATE OF PHOTO	March, 1975
	NEGATIVE FILE		, 2432 Merriwood Drive Kentucky 40029		
4	IDENTI	FICATION			
	DESCRIBE VIEW	, DIRECTION, ETC. IF DISTRICT. G	IVE BUILDING NAME & STREET		рното NO. 9 07/6
	Detail of	oval panel under par	lor windows.		



UNITED STATES DEPARTMENT OF THE INTERIOR NATIONAL PARK SERVICE

NATIONAL REGISTER OF HISTORIC PLACES PROPERTY PHOTOGRAPH FORM

FOR NPS USE ON	LY 7 1975
RECEIVED	
DATE ENTERED	OCT 1 0 1975

1 NAM	IE			
HISTORIC				
	Hikes-Hunsinger H	ouse		·
AND/OR	соммол Same			
2 LOC	ATION			
CITY, TOV	VN	VICINITY OF	COUNTY	STATE
	Louisville		Jefferson	Kentucky
3 РНО РНОТО СІ	TO REFERENCE REDIT C. E. Stephens		DATE OF PHOTO	March, 1975
NEGATIVE	EFILED AT C. E. Stephens Jeffersontown,	s, 2432 Merriwood I Kentucky 40029	Drive	
4 IDEN	TIFICATION			
DESCRIBI	E VIEW, DIRECTION, ETC. IF DISTRICT.	GIVE BUILDING NAME & STREET	r	рното но. 10
Mantel	l in the living room (ne	ote chair-railing, no	t present in parlor).



> UNITED STATES DEPARTMENT OF THE INTERIOR NATIONAL PARK SERVICE

NATIONAL REGISTER OF HISTORIC PLACES PROPERTY PHOTOGRAPH FORM

FOR NPS USE OI	NLY		
JUL	17	1975	
RECEIVED			
	OCT	10	1975
DATE ENTERED			

NAME				
HISTORIC	Hikes-Hunsinger	House		
AND/OR COM				
LOCAT	TION			
CITY, TOWN	Louisville	VICINITY OF	county Jefferson	state Kentucky
	DREFERENCE T C. E. Stephens		ДАТЕ ОГ РНОТО Ма	arch, 1975
NEGATIVE FIL	ED AT C. E. Stepher Jeffersontown	ns, 2432 Merriwood Drive , Kentucky 40029		
IDENT	IFICATION			
DESCRIBE VIE	W, DIRECTION, ETC. IF DISTRIC	T, GIVE BUILDING NAME & STREET		рното NO. 11 07
Detail fanlight		tel (motif corresponding to	o tracery of front	t entrance



UNITED STATES DEPARTMENT OF THE INTERIOR NATIONAL PARK SERVICE

NATIONAL REGISTER OF HISTORIC PLACES PROPERTY PHOTOGRAPH FORM

FOR NPS USE O	
JUL	1 7 1975
RECEIVED	
	OCT 1 0 1975
DATE ENTERED	

1 NAME			
HISTORIC			
Hikes-Hunsinger H	Iouse		
AND/OR COMMON			
Same			
2 LOCATION			
CITY, TOWN	VICINITY OF	COUNTY	STATE
Louisville		Jefferson	Kentucky
3 PHOTO REFERENCE			
PHOTO CREDIT C. E. Stephens		DATE OF PHOTO Mai	rch, 1975
NEGATIVE FILED AT C. E. Stephen Jeffersontown,	s, 2432 Merriwood D Kentucky 40029	rive	
IDENTIFICATION			
DESCRIBE VIEW, DIRECTION, ETC. IF DISTRIC	T, GIVE BUILDING NAME & STREET		рното NO. 12 07 /
Dining-room mantel (bri	ck tile and grate wer	e added ca. 1880-1915)	¢.



> UNITED STATES DEPARTMENT OF THE INTERIOR NATIONAL PARK SERVICE

NATIONAL REGISTER OF HISTORIC PLACES PROPERTY PHOTOGRAPH FORM

FOR NPS USE OI JUL		197	75			
RECEIVED						
	0	CT	1	0	1975	•
DATE ENTERED						

1 NAME				
HISTORIC				
	Hikes-Hunsinger He	ouse		
AND/OR COM	мон Same			
LOCAT	ION			
CITY, TOWN		VICINITY OF	COUNTY	STATE
	Louisville		Jefferson	Kentucky
-	REFERENCE			
PHOTO CREDI	C. E. Stephens		DATE OF PHOTO	March, 1975
NEGATIVE FILE		s, 2432 Merriwood Drive Kentucky 40029		
IDENT	IFICATION			
DESCRIBE VIE	W, DIRECTION, ETC. IF DISTRICT,	GIVE BUILDING NAME & STREET		рното но. 13
Original	cupboard in dining r	oom.		



> UNITED STATES DEPARTMENT OF THE INTERIOR NATIONAL PARK SERVICE

NATIONAL REGISTER OF HISTORIC PLACES PROPERTY PHOTOGRAPH FORM

RECEIVED	JUL 1 7 1975

SEE INSTRUCTIONS IN HOW TO COMPLETE NATIONAL REGISTER FORMS TYPE ALL ENTRIES -- ENCLOSE WITH PHOTOGRAPH

COUNTY	STATE
Jefferson	Kentucky
DATE OF PHOTO	March, 1975
	Jefferson

4 IDENTIFICATION

DESCRIBE VIEW, DIRECTION, ETC. IF DISTRICT, GIVE BUILDING NAME & STREET

рното но. 14

View from second-floor bedroom over living room through stair hall to bedroom over parlor. The main bedrooms measure approximately 20 x 20 feet; the hall and small original room over the front entrance (at right in photograph) are 15 feet, wide.



> UNITED STATES DEPARTMENT OF THE INTERIOR NATIONAL PARK SERVICE

NATIONAL REGISTER OF HISTORIC PLACES PROPERTY PHOTOGRAPH FORM

FOR NPS USE ON	17	1975	
RECEIVED	11		
DATE ENTERED	OCT	1 0 1975	•

1 NAME			
HISTORIC			
Hikes-Hunsinger	House		
and/or common Same			
2 LOCATION			
CITY, TOWN	VICINITY OF	COUNTY	STATE
Louisville		Jefferson	Kentucky
3 PHOTO REFERENC			
PHOTO CREDIT C. E. Stephe	ens	DATE OF PHOTO	March, 1975
NEGATIVE FILED AT C. E. Ster Jeffersonte	ohens, 2432 Merriwood D own, Kentucky 40029	Drive	
IDENTIFICATION			
DESCRIBE VIEW, DIRECTION, ETC. IF DI	STRICT. GIVE BUILDING NAME & STREE	т	рното NO. 15 0 16
Castiron mantel and grate		shortly before or	after the Civil War



> UNITED STATES DEPARTMENT OF THE INTERIOR NATIONAL PARK SERVICE

NATIONAL REGISTER OF HISTORIC PLACES PROPERTY PHOTOGRAPH FORM

FOR NPS USE ONI	- ¹ 7 1975
RECEIVED	
DATE ENTERED	OCT 1 0 1975

1 NAME			
HISTORIC			
Hikes-Hunsinger H	ouse		
AND/OR COMMON Same			
2 LOCATION			
CITY. TOWN Louisville	VICINITY OF	COUNTY Jefferson	state Kentucky
3 PHOTO REFERENCE PHOTO CREDIT C. E. Stephens	3	DATE OF PHOTO 19	75
NEGATIVE FILED AT C. E. Steph Jeffersontow	ens, 2432 Merriwood n, Kentucky 40029	Drive	
4 IDENTIFICATION			
bescribe view, Direction, ETC. IF DISTRI Smokehouse at rear of kit covered with concrete-stu- of the bricks. The cedar the original. Note pineapp	chen ell. The lower cco at the turn of the shake roof was repla	part of the brick sur century to prevent er	