National Register of Historic Places Continuation Sheet

Name of Property

County and State

Section number _____ Page _____

SUPPLEMENTARY LISTING RECORD

NRIS Reference Number: 87001461

Date Listed: 10.6.1987

Name of multiple property listing (if applicable)

Property Name: Old Jeffersonville Historic District

County: Clark

State: IN

·

This property is listed in the National Register of Historic Places in accordance with the attached nomination documentation subject to the following exceptions, exclusions, or amendments, notwithstanding the National Park Service certification included in the nomination documentation.

4/201

Date of Action

Signature of the Keeper

Amended Items in Nomination:

Description, Section 7

The house listed as a contributing property at 301 East Riverside Drive has been moved to a vacant lot in a similar mixed residential and commercial neighborhood in the same historic district. The new address is **125 W. Chestnut Street**, historically occupied by a similar size residential building. There is no change in the number of contributing resources.

The Indiana State Historic Preservation Office was notified of this amendment.

DISTRIBUTION:

National Register property file Nominating Authority (without nomination attachment)

National Register of Historic Places Inventory—Nomination Form OCT - 6 1987

See instructions in How to Complete National Register Forms Type all entries-complete applicable sections

1. Name

Old Jeffersonville Historic District

and or common

historic

2. Locat	ion							
street & number	Roughly bound Graham Stree south	t on the ea	ast and	the Ohi			North, not for publi	cation
city, town	Jeffersonvil	le l	N/A vicinit	y of				
state	Indiana	code (018	county	Clark		code	019
3. Class	ificatio	n						
X district building(s) structure site object	wnership public private both ublic Acquisiti in process being conside /A	on Acc	tus occupied unoccupie work in pr essible yes: restri yes: unres no	ogress cted	Present Usa agricultu X commercul X educatio entertair X governm X industria military	ire cial inal iment inent	museum _X park _X private r _X religious scientifie transpor other:	esidence : :
4. Owne	r of Pro	perty						
name Mult	tiple owners	nip						
street & number								
city, town			vicinit	y of		state		
5. Locat	ion of L	egal D)esci	iptio	n			
courthouse, registry	y of deeds, etc.	Clark Co	ounty Co	urthous	e			
street & number		Court St	treet				1	
city, town		Jefferso	onville			state	Indiana	
	sentati	on in I	Exist	ina S	urvevs			
Indiana Hi	storic Sites Inventory				erty been deter		ible? Xye	s n
date 1979					federal	X state	county	loca
depository for surv	ey records Dep	artment of	F Natura	1 Resou	rces			
city, town	Inc continuation	lianapolis sheet	1			state	Indiana	

OMB No. 1024-0018 Exp. 10-31-84

received JUL 2 7 1987

date entered

For NPS use only



SEP 15 1987

UN. OF HIST.

TES. & AMCHEOL

7. Description

_X_excellent _X_good _X_fair	deteriorated ruins unexposed	X unaltered
		- G - fill-

X original site moved date

Describe the present and original (if known) physical appearance

The Old Jeffersonville Historic District is comprised of a large portion of downtown Jeffersonville and the adjacent residential areas. Jeffersonville is located on the Ohio River, across from Louisville, Kentucky, and upstream from the Falls of the Ohio, the only natural barrier in the river from its beginnings in Pittsburgh to its mouth at the Mississippi. Jeffersonville has the deepest harbor in this part of the river.

Jeffersonville is laid out on a grid-iron plan, parallel to the Ohio River. Within the historic district, the major arteries run in a northeast-southwest direction. The main exception to this is Spring Street, the primary commercial corridor which runs northwest from the river for five blocks to Warder Park, the northwesternmost part of the district. The other northwest-southeast streets generally have fewer structures and serve primarily as connecting corridors.

Spring Street is a typical, nineteenth century, commercial corridor. The scale is predominately two to three stories in height with the building set-back at the sidewalk. Italianate and eclectic Victorian styles predominate. Most construction is brick. There is the typical array of ground floor alterations, small, in-fill buildings, and parking lots. The 100 block, which is nearest the river, has suffered most from demolition and new construction. The most important structure in this block is the Old Stauss Hotel (100 East Riverside Drive, photo #1), a three-story, Italianate hostelry with arched windows and a corbeled cornice. This is one of the largest and finest structures left from this period of construction.

The 200-400 blocks of Spring Street have a greater density of structures and a more unified street front. The old Elk's Club building at 240 Spring Street (third from right in photo #3) is a highly decorative, three-story structure sheathed in glazed brick. The majority of the other structures are two and three story Italianates. The old Bensinger's Building, 242 Spring Street (fourth from right in photo #3), is a typical 1920s, pressed brick, commercial building with a crenelated parapet.

The 300 block of Spring Street is more diverse in architectural styles which cover a broader time period. There are several Italianates (Numbers 300, 310, 328, photo #7). Number 345 is a fine example of the style with an extended cornice and the first floor articulation remaining. Number 353 Spring Street, a handsome, Queen Anne style building, has a second floor oriel window which projects over the sidewalk area (second from right in photo #6). The old Masonic Hall (Number 352) retains a rich variety of decorative work in the upper two stories. Two early twentieth-century buildings are outstanding: the LaRose Theatre (Number 333, photo #9), which dates from the 1920s and is of orange, glazed brick with terra cotta trim; and Number 332, a classical, stone facade with a pedimented entry and large windows (photo #5).

The 400 block of Spring Street contains the finest, small, Italianate structure in the district, Numbers 418 through 420. This structure retains the original storefront with slender cast-iron columns. Incised-stone lintels cap the windows of the second floor which have, unfortunately, been shortened (photo #11). Number 433 is notable for its elaborate metal cornice and brick corbeling (photo #10). Number 400 is a 1930s building which is several bays wide. It has casement windows on the second floor and Cararra glass on the first floor (photo #11). The 1907, Citizens National Bank Building is located on the east corner of Spring and Court. It is a handsome, stone-faced Classical Revival structure adorned with large eagles. A later, brick Colonial Revival addition is to the southeast (photo #12).

NPS Form 10-900-a (3-82) OMB No. 1024-0018 Expires 10-31-87

United States Department of the Interior National Park Service

National Register of Historic Places Inventory—Nomination Form

For NPS use only
received 7/27/87
date entered
Page 1
raye 1

Continuation sheet Historic District Item number 6

Old Jeffersonville

Determined eligible, 9-26-80

Grisamore House (The Read House) 111-113 W. Chestnut Street Jeffersonville, Indiana Listed National Register 5-9-83

Item Number 9

6, 9

Baird, Lewis C. Baird's History of Clark County, Indiana. Indianapolis: B. F. Brown, 1909.

- Fishbaugh, Charles Preston. <u>From Paddle Wheel to Propellers</u>. Indianapolis: Indiana Historical Society, 1970.
- Ford, Henry, and Kate Ford. <u>History of the Falls Cities and Their Counties</u>. Cleveland: L. A. Williams, 1882.
- Haffner, Gerald O. <u>A Brief, Informal History of Clark County, Indiana</u>. New Albany, Indiana: Indiana South East Bookstore, 1985.

Kramer, Carl E., and Mary A. Woodward. <u>Clark County, Indiana</u>. Crystal Lake, Illinois: Profile Pub., 1983.

Sanborn Insurance Maps, np. 1904. Copies in possession of Historic Landmarks Foundation. Jeffersonville, Indiana.

National Register of Historic Places Continuation Sheet

Section number 7 Page 2 Old Jeffersonville Historic District

The 500 block of Spring retains four historic structures on the southwest side which face Warder Park. The Masonic Temple (Number 509) is in pristine condition with no apparent alterations to its Classical Revival facade and large portico (photo #13). Numbers 519-527 are a fine collection of two-story structures ranging in date from c. 1870 through c. 1925 (photo #14). Number 519 is especially interesting because of the chamfered angle of the facade which comforms with the irregularities of the street line.

Intersecting Spring Street at its southeastern end is Riverside Drive (Old Front Street). Riverside is situated on a slight rise above the Ohio River with boat docks primarily occupying the southeastern side of the street. This section of the Ohio shore is one of the least altered and most scenic in the greater Lousville area (photos #140-141). Riverside Drive is lined with some of the finest residential dwellings in the district. Unfortunately, in several areas, there are some commercial intrusions and also several large apartment complexes. The presence of a few, post war houses is much less disruptive to the streetscape (photos #15, #20, #21).

The residential architecture of Riverside Drive is rich and varied. A double house with Federal characteristics and a raised English basement (number 211-13 East) which probably dates from the second quarter of the nineteenth century is one of the earliest structures on the street (photo #20). Number 415 East is a large, two-story, Greek Revival house which has six-oversix windows and stone lintels. The large porch has been enclosed on the upper story (photo #16). There are several examples of the Italianate style on the street; most notable are two frame houses, Numbers 322 West (photo #24) and 328 West (photo #25). Number 304 West Riverside is a large, red brick, eclectic, Victorian dwelling with a mansard roof, a tower, and slender cast-iron porch columns (photo #23). Number 309 East is another late nineteenth-century, eclectic house marked by an entry tower and Greek fret trim (photo #19). Number 319 East typifies the interest in classical revial trend of the late nineteenth century in the shingle style. This structure has a semi-circular veranda with Tuscan columns, the front door has a fanlight, an inset, second story porch is above the entry (photo #18). This structure is one of the most visually interesting in the district. (Photos #17, 21, 22, 26, 27, 28 are other views of the street.)

Market Street parallels Riverside Drive to the north. The 300-500 blocks of West Market consist primarily of shotguns (the one-story, one-room wide, working-class house found primarily in the Ohio and Mississippi River Valley areas), cottages, and bungalows with several very fine, large structures (photos #29-30). Two of these structures are brick, two-story, Italianates, Numbers 303 (photo #34) and 318 (photo #33). Number 318 is the finest residential structures in this style in the district. Virtually unaltered, the facade has a central entry with an overdoor and an exceptionally detailed, cast-iron porch and fence. Another large dwelling is Number 330, a simple treatment of the Second Empire influence with a pronounced mansard roof (photo #32).

The 200 block of West Market is weaker and has several vacant areas. Number 215 is a well proportioned and detailed, double-bay Italianate (photos #35, 119).

Market Street between Pearl and Wall is one of the weakest areas of the district, marked by parking lots, industrial buildings and recent commercial and institutional structures (photos #35-39). Only four, small residential structures remain on the south side of the 200 block of East Market (photo #40).

Continuation sheet	Old Jeffersonville Historic District	Item number	7	Page 3
	Register of His Nomination		es	received 7/27/#7 date entered
United States National Park S	Department of the In Service	terior		Far NPS use only
NPS Form 10-900-a (3-82)				OMB No. 1024-0018 Expires 10-31-87

The 300 and 400 blocks of East Market are more markedly residential and intact in terms of their historic resources (photo #41). The 300 block has a number of large impressive dwellings of a variety of late nineteenth century styles. Most outstanding is Number 312, a frame, two and one-half story, Classical Revival structure, which is highly ornamented with delicate Adamesque decoration (photo #31). Number 330 has a beautiful, leaded-glass double door and much other detailing hidden under aluminum siding (photo #43). On the northeast corner of the block is the majestic St. Paul's Episcopal Church, a Gothic Revival stone structure with large expanses of stained glass (photo #42). The scale of the structures is smaller and overall stylistic treatment is simpler in the 400 block (photo #45). One of four Dutch Colonials in the district is located at Number 414.

East Chestnut is similar to Market in the type of dwellings found. The southwestern edge of the 200 block contains the basis of supports for the old Big Four bridge, which has been partially dismantled. This block contains a variety of small, vernacular dwellings and two one-story apartments. Number 216 is a brick Italianate, which retains its decorative lintels on the second floor (photo #46).

The 100 block of West Chestnut contains only two contributing structures, a handsome stuccoed Colonial Revival house (number 131) of the 1920s which could possibly be a remodeling of an earlier Victorian structure (photo #47), and the exceptional Greek Revival double house known as the Grisamore House (National Register, 1983, photo #48). The rest of the block consists of parking lots, a two-story motel and the side of an apartment building (photo #49).

The 100 block of East Chestnut has a mix of structures. The long, rear sections of the Spring Street commercial structures occupy about one-third of the block. The rest of the block consists primarily of turn-of-the-century residences on the northwest side. Most notable is Number 131, a large duplex which is shingled on the second floor and unusual for the use of brick on the first floor (photo #50). The south side has a large, ver-nacular brick house of early construction at Number 118, a parking lot, and a small, frame commercial structure, Number 130, that blends nicely with the residential area

The 200 block of East Chestnut is primarily lined with bungalows (photos #52, 54, 55). Number 209-211 is situated on a large lot and is one of the finest, late Victorian houses in the district. This asymmetrical brick dwelling has a porch with Tuscan columns sheltering double stained-glass doors. Decorative sandstone trim articulates the window openings. The building has recently been restored and is in excellent condition (photo #53).

The 300 block of East Chestnut contains another outstanding religious structure, the neo-Baroque St. Augustine Roman Catholic Church. The 1907 church has a definite Spanish flavor. The two bell towers give it a sense of monumentality (photo #58). Next to the church is a Moorish-styled rectory (Number 315) with arched windows, c. 1925 (photo #59). The only other structure on this side of the street is Number 323, an exceptionally detailed, Classical Revival house with an Ionic-columned porch and leaded glass, oriel window of great delicacy on the first floor (photo #60). Vernacular dwellings predominate on the southeast side along with a small, brick, Gothic Revival church dating from 1884 (photos #57, 56). Both of the churches have been responsible for the clearing of several houses to make way for parking lots.

NPS Form 10-900-a (3-82)			OMB NG. 1024-0018 Expires 10-31-87
United States National Park S	Department of the Int Service	terior	For NPS use only
	Register of His		received 7/27/27
Inventory	-Nomination	Form	date mitered
Continuation sheet	Old Jeffersonville Historic District	Item number 7	Page 4

The 400 block of East Chestnut has an unusual mix of structures. Another handsome, brick Gothic Revival church, the First Presbyterian, with a belltower and lancet windows, is located on the east corner of East Chestnut and Walnut Streets. The church has an attached Sunday School wing which is of later date but similar in style (photo #61). The house at the north corner of East Chestnut and Walnut, Number 401, is one of the more unusual Italianate shotguns in this area of the Ohio River Valley. The extended window and door hoods are of an exceptionally handsome design (photo #63). Number 407 is a typical WPA, Art Moderne school of a cruciform plan with metal casement windows and a stuccoed facade. It is built on the site of an earlier school building and possibly encompasses the older structure. Number 424 is a fine, large, frame Italianate with a heavily bracketed cornice (photo #62). This block is completed by a two-story, commercial structure with apartments above (Number 429, c. 1890) which is typical of residential neighborhoods of this period (photo #64).

Maple is the longest northeast-southwest street in the district and has several distinctive patterns of development. Numbers 217 and 219 are both nice shotguns. Number 217 has a detailed Eastlake porch (photo #65). The 100 block of West Maple consists primarily of parking and the side facades of Spring Street structures. Number 118 is a two-story, vernaclar residence and Number 120 is a typical, c. 1925, revival style dwelling which is now a funeral home (photo #66).

The 100 block of East Maple also contains the side facades of Spring Street buildings (photo #67). Number 127 is a fine, two-story example of the typical, pressed brick commercial building of the mid-1920s with a parapet and large store windows (photo #68).

The 200 block of East Maple consists primarily of residential structures. The southeast side is lined with early twentieth-century vernacular houses (photos #69, 70). The north-west side has four large, late Victorian homes; most notable is Number 211, a large, Queen Anne style house. All houses on the northwest side have been altered to a large degree by the application of aluminum siding. The south corner of the block contains one of the largest, non-contributing buildings, a multi-story, brick office building owned by the Indiana Bell Telephone Company (photo #71).

The 300 block of East Maple begins one of the finest residential areas in the district which becomes increasingly unaltered in the 500, 600 and 700 blocks. The 300 Block of East Maple consists of small, vernacular structures (photo #73) and St. Lukes Church, a small, red brick, Gothic Revival with stone detailing and eagle-headed gargoyles on the crenelated bell tower. Next to St. Lukes is a one-story, brick, contemporary church-school building (photo #74).

The 400 block of East Maple has larger-scale dwellings, still primarily of vernacular styles with a number of American Four-Squares. Number 417 is an exceptional shotgun with a bay window on the facade, decorative shingles, Greek fret and wave-mold decoration (photo #76). Number 420 is a two-story, red brick, Italianate with stone lintels. Number 409 is outstanding for the fine details of its Eastlake porch. Number 429 is one of the more unusual versions of the American Four-Square. The house has two bay windows on the facade and interesting window arrangements in the doors (photo #77). This block is also anchored on the south corner of East Maple and Watt by another small Gothic Revival church. This is one of the earliest religious structures in the district and dates from 1877 (photo #75).

3.82.				EX. 2-1 EX.
United States National Park	Department of the In Service	iterior		For NPS use only
National	Register of His	storic Plac	es	received 7/27/87
Inventory	-Nomination 01d Jeffersonville	Form		date anterod
Continuation sheet	Historic District	Item number	7	Page 5

NOS FORMER DANS

The 500 block of East Maple has one major intrusion, an extremely altered 1920s commercial structure and parking lot at Number 526 (photo #81). The southeast side is primarily American Four-Squares. Number 512 is a more unusual brick example of the style (photo #78). Number 532 is a very fine shotgun of simple design which retains its original clapboard. The architecture of the northwest side is similar. Number 513 is another fine shotgun (photo #79). Number 519 is an excellent example of the American Four-Square with camed windows, a hip roof and dormers. Number 521 is a camel-back shotgun which is not common in the district. (A camel-back is a one-story shotgun with a two-story rear wing.) Number 513 retains a nice Eastlake porch (photo #79).

There are only two non-contributing structures in the 600-800 blocks of East Maple, a small, post-war house (photo #85) and one highly altered, corner-commercial structure. (See map.) The majority of the structures in these blocks date from the early twentieth Number 617 is an unusual century. Several Italianate shotguns are of an earlier date. one-story frame Italianate with a cruciform plan (photo #82). Number 620 is an impressive, two-story brick Italianate with elaborate terra cotta lintels (photo #84). Number 716 is an ornately detailed Italianate shotgun with a bay window on the facade. The late nineteenthcentury, decorative Victorian styles are represented by a late Queen Anne house (Number 708) with an Eastlake porch (photo #88). A two-story frame house at Number 814 displays delicate, foliate decoration on the lintels and porch (photo #91). Number 931 is a shotgun which is Number 710 is a shotgun with decorated in fish-scale shingles and has an Eastlake porch. ornate trim and an Eastlake porch (photo #88). Houses of the American Four-Square style are abundant, many have fine classical porches, such as Numbers 623, 625 (photo #83), 629, 709 (photo #86), 811, 823 (photo #90) and 906 (photo #95). Bay windows on the facade are often employed on the Four-Squares in this section.

Several structures demonstrate the interest in texture and varied building materials popular in the early twentieth century, elements often associated with the Craftsman movement. These structures add a great variety to the district. Most notable in Number 627, a one and one-half story frame house, which is sheathed in clapboard on the first floor and shingles on the second. The asymmetrical facade is marked by an inset porch and bay window on the left (photo #83). Several other structures which exhibit these characteristics are located at Numbers 907, 908, 910 (photo #95), 911, 915 (photo #94), and 926.

Bungalows are also numerous. Number 603 is unusual for its jerkin-head, gabled roof and the large expanses of windows. Number 925 is an exceptionally large bungalow with typically exposed roof rafters at the eaves (photo #95). The largest structure in this section of Maple, Number 961-967, is located at the edge of the district. This building is a twostory, Art Moderne, stuccoed apartment building, with metal casement windows. It is typical of the WPA housing projects of the late 1930s and '40s (photo #96).

Court Street has had numerous changes over the years and clusters of historic structures remain in two areas. The southwestern end of Court between Pearl and Wall have an intersting mix of commercial and institutional structures. Numbers 119-130 West Court constitute three-quarters of a block of early twentieth-century commercial structures of one-story height. Number 119 is sheathed in glazed brick and has a handsome, classical cornice. Number 123 has a Spanish influence with a pan-tile overhang and stuccoed walls with large arched openings. Numbers 125 and 131 are typical, pressed brick storefronts with parapets (photo #97). On the north side of the block is an old railroad depot of simple design with a large porch (photo #98). Visible from Court behind the depot is a

National Register of Historic Places Continuation Sheet

Section number 7 Page 6 Old Jeffersonville Historic District

large, brick, utilitarian structure, originally a utility company building. There is a large, non-contributing structure on both the south and west corners of West Court and Spring Streets. The southeast side of the 100 block of East Court contains the side facade of the Citizens Trust Bank (see 400 block Spring Street) and a large parking lot which is not included in the district. On the northwest side is Warder Park, a none-block green space (photo #142). At the rear of the park is a 1930s, buff brick and stone, Classical Revival Post Office (photo #143). Next to the Post Office is the 1903, Carnegieendowed, former Jeffersonville Public Library Building (photo #99). This small, stone Beaux-Arts building is marked by a handsome, classical entrance and a dome. Next to the library is a contemporary, government structure.

The northeastern end of Court Street between the 700-900 blocks is an area of residential development similar to East Maple Street. These three blocks are primarily lined with vernacular structures of the late nineteenth and early twentieth century shotguns, cottages, American Four-Squares and bungalows. The extra width of Court Street compared to other residential streets in the district adds a sense of spaciousness to the ambiance of this area. Number 804 is a nice Four-Square with a shingled second floor (photo #109). Number 917 is the finest Dutch Colonial in the district (photo #108). Number 822 is an example of the Craftsman influence (photo #105). Number 944 is a shotgun with singled window hoods (photo #109). Number 911 is a very fine large bungalow with overhanging eaves (photo #108).

The majority of the norhtwest-southeast streets contain only a few structures in each blockface and, for the most part, are lined with small, vernacular structures, primarily shotguns, cottages and bungalows. The exceptions to this are Spring (see paragraphs number 3-7), Pearl and Meigs (photos #112-118, 134-136).

The east side of the 400 block of Pearl consists of vacant lots and intrusions (photo #112). The 300 block consists primarily of shotguns and bungalows and a large apartment complex on the north corner of West Chestnut and Pearl (photo #116).

There are several early houses dating from the 1870s-80s of simple design and two-story, brick construction at Number 321, 336, and 339 Pearl (photos #113-114). One of the most outstanding early residences in the district is located at Number 313. This is a small, Federal townhouse with an inset, side veranda and decorative lintels, and a handsome cast-iron porch. The doorway is exceptional with a fanlight and two Doric columns (photo #115).

The 200 block of Pearl also consists primarily of vernacular structures and a convenience store and parking lot on the west corner of West Market and Pearl.

The 100 block has several intrusions on the northeast side including a large, substantial apartment building for the elderly (photo #36). The southwest side has an interesting shotgun at Number 131 with a decorative bargeboard, and a very fine two-story Italianate residence with a bracketed cornice at Number 129 (Photo #120).

Meigs Avenue has an interesting mix of residential structures. Several houses in the 300 block are early two-story brick Italianates (Numbers 314, 317, 321) probably dating from just after the Civil War. Number 325 is a late version of the Queen Anne style and has an ornate, leaded-glass door and interesting wood trim (photo #134). The 400 block also has a wood frame Italianate shotgun at Number 415. Number 428 is a later shotgun

National Register of Historic Places Continuation Sheet

Section number _____7 Page ____ Old Jeffersonville Historic District

with decorative shingles. There are two very fine bungalow examples in this block (photo #135). Number 412 is a shingled dwelling. Number 425 has pressed brick walls and is exceptionally well-proportioned with interesting fenestration patterns (photo #135).

The district contains 500 contributing buildings and 87 non-contributing buildings indicated by shading on the accompanying sketch map. The district contains 6 contributing structures (sections of cast and wrought iron fence) and 4 non-contributing structures (including the flood wall counted as 1 structure). The district contains 11 contributing objects, 0 non-contributing objects, and no known contributing or non-contributing sites.

8. Significance

Period	Areas of Significance—C	community planning landscape architecture conservation law economics literature education military engineering music exploration/settlement philosophy industry politics/government invention	religion
prehistoric	archeology-prehistoric		science
1400–1499	archeology-historic		sculpture
1500–1599	agriculture		social/
1600–1699	X architecture		humanitarian
1700–1799	art		theater
X 1800–1899	commerce		X transportation
X 1900–	communications		other (specify)
Specific dates	1815 - 1935	Builder Architect Various	

Statement of Significance (in one paragraph)

The Old Jeffersonville Historic District is significant for its architecture. As the core of one of the earliest permanent settlements in Indiana, the district contains buildings which represent a variety of commercial and residential styles and date from the early 19th century to the present day. Jeffersonville's architecture is not grandiose, but solid, well-built examples of the popular 19th and early 20th century styles. Once a bustling transportation center, Jeffersonville has declined in importance since the early 20th century. Despite unsympathetic development and demolition of the last several decades, however, Jeffersonville remains a picturesque river town with one of the finest residential riverfronts on this section of the Ohio River.

Jeffersonville is important for its role in the settlement, military, and transportation histories of Indiana, though few structures which represent these areas of significance survive. The city began as a military outpost and grew into a flourishing transportation hub, uniting regional river, rail, and road traffic. In the process, Jeffersonville became the nation's leading center of steamboat production and key support base for the Union Army's western theatre during the Civil War. After the war, an expanded industrial base helped to form the greater part of the Old Jeffersonville Historic District.

Settlement at Jeffersonville began about 1786. The primary locus of settlement was Fort Finney, a post-Revolutionary military post located at the foot of Fort Street between Riverside Drive and the Ohio River. In 1787 Fort Finney became known as Fort Steuben. The town of Jeffersonville was organized in June, 1802, when Lt. Isaac Bowman, who had obtained the land as his share of General George Rogers Clark's military grant, placed 150 acres in the hands of five trustees, who were to lay out the town and sell lots. The town was laid out according to a plan attributed to President Thomas Jefferson and revised by John Gwathmey, a local attorney. Jefferson's plan, prepared at the request of Territorial Governor William Henry Harrison, envisioned an open checkerboard pattern with alternate squares left as open space. Gwathmey superimposed a series of diagonal streets which would cross in the center of the open spaces. This concept was succeeded by the present plan in 1817. In 1802 Jeffersonville became the Clark County seat and remained so until 1812, when the seat of government was moved to Charlestown. Jeffersonville regained its county seat status in 1878.

Although it never seriously rivaled Louisville, its larger neighbor to the south, Jeffersonville quickly developed a strong and diverse economy based largely on the demands of river commerce. In 1805 and again in 1818 concerted efforts were begun to build a canal around the northern end of the Falls of the Ohio, but both attempts failed for lack of money. A canal finally opened on the southern end in December, 1830, assuring Louisville's triumph as the region's metropolitan center. However, Jeffersonville quickly became a major shipbuilding center because of its excellent harbor. Numerous flatboats and keelboats were built in Jeffersonville before a Mr. Hart and several other investors financed construction of the United States, a 700-ton steamboat that could carry 3,000 bales of cotton. Jeffersonville's position as one of the nation's leading shipbuilding centers was secured in 1848 when James Howard opened the Howard Shipyards. For more than a century, the Howard Yards, forerunner of the present Jeffboat, Inc., turned out some of the finest craft on American waters, including such vessels as the Robert E. Lee II, the Glendy Burke and the Mark Twain. The boat yards, which are one block east of the district, supplied employment for numerous people in the adjacent area.

9. Major Bibliographical References

Please see continuation sheet #1

Acreage of Quadrangl UT M Refer		203 rsonville		٥	uadrangle scale <u>1:24000</u>
A 1,6 Zone		4 2 3 7 6 1 0 Northing			1 8 0 4 2 3 6 9 2 0 Northing
C 116 E 116	V - CARACTER STORE ST	4 2 3 5 7 8 9 4 2 3 6 9 1 0	D [] [6 F [[6 0 ₁ 9]	
	undary description see continuati		н	JLLLL	
		for properties over	rlapping state or	county bou	ndaries
state	N/A	code	county		code
state		code	county		code
11. 1	Form Pre	pared By			
name/title organizatio street & nu	Kentuckiana H m Carl Kramer,	ane, Clarksvill Historical Servi President age Drive		date telephone	December 30, 1984 502/451-2481
city or tow	n Louisvill	e		state	Kentucky 40205
12. 9	State His	toric Pres	ervation	Offic	er Certification
		his property within the X_{-} state			
	national		local		and the second second second second
As the des 665), I here according	ignated State Historie by nominate this pro to the criteria and pro	c Preservation Officer operty for inclusion in ocedures set forth by	r for the National Hi the National Regis	ter and certify Service.	y that it has been evaluated
As the des 665), I here according State Histo	ignated State Historic by nominate this pro to the criteria and pro pric Preservation Offic	c Preservation Officer operty for inclusion in ocedures set forth by	r for the National Hi the National Regis the National Park	Service.	vation Act of 1966 (Public Law 89- y that it has been evaluated M. Rickense date 7-8-87
As the des 665), I here according State Histo title	ignated State Historic by nominate this pro to the criteria and pro pric Preservation Offic	c Preservation Officer operty for inclusion in ocedures set forth by cer signature	r for the National Hi the National Regis the National Park	Service.	y that it has been evaluated
As the des 665), I here according State Histo title For NP	ignated State Historie by nominate this pro to the criteria and pro pric Preservation Offic Indiana State S use only	c Preservation Officer operty for inclusion in ocedures set forth by cer signature	r for the National Hi the National Regis the National Park Many rvation Office	ter and certify Service.	that it has been evaluated M. Ribenau date 7-8-87
As the des 665), I here according State Histo title For NP I her	ignated State Historic by nominate this pro to the criteria and pro oric Preservation Offic Indiana State S use only reby certify that this p	c Preservation Officer operty for inclusion in ocedures set forth by cer signature flue Historic Prese property is included in Byun	r for the National Hi the National Regis the National Park Mark rvation Office	ter and certify Service.	y that it has been evaluated
As the des 665), I here according State Histo title For NP I her	ignated State Historic eby nominate this pro to the criteria and pro pric Preservation Offic Indiana State S use only reby certify that this p Aulus of the National Reg	c Preservation Officer operty for inclusion in ocedures set forth by cer signature flue Historic Prese property is included in Byun	r for the National Hi the National Regis the National Park Many rvation Office	ter and certify Service.	M. Ritenan date 7- 8-87

NPS Form 10-900-a (3-82)			OMB No. 1024-0018 Expires 10-31-87	
United States Department of the Interior National Park Service				For NPS use only
National Register of Historic Places			es	received 7/24/87
Inventory_	-Nomination F	orm		date entered
Continuation sheet	Old Jeffersonville Historic District	Item number	8	Page 8

Jeffersonville's emergence as a rail center began in 1852 with the completion of the Jeffersonville Railroad Company's line to Columbus, where it linked with the Madison and Indianapolis Railroad. In 1862 the two lines merged to form the Jeffersonville, Madison & Indianapolis. In 1873 the JM & I consolidated with the Pennsylvania Railroad, integrating the surrounding area into a major trunk line system. Meanwhile, the opening of the Louisville Bridge in 1870 provided a rail connection with Louisville and strengthened a junction between river and rail traffic. The conjunction of river and rail transportation was a major factor in establishment and growth of the Ohio Falls Car and Locomotive Company in Clarksville in 1864. Destroyed by fire in 1872 and rebuilt and reorganized as the Ohio Falls Car Company in 1876, the firm became one of the nation's leading producers of railroad cars. In 1899 it was one of 13 firms that merged to form the American Car & Foundry Company. (This complex, now Falls City Warehouse, lies about five blocks west of the district astride the Jeffersonville-Clarksville municipal boundary.)

Jeffersonville's development as a transportation and commercial center stimulated other areas of economic, social, and cultural life. The community's first financial institution, known as Exchange Bank of Indiana, was established in 1817. It failed in the early 1820s following the panic of 1819. The Jeffersonville branch of the Bank of the State of Indiana, organized in 1855, was reorganized as Citizens National Bank in 1865. The bank later became the Citizens Bank & Trust Company and occupies the 1907 structure at the corner of Spring and Court Streets (photo #12). Two Masonic Lodges were established in Jeffersonville in 1818. Fraternal organizations grew in popularity in the latter part of the 19th century. 354 (photo #9) and 513 (photo #13) Spring Street have both been Masonic Lodges, and 240 Spring Street (third building from right, photo #3) was an Elks Lodge. The Jeffersonville Springs, located to the north of the district and established in 1819, was a popular resort. The community's first newspaper was initiated in 1820 by George Smith and Nathan Bolton.

The following year Indiana's first state prison was established at the corner of Ohio Avenue and Market Street, immediately to the west of the district near the river. The prison was a rude log structure, built at a cost of \$3,000. The first lessee was Captain Seymour Westover, who later died at the battle of the Alamo. One of the premier social events of the period was the 1825 visit of the Marquis de LaFayette, which created a popular outpouring of affection. Several private seminaries opened in Jeffersonville during the 1840s, but education remained exclusively a private affair until 1850, when two public schools were established in Jeffersonville, one near the corner of Chestnut and Mulberry Streets, and another at the northwest corner of Maple and Watt Streets. The structures were identical, two-story brick buildings.

A major source of leavening in local society was the arrival of hundreds of Irish and German immigrants during the two decades preceding the Civil War. The majority of the immigrants were German and made up 17 percent of the city's population by 1870. The commercial establishments of Spring Street bore the Germanic names of Spieth, Liebel, Pfau, Kilgus, and Frank. The Stauss Hotel at 100 Spring (photo #1) was the first building to be seen by visitors to the city upon disembarking at the ferry wharf. A number of institutions in the area reflected the strong German population. One of these was St. Luke's Church on East Maple Street, which was established by 25 German families in 1860.

NPS Form 10-900-a (3-82)				OMB No. 1 Expires	
United States D National Park Ser	epartment of the Intervice	rior		For NPS use only	
National R	egister of Hist	oric Plac	es	received 7/27	187
Inventory_	-Nomination F	orm		date entered	
Continuation sheet	Old Jeffersonville Historic District	Item number	8	Page	9

The present structure (photo #74) was built in the early 20th century. Many of the immigrants were successful, as seen by their ownership of some of the city's finer dwellings at the turn of the century. The Voigt residence at 304 West Riverside (photo #23), was the home of the newspaper publisher. The residence of H. M. Frank, merchant and banker, was located at 323 East Chestnut (photo #60). The Pfau residence at 330 West Market was the home of a manufacturer of animal oils. Porter C. Burttorft, who was a supervisor of the Indiana Manufacturing Company, lived at 319 East Riverside (photo #18, house on right).

Because of its strategic location, Jeffersonville played an important role in the Civil War. Three Northern railroads converged with the Ohio River at Jeffersonville, making it a logical unloading point for troops and supplies headed south. Jeffersonville was considered safer in its location than the larger city of Louisville since the Ohio River was at its front, rather than its rear. Major support functions located in Jeffersonville during the war included the huge Jefferson General Hospital, transportation terminals, a provost marshall's office, and a large hardtack bakery located on the site of the present Warder Park. The city proved to be of enormous importance to the North and grew at a tremendous rate as the result of war activities.

In 1864 Congress appropriated \$150,000 to build the United States Quartermaster Depot at Jeffersonville. Since the appropriation did not include funds to purchase the land, several local citizens raised the money to purchase a site. Meanwhile, the Quartermaster's activities were scattered among temporary facilities throughout the city. In 1871 work began on a permanent depot. Three years later what would become the initial phase of the depot was completed. Designed by Quartermaster General Montgomery C. Meigs, the spacious complex covered a four block area bounded by Tenth, Twelfth, Watt and Mechanic Streets. Expanded periodically through World War II, the Quartermaster Depot remained in operation until the 1950s. (Located about four blocks north of the district, the complex today serves a variety of commercial, governmental, and industrial purposes.)

Jeffersonville suffered no damage from the Civil War but did undergo a series of natural disasters: major floods in 1884, 1907, 1933 and 1937; and a tornado in 1890. Some of the losses of 19th century buildings in the city can most likely be attributed to the damage caused by these disasters.

Jeffersonville's architecture reflects primarily a middle and working class society with a few members of substantial means. Thus, the architecture is not grandiose or trend-setting; much of it is representative of the popular vernacular architecture of its day.

The largest number of 19th century buildings which survive in the district are from the period after the Civil War. The city's earlier history can still be recalled in a few scattered buildings. The earliest remaining examples of a sophisticated architecture are found in three Greek Revival homes in the district. The Grisamore House (c. 1837, 111 West Chestnut) is a double house combining the monumentality of a two-story portico with delicate iron rails and fanlights (photo #18). The structure, which is listed on the National Register of Historic Places, was built by two brothers, David and Wilson Grisamore, who had prospered in trade in Jeffersonville. The double, or row house, is not a common form in this area. Number 415 East Riverside (photo #16) has the stately portico generally associated with the Greek Revival style while 313 Pearl has a small, delicate entry and a side gallery. All three houses are interesting urban examples of the style.

National Register of Historic Places Continuation Sheet

Section number 8 Page 10 01d Jeffersonville Historic District

The Italianate style is much more predominant. Many of the commercial buildings which line Spring Street have the typical, extended cornice and long upper-story windows with decorative lintels. Number 424, which had been a saloon in the past, is noteworthy for its retention of slender, cast-iron columns on the first floor (photo #11). The old Stauss Hotel at 100 Spring Street (photo #1) was started just after the Civil War by German immigrants. This well-known hotel stayed in the same family until the 1940s. Other Italianates on Spring Street include Numbers 247, 249 (photo #4), 252 (photo #3), 300, 310 (photos #7, 8), 328 (photo #8), and 345 (photo #6).

A fairly large number of Italianates remain in the residential areas. These show a great variety of treatments, both in frame and brick construction. Several of the frames are double bay houses which retain the bracketed cornices such as the Davis House (215 West Market, photo #35), and 424 East Chestnut (photo #62). Several of the largest and most detailed of the frame Italianates are on West Riverside Drive at 222 (photo #22), 322 (photo #24), 326 and 328 (photo #25). Number 401 East Chestnut, owned by a railroad engineer in 1907, is a small, one-story frame house with highly ornate extended window and door hoods. This house is one of the finest shotguns in this region of the Ohio River (photo #63). Another unusual frame Italianate is 617 East Maple, a one-story, cruciform plan (photo #82). Number 214 East Market is a typical frame Italianate shotgun (photo #40). The brick examples vary from those which are very simple in detailing, small extended cornices and long window proportions, such as 314 Meigs, 216 West Chestnut (photo #46), 321, 336, 339 Pearl (photos #114, 115), 301 East Maple (photo #72), and 129 Pearl. More elaborate examples are 303 West Market (photo #34) and 317 East Riverside (photo #18). Number 620 West Maple has elaborate terra cotta lintels (photo #84). Number 318 West Market, one of the finest houses in the district, is a two-story, brick, double-bay Italianate which retains its original cast-iron porch and fence (photo #33).

The more picturesque Victorian styles were also popular in this town used to the exuberant ornamentation of the riverboat. Several examples of the Queen Anne style remain, such as 708 (photo #88) and 531 (photo #80) East Maple. The H. M. Frank store at 353 Spring is a fine commercial example of the Queen Anne style (photo #6). Number 509 West Market is an interesting cruciform-plan cottage completely sheathed in a variety of decorative shingles (photo #29). Eastlake porches are popular on both two-story houses and shotguns. These dwellings are often further decorated with shingled window hoods or decorative lintels. Examples include 223 and 424 Walnut, 321 Locust, 305 (photo #73), 405 (photo #77), 624 (photo #84), and 710 East Maple (photo #88). One uniquely ornamented small dwelling is a shotgun at 417 East Maple (photo #76) adorned with both Greek fret and wave mold.

Number 209 East Chestnut is one of the most outstanding of the late Victorian houses in the district and has been recently restored (photo #53). Around 1900 it belonged to G. H. Holzbog, a carriage and wagon manufacturer whose company was located across the street at 216. The house is a richly-textured structure with sandstone trim, a turret and exquisite leaded glass doors (photo #53). Number 309 East Riverside is a similar type of house with a central entry tower and also a wide use of textures (photo #19).

A few examples of the influence of the Second Empire style survive in Jeffersonville. These are simpler in treatment than the exuberance often associated with the style just after the Civil War. The four examples include 330 West Market (photo #32), a home for elderly women, 132 Spring, 228 and 304 West Riverside. Number 304 West Riverside (photo #23) is the most elaborate and retains slender cast-iron porch columns.

NPS Form 10-900-a (3-82)		OMB No. 10 Exp. 10-31-			
United States D National Park Ser	epartment of the Inter vice	rior		For NPS use only	
National R	egister of Hist	oric Place	es	received 7/+7/	87
Inventory_	-Nomination F	orm		date entered	
Continuation sheet	01d Jeffersonville Historic District	Item number	8	Page	11

Commercial architecture of the period shows a great exuberance of decoration. The upper two stories of the old Masonic Temple (c. 1880, 352 Spring Street) shows a rich variety of detail and fenestration (photo #9); 411 Spring Street has a complex pattern of brick corbeling capping the structure, whereas 433 Spring Street combines the corbeling with an ornate metal cornice (photo #10).

Religious architecture in the district often reflects the presence of large number of European immigrants in the city, such as St. Lukes at 330 East Maple and the German Methodist Church at 426 East Maple (photo #75). The Gothic Revival by far was the most popular style for ecclesiastical edifices. The smaller churches, such as St. Lukes, the German Methodist Church (photo #75), and the 1884 Christian Church at 330 East Chestnut are simple versions of the Gothic style with bell towers and stained glass windows (photo #57). The First Presbyterian Church at 400 East Chestnut is a more monumental building with a soaring steeple. St. Paul's Episcopal (331 East Market) is the finest church in the style in Jeffersonville. The church, parish house and rectory at 321 East Market were designed by Arthur Loomis, a leading Louisville architect (photo #42). This stone church has an outstanding large, pointed-arched window with tracery on the facade. Loomis designed a number of Louisville churches with similar characteristics, including St. Paul's Episcopal and St. Peter's German Evangelical Church (both on the National Register). St. Augustine's Roman Catholic Church at 301 East Chestnut (photo #58) was built to serve the German Catholic population. The original church burned and a new, neo-barogue church was built in 1905. The church has a definite Spanish flavor with two tall bell towers capped by cupolas. It may be the work of Louisville architect, Fred Erhart, who built the only three neo-baroque churches in Louisville during this same period.

The 1893 Columbian Exposition in Chicago, which brought about a marked return of interest in classical style to American architecture, is not without influence in Jeffersonville. The most striking building in the Beaux-Arts style is the 1903, Carnegie-endowed, Jeffersonville Library. The library was designed by Arthur Loomis, who was also responsible for the design of the Shelby Park Branch Library in Louisville, listed on the National Register. The Jeffersonville Library is a small, stone, symmetrical structure with a classical entrance adorned with eagles. A sense of monumentality is given to the building by its dome (photo #99). Loomis's other classical building in Jeffersonville from this period is across the street at the Citizens Trust Bank. Eagles were also employed in its decor (photo #12). The Masonic Temple, 509 Spring Street (photo #13), a former bank at 332 Spring Street (photo #8), and the glazed brick Elks Club building, 240 Spring Street (photo #3), all typify the interest in the classical vocabulary. The LeRose Theatre, 333 Spring, is an orange, glazed brick structure with large arches and classical terra cotta ornamentation. The 1923 theatre was owned by a Mr. Switow, who owned the Kentucky Theatres in Louisville and Lexington. The LeRose may have been designed by the Louisville architectural firm of Joseph and Joseph, one of the largest regional designers of theatres, who had designed the similar Kentucky Theatres for Switow. The most outstanding three residential structures to exhibit this classical influence in the district are each very different from the others. Number 323 East Chestnut Street was owned by H. M. Frank, a drygoods merchant on Spring Street. The elegant classical porch of this two-story brick dwelling shelters a delicate, leaded glass, oriel window (photo #60). Number 312 East Market has a profusion of Adamesque detailing around the windows (photo #31). Number 319 East Riverside has a handsome, Tuscan-columned veranda, fanlight, and inset porch with a balustrade (photo #18).

NPS	Form	10-900-a	
(3-82	1		

Continuation sheet

United States Department of the Interior National Park Service

National Register of Historic Places Inventory—Nomination Form

Old Jeffersonville

Historic District

Page	12
date entered	
received 7/20/K	h,
For NPS use only	л

The shotgun developed earlier in the 19th century and is a regional housing type which appears to be found primarily in the Ohio and Mississippi River Valleys. The origins of the house type are disputed but whatever they are, it became a very popular working-class dwelling easily adapted to narrow city lots and the architectural trim of the day. The shotgun houses built during the early 20th century are much simpler in detail with wide but plain moldings around windows and often a classical porch. Typical examples are 723 (photo #10) and 819 (photo #103) East Court, 505, 509, 513 (photo #7), 532 (photo 7 x #80) and 828 (photo #91) East Maple. Number 521 East Maple is one of just a few camelback shotguns in the district

Item number

8

The American Four-Square developed between 1900-1920 is a basic builders' house offering middle class families a lot of floor space for the money. These typically boxy houses generally had large front porches and dormered roof lines. Frame is the most popular building material for this style in the district. Some of the finer examples have bay windows on the facade and handsome classical porches. Good examples are 925 and 929 East Court (photo #109), 429 (photo #77), 504 (photo #78), 519 (photo #80), and 823 East Maple (photo #90). The shingled Four-Square influenced by the Craftsman movement can be seen in 832 East Court (photo #105) and 911 and 915 East Maple (photo #94).

The bungalow is the most easily recognized domestic building of the period from 1915-1930. Jeffersonville has a large number of bungalow style houses dotted throughout all parts of the district in brick and frame in the common, one and one-half story configuration. Many retain the typical brick-pier or battered-pier porches. The more unusual bungalows in the district include 316 and 318 East Chestnut (photo #100), 711,905 and 906 East Court (photo #108); 911 East Court is a large brick bungalow with deep eaves (photo #106). Number 603 East Maple is interesting for its use of jerkin-head gables (photo #82). Number 425 Meigs has a fine sunburst pattern in the porch gable. Numbers 908, 910, 926 East Maple and 412 Meigs (photo #136) are shingled and also show the influence of the Craftsman movement

The last phase of residential development form before World War II has a few examples of the later revival styles, such as the Tudor and Colonial, filled in some of the remaining lots. Typical examples are 312 Wall, a Cape Cod at 328 Locust, and three small Tudor revivals at 420 West Riverside (photo #27), 431 East Riverside, and 901 East Court. Numbers 917 East Court (photo #108), 414 East Market (photo #44), and 409 Fulton (photo #137) are Dutch Colonials from the same period.

There are several interesting commercial and utilitarian structures from the period before World War II. Most typical of the vernacular commercial is a group of six, one-story buildings which remain in the 100 block of West Court Street. The one-story scale reflects the change in old practices, where the store proprietor often lived over his business. There is a great diversity in the row. Number 119 is one of only a few facades covered in glazed brick; cararra glass is the main feature of 121. Number 123 has a marked Spanish Colonial influence. Numbers125 and 131 are the typical pressed brick with parapet commercial buildings which were popular in the 1920s (photo #97). Two other such buildings are at 242 Spring (photo #3) and 127 East Maple (photo #68), both owned by the Bensinger firm. The former housed furniture, the latter was an auto showroom. Typical neighborhood businessses were found in the 100 block of West Court: dry cleaners, barbers, a restaurant, a soft-drink shop, a candy shop and two Justices of the Peace. Across the street are two

NPS Form 10-900-a (3-82)				OMB No. 1024-0018 Expires 10-31-87	
United States Department of the Interior National Park Service National Register of Historic Places				For NPS use only modelized $7/47(27)$	
Continuation sheet	01d Jeffersonville Historic District	Item number	8	Page 13	

of the more interesting utilitarian buildings, a simple railroad depot (photo #98) that also served the inter-urban line, and behind that is the old brick powerhouse of the United Gas and Electric Company. The utility building is more typical of brick, gabled industrial buildings of the period with corbeling at the roofline .

The last major architectural style of the period between 1930 and World War II, the Art Moderne-Art Deco, has only three vernacular examples. One is a very simple storefront at 400 Spring (photo #11). The Chestnut Street School (photo #64) at 407 East Chestnut, replaced earlier buildings. Number 961 East Maple (photo #96) was one of the first large apartment complexes in Jeffersonville. Both buildings are stuccoed, with casement windows in the Art Moderne style, and were possibly WPA projects.

The Jeffersonville Historic District retains a great diversity of architecture from the 19th and 20th centuries. It remains a well-preserved river town which has always been of great importance to the shipbuilding industry of the United States. The first few renovation projects have taken place in the city and a new awareness of the rich heritage of the area will hopefully bring about more work. With the renewed interest in Jeffersonville's past, it will continue to be a reminder of the settlement and development period of the midwest.

NPS Form 10-900-8 3-82)				1906 (1999)
United States Department of the Interior National Park Service			For	NPS use only
the state of the contract of the state		toric Plac	06 10	stved 7/27/87
Inventory	Register of His —Nomination	Form		e entered
Continuation sheet	Old Jeffersonville Historic District	Item number	10	Page 14
Street and said line c hence northwest	oint at the intersectio the southeast right-of- f Maple to a point in t following said line to	way line of West he northeast rig a point in the e	Maple, thence nt-of-way line east right-of-w	northeast following of Pearl; way line of Kentucky,
thence nort Spring Stre	h following said line t	o a point in the	southwest righ	it-of-way line of
thence southeast	following said line ±1 y line of Park Street t			
thence southeast Court, then	following said line to ce southwest following	said line ±217 fe	eet;	
Lots 46, 62	following the northeas , 60, 61, 59, 69 ±292 f ne of said block, Lot 5	eet, thence north	of City of Jef neast following	fersonville Block 29 the northwest
thence southeast east follow	following the northeas	t property line of said	block, Lot 52,	±67.5 feet,
	following the southwes 11 Street ±135 feet fol			
thence nort 2, 1, and c	following the southwes heast following the nor rossing Locust Street a ots 64, 41, 40, ±487.5	thwest property nd following the	line of said bl	ock, Lots 5, 4, 3,
of Locust t east follow	following the northeas o a point in the southea ing said line to a poin	stright-of-way t in the southwes	line of Maiden st right-of-way	Lane, thence north- line of Watt Street;
	±160 feet following sa st right-of-way line of			
thence northwest of City Blo	following said line ±1 ck 33, Lot 16, thence n ight-of-way line of Mei	57 feet to a poir ortheast followir	nt in the north	west property line
chence northwest	±112 feet following sa ne of City Block 34, Lo	id line, thence r	ortheast follo	wing the northwest
hence southeast northeast f	following the northeas ollowing the southeast hwest right-of-way line	t property line of property line of	said block, Lo	ot 35 to a point
hence southeast: the southea northwest p	to a point ±97.5 feet st right-of-way line of roperty lines of City B ight-of-way line of the	following said l the first alley lock 35, Lots 53	ine, thence nor northwest of E , 52, 51, 50, t	theast following ast Maple and the o a point in the
chence northwest	following said line to ce southwest following	a point in the r	northwest right	-of-way line of East
hence northwest Sassafras A	following said line to lley, thence northeast y line of Graham;			
thence southeast the first a	following said line to lley (Virgin Alley) sou o a point in the northe	theast of East Ma	ple, thence so	uthwest following

NPS Form	10-900-a
(3-82)	

OMB NO.	1024-0018
Expires	10-31-87

National Register of Historic Places Inventory—Nomination Form

01d Jeffersonville

For NPS use only
received 7/87/67
date entered

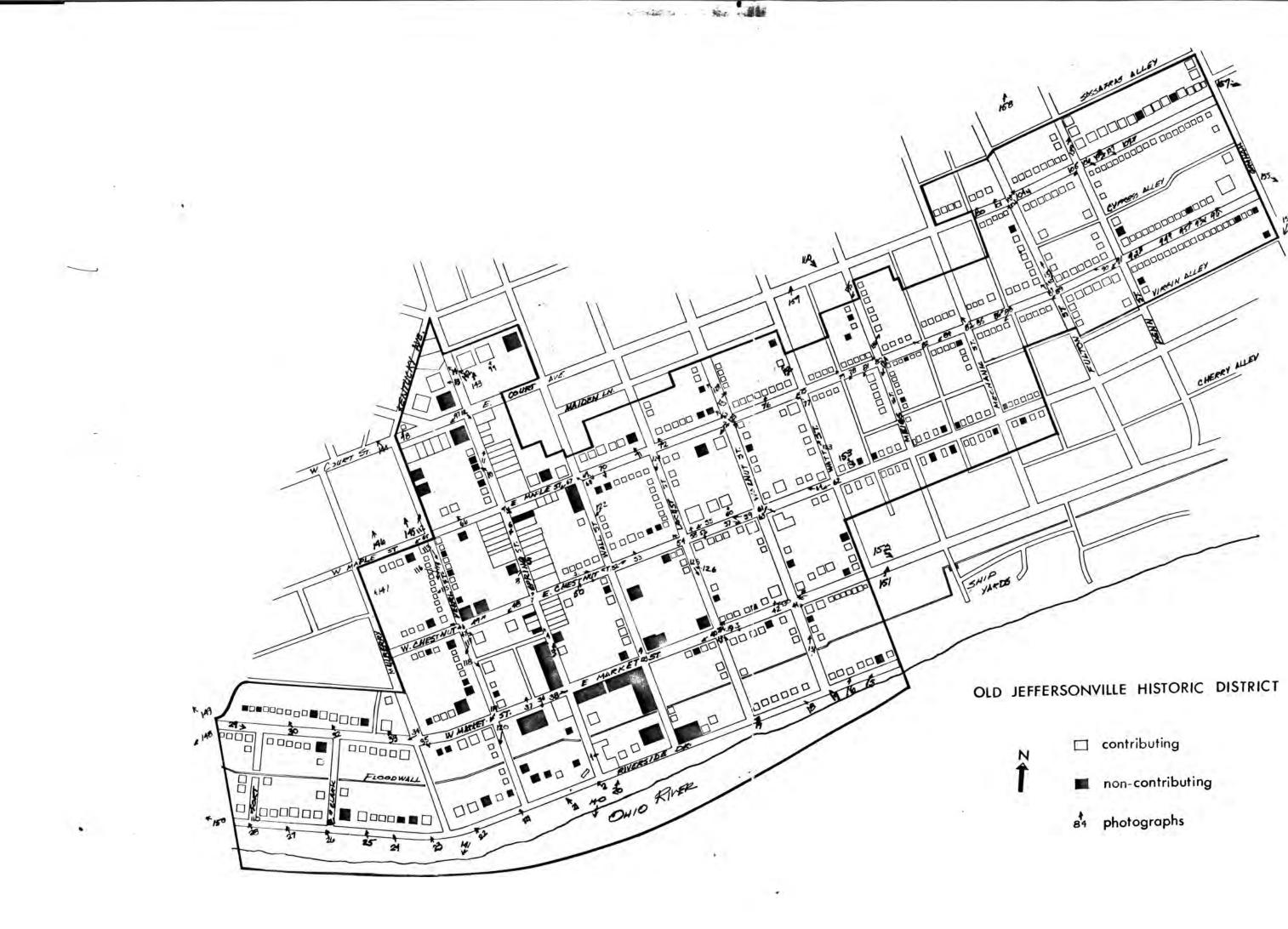
Continuation sheet	Historic District	Item number	10	Page 15
thence northwest	along said line to the	northwest right	-of-way	line of the first alley
(Virgin All in the sout	ey) southeast of East Ma hwest right-of-way line	ple, thence sou of first allev	ithwest a	long said line to a point
thence southeast	along said line to a poi	nt in the north	west rig	ht-of-way line of the

first alley southeast of East Chestnut, thence southwest along said line continuing across Mechanic Street; and continuing across Meigs to a point in the southwest right-of-way line of Watt Street;

thence southeast along said line to a point in the low water mark of the northern bank of the Ohio River, thence southwest following said low water line to a point in the southwest right-of-way line of Interstate 65;

thence northwest following said line to a point in the north right-of-way line of West Market, thence east along said line to the west property line of a house at 508 West Market Street (northeast corner of West Market and first alley east of Interstate 65);

thence north to the south right-of-way line of the first alley north of West Market Street, thence east along said line to the northeast right-of-way line of Mulberry Street, thence northwest to the point of beginning.





- Strauss Hotel, 100 Spring Street, Old Jeffersonville Historic District
- 2. Jeffersonville, Indiana
- 3. Marty Hedgepeth
- 4. December 1984
- 5. Historic Landmarks Foundation
 - of Indiana, Jeffersonville, Indiana
- 6. camera facing northeast 7. photo 1 of 161



- 1. 100 block Spring Street
 - Old Jeffersonville Historic District
- 2. Jeffersonville, Indiana
- 3. Marty Hedgepeth
- 4. December, 1984
- 5. Hist. Landmarks Foundation of Ind. Jeffersonville, Indiana
- 6. Camera facing NW 7. Photo 2 of 161



- 200 block Sping Street Old Jeffersonville Historic District
- 2. Jeffersonville, Indiana
- 3. Marty Hedgepeth
- 4. December, 1984
- Hist. Landmarks Foundation of Ind. Jeffersonville, Indiana
- 6. Camera facing north 7. Photo 3 of 161



- 200 block Spring Street Old Jeffersonville Historic District
- 2. Jeffersonville, Indiana
- 3. Marty Hedgepeth
- 4. December, 1984
- 5. Hist. Landmarks Foundation of Ind. Jeffersonville, Indiana
- 6. Camera facing west 7. Photo 4 of 161



LaRose Theatre, 300 Block Spring Street Old Jeffersonville Historic District

- 2. Jeffersonville, Indiana
- 3. Marty Hedgepeth
- 4. December, 1984
- Hist. Landmarks Foundation of Ind. Jeffersonville, Indiana
- 6. Camera facing west 7. Photo 5 of 161



- 1. 300 block Spring Street Old Jeffersonville Historic District
- 2. Jeffersonville, Indiana
- 3. Marty Hedgepeth
- 4. December, 1984
- 5. Hist. Landmarks Foundation of Ind. Jeffersonville, Indiana
- 6. Camera facing south 7. Photo 6 of 161



- 300 block Spring Street, NE Side Old Jeffersonville Historic District
- 2. Jeffersonville, Indiana
- 3. Marty Hedgepeth
- 4. December, 1984
- Hist. Landmarks Foundation of Ind. Jeffersonville, Indiana
- 6. Camera facing north 7. Photo 7 of 161



- 1. 300 block Spring Street, NE Side Old Jeffersonville Historic District
- 2. Jeffersonville, Indiana
- 3. Marty Hedgepeth
- 4. December, 1984
- 5. Hist. Landmarks Foundation of Ind. Jeffersonville, Indiana
- 6. Camera facing north 7. Photo 8 of 161



- 1. 300 block Spring Street
 - Old Jeffersonville Historic District
- 2. Jeffersonville, Indiana
- 3. Marty Hedgepeth
- 4. December, 1984
- 5. Hist. Landmarks Foundation of Ind.
 - Jeffersonville, Indiana
- 6. Camera facing east 7. Photo 9 of 161



- 400 block Spring Old Jeffersonville Historic District
- 2. Jeffersonville, Indiana
- 3. Marty Hedgepeth
- 4. December, 1984
- 5. Hist. Landmarks Foundation of Ind.
 - Jeffersonville, Indiana
- 6. Camera facing west 7. Photo 10 of 161



- 400 block Spring Old Jeffersonville Historic District
- 2. Jeffersonville, Indiana
- 3. Marty Hedgepeth
- 4. December, 1984
- Hist. Landmarks Foundation of Ind. Jeffersonville, Indiana
- 6. Camera facing north 7. Photo 11 of 161



Citizens National Bank, 400 block Spring Old Jeffersonville Historic District

- 2. Jeffersonville, Indiana
- 3. Marty Hedgepeth
- 4. December, 1984
- 5. Hist. Landmarks Foundation of Ind. Jeffersonville, Indiana

A LOS LOS

6. Camera facing east 7. Photo 12 of 161



- Masonic Temple, 509 Spring Old Jeffersonville Historic District
- 2. Jeffersonville, Indiana
- 3. Marty Hedgepeth
- 4. December, 1984
- 5. Hist. Landmarks Foundation of Ind. Jeffersonville, Indiana
- 6. Camera facing west 7. Photo 13 of 161



- 519-31 Spring Old Jeffersonville Historic District
- 2. Jeffersonville, Indiana
- 3. Marty Hedgepeth
- 4. December, 1984
- Hist. Landmarks Foundation of Ind. Jeffersonville, Indiana
- 6. Camera facing west 7. Photo 14 of 161



423-31 East Riverside Drive Old Jeffersonville Historic District

- 2. Jeffersonville, Indiana
- 3. Marty Hedgepeth
- 4. December, 1984
- 5. Hist. Landmarks Foundation of Ind. Jeffersonville, Indiana
- 6. Camera facing north 7. Photo 15 of 161



- 131 West Chestnut Street Old Jeffersonville Historic District
- 2. Jeffersonville, Indiana
- 3. Marty Hedgepeth
- 4. December 1984
- 5. Historic Landmarks Foundation of IN
 - Jeffersonville, Indiana

1. Pott

6. camera facing East 7. photo 47 of 161



- Grisamore House, 111 West Chestnut, Old Jeffersonville Historic District
- 2. Jeffersonville, Indiana
- 3. Marty Hedgepeth
- 4. December 1984
- 5. Historic Landmarks Foundation
 - of Indiana, Jeffersonville, Indiana
- 6. camera facing south 7. photo 48 of 161



- 100 block West Chestnut Old Jeffersonville Historic District
- 2. Jeffersonville, Indiana
- 3. Marty Hedgepeth
- 4. December 1984
- 5. Historic Landmarks Foundation
 - of Indiana, Jeffersonville, Indiana
- 6. camera facing north 7. photo 49 of 161



- 1. 100 East Chestnut, Old Jeffersonville H.D.
- 2. Jeffersonville, Indiana
- 3. Marty Hedgepeth
- 4. December 1984
- 5. Historic Landmarks Foundation

of Indiana, Jeffersonville, Indiana

- 6. camera facing north
- 7. photo 50 of 161



- 1. 100 block East Chestnut
 - . Old Jeffersonville Historic District
- 2. Jeffersonville, Indiana
- 3. Marty Hedgepeth
- 4. December 1984
- 5. Historic Landmarks Foundation
 - of Indiana, Jeffersonville, Indiana
- 6. camera facing east 7. photo 51 of 161



- 200 block East Chestnut Old Jeffersonville Historic District
- 2. Jeffersonville, Indiana
- 3. Marty Hedgepeth
- 4. December 1984
- 5. Historic Landmarks Foundation
 - of Indiana, Jeffersonville, Indiana
- 6. camera facing north 7. photo 52 of 161



- 1. 209 E. Chestnut, Old Jeffersonville H.D.
- 2. Jeffersonville, Indiana
- 3. Marty Hedgepeth
- 4. December 1984
- Historic Landmarks Foundation of Indiana, Jeffersonville, Indiana
- 6. camera facing northwest, Indiana
- 7. photo 53 of 161



- 200 block East Chestnut Old Jeffersonville Historic District
- 2. Jeffersonville, Indiana
- 3. Marty Hedgepeth
- 4. December 1984
- 5. Historic Landmarks Foundation
 - of Indiana, Jeffersonville, Indiana
- 6. camera facing west 7. photo 54 of 161



- 200 block East Chestnut Old Jeffersonville Historic District
- 2. Jeffersonville, Indiana
- 3. Marty Hedgepeth
- 4. December 1984
- 5. Historic Landmarks Foundation
 - of Indiana, Jeffersonville, Indiana
- 6. camera facing south 7. photo 55 of 161



- 1. 300 block East Chestnut
 - Old Jeffersonville Historic District
- 2. Jeffersonville, Indiana
- 3. Marty Hedgepeth
- 4. December 1984
- 5. Historic Landmarks Foundation
 - of Indiana, Jeffersonville, Indiana
- 6. camera facing southeast 7. photo 56 of 161



- 1. Old Christian Church, 330 East Chestnut Old Jeffersonville Historic District
- 2. Jeffersonville, Indiana
- 3. Marty Hedgepeth
- 4. November 1984
- 5. Historic Landmarks Foundation
 - of Indiana, Jeffersonville, Indiana
 - 6. camera facing southeast 7. photo 57 of 161



- St. Augustine Roman Catholic Church 301 E. Chestnut, Old Jeffersonville H.D.
 - 301 E. Chesthut, Uld Jeffersonville
- 2. Jeffersonville, Indiana
- 3. Marty Hedgepeth
- 4. December 1984
- Historic Landmarks Foundation of Indiana, Jeffersonville, Indiana
- 6. camera facing northwest 7. photo 58 of 161



- 1. 300 block East Chestnut
 - Old Jeffersonville Historic District
- 2. Jeffersonville, Indiana
- 3. Marty Hedgepeth
- 4. December 1984
- 5. Historic Landmarks Foundation
 - of Indiana, Jeffersonville, Indiana
- 6. camera facing west 7. photo 59 of 161



- 1. 323 East Chestnut, Old Jeffersonville H.D.
- 2. Jeffersonville, Indiana
- 3. Marty Hedgepeth
- 4. December 1984
- 5. Historic Landmarks Foundation of Indiana, Jeffersonville, Indiana
 - camera facing northwest
- 6.
- 7. photo 60 of 161



- First Presbyterian Church, 400 E. Chestnut Old Jeffersonville Historic District
- 2. Jeffersonville, Indiana
- 3. Marty Hedgepeth
- 4. December 1984
- 5. Historic Landmarks Foundation
 - of Indiana, Jeffersonville, Indiana

THECREST

6. camera facing east 7. photo 61 of 161



- 1. 400 block East Chestnut
 - Old Jeffersonville Historic District
- 2. Jeffersonville, Indiana
- 3. Marty Hedgepeth
- 4. December 1984
- 5. Historic Landmarks Foundation
 - of Indiana, Jeffersonville, Indiana
- 6. camera facing south 7. photo 62 of 161



400 block East Chestnut Old Jeffersonville Historic District

2. Jeffersonville, Indiana

DUK

- 3. Marty Hedgepeth
- 4. December 1984
- 5. Historic Landmarks Foundation
 - of Indiana, Jeffersonville, Indiana
- 6. camera facing northwest 7. photo 63 of 161



400 block East Chestnut Old Jeffersonville Historic District

- 2. Jeffersonville, Indiana
- 3. Marty Hedgepeth
- 4. December 1984
- 5. Historic Landmarks Foundation
 - of Indiana, Jeffersonville, Indiana
- 6. camera facing west 7. photo 64 of 161



200 Street, Old Jeffersonville H.D.

- 2. Jeffersonville, Indiana
- 3. Marty Hedgepeth
- 4. December 1984

1.

5. Historic Landmarks Foundation

of Indiana, Jeffersonville, Indiana

- 6. camera facing southwest
- 7. photo 65 of 161



- 200 block East Maple Old Jeffersonville Historic District
- 2. Jeffersonville, Indiana
- 3. Marty Hedgepeth
- 4. December, 1984
- 5. Hist. Landmarks Foundation of Ind. Jeffersonville, Indiana
- 6. Camera facing south 7. Photo 69 of 161



- 1. 200 block East Maple
 - Old Jeffersonville Historic District
- 2. Jeffersonville, Indiana
- 3. Marty Hedgepeth
- 4. December, 1984
- 5. Hist. Landmarks Foundation of Ind. Jeffersonville, Indiana
- 6. Camera facing south 7. Photo 70 of 161



- 400 block East Maple Old Jeffersonville Historic District
- 2. Jeffersonville, Indiana
- 3. Marty Hedgepeth
- 4. December, 1984
- 5. Hist. Landmarks Foundation of Ind. Jeffersonville, Indiana
- 6. Camera facing south 7. Photo 75 of 161

SC



- 1. 400 block East Maple
 - Old Jeffersonville Historic District
- 2. Jeffersonville, Indiana
- 3. Marty Hedgepeth
- 4. December, 1984
- 5. Hist. Landmarks Foundation of Ind. Jeffersonville, Indiana
- 6. Camera facing West 7. Photo 77 of 161



- 500 block East Maple Old Jeffersonville Historic District
- 2. Jeffersonville, Indiana
- 3. Marty Hedgepeth
- 4. December, 1984
- 5. Hist. Landmarks Foundation of Ind. Jeffersonville, Indiana
- 6. Camera facing south 7. Photo 78 of 161



- 1. 505-513 East Maple Old Jeffersonville Historic District
- 2. Jeffersonville, Indiana
- 3. Marty Hedgepeth
- 4. December, 1984
- 5. Hist. Landmarks Foundation of Ind.
 - Jeffersonville, Indiana
- 6. Camera facing west 7. Photo 79 of 161



- 1. 500 block East Maple
 - Old Jeffersonville Historic District
- 2. Jeffersonville, Indiana
- 3. Marty Hedgepeth
- 4. December, 1984
- 5. Hist. Landmarks Foundation of Ind. Jeffersonville, Indiana
- 6. Camera facing west 7. Photo⁸⁰ of 161



- 500 block East Maple Old Jeffersonville Historic District
- 2. Jeffersonville, Indiana
- 3. Marty Hedgepeth
- 4. December, 1984
- 5. Hist. Landmarks Foundation of Ind. Jeffersonville, Indiana
- 6. Camera facing South 7. Photo 81 of 161



- 600 block East Maple Old Jeffersonville Historic District
- 2. Jeffersonville, Indiana
- 3. Marty Hedgepeth
- 4. December, 1984
- 5. Hist. Landmarks Foundation of Ind. Jeffersonville, Indiana
- 6. Camera facing west 7. Photo 82 of 161



- 600 block East Maple Old Jeffersonville Historic District
- 2. Jeffersonville, Indiana
- 3. Marty Hedgepeth
- 4. December, 1984
- 5. Hist. Landmarks Foundation of Ind. Jeffersonville, Indiana
- 6. Camera facing west 7. Photo 83 of 161



- 1. 600 block East Maple
 - Old Jeffersonville Historic District
- 2. Jeffersonville, Indiana
- 3. Marty Hedgepeth
- 4. December, 1984
- 5. Hist. Landmarks Foundation of Ind. Jeffersonville, Indiana
- 6. Camera facing south 7. Photo 84 of 161



- 600 block East Maple Old Jeffersonville Historic District
- 2. Jeffersonville, Indiana
- 3. Marty Hedgepeth
- 4. December, 1984
- 5. Hist. Landmarks Foundation of Ind.
 - Jeffersonville, Indiana
- 6. Camera facing south 7. Photo 85 of 161



- 700 block East Maple
 Old Jeffersonville Historic District
- 2. Jeffersonville, Indiana
- 3. Marty Hedgepeth
- 4. December, 1984
- 5. Hist. Landmarks Foundation of Ind. Jeffersonville, Indiana
- 6. Camera facing NE 7. Photo 86 of 161



- 700 block East Maple Old Jeffersonville Historic District
- 2. Jeffersonville, Indiana
- 3. Marty Hedgepeth
- 4. December, 1984
- Hist. Landmarks Foundation of Ind. Jeffersonville, Indiana
- 6. Camera facing West 7. Photo 87 of 161



- 1. 700 block East Maple
 - Old Jeffersonville Historic District
- 2. Jeffersonville, Indiana
- 3. Marty Hedgepeth
- 4. December, 1984
- 5. Hist. Landmarks Foundation of Ind. Jeffersonville, Indiana
- 6. Camera facing South 7. Photo 88 of 161



- 700 block East Maple Old Jeffersonville Historic District
- 2. Jeffersonville, Indiana
- 3. Marty Hedgepeth
- 4. December, 1984
- 5. Hist. Landmarks Foundation of Ind. Jeffersonville, Indiana
- 6. Camera facing South 7. Photo 89 of 161



- 1. 800 block East Maple
 - Old Jeffersonville Historic District
- 2. Jeffersonville, Indiana
- 3. Marty Hedgepeth
- 4. December, 1984
- 5. Hist. Landmarks Foundation of Ind. Jeffersonville, Indiana
- 6. Camera facing West 7. Photo 90 of 161



- 1. 800 block East Maple
 - Old Jeffersonville Historic District
- 2. Jeffersonville, Indiana
- 3. Marty Hedgepeth
- 4. December, 1984
- 5. Hist. Landmarks Foundation of Ind. Jeffersonville, Indiana

Mayel

6. Camera facing South 7. Photo 91 of 161



- 1. 900 block East Maple
 - Old Jeffersonville Historic District
- 2. Jeffersonville, Indiana
- 3. Marty Hedgepeth
- 4. December, 1984
- 5. Hist. Landmarks Foundation of Ind. Jeffersonville, Indiana
- 6. Camera facing North 7. Photo 92 of 161



- 1. 900 block East Maple
 - Old Jeffersonville Historic District
- 2. Jeffersonville, Indiana
- 3. Marty Hedgepeth
- 4. December, 1984
- 5. Hist. Landmarks Foundation of Ind. Jeffersonville, Indiana
- 6. Camera facing East 7. Photo 93 of 161



- 900 block East Maple Old Jeffersonville Historic District
- 2. Jeffersonville, Indiana
- 3. Marty Hedgepeth
- 4. November, 1984
- 5. Hist. Landmarks Foundation of Ind.
 - Jeffersonville, Indiana
- 6. Camera facing North 7. Photo 94 of 161



- 900 block East Maple Old Jeffersonville Historic District
- 2. Jeffersonville, Indiana
- 3. Marty Hedgepeth
- 4. December, 1984
- 5. Hist. Landmarks Foundation of Ind. Jeffersonville, Indiana
- 6. Camera facing NW 7. Photo 95 of 161



- 1. 900 block East Maple
 - Old Jeffersonville Historic District
- 2. Jeffersonville, Indiana
- 3. Marty Hedgepeth
- 4. December, 1984
- 5. Hist. Landmarks Foundation of Ind. Jeffersonville, Indiana
- 6. Camera facing West 7. Photo 96 of 161



- 100 block West Court Old Jeffersonville Historic District
- 2. Jeffersonville, Indiana
- 3. Marty Hedgepeth
- 4. December, 1984
- 5. Hist. Landmarks Foundation of Ind. Jeffersonville, Indiana
- 6. Camera facing East 7. Photo 97 of 161



- NE corner Court and Kentucky Old Jeffersonville Historic District
- 2. Jeffersonville, Indiana
- 3. Marty Hedgepeth
- 4. December, 1984
- 5. Hist. Landmarks Foundation of Ind. Jeffersonville, Indiana
- 6. Camera facing NW 7. Photo 98 of 161



- Warder Park & Old Library, 100 block E. Ct Old Jeffersonville Historic District
- 2. Jeffersonville, Indiana
- 3. Marty Hedgepeth
- 4. December, 1984
- Hist. Landmarks Foundation of Ind. Jeffersonville, Indiana
- 6. Camera facing NW 7. Photo 99 of 161



- 700 block East Court Old Jeffersonville Historic District
- 2. Jeffersonville, Indiana
- 3. Marty Hedgepeth
- 4. December, 1984
- 5. Hist. Landmarks Foundation of Ind. Jeffersonville, Indiana
- 6. Camera facing West 7. Photo 100 of 161



- 1. 700-711 East Court
 - Old Jeffersonville Historic District
- 2. Jeffersonville, Indiana
- 3. Marty Hedgepeth
- 4. December, 1984
- 5. Hist. Landmarks Foundation of Indiana Jeffersonville, Indiana
- 6. Camera facing NW 7. Photo 101 of 161



- 1. 700 East Court
 - Old Jeffersonville Historic District
- 2. Jeffersonville, Indiana
- 3. Marty Hedgepeth
- 4. December, 1984
- Hist. Landmarks Foundation of Ind. Jeffersonville, Indiana
- 6. Camera facing South 7. Photo 102 of 161



- 1. 800 block East Court
 - Old Jeffersonville Historic District
- 2. Jeffersonville, Indiana
- 3. Marty Hedgepeth
- 4. December, 1984
- 5. Hist. Landmarks Foundation of Ind. Jeffersonville, Indiana
- 6. Camera facing North 7. Photo 103 of 161



- 1. 800 BlockEast Court
 - Old Jeffersonville Historic District
- 2. Jeffersonville, Indiana
- 3. Marty Hedgepeth
- 4. December, 1984
- Hist. Landmarks Foundation of Ind. Jeffersonville, Indiana
- 6. Camera facing East 7. Photo 104 of 161



- 800 block East Court Old Jeffersonville Historic District
- 2. Jeffersonville, Indiana

62

- 3. Marty Hedgepeth
- 4. December, 1984
- Hist. Landmarks Foundation of Ind. Jeffersonville, Indiana
- 6. Camera facing South 7. Photo 105 of 161



- 1. 900 block East Court
 - Old Jeffersonville Historic District
- 2. Jeffersonville, Indiana
- 3. Marty Hedgepeth
- 4. December, 1984
- Hist. Landmarks Foundation of Ind. Jeffersonville, Indiana
- 6. Camera facing East 7. Photo 106 of 161



- 900 block East Court Old Jeffersonville Historic District
- 2. Jeffersonville, Indiana
- 3. Marty Hedgepeth
- 4. December, 1984
- 5. Hist. Landmarks Foundation of Ind.
 - Jeffersonville, Indiana
- 6. Camera facing East 7. Photo 107 of 161

----- 101



10.

- 900 block East Court Old Jeffersonville Historic District
- 2. Jeffersonville, Indiana
- 3. Marty Hedgepeth
- 4. December, 1984
- 5. Hist. Landmarks Foundation of Ind. Jeffersonville, Indiana
- 6. Camera facing North 7. Photo 108 of 161

Photo 100



- 900 block East Court Old Jeffersonville Historic District
- 2. Jeffersonville, Indiana
- 3. Marty Hedgepeth
- 4. December, 1984
- 5. Hist. Landmarks Foundation of Ind. Jeffersonville, Indiana
- 6. Camera facing North 7. Photo 109 of 161



10

- 1. 100 block Fort Street
- Old Jeffersonville Historic District
- 2. Jeffersonville, Indiana
- 3. Marty Hedgepeth
- 4. December, 1984
- 5. Hist. Landmarks Foundation of Ind. Jeffersonville, Indiana
- 6. Camera facing NW 7. Photo 110 of 161



- 100 block Clark Street Old Jeffersonville Historic District
- 2. Jeffersonville, Indiana
- 3. Marty Hedgepeth
- 4. December, 1984
- 5. Hist. Landmarks Foundation of Ind. Jeffersonville, Indiana
- 6. Camera facing NW 7. Photo 111 of 161



- 400 block Pearl Old Jeffersonville Historic District
 Jeffersonville Indiana
- 2. Jeffersonville, Indiana
- 3. Marty Hedgepeth
- 4. December, 1984
- Hist. Landmarks Foundation of Ind. Jeffersonville, Indiana
- 6. Camera facing North 7. Photo 112 of 161

I HULU .



- 1. 300 block Pearl
 - Old Jeffersonville Historic District
- 2. Jeffersonville, Indiana
- 3. Marty Hedgepeth
- 4. December, 1984
- 5. Hist. Landmarks Foundation of Ind. Jeffersonville, Indiana
- 6. Camera facing East 7. Photo 113 of 161



- 1. 300 block Pearl
 - Old Jeffersonville Historic District
- 2. Jeffersonville, Indiana
- 3. Marty Hedgepeth
- 4. December, 1984
- 5. Hist. Landmarks Foundation of Ind.
 - Jeffersonville, Indiana
- 6. Camera facing West 7. Photo 114 of 161



- 1. 313 Pear1
 - Old Jeffersonville Historic District
- 2. Jeffersonville, Indiana
- 3. Marty Hedgepeth
- 4. December, 1984
- Hist. Landmarks Foundation of Ind. Jeffersonville, Indiana
- 6. Camera facing West 7. Photo 115 of 161



300 block Pearl Old Jeffersonville Historic District

- 2. Jeffersonville, Indiana
- 3. Marty Hedgepeth
- 4. December, 1984
- Hist. Landmarks Foundation of Ind. Jeffersonville, Indiana
- 6. Camera facing East 7. Photo 116 of 161



- 1. 200 block Pearl Old Jeffersonville Historic District
- 2. Jeffersonville, Indiana

105.

- 3. Marty Hedgepeth
- 4. December, 1984
- 5. Hist. Landmarks Foundation of Ind. Jeffersonville, Indiana
- 6. Camera facing South 7. Photo 117 of 161



- 1. 200 block Pearl
 - Old Jeffersonville Historic District
- 2. Jeffersonville, Indiana
- 3. Marty Hedgepeth
- 4. December, 1984
- 5. Hist. Landmarks Foundation of Ind. Jeffersonville, Indiana
- 6. Camera facing East 7. Photo 118 of 161



- South Side West Market from Pearl Old Jeffersonville Historic District
- 2. Jeffersonville, Indiana
- 3. Marty Hedgepeth
- 4. December, 1984

F 110

- 5. Hist. Landmarks Foundation of Ind. Jeffersonville, Indiana
- 6. Camera facing SW 7. Photo 119 of 161



- 1. 100 block Pearl
- 01d Jeffersonville Historic District
- 2. Jeffersonville, Indiana
- 3. Marty Hedgepeth
- 4. December, 1984
- 5. Hist. Landmarks Foundation of Ind. Jeffersonville, Indiana

モジン、

6. Camera facing South 7. Photo 120 of 161

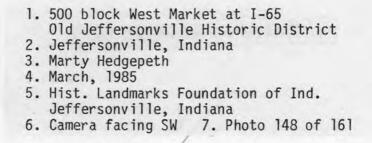


- 100 block Pearl Street
 Old Jeffersonville Historic District
- 2. Jeffersonville, Indiana
- 3. Marty Hedgepeth
- 4. December, 1984
- 5. Hist. Landmarks Foundation of Ind. Jeffersonville, Indiana
- 6. Camera facing NW 7. Photo 121 of 161



- SW corner Mulberry and West Maple Old Jeffersonville Historic District
- 2. Jeffersonville, Indiana
- 3. Marty Hedgepeth
- 4. March, 1985
- Hist. Landmarks Foundation of Ind. Jeffersonville, Indiana
- 6. Camera facing SW 7. Photo 147 of 161







- 500 block West Market at I-65 Old Jeffersonville Historic District
- 2. Jeffersonville, Indiana
- 3. Marty Hedgepeth
- 4. March, 1985
- 5. Hist. Landmarks Foundation of Ind. Jeffersonville, Indiana
- 6. Camera facing NW 7. Photo 149 of 161



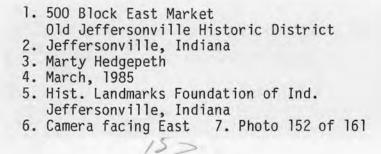
- 500-600 block West Riverside Old Jeffersonville Historic District
- 2. Jeffersonville, Indiana
- 3. Marty Hedgepeth
- 4. March, 1985
- 5. Hist. Landmarks Foundation of Ind. Jeffersonville, Indiana
- 6. Camera facing West 7. Photo 150 of 161



- 1. 500 block East Market
 - Old Jeffersonville Historic District
- 2. Jeffersonville, Indiana
- 3. Marty Hedgepeth
- 4. March, 1985
- Hist. Landmarks Foundation of Ind. Jeffersonville, Indiana
- 6. Camera facing North 7. Photo 151 of 161

-+49-151







- 500 Block East Chestnut Old Jeffersonville Historic District
 Jeffersonville, Indiana
- 3. Marty Hedgepeth
- 4. March, 1985
- 5. Hist. Landmarks Foundation of Ind.
 - Jeffersonville, Indiana
- 6. Camera facing East 7. Photo 153 of 161



- 1. 500 block East Chestnut
 - Old Jeffersonville Historic District
- 2. Jeffersonville, Indiana
- 3. Marty Hedgepeth
- 4. March, 1985
- Hist. Landmarks Foundation of Ind. Jeffersonville, Indiana
- 6. Camera facing North 7. Photo 154 of 161



- 1000 block East Maple Old Jeffersonville Historic District
 Jeffersonville, Indiana
 Marty Hedgepeth
 March, 1985
 Hist. Landmarks Foundation of Ind. Jeffersonville, Indiana
- 6. Camera facing SE 7. Photo 155 of 161





- 1. 300 block Graham
 - Old Jeffersonville Historic District
- 2. Jeffersonville, Indiana
- 3. Marty Hedgepeth
- 4. March, 1985
- Hist. Landmarks Foundation of Ind. Jeffersonville, Indiana
- 6. Camera facing SW 7. Photo 156 of 161



- 1. 400 Block Graham
 - Old Jeffersonville Historic District
- 2. Jeffersonville, Indiana
- 3. Marty Hedgepeth
- 4. March, 1985
- 5. Hist. Landmarks Foundation of Ind.
 - Jeffersonville, Indiana
- 6. Camera facing East 7. Photo 157 of 161

6 81



- 1. 800 block East 7th
 - Old Jeffersonville Historic District
- 2. Jeffersonville, Indiana
- 3. Marty Hedgepeth
- 4. March, 1985
- 5. Hist. Landmarks Foundation of Ind.
 - Jeffersonville, Indiana
- 6. Camera facing North 7. Photo 158 of 161



 500 block East Court Old Jeffersonville Historic District
 Jeffersonville, Indiana
 Marty Hedgepeth
 March, 1985
 Hist. Landmarks Foundation of Ind. Jeffersonville, Indiana
 Camera facing North 7. Photo 159 of 161

Nº 51



- 1. 500 block East Court
 - Old Jeffersonville Historic District
- 2. Jeffersonville, Indiana
- 3. Marty Hedgepeth
- 4. March, 1985
- 5. Hist. Landmarks Foundation of Ind. Jeffersonville, Indiana
- 6. Camera facing East 7. Photo 160 of 161

Missing Core Documentation

Property Name Old Jeffersonville Historic District Clark County, IN 87001461

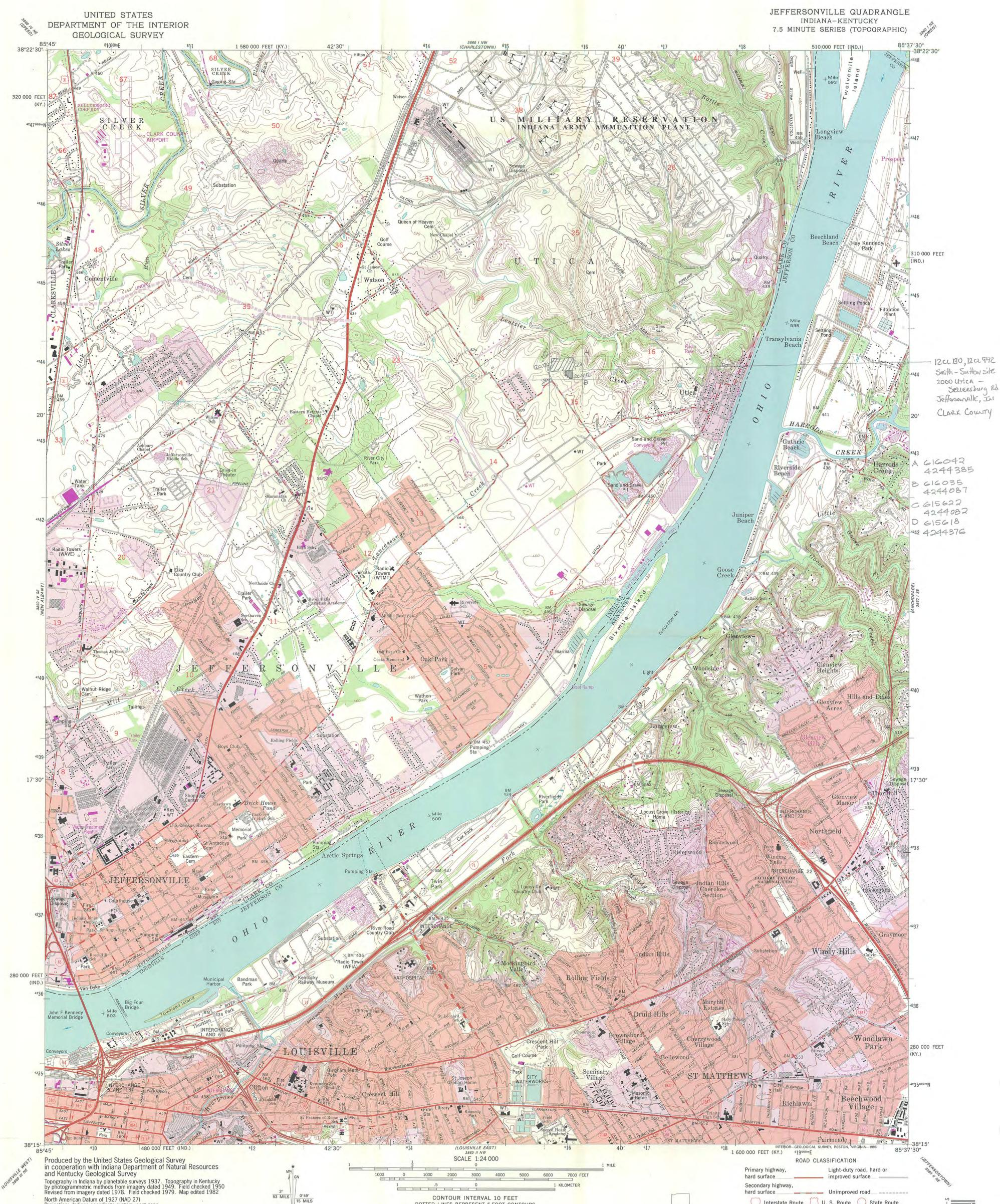
County, State Reference Number

The following Core Documentation is missing from this entry:

Nomination Form

X Photographs (#s: 1/5, 16-46, 66-68, 71-74, 76, 1/02, 122-146, 161)

USGS Map



North American Datum of 1927 (NAD 27) Projection: Indiana coordinate system, east zone (transverse Mercator) 10 000-foot ticks: Indiana coordinate system, east zone and Kentucky coordinate system, north zone Blue 1000-meter Universal Transverse Mercator ticks, zone 16 North American Datum of 1983 (NAD 83) is shown by dashed corner ticks. The values of the shift between NAD 27 and NAD 83 for 7.5-minute intersections are obtainable from National Geodetic Survey NADCON software

There may be private inholdings within the boundaries of the National or State reservations shown on this map

Indiana area lies within Clark Military Grant. Dotted land Lines established by private surveys UTM GRID AND 1995 MAGNETIC NORTH DECLINATION AT CENTER OF SHEET FOR SALE BY U. S. GEOLOGICAL SURVEY, DENVER, COLORADO 80225 OR RESTON, VIRGINIA 22092, INDIANA DEPARTMENT OF NATURAL RESOURCES, INDIANAPOLIS, INDIANA 46204, KENTUCKY GEOLOGICAL SURVEY, LEXINGTON, KENTUCKY 40506,

20% TOTAL RECOVERED FIBER

AND KENTUCKY DEPARTMENT OF COMMERCE, FRANKFORT, KENTUCKY 40601 A FOLDER DESCRIBING TOPOGRAPHIC MAPS AND SYMBOLS IS AVAILABLE ON REQUEST

CONTOUR INTERVAL 10 FEET

DOTTED LINES REPRESENT 5-FOOT CONTOURS NATIONAL GEODETIC VERTICAL DATUM OF 1929

Revisions shown in purple compiled in cooperation with State of Indiana agencies from imagery dated 1992-93 and other sources. Map edited 1995

INDIAN/

QUADRANGLE LOCATION

🗍 Interstate Route 🗍 U. S. Route 🔵 State Route

JEFFERSONVILLE, IN-KY

38085-C6-TF-024

1993

DMA 3860 I SW-SERIES V851

2-E5E00-70-0032399

Information shown in purple may not meet USGS content standards and may conflict with previously mapped contours WASO Form - 177 ("R" June 1984)

UNITED STATES DEPARTMENT OF THE INTERIOR NATIONAL PARK SERVICE

NATIONAL REGISTER OF HISTORIC PLACES EVALUATION/RETURN SHEET

01d	Jeffersonville	Historic	District
Clar	rk County		
TND	TANA		

resubmission nomination by p owner objection appeal Substantive Review:		nt	Matered in Jo	Federal Ager	ate: 2/7/89
Reviewer's comment		La request	L appear		
6	At	por proble	+	Reviewer Discipline Date	eria
Nomination returned	d for:technical co substantive	rrections cited below reasons discussed below	w		
1. Name					
2. Location					
3. Classification					
Category	Ownership Public Acquis	ition	Status Accessible	Pre	isent Use
4. Owner of Propert	TY .				
5. Location of Lega	Description				
6. Representation in	Existing Surveys				
	en determined eligible?	🗆 yes 🛛	no		
7. Description					
Condition excellent good fair	 deteriorated ruins unexposed 	Check o unal alter	tered		ack one original site moved date
Describe the present	and original (if known)	physical appearance			

summary paragraph	
completeness	
Clarity	
alterations/integrity	
dates	
boundary selection	

8. Significance

Period	Areas of	Significance-	Check and	justify	below
--------	----------	---------------	-----------	---------	-------

Specific dates Builder/Architect Statement of Significance (in one paragraph)

ummary paragraph	
completeness	
🗆 clarity	
applicable criteria	
justification of areas checked	
relating significance to the resource	
context	
relationship of integrity to significance	e
justification of exception	

____ other

9. Major Bibliographical References

10. Geographical Data

Acreage of nominated property	
Quadrangle name	
UTM References	

Verbal boundary description and justification

11. Form Prepared By

12. State Historic Preservation Officer Certification

The evaluated significance of this property within the state is:

national	state	
Hational	state	

date

State Historic	Preservation	Officer	signature

t	i	t	l	е
-				

13. Other

Maps
Photographs
Other

Questions concerning this nomination may be directed to __

Sin	ned	N
Sig	neu	-

_ Date

local

Phone:

Comments for any item may be continued on an attached sheet

WASO Form - 177 ("R" June 1984) UNITED STATES DEPARTMENT OF THE INTERIOR NATIONAL PARK SERVICE

\$700x4lej

NATIONAL REGISTER OF HISTORIC PLACES EVALUATION/RETURN SHEET

Clark County	ille Historic District		Working No 2 7 1987
ALABAMA INDI	ANA		Fed. Reg. Date:
resubmission			RETURN_ 9-8-87
	n or local government		REJECT
owner objection			Federal Agency:
appeal			
		appeal	LANR decision
Substantive Review:	sample request		Colve decision
Reviewer's comments:			
	<i></i>		Recom./Criteria
	· • ·		Reviewer
			Discipline
			Date
			see continuation sheet
	í.		
Nomination returned for	: <u>A</u> technical corrections cite substantive reasons discus		
1. Name			
2. Location			
3. Classification			
Category	Ownership Public Acquisition	Status Accessible	Present Use
4. Owner of Property			
5. Location of Legal Des	cription		
6. Representation in Exi	sting Surveys		
Has this property been de	etermined eligible? 🛛 🗍 yes	🗆 no	
7. Description		ú.	
Condition		Check one	Check one
- excellent	deteriorated	unaltered	original site
good		altered	moved date
☐ fair	unexposed		
Describe the present and	original (if known) physical appe	arance	
summary paragraph		>	
Completeness			
Clarity			
alterations/integrity			
dates			
boundary selection			
Doutidary selection			

8. Significance

Period Areas of Significance–Check and	justity	below
--	---------	-------

Specific dates Builder/Architect Statement of Significance (in one paragraph)

summary paragraph	
🗆 completeness 🖕	
Clarity	
applicable criteria	
justification of areas checked	
relating significance to the resource	
context	
relationship of integrity to significance	
justification of exception	
other	

9. Major Bibliographical References

10. Geographical Data

Acreage of nominated property	
Quadrangle name	
UTM References	

Verbal boundary description and justification

11. Form Prepared By

12. State Historic Preservation Officer Certification

The evaluated significance of this property within the state is:

_____national _____state _____local

State Historic Preservation Officer signature

title	date				
13. Other	Past Office	is under	fedural Aug	Rerammon on	uncrehip, has
□ Maps TL □ Photographs PL ☑ Other	- Jedende Par inde promise,	spinsenhalm	in and or lon	and of entent.	to Sent?
Questions concerning t	his nomination may be	directed to			
Signed	Syren	Date	9/8/87	Phone:	

Comments for any item may be continued on an attached sheet

GPO 918-450



BOARD OF COMMISSIONERS RECEIVED

CLARK COUNTY

CITY-COUNTY BUILDING JEFFERSONVILLE, INDIANA 47130 812 - 283-4451 Ext. 25 or 26 SEP 15 1987

DIV. OF HIST. PRES & ARCHEOL

DAVID P. VARBLE JR., Attorney ROBERT L. SCOTT, Superintenden

PAUL F. GARRETT, President LARRY R. DEAN LARRY G. COATS

January 7, 1987

James M. Ridenour State Historic Preservation Officer Department of Natural Resources State Office Building Indianapolis, Indiana 46204

RE: Old Jeffersonville Historic District

Dear Mr. Ridenour:

The Board of Clark County Commissioners has a keen awareness of the value of preserving historic buildings. Each Commissioner is familiar with the area encompassed by the Old Jeffersonville Historic District. The Board of County Commissioners is in favor of the establishment of the District as outlined.

Very truly yours,

Browles

David P. Varble, Jr. County Attorney

hm





INDIANAPOLIS, 46204

DEPARTMENT OF NATURAL RESOURCES State Office Building

> James M. Ridenour DIRECTOR

> > Division of Historic Preservation Indiana State Museum 202 North Alabama Street Indianapolis, Indiana 46204

July 22, 1987

Carol D. Shull Acting Chief of Registration D O I, NPS W 434 Washington, D.C. 20240

Dear Ms. Shull:

Enclosed is a National Register Nomination for the Old Jeffersonville Historic District in Jeffersonville, Clark County, Indiana

The Indiana Professional Review Board reviewed the nomination, and voted to recommend its inclusion in the National Register.

Very truly yours,

and a. Ha

Richard A. Gantz Assistant to the State Historic Preservation Officer

RAG: dmp



"EQUAL OPPORTUNITY EMPLOYER"



INDIANA DEPARTMENT OF NATURAL RESOURCES

JAMES M. RIDENOUR, DIRECTOR

a Star He

Division of Historic Preservation and Archaeology 202 North Alabama-Street Indianapolis, Indiana 46204 317-232-1646

September 23, 1987

Carol D. Shull, Acting Chief of Registration D O I, NPS W434 Washington, D.C. 20240

Dear Ms. Shull:

Enclosed is the National Register nomination for the Old Jeffersonville Historic District in Jeffersonville, Clark County, Indiana. This nomination was returned to our office on September 15, 1987 with a request for evidence of notification of the head of the U.S. Postal Service's Office of Real Estate. Although a building referred to as the "Old Post Office" lies within the district, it is no longer federally owned. No notification of a federal official was therefore necessary.

I trust since this return was made in error by your technical reviewer, it will not count as a return for purposes of your audit of our National Register program. Please contact me if you have any further questions about this nomination.

Sincerely,

ank. Dund

Frank D. Hurdis, Jr. 🗸 Architectural Historian

RECEIMED

SEP 3 0 1987

NATIONAL REGISTER

"EQUAL OPPORTUNITY EMPLOYER"