NPS Form 10-900 (Oct. 1990)	NPS/William C. Page, Public Historian, Word Processor Format	OMB No. 1024-0018
United States Department of the In National Park Service	nterior RECEIVED 22	280
National Register of Historic Registration Form	Places FEB 2 6 K	996
appropriate line or by entering the information applicable." For functions, architectural clas	ing determinations for individual properties and districts. See inst istration Form (National Register Bulletin 6 and Register Of all SI n requested. If an item does not apply to the property Court Provident sification, materials, and areas of significance, enter only categori rative items on continuation sheets (NPS Form 10-900a). Use a ty	es and subcategories from the
1. Name of Property		
historic name SPRING other names/site number	CREEK MEETING HOUSE/H STREET MISSION	
2. Location		
	th H Street	<u>N/A</u> not for publication
city or townOskaloo	sa	<u>N/A</u> vicinity
state <u>IOWa</u> code _	IA county Mahaska code 123 zip co	de <u>52577</u>
_ request for determination of eligib Historic Places and meets the proceed (X meets _ does not meet) the Natio _ statewide X local(N) (See conti 	the National Historic Preservation Act, as amended, I hereby certify boility) meets the documentation standards for registering properties dural and professional requirements set forth in 36 CFR Part 60. In bonal Register criteria. I recommend that this property be considered invation sheet for additional comments.) $\mathcal{A} - \mathcal{A} - \mathcal{A}$	in the National Register of n my opinion, the property d significant (_ nationally
State or Federal agency and bureau	Λ	
 4. National Park Service Certifica I hereby certify that the property is : entered in the National Register. See continuation sheet. determined eligible for the National Register See continuation sheet determined not eligible for the National Register removed from the National Register. Other, (Explain) 	ation Officeper Beall	Date of Action

5. Classification

Ownership of Property (Check as many lines as apply)	Category of Property (Check only one line)	Nut (Do	nber of Resources within Property not include previously listed resources in the count.)
X private _ public-local _ public-State _ public-Federal	X building(s) _ district _ site _ structure _ object		tributing Noncontributing <u>1 0</u> buildings
Name of related multiple (Enter "N/A" if property is not par The Ouaker Testimony in	property listing t of a multiple property listing) Oskaloosa, Iowa	Nub	nber of contributing resources viously listed in the National Register 0
6. Function or Use			
Historic Functions (Enter categories from instructions RELIGION/religious structure			Inctions ies from instructions) OT IN USE
7. Description			
Architectural Classificatio (Enter categories from instructions		Materials (Enter categori	es from instructions)
No Style		foundation	Stone
		walls	Wood
		······································	Asbestos
		roof	Asphalt
		other	Glass

Mahaska County, Iowa County and State

....

Narrative Description (Describe the historic and current condition of the property on one or more continuation sheets.)

Statement of Significance 8. Applicable National Register Criteria Areas of Significance (Mark "x" on one or more lines for the criteria qualifying the property (Enter categories from instructions) for National Register listing) XA Property is associated with events that have made RELIGION a significant contribution to the broad patterns of ARCHITECTURE our history. _ B Property is associated with the lives of persons significant in our past. $\underline{X} \mathbf{C}$ Property embodies the distinctive characteristics of a type, period, or method of construction or represents the work of a master, or possesses high artistic values, or represents a significant and Period of Significance distinguishable entity whose components lack individual distinction. Circa 1880-circa 1895 Circa 1895-circa 1945 _ D Property has yielded, or is likely to yield, information important in prehistory or history. **Criteria Considerations** Significant Dates (Mark "x" on all the lines that apply) Property is: Circa 1880 Circa 1895 XA owned by a religious institution or used for religious purposes. Significant Person XΒ removed from its original location. (Complete if Criterion B is marked above) a birthplace or grave. С N/A D a cemetery. Cultural Affiliation E a reconstructed building, object, or structure. _ F a commemorative property. _ G less than 50 years of age or achieved significance within the past 50 years. Architect/Builder Unknown

Mahaska County, Iowa

County and State

Narrative Statement of Significance - (Explain the significance of the property on one or more continuation sheets)

9. Major Bibliography References

Bibliography

(Cite the books, articles and other sources used in preparing this f	orm on one or more continuation sheets.)
Previous documentation on file (NPS):	Primary location of additional data:
_ previous determination of individual listing (36	\underline{X} State Historical Preservation Office
CFR 67) has been requested	_ Other State agency
_ previously listed in the National Register	_ Federal agency
_ previously determined eligible by the National	Local government
Record	_ University
_ designated a National Historic Landmark	_ Other
_ recorded by American Buildings Survey	Name of repository
#	

_ recorded by Historic American Engineering Record # _____

10. Geographical Data

Easting

Easting

Zone Easting

Acreage of Property Less than one acre

UTM References

Zone

Zone

(Place additional UTM references on a continuation sheet.)

1 5 5 28 920 45 71 520 1

3 ___ / _ ___ / ___ _ ___ _ ___

Northing

Northing

Northing

Verbal	Bo	undary	Des	cri	ption		
(Describe			es of	the	property	on	a
continuati	on	sheet)					

Boundary Justification (Explain why the boundaries were selected on a continuation sheet)

11. Form Prepared By

name/title	William C. Page, Public Historian; Joanne R. Walroth		
organization _	Oskaloosa Historic Preservation Commis	sion date June 3, 1995	
street & number	520 East Sheridan Avenue	telephone <u>515-243-5740; FAX 515-243-7285</u>	
city or town Des Moines	state	zip code <u>50313</u>	

Additional Documentation

Submit the following items with the completed form:

Continuation Sheets

Maps

A USGS map (7.5 or 15 minute series) indicating the property's location.

A Sketch map for historic districts and properties having large acreage or numerous resources.

Photographs - Representative black and white photographs of the property.

Additional items - (Check with the SHPO or FPO for any additional items)

Property Owner

(Complete this item at the request	of SHPO or FPO.)	
name	Maurice and James Van Zee, d/b/a J. & M.	Van Zee Dodge, a Partnership
street & number	1423 3rd Avenue West (Maurice)	telephone <u>515-672-2248</u>
city or town <u>Oskaloosa</u>	state <u>Iowa</u>	zip code
street & number	1423 3rd Avenue West (Maurice)	telephone <u>515-672-2248</u>

Paperwork Reduction Act Statement: This information is being collected for applications to the National Register of Historic Places to nominate properties for listing or determine eligibility for listing, to list properties, and to amend existing listings. Response to this request is required to obtain a benefit in accordance with the National Historic Preservation act, as amended (16 U.S.C. 470 et seq.).

Estimated Burden Statement: Public reporting burden for this form is estimated to average 18.1 hours per response including time for reviewing instructions, gathering and maintaining data, and completing and reviewing the form. Direct comments regarding this burden estimate or any aspect of this form to the Chief, Administrative Services Division, National park Service, P.O. Box 37127, Washington, DC 20013-7127: and the Office of Management and Budget, Paperwork Reductions Projects (1024-0018), Washington, DC 20503.

NATIONAL REGISTER OF HISTORIC PLACES CONTINUATION SHEET

Section number 7 Page 1

CFN-259-1116

Spring Creek Meeting House/H Street Mission, Mahaska County, Iowa.

GENERAL DESCRIPTION

Constructed after 1878, this is a 1 and 1/2-story, frame building, which was used as a meeting house for most of its history. It features a gable-end facade. The side walls feature 4/4 double-hung window sash. A 1-story rear wing features a shed roof. The building's original clapboard is now clad with cover-up siding. The front entryway might be a replacement.

CHURCH

The footprint of the Spring Creek Meeting House/H Street Mission measures approximately 30' x 50'. The building rests on a stone foundation, is of balloon frame construction, and is clad with asbestos siding over the original clapboard. The roof is covered with asphalt shingles. A brick chimney is situated at the rear of the building.

The interior of this building contains an area of about 1,500 square feet. It features very old (and probably original) wood molding around windows and doors. This woodwork is plain and simple. The floorboards are wide, very old, and perhaps original to the building. None of the original pews remains, and their configuration within the building is not known. The interior features two rooms, one in the main building, and a small room comprising the wing on the west, which might have been used by the elders. There is no platform in the sanctuary. The interior wall finish is plaster. There is no basement to this building.

Although the cover-up siding is visually distracting to this building, it appears to be reversible. The front entrance to this building is probably a replacement. While it, too, is distracting, it appears from the interior that the building originally featured only one, centrally located facade entrance. In this sense, the replacement front door did not change the original entryway configuration (separate entrances for men and for women and children evidently were not in the original design). Although these alterations exist, the overall integrity of the building is very good, particularly because wood is fragile and the changes in use for the building have not radically altered its interior.

SITE

The Mission is located about one-half block north of A Avenue West (U. S. Highway 163). The lot measures 40' x 52' (width by depth), and the building faces east. The surrounding land use is generally residential. Although relatively small in scale, the Mission projects a somewhat prominent visual appearance in the neighborhood because of its massing.

There are no other improvements on the lot except for the Mission itself.

NATIONAL REGISTER OF HISTORIC PLACES CONTINUATION SHEET

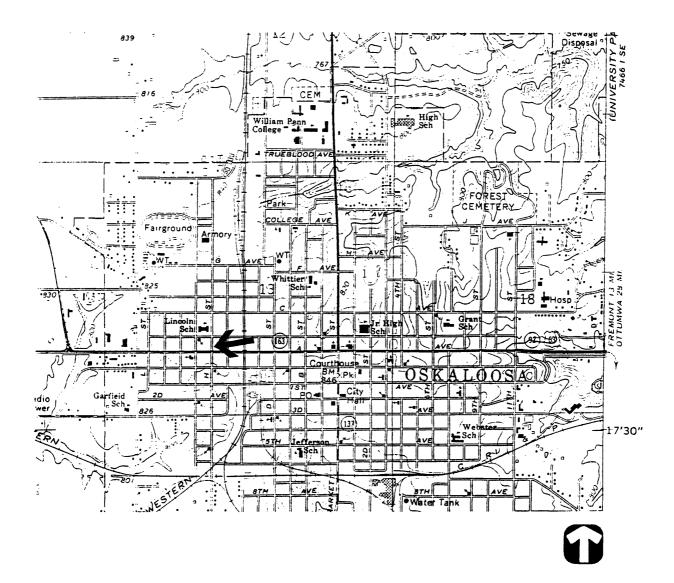
Section number 7 Page 2

CFN-259-1116

Spring Creek Meeting House/H Street Mission, Mahaska County, Iowa.

SITE MAP

ARROW LOCATES PROPERTY



NATIONAL REGISTER OF HISTORIC PLACES CONTINUATION SHEET

Section number ____ 7

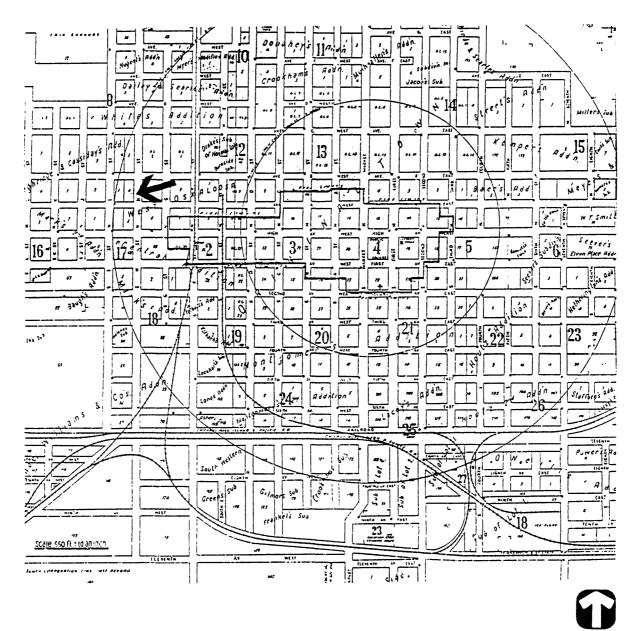
Page 3

CFN-259-1116

Spring Creek Meeting House/H Street Mission, Mahaska County, Iowa.

PLAT MAP

ARROW LOCATES PROPERTY



NATIONAL REGISTER OF HISTORIC PLACES CONTINUATION SHEET

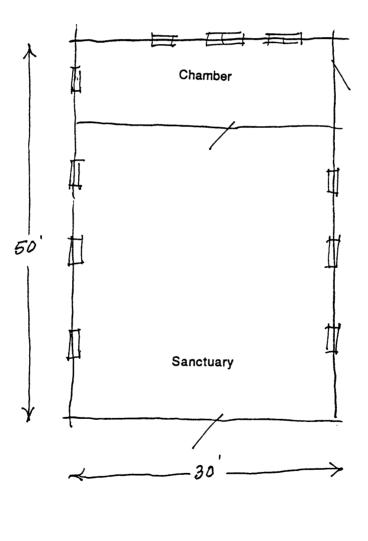
Section number 7

Page 4

CFN-259-1116

Spring Creek Meeting House/H Street Mission, Mahaska County, Iowa.

FLOOR PLAN



North H Street

NATIONAL REGISTER OF HISTORIC PLACES CONTINUATION SHEET

Section number 8 Page 5

CFN-259-1116

Spring Creek Meeting House/H Street Mission, Mahaska County, Iowa.

SUMMARY OF SIGNIFICANCE

Built circa 1880 and relocated to its present site circa 1895, the Spring Creek Meeting House/H Street Mission possesses historic significance, under National Register Criterion A, because it calls attention to events and patterns associated with Quaker religious institutions within the historic context "The Quaker Testimony in Oskaloosa, Iowa." The first meeting at the Spring Creek site took place in 1844 and illustrates the rural nature of early Quaker settlement in Oskaloosa. The later relocation of this building to Oskaloosa shows the growing centralization of this sect's activities away from the countryside and into that city. This meeting house is also historically significant because its later function as a mission calls attention to the growing evangelical nature of the Iowa Yearly Meeting.

The Spring Creek Meeting House/H Street Mission is also architecturally significant, under National Register Criterion C. The gable-ended facade configuration of its roof with its steep pitch shows a distinctive shift from earlier Quaker-designed meeting houses in Iowa, characterized as "long, low," by one historian (Jones:258).

The period of significance, under Criterion A, for this meeting house is twofold. The first, circa 1880 to circa 1895, embraces the time it served as a rural meeting house. The second, circa 1895 to circa 1945, the time it served as a Quaker mission in Oskaloosa. The period of significance, under Criterion C, is circa 1880, the time the building was originally constructed.

Criteria Consideration (Exception) A applies to this nomination. It is satisfied because this religious property derives primary significance because of its architectural distinction, as well as its historical importance in calling attention to events and patterns, both within the historic context "The Quaker Testimony in Oskaloosa, Iowa."

Criteria Consideration (Exception) B also applies. Although the Spring Creek Meeting House/H Street Mission has been removed from its original location, it is the surviving structure most importantly associated with the Schism of 1877 and its outcome.

The property contains one resource for this nomination--the meeting house.

EVENTS AND PATTERNS

This meeting house was originally associated with the earliest Quaker settlement in the Oskaloosa vicinity. The building originally stood in Section 9 of Spring Creek Township, the site of the Spring Creek meeting. It was constructed sometime soon after a fire in 1878, which destroyed the first Spring Creek meeting house and its 1863 addition constructed for the Iowa Year Meeting.

The Spring Creek Monthly Meeting was one of the two predecessors of the present-day Oskaloosa Monthly Meeting. Following the merger of the two meetings in 1894, meetings were no longer held on this site. Subsequently the decision was made to relocate the building into Oskaloosa, to its present

NATIONAL REGISTER OF HISTORIC PLACES CONTINUATION SHEET

Section number 8 Page 6

CFN-259-1116

Spring Creek Meeting House/H Street Mission, Mahaska County, Iowa.

site at 207 North H Street. A mission of the Oskaloosa Monthly Meeting was then established, using this facility, to stimulate and encourage membership in a neighborhood on Oskaloosa's west side.

The meeting house obtains historical significance because it illustrates the evangelical nature of the Iowa Yearly Meeting after the Schism of 1877. After relocation, it was used as a mission church. Iowa Quakers were the first members of the sect to proselytize in an effort to counteract membership decline on the frontier. A meeting explicitly founded as a mission would have been an anomaly among Eastern Friends, but it serves to illustrate a basic tenet of the Iowa Yearly Meeting. In this sense, the Spring Creek Meeting House/H Street Mission is eligible for nomination to the National Register, under Criterion A, as situated on its present site.

ARCHITECTURE

This building obtains significance because it calls attention to the transition from the side-gabled facade to the gable-ended facade among Quaker meeting houses in the Oskaloosa vicinity. Coal Creek Meeting House (now located on the Nelson Pioneer Farm) illustrates this earlier design in the area. Its side-gable, low pitched roof indicates this provenance, according to Jones, *Quakers*, pp. 258-259. (See Section E, page 15, in the cover document for this nomination.) The design of the Spring Creek Meeting House, however, reflects a mainline American vernacular design for a building constructed for religious purposes.

This building is one of the oldest of the Quaker resources of Oskaloosa still extant. Churches are not easy to use adaptively and frame buildings are particularly fragile. For these reasons, the survival of this building is particularly noteworthy.

REPRESENTATION IN OTHER CULTURAL RESOURCES SURVEYS

This meeting house was surveyed in 1981 as part of the Area XV Regional Planning Commission's then comprehensive cultural resources surveys of Mahaska County. The Historical Survey of that project identified the building as "the most visible building in Mahaska County which calls attention to the traditional Quaker value of simplicity" (Page 1981). Although the Architectural Survey of the project evaluated the building as a "C" resource (not eligible/intrusion), this survey noted that it "must be viewed in terms of building type, not style. Further research recommended to determine interior integrity, and presence of extant 19th c. meeting house" (Naumann).

POTENTIAL FOR HISTORICAL ARCHAEOLOGY

Although the site's potential for archaeological research is, as yet, unevaluated, there appears to be little if any in this regard on the present site. At the former site, however, there exists potential for archaeological research. Foundation and/or footings for this building, as well as the previous meeting house, might be identified. There also exists the possibility that other resources on this rural site, such as a privy, might be discovered and yield significant information.

NATIONAL REGISTER OF HISTORIC PLACES CONTINUATION SHEET

Section number 9 Page 7

CFN-259-1116

Spring Creek Meeting House/H Street Mission, Mahaska County, Iowa.

BIBLIOGRAPHY

PRIMARY

History of Mahaska County, Iowa, p.368.

SECONDARY

Jones, Quakers, pp. 87, 258-259.

Lewis, "History of Penn College."

- Naumann, Molly Myers; Architectural Survey of Oskaloosa, Iowa; Report prepared by the Area XV Regional Planning Commission and on file at the State Historical Society of Iowa; 1981.
- Page, William C.; Historical Survey of Mahaska County, Iowa; Report prepared by the Area XV Regional Planning Commission and on file at the State Historical Society of Iowa; 1981.
- Page, William C., and Joanne R. Walroth; Intensive Cultural Resources Survey of the Quaker Testimony in Oskaloosa, also including the Chicago, Rock Island, & Pacific Railroad Area; Report prepared for and on file at the Oskaloosa Historic Preservation Commission and State Historical Society of Iowa, Des Moines; 1992.

NPS/William C. Page, Public Historian, Word Processor Format (Approved 06/02/89)

United States Department of the Interior National Park Service

NATIONAL REGISTER OF HISTORIC PLACES CONTINUATION SHEET

Section number 10 Page 8

CFN-259-1116

Spring Creek Meeting House/H Street Mission, Mahaska County, Iowa.

VERBAL BOUNDARY DESCRIPTION

Lot A of 8 of Block 4 of West Oskaloosa in the City of Oskaloosa, Iowa.

BOUNDARY JUSTIFICATION

The National Register boundary contains all land associated historically with this resource.

NPS/William C. Page, Public Historian, Word Processor Format (Approved 06/02/89)

United States Department of the Interior National Park Service

NATIONAL REGISTER OF HISTORIC PLACES CONTINUATION SHEET

Section number____10___ Page__9___

CFN-259-1116

Spring Creek Meeting House/H Street Mission, Mahaska County, Iowa.

LIST OF PHOTOGRAPHS

- Spring Creek Meeting House/H Street Mission 207 North H Street Oskaloosa, IA 52557 Looking southwest Patricia Pierce Patterson, Photographer April 24, 1994
- Spring Creek Meeting House/H Street Mission 207 North H Street Oskaloosa, IA 52557 Looking northeast Patricia Pierce Patterson, Photographer April 24, 1994
