

Boston Flour mill (Thompon's Flour mile) Linn County


- 1) Thompson House (foreground),
 Boston Mill
- 2) Vicinity of Shedd, Oregon
- 3) Unknown

AUG 2 | 1979

- 4) 1904
- 5) Daniel V. Downes 810 E. 38th Ave. Eugene, Or 97405
- 6) View toward the northeast showing showing the front of the Thompson House with the Boston Mill in the background.

JUL 2 3 1979

#1



Boston Mill Vicinity of Shedd, Oregon Daniel V. Downes 2 3 1979 3) 4) 5/13/78 5) Photographer's residence View toward the north showing

View toward the north showing the 1917 concrete silos

AUG 2 1979 #2



Boston Mil 2) Vicinity of Shedd, Oregon 3) Daniel V. Downes

5) Photographer's residence
6) View toward the west--the
flume is under the one story
addition extending to the
right side of the photograph


5/13/78

4)




Boston Mill Vicinity of Shedd, Oregon Daniel V. Downes JUL 2 3 1979 5/13/78 Photographer's residence View toward the west--showing the addition over the flume

with the flood gates.



Boston Mill Vicinity of Shedd, Oregon Daniel V. DownesUL 23 1879 5/13/78 Photographer's residence View of floodgate opening mechanism.



Boston Mill Champson's Ham Mill Vicinity of Shedd, Oregon 1)


5/13/78 AUG 2 | 1979 Photographer's residence 4) 5) Grain scales in the 1900 function JUL 23 1879

Daniel V. Downes

2) 3)



Thompson House Vicinity of Shedd, Oregon Unknown 1904 Daniel Downes--810 E. 38th Eugene, Or 97405 View toward the north at the front of the house



Linn County

Boston Flow Mill Thompson's Flown Mill

- 1) Thompson House
- 2) Vicinity of Shedd, Oregon
- 3) Danieł V. Downes UL 2 3 1979 4) 5/13/78
- 5) Photographer's residence
- 6) View toward the north showing the entry porch and tower

1919

#8



Thompson House AUG 2 | 1979 Vicinity of Shedd, Oregon Daniel V. Downes

4) 5/13/78 JUL 23 1979
5) Photographer's residence
6) View toward the west--showing the side entry porch



1) Thompson House Vicinity of Shedd, Oregon Daniel V. Downes JUL 2 3 197

5 Photographer's residence 6) View toward the southeast-showing the rear of the house, with the 1910 addition to the right.

4;



Boston How Mile (Glompson's How Mile) Linn Country 411

THOMPSON MILL, Shedd, Oregon June 23, 1979 AUG 2 1 1979 Photo: Rusty Gorman, Corvallis View: East Elevation Looking northwest showing

erosion of concrete pilings.

JUL 2 3 1979



n) A Flour THOMPSON MILL, Shedd, Oregon June 23, 1979 Photo: Rusty Gorman, Corvallis View: East Elevation 2 | 1979 Looking south up mill race showing extent of damage

JUL 2 3 1879



Boston Flour Mill Thompson's flow Mill Shedd vicinity JUL 23 1979 Linn County, Oregon General view of mill site, looking

north, 1970 Elisabeth Walton photo State Historic Preservation Office Salem. OR 97310



Boston Flour Mill (Thompson's Flour Mill)
Shedd vicinity
Linn County, Oregon JUL 23 1979

Thompson House, east elevation, 1970 Elisabeth Walton photo State Historic Preservation Office Salem, OR 97310