

Form	No.	10-301	a
(7/72)	1		

## UNITED STATES DEPARTMENT OF THE INTERIOR NATIONAL PARK SERVICE

# PROPERTY PHOTOGRAPH FORM

(Type all entries - attach to or enclose with photograph)

Michigan Michigan	
COUNTY	
Chippewa	
FOR NPS USE OF	NLY
ENTRY NUMBER	DATE
, .	

I. NAME  ICOMMON: The "Soo" Locks			
AND/OR HISTORIC: St. Marys Fal	Is Canal		
2. LOCATION			
STREET AND NUMBER: Portage Street			
CITY OR TOWN: Sault Ste. Marie			
state: Michigan	26	соимту: Chippewa	
	0002		
Michigan	26		03
Michigan 3. PHOTO REFERENCE	26		
Michigan  3. PHOTO REFERENCE PHOTO CREDIT: Corps of Eng.	26		

Aerial photograph of Complex, looking west



## The ore boat leaving Mac Arthur Lock.

## NPS photo, 1966



The ore boat in the lock. The lock's water leveliis being reduced to that of Lake Huron.


NPS PHOTO, 1966



## The Mac Arthur Lock, St. Marys Falls

Canal, Sault Ste. Marie, Michigan. An ore boat is entering the lock.


NPS photo, 1966



The original locks of the St. Marys Falls Canal, Sault Ste. Marie, Michigan.

Courtesy Michigan Historical Commission

Michigan Historical Commission Neg. No. 00319





Form	No.	10-301a
17/72	)	

#### UNITED STATES DEPARTMENT OF THE INTERIOR NATIONAL PARK SERVICE

STATE

Michigan COUNTY

ENTRY NUMBER

Chippewa FOR NPS USE ONLY

DATE

NATIONAL REGISTER OF HISTORIC PLACES PROPERTY PHOTOGRAPH FORM

(Type all entries - attach to or enclose with photograph)

1. NAME

The "Soo" Locks COMMON:

St. Marys Falls Canal AND/OR HISTORIC:

2. LOCATION STREET AND NUMBER:

Michigan 3. PHOTO REFERENCE

PHOTO CREDIT:

4. IDENTIFICATION

DATE OF PHOTO:

NEGATIVE FILED AT:

STATE:

Portage Street CITY OR TOWN:

Sault Ste. Marie

8/74

DESCRIBE VIEW, DIRECTION, ETC.

Joseph Mendinghall

Historic Sites Survey

CODE 26

Chippewa

COUNTY:

CODE


033


2

S Z

ш ш

Visitors Center, Looking Northeast.






Form No. 10-301a (7/72)

### UNITED STATES DEPARTMENT OF THE INTERIOR NATIONAL PARK SERVICE

## NATIONAL REGISTER OF HISTORIC PLACES PROPERTY PHOTOGRAPH FORM

Michigan Michigan	
COUNTY	
Chippewa	
FOR NPS USE ONL	Υ
ENTRY NUMBER	DATE

(Type all entries - attach to or enclose with photograph	7)	
I. NAME		
common: The "Soo" Locks		
AND/OR HISTORIC: St. Marys Falls Canal		
2. LOCATION		
STREET AND NUMBER:		2000000000
Portage Street		
CITY OR TOWN:		
Sault Ste. Marie		
STATE: CODE COUNT	•	_ C
Michigan 26	Chippewa	
3. PHOTO REFERENCE		
PHOTO CREDIT: Joseph Scott Mendinghall		
date of photo: 8/74		
NEGATIVE FILED AT:		
Historic Sites Survey		
4. IDENTIFICATION		
DESCRIBE VIEW, DIRECTION, ETC.		1444
Waterline View of Lock, Looking West		



Form	No.	10-301c	î
(7/72)	)		

K

#### UNITED STATES DEPARTMENT OF THE INTERIOR NATIONAL PARK SERVICE

STATE Michigan

### NATIONAL REGISTER OF HISTORIC PLACES PROPERTY PHOTOGRAPH FORM

COUNTY Chippewa

(Type all entries - attach to or enclose with photograph)

FOR NPS USE ONLY ENTRY NUMBER DATE

1. NAME		
COMMON: The "Soo" Locks		
AND/OR HISTORIC: St. Marys F	alls Canal	
2. LOCATION	-	
STREET AND NUMBER:		
Portage Street		
CITY OR TOWN:		
Sault Ste. Marie		
STATE:	CODE COUNTY:	CODE
Michigan	26 Chippewa	033
3. PHOTO REFERENCE	T SO : Chippewa	033
рното скеріт: Joseph Mending	ghall	
DATE OF PHOTO: 8/74		
NEGATIVE FILED AT:		
Histor	ic Sites Survey	
4. IDENTIFICATION		
DESCRIBE VIEW, DIRECTION, ETC.		

Davis Building, Looking North West



Form	No.	10-301	a
(7/72	)		


## UNITED STATES DEPARTMENT OF THE INTERIOR NATIONAL PARK SERVICE

## NATIONAL REGISTER OF HISTORIC PLACES PROPERTY PHOTOGRAPH FORM

Michigan	
COUNTY	
Chippewa	
FOR NPS USE O	DNLY
ENTRY NUMBER	DATE

1. NAME			
common: The "Soo" Locks			
AND/OR HISTORIC: St. Marys Fall	s Canal		
2. LOCATION	is dunar		
Portage Street			
Sault Ste. Marie			
state: Michigan	26	Chippewa	С
3. PHOTO REFERENCE			
рното сверит: Joseph S. Mendin	nghall		
DATE OF PHOTO: 8/74			
NEGATIVE FILED AT:			
Historic Sit	tes Survey		
4. IDENTIFICATION			

Tourist Pavilion--Looking South.



Form No.	10-301a
(7/72)	

S S

2

ш

ш

### UNITED STATES DEPARTMENT OF THE INTERIOR NATIONAL PARK SERVICE

# PROPERTY PHOTOGRAPH FORM

(Type all entries - attach to or enclose with photograph)

STATE		
	Michigan	
COUNTY	· · · · · · · · · · · · · · · · · · ·	
•	Chippewa	
	FOR NPS USE ONL	Υ
ENTRY NUMBER		DATE

I. NAME The "Soo" Locks COMMON: St. Marys Falls Canal AND/OR HISTORIC: LOCATION STREET AND NUMBER: Portage Street CITY OR TOWN: Sault Ste. Marie STATE: COUNTY: CODE CODE Michigan 26 Chippewa 033 3. PHOTO REFERENCE Joseph Mendinghall PHOTO CREDIT: 8/74 DATE OF PHOTO: NEGATIVE FILED AT: Historic Sites Survey

4. IDENTIFICATION

DESCRIBE VIEW, DIRECTION, ETC.

Administration Building, Full Front, Looking North.



Form No. 10-301a (7/72)

2

Ш

### UNITED STATES DEPARTMENT OF THE INTERIOR NATIONAL PARK SERVICE

## NATIONAL REGISTER OF HISTORIC PLACES

(Type all entries - attach to or enclose with photograph)

PROPERTY PHOTOGRAPH FORM

Maritime Library, Looking Northeast.

STATE	
Michigan	
COUNTY	
Chippewa	
FOR NPS USE ON	LY
ENTRY NUMBER	DATE

COMMON: The "Soo" Locks			
AND/OR HISTORIC: St. Marys Fall	ls Canal		
LOCATION			
STREET AND NUMBER:			
Portage Street			
CITY OR TOWN:			
Sault Ste. Marie			
STATE:	CODE COUR	NTY:	CODE
Michigan	26	Chippewa	033
PHOTO REFERENCE			
PHOTO CREDIT: Joseph Scott Men	ndinghall		
	ndinghall		
рното скеріт: Joseph Scott Mer	ndinghall		
PHOTO CREDIT: Joseph Scott Met DATE OF PHOTO: 8/74 NEGATIVE FILED AT:	ndinghall ites Survey		