			PH 003	8900			
		S DEPARTMENT OF THI	(· · · · · · · · · · · · · · · · · · ·	STATE:			
				COUNTY:	$\rho \sim 1$		
		GISTER OF HISTOI RY - NOMINATION		ORLEAD			
			IORM	FOR NPS US		Ξ	
	(Type all entries	s — complete applica	ble sections)	MAR 2 9 1972			
1.	NAME COMMON:					.	
		t - Old Vegetabl	e Market		Par 18	차	Υ.
	AND/OR HISTORIC:			v (≥. ×	10 ⁻¹⁰		
9	Halle Des Lea	gumes			<u> </u>	-	
	STREET AND NUMBER:						
	1000 Decatur	Street		· · · · · · · · · · · · · · · · · · ·		4	1
	New Orleans				and the second second	À	
	STATE		CODE COUNT		COL	DE	
5000000	Louisiana		22	Orleans	71		
3.		1		1			
S	CATEGORY (Check One)	ÓWN	ERSHIP	STATUS	ACCESSIBLE TO THE PUBL		
Z	🗌 District 🛛 🕱 Building	Public Pub	lic Acquisition:	X Occupied	Yes:		
0	Site Structure	Private	In Process	Unoccupied	Restricted		
	🔲 Object	Both	Being Consider	ed Preservation work in progress			
υ	PRESENT USE (Check One or N	Anntopriate)			<u> </u>		۰.
∍		overnment Pa		Transportation	Comments		
R		dustrial 🗌 Pri	ivate Residence	Other (Specify)			
⊢			ligious				
S S		useum 🗌 Sci	ientific				
z 4	OWNER'S NAME:					$\frac{1}{1}$	L S
	French Market	c Corporation					ATE
ш ш	street and number: 83 French Mar	rket Place					
s	CITY OR TOWN:		ST.	ATE:	CODE		
	New Orleans			Louisiana	22		
5.	LOCATION OF LEGAL DESC			lst Cong. Dis	<u>st.</u>	<u> </u>	
	Conveyance Of	fice - Civil Co	urts Building	g			COUNTY:
	STREET AND NUMBER:		······································			1	YTY:
	421 Loyola At	renue	Ist	АТЕ	CODE	+	
	New Orleans			Louisiana	CODE	1	
					(22		+
6.	REPRESENTATION IN EXIST	ING SURVEYS				MAR	_
	Vieux Carré S	Survey				5	Z
	DATE OF SURVEY:		Federal [] S	State 🗌 County 🔀	Local	0	
	DEPOSITORY FOR SURVEY RE					1972	ENTRY NUMB
	Tulane Univer	sity Library					
	6823 St. Char						
	CITY OR TOWN:	10 1 VAMAU	STA	TE:	CODE	╞—┣	
	New Orleans	·		Louisiana	22		DATE
							m

7.	DESCRIPTION								
	1				(Chec	ck One)			
	CONDITION	Excellent	🗌 Good	👷 Fair	Det	eriorated	C Ruins	Unexposed	
			(Check Or	1e)			(Che	eck One)	
		X Altere	əd	📋 Unaltered			Moved	X Original Site	

DESCRIBE THE PRESENT AND ORIGINAL (if known) PHYSICAL APPEARANCE

The old vegetable market, second oldest unit of the French Market complex, was originally an open colonnaded, one story market structure. It was described in 1838 as "a building of an irregular ground plan, having been constructed at different periods. It may be generally described as a plain specimen of the Roman Doric order, supported by brick columns plastered, and covered with a wooden frame roof, tiled." The plan is V-shaped to conform to the shape of the site. a triangular property between Decatur and N. Peters streets which converge at St. Philip street, from which the market extends to Ursulines street. It consists basically of two triple rows of colomns running parallel to the side streets, the wing along N. Peters street extending as far as Ursulines street and the Decatur street wing terminating about 100 feet before that. The building was extensively remodelled in the 1930's as a Works Progress Administration project, when the outer row of the original colonnade along N. Peters street was removed and rebuilt on the inner side. The roof was practically rebuilt entirely at that time and covered with flat tiles like those of the meat market. Most of the market has been enclosed to form a popular coffee shop and a restaurant and ice house. The owners plan to soon renovate the building removing the ice house and restoring the rear, open wing to retail produce.



ш m z S ----ᆋ C O Ο Z

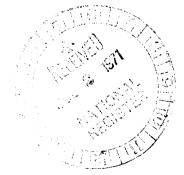
S

S

PERIOD (Check One or More as	Appropriate)		
Pre-Columbian	📋 16th Century	18th Century	20th Century
15th Century	17th Century	X 19th Century	
SPECIFIC DATE(S) (If Applicab	le and Known)		
REAS OF SIGNIFICANCE (Ch	eck One or More as Appropri	iate)	
Abor iginal	Education	Political	Urban Planning
Prehistoric	Engineering	Religion/Phi-	Other (Specify)
X Historic	Industry	losophy	
Agriculture	Invention	Science	
🔀 Architecture	Landscape	Sculpture	
Art	Architecture	Social/Human-	
X Commerce	Literature	itarian	
Communications	Military	Theater	
Conservation	Music	Transportation	

The old vegetable market was designed in 1822 by Joseph Pilié, then city surveyor and erected for the city of New Orleans by the builder Jean Felix Pinson at a cost of \$19,600. It was erected on a triangular site adjacent to the site of the city's first water works built 1811-1820 by the noted architect Benjamin Henry Latrobe. That site is now vacant and is part of the French Market Corporation's properties. In their plans for redevelopement of the area, the corporation plans to use this area as a small park and is considering the possibility of excavating the old foundations of the water works building, stabilizing it and using it as a feature of the park. Like the meat market, the vegetable market has been an important element in the city's trade and commerce and a center of interest to visitors as well as the local population. The original plans of the market are preserved in the city archives in the New Orleans Public Library.

SEE INSTRUCTIONS




9. MAJOR BIBLIOGRAPHICAL REFERENCES

Historical Epitome of the State of Louisiana with an Historical Notice of New Orleans, views and descriptions of Public Buildings, etc., etc., New Orleans, 1840.

j,


Orlea	Drleans, views	. –					•	•	
	essions Respec ed.) New York		leans by	Benjamin	ан₀В₀	Latrol	be, Sam	uel Wi	Lson,
Guide	to New Orlea	ns - F.F. Ha	ansell -	New Orle	ans 19	903			
	rical Sketch Ork 1884	Book and Gui	de to Ne	ew Orlear	ns – La	afcadio	Hearn	and o	thers-
GEOGI	RAPHICAL DATA	/							
	ATITUDE AND LONG		OPERTY	0 DEFI	NING THE	CENTER	GITUDE CO POINT OF	APROPE	
ORNER	LATITUDE	LONGIT		R	ATITUDE		L	ONGITUD	E
	Degrees Minutes Seco		es Seconds	-	Minutes		•	Minutes	Seconds
NW NE	· ·	• •	· · ·	29 °	57 [']	33 *	90°	03 '	36 "
NE SE	ο,	- 0 	, »						
SE	ō ,	• 0	, ,						
	MATE ACREAGE OF	NOMINATED PROP	PERTY:	· · · · ·					
IST ALL	STATES AND COUN	TIES FOR PROPER	TIESOVERI	APPING STA	TEORC	OUNTY BO	UNDARIE	s	
TATE:			CODE	COUNTY					CODE
TATE:		·····	CODE	COUNTY:		1 1 1		1. Second	CORE
STATE:			CODE	COUNTY:		jerio Jerio Jerio		<u>्</u> रु ्रे	CODE
STATE:	,		CODE	COUNTY:			<u>.</u>		CODE
				1		÷	n de la composition de la comp		
RGANIZ	ATION	Lson, Jr., A rket Corpora		t for			DATE	3–18–71	
TREET	AND NUMBER:								
•. •	83 French	Market Plac	e						
TTY OR				STATE					CODE
	New Orlean				uisiana				22
STATE	LIAISON OFFICER	CERTIFICATIO	N	N/	TIONAL	REGIST	ER VERI	ICATION	<u> </u>
tional 89-665 in the evalua forth b level c	designated State L: Historic Preservation), I hereby nominate National Register and ted according to the y the National Park of significance of the ational State Multiple State State Lines	on Act of 1966 (Pu this property for ad certify that it h criteria and proce Service. The rec is nomination is:	ublic Law inclusion nas been edures set commended	National	Register	al	operty is	uall	'y
·	18 June	971		Date	Keeper	of The N	VIII Vational R 2 () 1972	egister	

	U	NITED STATES DEPARTMENT OF NATIONAL PARK SERV	DR	state LOUISIANA					
	NATI	ONAL REGISTER OF HIS	TORIC PL	ACES	COUNTY				
	PR	OPERTY PHOTOGRAPH	FORM		OR LEANS FOR NPS USE ONI	Y			
				4 - 6 1)	ENTRY NUMBER	DATE			
S	(Iype a	ll entries - attach to or enclo	se with pho	tograpn)	MAR 2 9 1972				
Z	I. NAME								
0	COMMON:	FRENCH MARKET	- OLD N	MEAT M	ARKET				
	AND/OR HISTORIC	HALLE DES BOUC	HERIES						
-	2. LOCATION	150.							
U	STREET AND NOM	800 Decatur St.							
	CITY OR TOWN:				······				
R		NEW ORLEANS							
⊢	STATE:		CODE	COUNTY:		CODE			
S		LOUISIANA	22		ORLEANS	71			
Z	3. PHOTO REFEREN			lst	Cong. Dist.				
	PHOTO CREDIT:	C.A. Le Seur							
	DATE OF PHOTO:	1880		·····					
	NEGATIVE FILED	Museum of Natural	History	In Un	uno Enonco				
ш	4. IDENTIFICATION	Musculli of Natural	<u>1115101 y</u>	<u>- Да Па</u>	uie, riance				
S		DIRECTION, ETC.							
	View o	f the Meat Market fro	om Jacks	on Squar	re with				
	the Vegitab	le Market and water	works in	left bac	kground.				
	Land and the second								



Meat Market from Jackson Square with the vegetable market and water works tower in the left background, ca. 1830

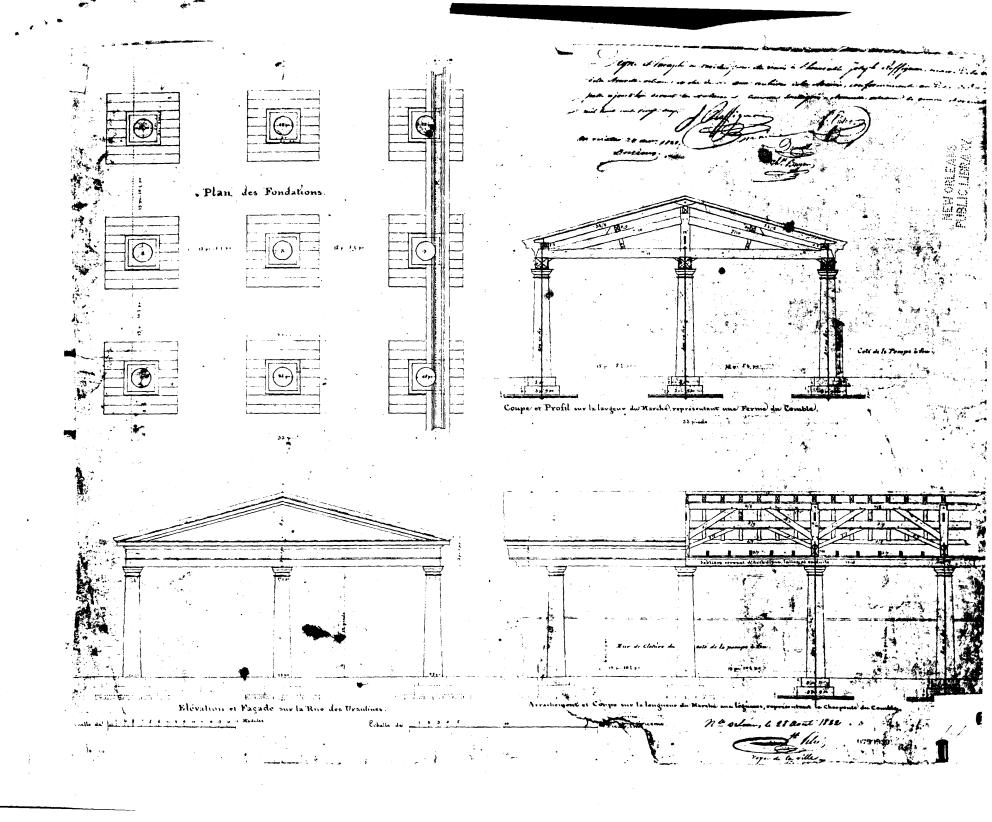
	works in the background	·puno.			
	Sketch of Vegitable	tw təkraM əldst	v s'edort	IƏJGV	
	DESCRIBE VIEW, DIRECTION, ETC.				
₹ v	IDENTIFICATION				
m	leruteN to museuM	- YrotsiH Istute	aure, F	ະອາດເອ	
лı.	ITA GELEV ELLED AT:				
	DATE ОF РНОТО:] 880				
	рното сяеріт: C.A. Le Su	rəu2 əJ		_	
z	PHOTO REFERENCE		i ja[Cong. Dist.	
_ v	ANAISIUOJ	ł	[O]	BLEANS	τı
	:ETATE		солитт		CODE
고	NEM OB	N OKLEANS			
	CITY OR TOWN:				
C	1000 Dec) Decatur St.			
C	зяземои оимеея:				
10 H	FOCATION				
	AND/OR HISTORIC: HALLE DES	E DEZ FEGNME			
0	COMMON: EKENCH WYBK	WARKET - OLL	TIABLE	WARKEI	
Īz	AMME			=====	
	- 1 (-)			WAR 2 9 1972	
S	t distine - seittie alle entries - attach t	n section to of enclose n	toğraph)	RENTRY NUMBER	JTA D
	РКОРЕКТҮ РНОТС	PHOTOGRAPH FO		FOR NPS USE ONL	
				ORLEANS	
*	NATIONAL REGISTER	ROTZIH AO RATZIS	23DA	COUNTY	
		S DEPARTMENT OF THE 110ИАС РАRK SERVICE	ื่อย	AN AISIUO J	



Vegetable market, Ursulines street end with Latrobe's water works in the background, ca. 1880.

Sketch by C.A. Le Sueur

	UNITED STATES DEPARTMENT OF TH	OR	STATE			
	NATIONAL PARK SERVICE			LOUISIANA		
-	NATIONAL REGISTER OF HISTO	COUNTY				
		ORLEANS				
	PROPERTY PHOTOGRAPH FC	DRM		FOR NPS USE	ONLY	
•	(Type all entries - attach to or enclose	with pho	tograph)	MÅR 2 9 1972	DATE	
	NAME					
)	COMMON: FRENCH MARKET - OLD	ARKET				
•	AND/OR HISTORIC: HALLE DES LEGUM					
2.	LOCATION					
)	STREET AND NUMBER:					
	1000 Decatur St.			······		
	CITY OR TOWN:					
	NEW ORLEANS					
•	STATE:	CODE	COUNTY:		CODE	
	LOUISIANA	22		RLEANS	71	
3.			ls	Cong. Dist.		
•	PHOTO CREDIT: Joseph Pilie				······································	
	DATE OF PHOTO: 1822					
i	NEGATIVE FILED AT:	. . 1				
	New Orleans Public	<u>Libra</u>	ury			
, 4	DESCRIBE VIEW, DIRECTION, ETC.					
		d form	Jotion -1	lon of the		
	Sections, elevations, an	ia ioun	dation p	lan of the		
	original drawings by Joseph Pilie					



			1				
¹ Form 10-301	UNITED STATES DEPARTMENT OF	THE INTERI	OR	STATE			
(July 1969)	NATIONAL PARK SERVI NATIONAL REGISTER OF HIST	A G T G	LOUISIANA				
I	PROPERTY MAP FO	ALES	OR LEA NS FOR NPS USE ONLY				
	(Type all entries - attach to or en	close with	map)	ENTRY NUMBER	DAT		
1. NAME							
COMMON:	FRENCH MARKET - OI		TABLE	MARKET			
AND/OR HIS	TORIC: HALLE DES LEGU	IMEŚ					
2. LOCATION							
STREET AN		a m					
CITY OR TO	1000 DECATUR	ST.					
	NEW ORLEANS	5					
STATE:	LOUISIANA	code 22	COUNTY:	ORLEANS	 7		
3. MAP REFER	FNCF		l let	Cong. Dist.			
SOURCE:				Couge Dist.			
	ROBINSONS A TLAS			:			
SCALE:	200 feet per inch		······		· · · · · ·		
DATE:	1883				,		
4. REQUIREME	NTS						
TO BE INCL	UDED ON ALL MAPS	<u></u>					
	erty broundaries where required.			l i			
2. Nort							
3. Lati	tude and longitude reference.						

