National Register of Historic Places Registration Form

This form is for use in nominating or requesting determinations for individual properties and districts. See instructions in National Register Bulletin, How to Complete the National Register of Historic Places Registration Form. If any item does not apply to the property being documented, enter "N/A" for "not applicable." For functions, architectural classification, materials, and areas of significance, enter only categories and subcategories (BTEROIS) PLACES

RECEIVED 2280

MAY 31 2013

503

	NATIONAL PARK SERVICE
1. Name of Property	
Historic name South Main Street Historic District (Boundary Increase)	
Other names/site number N/A	
Name of related multiple	
property listing N/A	
(Enter "N/A" if property is not part of a multiple p	property listing)
2. Location	
2. Location	
Street & Number: 124-125, 136-137, 148, 153, 154, 158 & 161 East G Paul Avenue	E Patterson Avenue; 138 St.
City or town: Memphis State: TN Co	unty: Shelby
Not For Publication: n/a Vicinity: n/a	
3. State/Federal Agency Certification	
5. State/Federal Agency Contineation	
As the designated authority under the National Historic Preservation Act, as amended, I hereby certify that this \underline{X} nomination request for determination of eligibility m for registering properties in the National Register of Historic Places and meets the proc requirements set forth in 36 CFR Part 60.	
In my opinion, the property <u>X</u> meets <u>does not meet the National Register Criter</u> property be considered significant at the following level(s) of significance: <u>national</u> <u>statewide</u> <u>X</u> local	ia. I recommend that this
Applicable National Register Criteria: X A B X C] D
Claufelderm 5	134/13
Signature of certifying official/Title:	Date
State Historic Preservation Officer, Tennessee Historical Commission	
State or Federal agency/bureau or Tribal Government	
In my opinion, the property meets does not meet the National Register criter	ia.
Signature of Commenting Official:	Date
Title: State of Federal agen	cy/bureau or Tribal Government

South Main Street Historic District (Boundary Increase)

Name of Property

Shelby County, Tennessee County and State

4. National Park Service Certification

I hereby certify that this property is:

- Ventered in the National Register
- ____ determined eligible for the National Register
- ____ determined not eligible for the National Register
- ____ removed from the National Register

other (explain:)/

Signature of the Keeper

5. Classification

Ownership of Property

(Check as many boxes as apply.)

Category of Property

(Check only one box.)

8/13/2013

Date of Action

Private	X
Public – Local	
Public – State	
Public – Federal	X

alegory of Property

(Check only on	0 00A.
Building(s)	
District	X
Site	
Structure	
Object	

Number of Resources within Property

(Do not include previously listed resources in the count)

Contributing	Noncontributing	
6	2	buildings
0	0	sites
0	0	structures
0	0	objects
6	2	Total

Number of contributing resources previously listed in the National Register 0

2

South Main Street Historic District (Boundary Increase)

Name of Property

Shelby County, Tennessee County and State

6. Function or Use

Historic Functions

(Enter categories from instructions)

COMMERCE/ warehouse

COMMERCE/ retail

GOVERNMENT/ post office

Current Functions

(Enter categories from instructions)

DOMESTIC/multiple dwelling

COMMERCE/ TRADE/restaurant

COMMERCE/TRADE/organizational

GOVERNMENT/post office

WORK IN PROGRESS

7. Description

Architectural Classification

(Enter categories from instructions.)

OTHER: Commercial

LATE 19TH and EARLY 20TH CENTURY AMERICAN MOVEMENTS: Commercial/Classical Revival

Materials: (enter categories from instructions.) Principal exterior materials of the property:

STONE; CONCRETE; BRICK; WOOD; ASPHALT; GLASS

Narrative Description

Properties are described individually. The numbering of each property below corresponds to the numbering of the property on the accompanied Historic Boundary map.

*Important Note: In the year 2000, the street formerly known as Calhoun Avenue was officially changed to GE Patterson Avenue.

1. <u>124 E. GE Patterson Avenue</u>

Located at 124 E. GE Patterson Avenue is a two-story, rectangular plan, masonry building with a flat roof and a newly constructed side addition off the east elevation set back from the main façade. Its date of construction is difficult to ascertain due to an extensive exterior remodeling but could have been used originally as a bank building according to a 1907 Sanborn Fire Insurance Map. The main façade is surrounded in a concrete two-foot wide band. The western, left, portion of the façade has concrete panels on upper portion with the lower portion having a recessed single entry door flanked by single-light

South Main Street Historic District
(Boundary Increase)Shelby County, Tennessee
County and StateName of PropertyCounty and State

display windows. The eastern side of the façade, right, is veneered in dark brown brick with no openings on upper portion while the first floor has a tri-part display window. A metal sign projects out over the sidewalk and above the tri-part window. The west elevation is a blank masonry wall with tile coping and two cut-out openings to the rear, north while the east elevation has the set-back side addition with a stepped parapet on the main façade. (Non-Contributing)

2. <u>125 E. GE Patterson Avenue – GE5 Condominiums</u>

This is a three-story, stucco, flat roof building constructed in 2005. The north façade has five, pronounced three-story bays. Each bay on the first story contains a recessed porch with a simple metal rail while each bay on the second story contains a large display type window with a small balcony and glass door to the east. The third story bays also contain a large display type window. Each of the three-story bays is separated on the first floor by plain entry doors and on the second and third floors by single light windows over the entry doors of the first floor with plain blank masonry wall to the west on each floor. (Non-Contributing)

3. <u>136 E. GE Patterson Avenue</u>

Constructed ca. 1946, this is a one-story, symmetrical, eight-course common bond brick veneer concrete block building with a stepped, flat roof with concrete coping and two bays in width. The south façade has a western bay that contains the entry and a two-section, multi-light glass and metal display casement window with concrete sill over which is a canvas awning. The eastern bay contains a three-section, multi-light glass and metal casement display window also with a concrete sill and a canvas awning. Both bays are separated by a plain masonry wall that comprises the rest of the façade. The west elevation has no windows, doors, or adornments. The east elevation has an entry sited beneath a shed roof porch supported by milled wood posts. A courtyard with a fountain is enclosed by wrought iron fencing with a gate near the entry to the porch off of GE Patterson Avenue. A sunken loading dock with a rolled metal door bay door is located on the northeast corner of the east elevation. A double metal pedestrian door exits out of the north elevation at the northeast corner. (**Contributing**)

4. <u>137 E. GE Patterson Avenue – St. Martin Condominiums</u>

Constructed in 1908 as an expansion for the Benedict-Warren Hardware Company, 137 E. GE Patterson was originally 137 E. Calhoun Avenue. Construction consists of a symmetrical brick façade, concrete foundation, wood framing, and gravel roofing material. The front entry to the building has retained its original stone portico. The design of this building was strictly for functional efficiency, with large open spaces on each floor. The original wood windows have all been replaced. Windows on the first through fourth floors, and the fifth floor east, west, and south, are the same size, consisting of two double-hung windows, side by side. The windows on the fifth floor, north façade have a large semi-circular transom above the two double-hung windows. All windows have stone sills, while only the north windows (main entry side) have curved brick headers with a stone keystone. Basement level windows are glass block. (Contributing)

5. <u>148 E. GE Patterson Avenue</u> – Vacant Lot

South Main Street Historic District
(Boundary Increase)Shelby County, Tennessee
County and StateName of PropertyCounty and State

6. <u>153 E. GE Patterson Avenue – Marmalade Restaurant</u>

Constructed in 1915, the two story building at 153 E. GE Patterson originally held retail on the first floor with a dwelling above. Construction consists of a brick façade (now painted grey), concrete foundation, and wood framing. A modified bitumen roofing material remains on the original building, with asphaltic shingles over the addition. The floor layout of this building is straightforward, with a large open space on the first floor and living quarters upstairs. The large window on the north façade second story consists of the original five double-hung, divided-light wood windows, side by side, with wood panel transoms above. There are only windows on the second story of the east façade – all double-hung, divided-light wood windows with transoms. The windows on the east elevation have curved brick headers. All windows have brick sills. Doors were altered when an addition was added in the 1980s. (Contributing)

7. <u>154 E. GE Patterson Avenue – Masonic Building Association</u>

Constructed in 1913 as the DeSoto Hotel, this three-story building at 154 E. GE Patterson contains over 14,000 square feet. Construction consists of a brick façade, concrete foundation, wood framing, and a modified bitumen roofing material. The windows on the main (south) façade have stone lintels, sills, quoins, and a balustrade – all original. The windows on the east and west elevations have curved brick headers and stone sills. All windows are double-hung, single-light wood windows. This is consistent with the original function of a hotel off of Main Street – it wasn't immensely decorated, as it probably offered housing to less privileged individuals, but still had a little extra flair. The original large glass openings of the ground level hotel office and store have been filled in with brick. A central entry with flanking columns is an alteration made after the 1960's. (**Contributing**)

- 8. <u>161 E. GE Patterson Avenue US Postal Inspector's Main Field Office and Desoto Carrier Annex</u> Constructed in 1929 as an office for the United States Postal Service, this single-story building at 161 E GE Patterson remains a United States Postal Service occupied facility today. The southern portion of the facility, called the "DeSoto Carrier Annex" was either built at the same time as the northern portion of the facility, or very shortly afterward. Evidence of its existence is apparent in the 1938 aerial photograph. Also, stone and brick are toothed together on the east and west elevations. Typical of government facilities at its time of construction, this building is an example of the Classical Revival architectural style, with Ionic columns at the entry facade. The only alteration consisted of infilling portions of the large openings on the north façade and east and west elevations. The main façade has had smaller windows installed in these openings. Both portions of the building have detailed cornice work, with the northern portion having a stone balustrade and asphalt shingles. The south roof has retained its original four large light monitors, which face north. These architectural elements provide a generous amount of uniform natural lighting to the occupants of the space below, while eliminating any glare. (Contributing)
- 9. <u>138 St. Paul Avenue Future Artspace Community</u>

Constructed in 1904 as the Benedict-Warren Hardware Company, the address of this property was originally 140 St. Paul Avenue. During the 1950s, ownership was transferred to the United Warehouse Company, whose name is still visible on the building's façade. The design of this building was strictly for functional efficiency, with large open spaces at each floor. Construction consists of a three-story, brick façade with concrete foundation, wood framing, and currently a modified bitumen roofing surface. All windows on the east elevation have been removed and filled in with brick, since another building was

South Main Street Historic District (Boundary Increase)

Name of Property

Shelby County, Tennessee County and State

built after 138 St. Paul was constructed (this other building no longer exists today). The rest of the windows on the south façade and north and south elevations are currently boarded up, with about half of the original wood windows remaining in place. All windows appear to be the same size, consisting of two double-hung, divided-lite windows, side by side. The windows also have stone sills and curved brick headers. Original loading dock openings exist, though the doors have been removed or altered. The main entry door to the building on St. Paul Avenue has been altered, though the original opening and flanking windows remain intact. (Contributing)

10. <u>148 St. Paul Avenue – Parking Lot for Post Office</u>

South Main Street Historic District

(Boundary Increase)

Name of Property

Shelby County, Tennessee County and State

8. Statement of Significance

Applicable National Register Criteria

(Mark "x" in one or more boxes for the criteria qualifying the property for National Register listing.)



A Property is associated with events that have made a significant contribution to the broad patterns of our history.

- B Property is associated with the lives of persons significant in our past.
- X C

Property embodies the distinctive characteristics

of a type, period, or method of construction or represents the work of a master, or possesses high artistic values, or represents a significant

and distinguishable entity whose components lack individual distinction.

D Property has yielded, or is likely to yield, information important in prehistory or history.

Criteria Considerations N/A

(Mark "x" in all the boxes that apply.) Property is:

A Owned by a religious institution or used for religious purposes.

B removed from its original location.

C a birthplace or grave.

D a cemetery.

E a reconstructed building, object, or structure.

F a commemorative property.less than 50 years old or achievingG significance within the past 50 years.

Areas of Significance

(Enter categories from instructions.)

ARCHITECTURE COMMERCE

Period of Significance

1904-1946

Significant Dates

1904; 1908; 1913; 1915; 1929; 1946

Significant Person

(Complete only if Criterion B is marked above.)

N/A

Cultural Affiliation

N/A

Architect/Builder

UNKNOWN

South Main Street Historic District (Boundary Increase) Name of Property

Shelby County, Tennessee County and State

Statement of Significance Summary Paragraph

The buildings in the proposed boundary increase are eligible for listing in the National Register of Historic Places under criteria A and C. Under these criteria, the properties are significant to the history of rail transportation in Memphis as good examples of freight handling businesses. The properties share a similar history with the South Main Historic District. Criterion C is applicable because the buildings are good examples of early twentieth century industrial/ freight handling architecture and still retain their integrity of overall historic design, materials and workmanship.

Narrative Statement of Significance

The South Main Historic District was listed in the National Register of Historic Places on September 2, 1982 for its historic and architectural importance to Memphis and subsequent expansions/increases to the district were listed on March 8, 1997 and then again on July 7, 1999. The district was born during the height of the railroad era. Surrounded by both Union and Central Stations, most of the district buildings were built before 1930. The businesses in the area – restaurants, hotels, and small stores – catered to railway passengers and employees alike. In the 1960s, there was a shift toward the automobile. With this shift came the decline of the railroad and the need for its direct access to warehouse buildings. Thus, many of the buildings became storage facilities or vacant altogether. This major shift in lifestyle is a significant historic event.

The large warehouse located at 137 E. GE Patterson is one of the earliest constructed buildings in the boundary increase and is also the largest. It was built ca. 1908 and at that time connected to 138 St. Paul Street (*see Figure 1*). Both of these buildings were warehouses serving the railroad and South Main Street. The building located at 153 East GE Patterson was constructed as a restaurant in 1915 to serve the workers in the area. It remains a functioning restaurant at the time this nomination was written. One of the next structures to be built was a hotel at 154 E GE Patterson; it is currently owned by the Masonic Lodge Association. The 1928 Sanborn Map (*see Figure 2*) shows the building as the DeSoto Hotel. In 1929, the United States Post Office, located at 161 E. GE Patterson, was constructed to serve the businesses in the area as it does today (*see Figures 3 and 4*). This structure and the 1946, multi-use building at 136 E. GE Patterson are two of the last buildings that were built in the district increase during the time of significance.

The warehouses that were once connected and serving the Benedict-Warren Hardware Company, now serve useful functions again. One has already been renovated into dwelling spaces, with the other about to do the same. As the two oldest properties in this proposal, their ability to survive 108 years shows their resiliency, playing a vital part in the history of Memphis. The entire grouping of contributing brick warehouses, stores, a hotel, and a post office, which used to serve the railroad and South Main district, retain their original designs, facades, and settings. This gives area visitors the ability to visualize warehouse life at the beginning of the 20th century and on into the mid-20th century, yet experience the South Main Historic District atmosphere today as a sort of streetscape timeline of Memphis history.

South Main Street Historic District (Boundary Increase) Name of Property

Shelby County, Tennessee County and State

9. Major Bibliographic References

Bibliography

- Condren, Mike. "Memphis Union Station Facilities: Central Station appears to the left in this aerial{sic} view from 1964 from the Collection of Lyle Key." <u>http://condrenrails.com/MRP/MemphisUnionStation/MUS_Facilities.htm</u>, accessed December 18. 2012.
- Johnson, Judith. "South Main Street Historic District Boundary Increase." National Register of Historic Places nomination form, 8 March 1997. NRIS #97000224. Tennessee Historical Commission, Tennessee.
- Johnson, Judith. "South Main Street Historic District Boundary Increase." National Register of Historic Places nomination form, 9 July 1999. NRIS #99000756. Tennessee Historical Commission, Tennessee.
- Memphis Public Library. "1907 Memphis, Tennessee Sanborn Fire Insurance Map. Accessed on microfilm.

Memphis Public Library. "1928 Memphis, Tennessee Sanborn Fire Insurance Map. Accessed on microfilm.

Memphis Public Library. "1952 Memphis, Tennessee Sanborn Fire Insurance Map.

- Ostby, Lloyd. "South Main Street Historic District" National Register of Historic Places nomination form, 2 September 1982. NRIS #82004054. Tennessee Historical Commission, Tennessee.
- Shelby County Assessor of Property. Various tax parcel information. <u>http://www.assessor.shelby.tn.us/</u>. Accessed on multiple and various dates from December , 2012 through May 1, 2013.
- Shelby County Register of Deeds. "1938 Aerial Map." <u>http://register.shelby.tn.us/</u>, accessed December 18, 2012.
- Shelby County Register of Deeds. "1949 Aerial Map." <u>http://register.shelby.tn.us/</u>, accessed December 18, 2012.

South Main Street Historic District (Boundary Increase) Name of Property

Shelby County, Tennessee County and State

Previous documentation on file (NPS):		Primary location of additional data:	
preliminary determination of individual listing (36 CFR 67 has been requested)	X	State Historic Preservation Office	
previously listed in the National Register		Other State agency	
previously determined eligible by the National Register		Federal agency	
designated a National Historic Landmark		Local government	
recorded by Historic American Buildings Survey #		University	
recorded by Historic American Engineering Record #		Other	
recorded by Historic American Landscape Survey #	Name of repository:		
	preliminary determination of individual listing (36 CFR 67 has been requested) previously listed in the National Register previously determined eligible by the National Register designated a National Historic Landmark recorded by Historic American Buildings Survey # recorded by Historic American Engineering Record #	preliminary determination of individual listing (36 CFR 67 has been requested)Xpreviously listed in the National Registerpreviously determined eligible by the National Registerdesignated a National Historic Landmarkrecorded by Historic American Buildings Survey #recorded by Historic American Engineering Record #recorded by Historic American Landscape Survey #	

X*-preliminary determination of historic district (boundary increase) listing

South Main Street Historic District (Boundary Increase) Name of Property

Shelby County, Tennessee County and State

10. Geographical Data

Acreage of Property $\simeq 5.8$	6 acres USGS Quadrangle	Northwest Memphis, TN-AR (404 NE)
Latitude/Longitude Coordina	ates	
1. Latitude: 35.133272	Longitude: -90.0581	36
2. Latitude: 35.133239	Longitude: -90.0569	64
3. Latitude: 35.131731	Longitude: -90.0582	67
4. Latitude: 35.131678	Longitude: -90.0566	22

Verbal Boundary Description

The boundaries for the district increase are abutting the South Main Street Historic District on the west. The north boundary is located slightly north of GE Patterson Avenue cutting across Mulberry and St. Martin Streets and includes properties on the north side of GE Patterson Avenue between Mulberry and South Second streets with the exception of the park parcel at the northwest corner of GE Patterson and South Second Avenue. The southern boundary is the properties on the north side of St. Paul between the South Main Historic District boundary line and South Second Street. The eastern boundary is the parcels on the west side of South Second Street between GE Patterson Avenue and St. Paul Avenue.

Parcel numbers included in the boundary increase are the following:

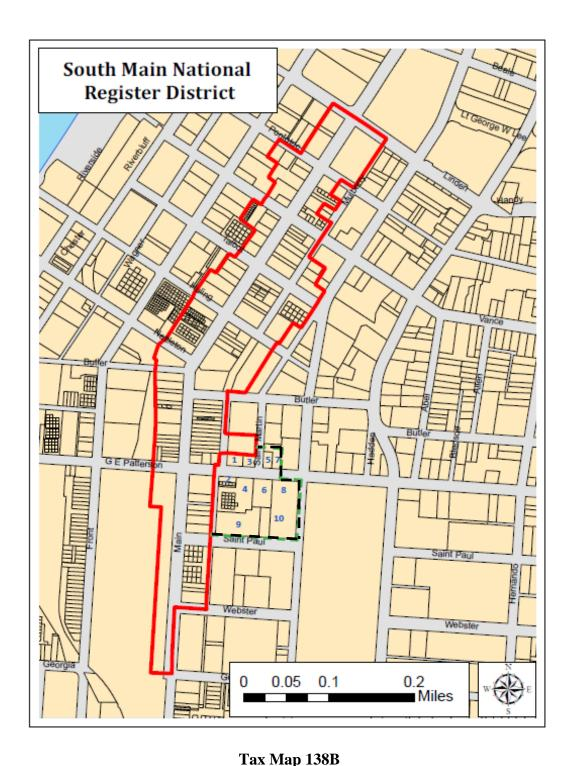
124 GE Patterson 002115 00009; 125 GE Patterson 002113 B00001-B00006 136 GE Patterson 002115 00008; 137 GE Patterson 002113 A00001-A00022 148 GE Patterson 002134 00006; 153 GE Patterson 002113 00004C 154 Calhoun (GE Patterson) 002134 00005C; 161 E GE Patterson 002113 00006 138 St Paul 002113 00018; 148 St. Paul 002113 00007

Boundary Justification

The boundaries for the South Main Street Historic District (Boundary Increase) are represented in this proposal and are shown on the accompanied "South Main National Register District" map. These properties are all adjacent to the South Main Street Historic District and share historic significance and use with the district.

South Main Street Historic District (Boundary Increase) Name of Property

Shelby County, Tennessee County and State



South Main Street Historic District boundary is outlined with a solid line while the South Main Street Historic District Boundary Increase is outlined with a dashed line.

United States Department of the Interior	r
National Park Service / National Regist	er of Historic Places Registration Form
NPS Form 10-900	OMB No. 1024-0018

South Main Street Historic District (Boundary Increase) Name of Property

Shelby County, Tennessee County and State

11. Form Prepared By

Name	Krissy Buck				
Organization	Looney, Ricks & Kiss, Inc.				
Street & Number	175 Toyota Plaza, Suite 500	Date	Decen	nber 18, 2012	
City or Town	Memphis	Telephone	901-52	21-1440	
E-mail kbuck	c@lrk.com	State	TN	Zip Code 3810	13

Additional Documentation

Submit the following items with the completed form:

- Maps: A USGS map or equivalent (7.5 or 15 minute series) indicating the property's location.
- **Sketch map** for historic districts and properties having large acreage or numerous resources. Key all photographs to map.
- **Photographs** (refer to Tennessee Historical Commission National Register *Photo Policy* for submittal of digital images and prints)
- Additional items: (additional supporting documentation including historic photographs, historic maps, etc. should be included on a Continuation Sheet following the photographic log and sketch maps)

Paperwork Reduction Act Statement: This information is being collected for applications to the National Register of Historic Places to nominate properties for listing or determine eligibility for listing, to list properties, and to amend existing listings. Response to this request is required to obtain a benefit in accordance with the National Historic Preservation Act, as amended (16 U.S.C.460 et seq.). Estimated Burden Statement: Public reporting burden for this form is estimated to average 100 hours per response including time for reviewing instructions, gathering and maintaining data, and completing and reviewing the form. Direct comments regarding this burden estimate or any aspect of this form to the Office of Planning and Performance Management. U.S. Dept. of the Interior, 1849 C. Street, NW, Washington, DC.

South Main Street Historic District (Boundary Increase) Name of Property

Shelby County, Tennessee County and State

Photo Log

Name of Property: South Main Street Historic District (Boundary Increase) City or Vicinity: Memphis County: Shelby County State: TN Name of Photographer: Looney, Ricks & Kiss (LRK), Inc. Date of Photographs: October-December 2012

- Photo #0001: Photo is taken looking east at the intersection of E GE Patterson Avenue and S. Main Street. On the right side is the north façade of 137 E GE Patterson Avenue. In the distance on the left side is 154 E GE Patterson Avenue (the south façade faces street).
- Photo #0002: Photo is taken looking south at the intersection of E GE Patterson Avenue and St. Martin Street. From left to right are the buildings at 161 E GE Patterson Avenue (north façade), 153 E GE Patterson Avenue (north façade), 138 St. Paul Avenue (north façade in the distance), and 137 E GE Patterson Avenue (north façade).
- Photo #0003: 137 E GE Patterson Ave in 2012 From northeast
- Photo #0004: 137 E GE Patterson Ave in 2012 North facade
- Photo #0005: 153 E GE Patterson Ave in 2012 North façade (facing street)
- Photo #0006: 153 E GE Patterson Ave in 2012 West façade (facing parking lot)
- Photo #0007: 154 E GE Patterson Ave in 2012 South façade (main entry)
- Photo #0008: 154 E GE Patterson Ave in 2012 West façade (side)
- Photo #0009: 161 E GE Patterson Ave in 2012 North façade (main entry)
- Photo #0010: 161 E GE Patterson Ave in 2012 From northeast
- Photo #0011: 138 St. Paul Ave in 2012 South façade (main entry)
- Photo #0012: 138 St. Paul Ave in 2012 West side open area
- Photo #0013: Intersection of Mulberry Street and GE Patterson Avenue View to the east.
- Photo #0014: Intersection of St. Paul Street and 2nd Street View to the west.
- Photo #0015: Intersection of St. Paul Street and 2nd Street View to the northwest.

South Main Street Historic District (Boundary Increase) Name of Property

Shelby County, Tennessee County and State

Photo #0016: 124 E. GE Patterson Avenue in 2013.

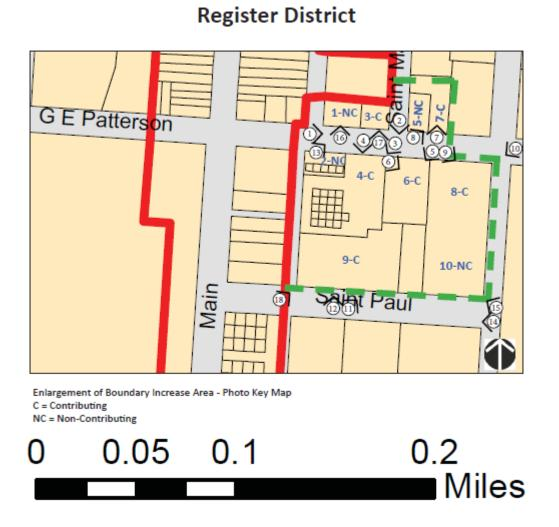
Photo #0017: 136 E. GE Patterson Avenue in 2013.

Photo #0018: Intersection of Mulberry and 2nd Street – View to the northeast.

South Main Street Historic District (Boundary Increase) Name of Property

Shelby County, Tennessee County and State

Site Plan and Photo Key



South Main National

South Main Street Historic District boundary is outlined with a solid line while the South Main Street Historic District Boundary Increase is outlined with a dashed line.

National Register of Historic Places Continuation Sheet

Section number <u>Figures</u> Page <u>17</u>

Additional Documentation: Maps

S. Main Street Historic District (Boundary Increase) Name of Property Shelby County, Tennessee County and State N/A Name of multiple listing (if applicable)

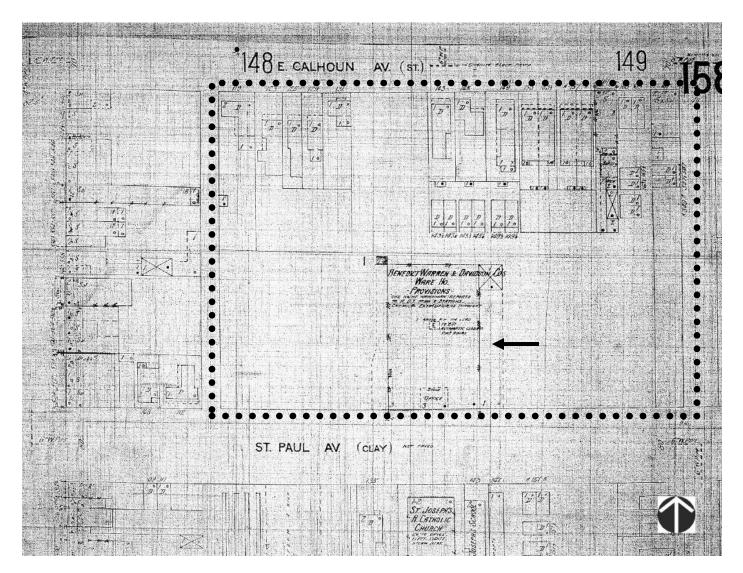


Figure 1. 1907 Sanborn Map (*not to scale*) - The warehouse at 140 St. Paul Avenue is the only one of these six properties existing at this time (denoted by arrow). Its address is now 138 St. Paul Avenue. The dotted line is the area included in the boundary increase.

National Register of Historic Places Continuation Sheet

Section number <u>Figures</u> Page <u>18</u>

S. Main Street Historic District (Boundary Increase) Name of Property Shelby County, Tennessee County and State N/A Name of multiple listing (if applicable)




Figure 2. 1928 - Sanborn Map (*not to scale*)-The DeSoto Hotel at 154-156 E Calhoun Avenue is visible on this map (within the dotted box). This building is now the home of the Masonic Building Association at 154 E GE Patterson Avenue.

National Register of Historic Places Continuation Sheet

Section number <u>Figures</u> Page <u>19</u>

S. Main Street Historic District (Boundary Increase) Name of Property Shelby County, Tennessee County and State N/A Name of multiple listing (if applicable)




Figure 3. 1938 Aerial (*not to scale*) - The buildings at 138 St. Paul Avenue and 137, 153, 154, & 161 E GE Patterson (Calhoun) Avenue are visible (denoted within the dotted box). The post office annex is visible, which means it was either built at the same time as the main building or shortly thereafter.

National Register of Historic Places Continuation Sheet

Section number <u>Figures</u> Page <u>20</u>

S. Main Street Historic District (Boundary Increase) Name of Property Shelby County, Tennessee County and State N/A Name of multiple listing (if applicable)




Figure 4: 1949 Aerial (*not to scale*) - The connection between 138 St. Paul Avenue and 137 E GE Patterson Avenue (Calhoun) is shown this photograph located within the dashed box and denoted by the arrow.

National Register of Historic Places Continuation Sheet

Section number <u>Figures</u> Page <u>21</u>

S. Main Street Historic District (Boundary Increase) Name of Property Shelby County, Tennessee County and State N/A Name of multiple listing (if applicable)

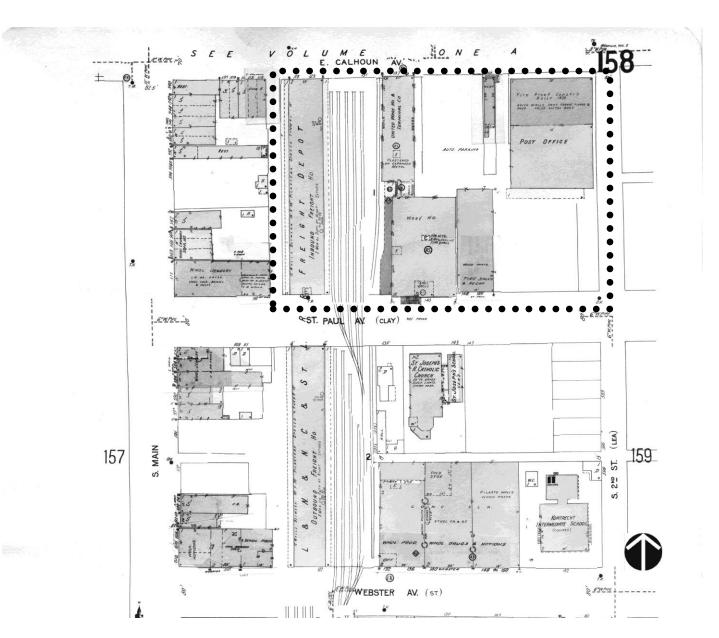


Figure 5. 1952 - Sanborn Map (*not to scale*). The area within the dotted box shows the properties within the boundary of the South Main Street Historic District Boundary Increase.

National Register of Historic Places Continuation Sheet

Section number <u>Figures</u> Page <u>22</u>

S. Main Street Historic District (Boundary Increase) Name of Property Shelby County, Tennessee County and State N/A Name of multiple listing (if applicable)




Figure 6. 1964 Aerial (*not to scale*) -The buildings at 138 St. Paul and 137, 153, 154, & 161 E GE Patterson Avenue (Calhoun) are visible. The area within the dotted box outlines the boundary increase area and has a solid line showing the actual increase area.







































UNITED STATES DEPARTMENT OF THE INTERIOR NATIONAL PARK SERVICE

NATIONAL REGISTER OF HISTORIC PLACES EVALUATION/RETURN SHEET

REQUESTED ACTION: NOMINATION

PROPERTY South Main Street Historic District (Boundary Increase) NAME:

MULTIPLE NAME:

STATE & COUNTY: TENNESSEE, Shelby

DATE RECEIVED: 05/31/13 DATE OF PENDING LIST: DATE OF 16TH DAY: DATE OF 45TH DAY: 08/16/13 DATE OF WEEKLY LIST:

REFERENCE NUMBERS: 13000503

REASONS FOR REVIEW:

APPEAL: N DATA PROBLEM: N LANDSCAPE: N LESS THAN 50 YEARS: N OTHER: N PDIL: Y PERIOD: N PROGRAM UNAPPROVED: N REQUEST: Y SAMPLE: N SLR DRAFT: N NATIONAL: N

COMMENT PERIOD WAIVED: N REDUCED: N

ACCEPT RETURN REJECT 6.13.13 DATE

ABSTRACT/SUMMARY COMMENTS:

Entered in The National Register of Historic Piaces

RECOM./CRITERIA_____

REVIEWER_____DISCIPLINE_____

Phone Date

DOCUMENTATION see attached comments Y/N see attached SLR Y/N

If a nomination is returned to the nominating authority, the nomination is no longer under consideration by the National Park Service.

RECEIVED 2280 MAY 31 2013 TENNESSEE HISTORICAL COMMISSION DEPARTMENT OF ENVIRONMENT AND CONSERVATION 2941 LEBANON ROAD NAT. REGISTER OF HISTORIC PLACES NATIONAL PARK SERVICE NASHVILLE, TENNESSEE 37243-0442 OFFICE: (615) 532-1550 E-mail: <u>Claudette.Stager@tn.gov</u> (615) 532-1550, ext. 105 www.TDEC.net/hist

May 24, 2013

Carol Shull Keeper of the National Register National Park Service National Register Branch 1201 Eye Street NW 8th floor Washington, DC 20005

Dear Ms. Shull:

Enclosed please find the documentation to nominate *South Main Street Historic District Boundary Increase* to the National Register of Historic Places.

If you have any questions or if more information is needed, contact Peggy Nickell at 615/532-1550, extension 128 or <u>Peggy.Nickell@tn.gov</u>.

Sincerely,

laufutim

Claudette Stager Deputy State Historic Preservation Officer

CS:pn

Enclosures(4)

CERTIFIED LOCAL GOVERNMENT NATIONAL REGISTER REVIEW

CLG: PROPERTY: ADDRESS: Memphis South Main Street Historic District (Boundary Expansion #3)

HISTORIC PRESERVATION COMMISSION EVALUATION

NAME OF COMMISSION: DATE OF MEETING: HOW WAS THE PUBLIC NOTIFIED OF THE MEETING? ELIGIBLE FOR THE NATIONAL REGISTER

REASONS FOR ELIGIBILITY OR NON-ELIGIBILITY:

The South Main Street Historic District (Boundary Expansion #3) is eligible for listing in the National Register of Historic Places under criteria A and C. Under criterion A, the expansion includes properties that relate to the history of the growth and industry of the South Main Street area of Memphis. Criterion C is applicable because the buildings within the expansion represent good examples of early twentieth century industrial and commercial architecture. The property shares a similar history with the South Main Street Historic District.

The Memphis Landmarks Commission recommended approval for this nomination in the April 25, 2013 Commission meeting.

Nama Jone Bat or

TITLE: Nancy Jane Baker, Certified Local Government DATE: 5/6/2013

THC STAFF EVALUATION

SIGNATURE:

ELIGIBLE FOR THE NATIONAL REGISTER

REASONS FOR ELIGIBILITY OR NON-ELIGIBILITY:

The South Main Street Historic District (Boundary Expansion #3) is eligible for listing in the National Register of Historic Places under criteria A and C. Under criterion A, the expansion includes properties that relate to the history of the growth and industry of the South Main Street area of Memphis. Criterion C is applicable because the buildings within the expansion represent good examples of early twentieth century industrial and commercial architecture. The property shares a similar history with the South Main Street Historic District.

SIGNATURE: Freggy Nickel

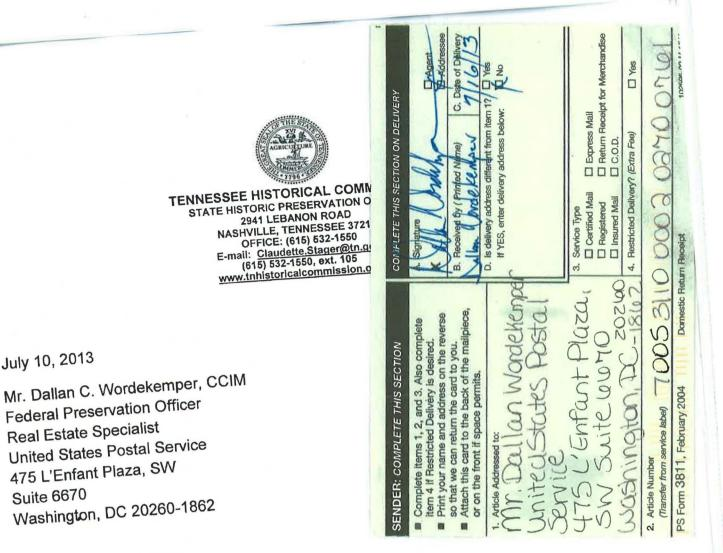
TITLE: Historic Preservation Specialist-National Register

DATE: March 22, 2012

PLEASE COMPLETE THIS FORM AND RETURN BEFORE: May 20, 2013

RETURN FORM TO:

PEGGY NICKELL TENNESSEE HISTORICAL COMMISSION 2941 LEBANON ROAD NASHVILLE, TENNESSEE 37243-0442



Dear Mr. Wordekemper:

July 10, 2013

Suite 6670

Enclosed please find a copy of a letter sent to property the post office owns at 148 St. Paul Avenue and 161 E. GE Patterson Avenue (Calhoun Street) in Memphis, Tennessee. The post office building and parking lot are in a proposed National Register historic district. Federal regulations require our office to notify all Federal Preservation Officers of the nomination of property they own or lease and ask for their comments.

I would appreciate any comments within the next thirty days. If you need additional information or have questions about the nomination, please contact my office. appreciate your attention to this matter.

Sincerely,

Candetterme

Claudette Stager Deputy State Historic Preservation Officer

CS/cs