


NATIONAL PARK SERVICE

NATIONAL REGISTER OF HISTORIC PLACES PROPERTY PHOTOGRAPH FORM



		SEE	INSTRUCTION TY	NS IN HOW TO CO PE ALL ENTRIES	OMPLET	E NATIONAL REGIST	ER FOR	MS	
1	NAME HISTORIC	St.		sion Historic I					
	AND/OR COMMO	ON		<u></u>		8			
2	LOCATI CITY, TOWN	ON t. F	rancis	VICINITY O	F	Todd		SO.	Dak.
3	PHOTO CREDIT	REI Sco	ERENCE tt Gerloff			DATE OF PHOTO	April	1974	
	NEGATIVE FILED	AT	Historical	Preservation (Center,	Vermillion, SD			·
4	IDENTIE DESCRIBE VIEW,			CT, GIVE BUILDING NAM	IE & STREET	Hartman Hall view from south	east PI	HOTO NO	1



NATIONAL PARK SERVICE

NATIONAL REGISTER OF HISTORIC PLACES PROPERTY PHOTOGRAPH FORM

FOR NPS USE	ONLY			
RECEIVED	APR 2	1 1975		
RECEIVED				
			1005	
DATE ENTERE	D St	m 20	1967	

SEE INSTRUCTIONS IN HOW TO COMPLETE NATIONAL REGISTER FORMS TYPE ALL ENTRIES -- ENCLOSE WITH PHOTOGRAPH

NAME						
HISTORIC	St. Francis	Mission Historic District				
AND/OR COM	MON					
LOCAT	TION					
CITY, TOWN	St. Franci	SVICINITY OF	COUNTY Todd	STATESO. Dak.		
РНОТС	REFEREN	ICE				
PHOTO CREDI	Scott Ge	rloff	DATE OF PHOTO April	1974		
NEGATIVE FILI	ED AT Histor	ical Preservation Center,	Vermillion, SD			

4 IDENTIFICATION

DESCRIBE VIEW, DIRECTION, ETC. IF DISTRICT, GIVE BUILDING NAME & STREET ST. JOSEPH'S Hall view from southwest

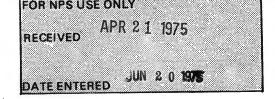
РНОТО NO. 4



NATIONAL PARK SERVICE

NATIONAL REGISTER OF HISTORIC PLACES PROPERTY PHOTOGRAPH FORM

7-3410



SEE INSTRUCTIONS IN HOW TO COMPLETE NATIONAL REGISTER FORMS TYPE ALL ENTRIES -- ENCLOSE WITH PHOTOGRAPH

1	NAME		· ·
	HISTORIC St. Francis Mission Historic I AND/OR COMMON	District	
ິ2ໍ	LOCATION CITY, TOWN St. FrancisVICINITY	OF COUNTY Todd	So. Dak.
3	PHOTO REFERENCE PHOTO CREDIT Scott Gerloff	DATE OF PHOTO Apr	•il 1974
	NEGATIVE FILED AT Historical Preservation		
4	IDENTIFICATION DESCRIBE VIEW, DIRECTION, ETC. IF DISTRICT, GIVE BUILDING N	AAME&STREET Drexall Hall view from northeast	рното NO. 3
	11		



m No. 10-301a v. 10-74)

UNITED STATES DEPARTMENT OF THE INTERIOR NATIONAL PARK SERVICE

NATIONAL REGISTER OF HISTORIC PLACES PROPERTY PHOTOGRAPH FORM

FOR NPS (
	APR	211	975		
RECEIVED	FIL D				
112021120					
DATE ENT		HIM	20	107E	

SEE INSTRUCTIONS IN HOW TO COMPLETE NATIONAL REGISTER FORMS TYPE ALL ENTRIES -- ENCLOSE WITH PHOTOGRAPH

1 NAME

HISTORIC St. Francis Mission Historic District

AND/OR COMMON

LOCATIO	DN t. Francis	VICINITY OF	COUNTY Todd		^{STATE} So. Dak.
РНОТО В	REFERENCE				
PHOTO CREDIT	Scott Gerloff		DATE OF PHOTO	April	1974
NEGATIVE FILED	Historical	Preservation Center,	Vermillion, SD		



m No. 10-301a v. 10-74)

UNITED STATES DEPARTMENT OF THE INTERIOR NATIONAL PARK SERVICE

NATIONAL REGISTER OF HISTORIC PLACES PROPERTY PHOTOGRAPH FORM

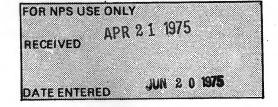
FOR NPS U				
	APR 2	1 1975	i	
RECEIVED				
DATE ENTE		N 2 0	1976	

	SEE INSTRUCTIONS IN HOW TO COMPLETE NATIONAL REGISTER FORMS TYPE ALL ENTRIES ENCLOSE WITH PHOTOGRAPH								
1	NAME		·			·			
	HISTORIC	St.	Francis Mi	ssion Historic Distri	ct				
	AND/OR COMMO	N				· · · · · · · · · · · · · · · · · · ·			
2	LOCATI	ON			· · · · · · · · · · · · · · · · · · ·				
	CITY. TOWN	St.	Francis	VICINITY OF	COUNTY Todd	STATE So. Dak.			
3	рното	REI	FERENCE						
	PHOTO CREDIT	Sc	ott Gerloff		DATE OF PHOTO	April 1974			
	NEGATIVE FILED	AT	Historical	Preservation Center,	Vermillion, SD				
4	IDENTI	FIC	ATION						
	DESCRIBE VIEW	, DIREC	TION, ETC. IF DISTR	ICT, GIVE BUILDING NAME & STREET	Kateri Shrine	PHOTO NO. east. 5			



UNITED STATES DEPARTMENT OF THE INTERIOR NATIONAL PARK SERVICE

NATIONAL REGISTER OF HISTORIC PLACES PROPERTY PHOTOGRAPH FORM



SEE INSTRUCTIONS IN HOW TO COMPLETE NATIONAL REGISTER FORMS TYPE ALL ENTRIES -- ENCLOSE WITH PHOTOGRAPH

I NAME

HISTORIC St. Francis Mission Historic District

AND/OR COMMON

2 LOCATION

CITY. TOWN St. Francis

VICINITY OF

COUNTY TODA

STATE SO. Dak.

3 PHOTO REFERENCE

PHOTO CREDIT Scott Gerloff

DATE OF PHOTO April 1974

NEGATIVE FILED AT Historical Preservation Center

4 IDENTIFICATION

St. Joseph's Hall

PHOTO NO 6



No. 10-301a 10-74)

UNITED STATES DEPARTMENT OF THE INTERIOR NATIONAL PARK SERVICE

NATIONAL REGISTER OF HISTORIC PLACES PROPERTY PHOTOGRAPH FORM

TE / ON

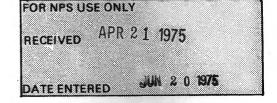
FOR NPS L					
	APR	211	975		
RECEIVED					
		JUN	201	95	
DATE ENT	ERED				

	SEE INSTRUCTIONS IN HOW TO COMPLETE NATIONAL REGISTER FORMS TYPE ALL ENTRIESIENCLOSE WITH PHOTOGRAPH
1	NAME HISTORIC St. Francis Mission Historic District
2	AND/OR COMMON LOCATION St. Francis VICINITY OF COUNTY Todd So. Dak. STATE
3	PHOTO REFERENCEPHOTO CREDITScott GerloffNEGATIVE FILED ATHistorical Preservation Center, Vermillion, SD
4	IDENTIFICATION DESCRIBE VIEW, DIRECTION, ETC. IF DISTRICT, GIVE BUILDING NAME & STREET St. Charles Church view from southeast PHOTO NO. 7



UNITED STATES DEPARTMENT OF THE INTERIOR NATIONAL PARK SERVICE

NATIONAL REGISTER OF HISTORIC PLACES PROPERTY PHOTOGRAPH FORM



SEE INSTRUCTIONS IN HOW TO COMPLETE NATIONAL REGISTER FORMS TYPE ALL ENTRIES -- ENCLOSE WITH PHOTOGRAPH

1	NAME					
44	HISTORIC	St.	Francis	Mission	Historic	District

AND/OR COMMON

2 LOCATION CITY TOWN St. Francis	VICINITY OF	COUNTY Todd		STATE SO. Dak.
3 PHOTO REFERENCE PHOTO CREDIT Scott Gerloff	· ·	DATE OF PHOTO	April 1	974
	Preservation Center,	Vermillion, SD		

IDENTIFICATION

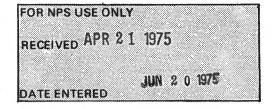
DESCRIBE VIEW, DIRECTION, ETC. IF DISTRICT, GIVE BUILDING NAME & STREET

St. Francis entrance view from north PHOTO NO. 8



UNITED STATES DEPARTMENT OF THE INTERIOR NATIONAL PARK SERVICE

NATIONAL REGISTER OF HISTORIC PLACES PROPERTY PHOTOGRAPH FORM



SEE INSTRUCTIONS IN HOW TO COMPLETE NATIONAL REGISTER FORMS TYPE ALL ENTRIES -- ENCLOSE WITH PHOTOGRAPH

1 NAME

CI

3

HISTORIC	St.	Francis	Mission	Historic	District
----------	-----	---------	---------	----------	----------

AND/OR	COMMON

TY, TOWN	St.	Francis	
IY, IOWN	St.	Francis	

PHOTO REFERENCE

PHOTO CREDIT Scott Gerloff

DATE OF PHOTO April 1974

Todd

NEGATIVE FILED AT Historical Preservation Center, Vermillion, SD

VICINITY OF

IDENTIFICATION

DESCRIBE VIEW, DIRECTION, ETC. IF DISTRICT, GIVE BUILDING NAME & STREET

St. Francis entrance view from north

COUNTY

РНОТО NO. 9


STATE SO. Dak.



10-74)

UNITED STATES DEPARTMENT OF THE INTERIOR NATIONAL PARK SERVICE

NATIONAL REGISTER OF HISTORIC PLACES PROPERTY PHOTOGRAPH FORM



	SEE INSTRUCTIONS IN HOW TO COMPLETE NATIONAL REGISTER FORMS TYPE ALL ENTRIES IENCLOSE WITH PHOTOGRAPH
1	NAME HISTORIC St. Francis Mission Historic District AND/OR COMMON
-	LOCATION CITY, TOWN St. Francis —VICINITY OF COUNTY Todd STATE So. Dak.
3	PHOTO REFERENCEPHOTO CREDITSt. Francis MissionDATE OF PHOTO 1973NEGATIVE FILED ATHistorical Preservation Center, Vermillion, SD
4	IDENTIFICATION DESCRIBE VIEW, DIRECTION, ETC. IF DISTRICT. GIVE BUILDING NAME & STREET St. Francis Mission aerial view from southeast No. 10