UNITED STATES DEPARTMENT OF THE INTERIOR NATIONAL PARK SERVICE

NATIONAL REGISTER OF HISTORIC PLACES INVENTORY -- NOMINATION FORM

| 2 | |
|------------|-----|
| | |
| | |
| | |
| | |
| 20 | |
| E | v |
| | |
| | |
| | |
| | |
| | ÷., |
| | |
| | 200 |
| ÷ | |
| | |
| | |
| | |
| | 2 |
| | 1 |
| | j |
| | |
| | ł |
| | 3 |
| | 7 |
| | |
| | |
| | |
| | |
| | |
| | |
| | |
| , , , | |
| | |
| | |
| | |
| | |
| , . | |
| 1 | |
| | |
|) | |

FOR NPS LISE ONLY

SEE INSTRUCTIONS IN HOW TO COMPLETE NATIONAL REGISTER FORMS TYPE ALL ENTRIES -- COMPLETE APPLICABLE SECTIONS

1 NAME

HISTORIC

Greensburg Bank Building

AND/OR COMMON

2 LOCATION

| | East Court Street | | NOT FOR PUBLICATION | |
|--|-----------------------|--|--|--|
| CITY, TOWN | | | CONGRESSIONAL DISTR 5 | ICT |
| Greens STATE | sburg | | COUNTY | CODE |
| Kentucl | cv 021 | Green | | 87 |
| 3 CLASSIFIC | | | | |
| CATEGORY | OWNERSHIP | STATUS | PRES | ENTUSE |
| DISTRICT | PUBLIC | | AGRICULTURE | MUSEUM |
| x_BUILDING(S) | _XPRIVATE | UNOCCUPIED | | PARK |
| STRUCTURE | вотн | WORK IN PROGRESS | EDUCATIONAL | PRIVATE RESIDEN |
| SITE | PUBLIC ACQUISITION | ACCESSIBLE | ENTERTAINMENT | RELIGIOUS |
| OBJECT | IN PROCESS | X_YES: RESTRICTED | GOVERNMENT | SCIENTIFIC |
| | BEING CONSIDERED | -YES: UNRESTRICTED | INDUSTRIAL | TRANSPORTATION |
| | | NO | MILITARY | OTHER: |
| | F PROPERTY | | | |
| | rt L. Shuffett | | | 1 |
| STREET & NUMBER | _ | | | |
| | ast Court Street | an a | | |
| CITY, TOWN | isburg | | STATE | |
| | | | Kentucky | |
| LUCATION | OF LEGAL DESCR | IPTION | | |
| COURTHOUSE, REGISTRY OF DEEDS, | ETC. Green County Cou | rthouse | | |
| STREET & NUMBER | | | ······································ | ······································ |
| | West Court Street | | | |
| CITY, TOWN Gree | ensburg | \$ | STATE | |
| المحيدة المحتجية المحتوية الم المحتوية | TATION IN EXIST | ING SURVEYS | Kentucky | |
| TÎTLE | • | | | |
| | | | | |
| DATE DATE | Historic Sites in Ker | ntucky | | |
| 1971 | • • • | FEDERALST | ATECOUNTYLOCAL | |
| DEPOSITORY FOR SURVEY RECORDS K | entucky Heritage Comm | ision | | |
| CITY, TOWN | | ngan mengen kanangan kanangan kanangan sara baha sara dari dari dari dari dari dari dari d | STATE | |
| | ankfort | | Kentucky | |

7 DESCRIPTION

| CONDIT | ION | CHECK ONE | CHECK ONE | |
|--------|-----------------------|-----------|-----------------------------|--|
| | DETERIORATED RUINS | UNALTERED | ORIGINAL SITE MOVED DATE | |
| FAIR | | | | |

DESCRIBE THE PRESENT AND ORIGINAL (IF KNOWN) PHYSICAL APPEARANCE

The Greensburg Bank Building sits on the corner of East Court Street and South Main Street in the main public square of the city. It is directly across in an easterly direction from the well-known original Green County Courthouse. Constructed in 1799, it is the oldest surviving courthouse building in the United States west of the Appalachian Mountains (entered on the National Register on April 10, 1972).

The former¹ bank building, whose original construction was completed in 1818, is two-story, of native limestone. The northwest (front) facade is two-bay with the entrance at the northern end. All bays are topped with flat arches. According to all local sources of information, the gable is an original feature. The southwest (rear) ends exhibits an interior chimney with two small windows at the second level on either side of the chimney.

The structure formerly known as "Allen's Inn" on the eastern side of the Bank Building was constructed in 1806 and for many years was separated from the Bank by a narrow opening approximately twelve feet wide. This open sapce was enclosed in 1877 when William N. Vaughn acquired this property and all three buildings were also joined under a single roof at that same time.

all con a con

and the second second

ast same

The inside of the Bank Building has been altered until no trace of original material show except in the window casements.

The boundaries of the nomination include the building site.

and the second second

energy and the second second



| PERIOD | AR | EAS OF SIGNIFICANCE CH | IECK AND JUSTIFY BELOW | |
|-----------------|---|--|--|---|
| PREHISTORIC | ARCHEOLOGY-PREHISTORIC ARCHEOLOGY-HISTORIC AGRICULTURE ARCHITECTURE ART COMMERCE COMMUNICATIONS | COMMUNITY PLANNING CONSERVATION ECONOMICS EDUCATION ENGINEERING EXPLORATION/SETTLEMENT INDUSTRY INVENTION | LANDSCAPE ARCHITECTURE LAW LITERATURE MILITARY MUSIC PHILOSOPHY. POLITICS/GOVERNMENT | RELIGION SCIENCE SCULPTURE SOCIAL/HUMANITARIAN THEATER TRANSPORTATION OTHER (SPECIFY) |
| | | | | |

| SPECIFIC DATES | BUILDER/ARCHITECT |
|----------------|-------------------|
| 1817-1818 | |

STATEMENT OF SIGNIFICANCE

The Greensburg Bank Building is worthy of recognition because of the prominent role that it has played in the early historical development of Greensburg and Green County, Kentucky. Housed in it between 1818 and 1870 were three different banks, in each case serving as the only bank in the community at that time. In the latter two cases it served as a state bank, one of only twelve branches in the entire Commonwealth.

This building was originally constructed as a bank building. In 1818, the Greensburg Independent Bank, established by an act of the Kentucky General Assembly, became one of the first in Kentucky. Under the leadership of James Allen, President, who originally owned this land, William D. Barret, cashier, and James S. Sympson, clerk, this bank closed after about one year of operation. James Allen is given credit for conducting its business well.

In 1821, a branch of the Bank of the Commonwealth of Kentucky was opened in this building. It was chartered to operate for 20 years with a capital of \$2,000,000. Greensburg was one of only 12 branches throughout the state with the main bank in Frankfort, the capital city. Although its charter ran until 1841, the Bank of the Commonwealth died in 1830 as a result of the banking crisis which developed in Kentucky during that period because of the "Old Court-New Court" controversy and the resulting depreciation of its currency. It is said that Mentor Graham, later a teacher of Abraham Lincoln in Illinois, lost his life's savings (\$400) there in a failure in 1823. This loss may have been one cause for his relocation to Illinois.

The third bank operated in this building was chartered by the 1834-35 Kentucky General Assembly. This was a branch of the Bank of Kentucky. The first president was James M. S. McCorkle, William D. Barrett was cashier, and William B. Allen was clerk. This last bank survived until approximately 1870. When Kentucky was invaded by Confederate forces under General Simon Bolivar Buckner during the Civil War in the fall of 1861, on the approach of the advance column, the president of the bank at that time, Edward H. Hobson, collected the banks' funds, gold, silver, and currency to the amount of \$140,000, and on horseback at night with five companions, carried it to Lebanon, Kentucky, boarded the train, and delivered the entire amount to Virgil McKnight, cashier of the Bank of Louisville. Hobson was highly commended by McKnight for his action. Later Hobson became a Union General who fought against General John Hunt Morgan, C.S.A., many times.

From about 1877 until 1944 this property was owned by William N. Vaughn and his heirs. During this time it was joined to the building next to it which was formerly known as

9 MAJOR BIBLIOGRAPHICAL REFERENCES

Lowe, Marshall and Gary Scott. <u>Green County Historical Factbook</u>. Greensburg, Kentucky: Greensburg Printing and Office Supply, 1970.

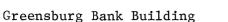
Information secured from Mr. & Mrs. Joe DeSpain, Mr. & Mrs. Russell Phillips, Samuel W. Moore and others in Green County, Kentucky.


| 10 GEOGRAPHICA | LDATA | | | |
|---|---|--------------------------|----------------------------|----------------|
| | ROPERTY (Approximately . | 028 acres) less | s than 1 acre. | |
| QUADRANGLE NAME <u>SU</u> UTM REFERENCES | mmersville Kentucky Qu | uadrangle | QUADRANGLE SCALE | 24000 |
| A [1 16] [6] 312 [818 ZONE EASTING | 10 4,12,46,0,0 NORTHING | | | |
| | | | | |
| ELLI | | FLI L | | Lu |
| | | нЦЦЦ | | |
| VERBAL BOUNDARY DE | | which is the m | orthugat corner of | f the |
| | t on East Court Street in an easterly direct | | | |
| a distance of appro | ximately thirty feet t | o the beginning | of the next build | ling; |
| LIST ALL STATES | AND COUNTIES FOR PROPERTI | ES OVERLAPPING ST | ATE OR COUNTY BOUND | ARIES |
| STATE | CODE | COUNTY | | CODE |
| STATE | CODE | COUNTY | - 1. <u></u> | CODE |
| M FORM PREPAR | ED BY | | | |
| | | | | |
| | . Jones, Senior Histor: | ion Ann | f1 0 1070 | |
| ORGANIZATION | , Jones, Dentor mistor. | 1anApr | DATE | |
| | Heritage Commission | (50 | | |
| STREET & NUMBER | | | TELEPHONE | |
| 104 Bridge | <u>street</u> | | STATE | |
| Frankfort | | | Kentucky | |
| 12 STATE HISTOR | IC PRESERVATION | N OFFICER C | | • |
| | VALUATED SIGNIFICANCE OF | | | |
| NATIONAL | STATI | Ξ | | |
| As the designated State Histo | pric Preservation Officer for the Na | ational Historic Preserv | ation Act of 1966 (Public | Law 89-665), I |
| | ty for inclusion in the National R | egister and certify tha | t it has been evaluated ac | cording to the |
| criteria and procedures set fo | rth by the National Park Service. | | 6 | |
| STATE HISTORIC PRESERVATION | ON OFFICER SIGNATURE | red WY | Kellon | |
| TITLE <u>State Histor</u> | ic Preservation Office | r | | 8-19 |
| FOR NPS USE ONLY | | | Cloten | |
| La Ital | THIS PROPERTY IS INCLUDED I | | | 1-79 |
| ATTEST. | ONAL REGISPER | 7 96,044* | DATE NIC 2 | 1.79 |
| CHIEF OF REGISTRAT | and U | | | _ <u>//</u> |
| 6 | / | | | |

GPO 921-803

UNITED STATES DEPARTMENT OF THE INTERIOR NATIONAL PARK SERVICE

NATIONAL REGISTER OF HISTORIC PLACES INVENTORY -- NOMINATION FORM





| 8 PAGE 2 | ITEM NUMBER 8 | CONTINUATION SHEET |
|----------|---------------|--------------------|
|----------|---------------|--------------------|


"Allen's Inn". In the estate settlement in 1944 it was purchased by Vernon Shuffett, an attorney, and is still owned by his heirs. It is known locally as "The Old Vaughn Home." It is currently used as a beauty shop.

"Allens Inn" will also be nominated for inclusion in the National Register at a later date.

3

UNITED STATES DEPARTMENT OF THE INTERIOR NATIONAL PARK SERVICE

NATIONAL REGISTER OF HISTORIC PLACES INVENTORY -- NOMINATION FORM



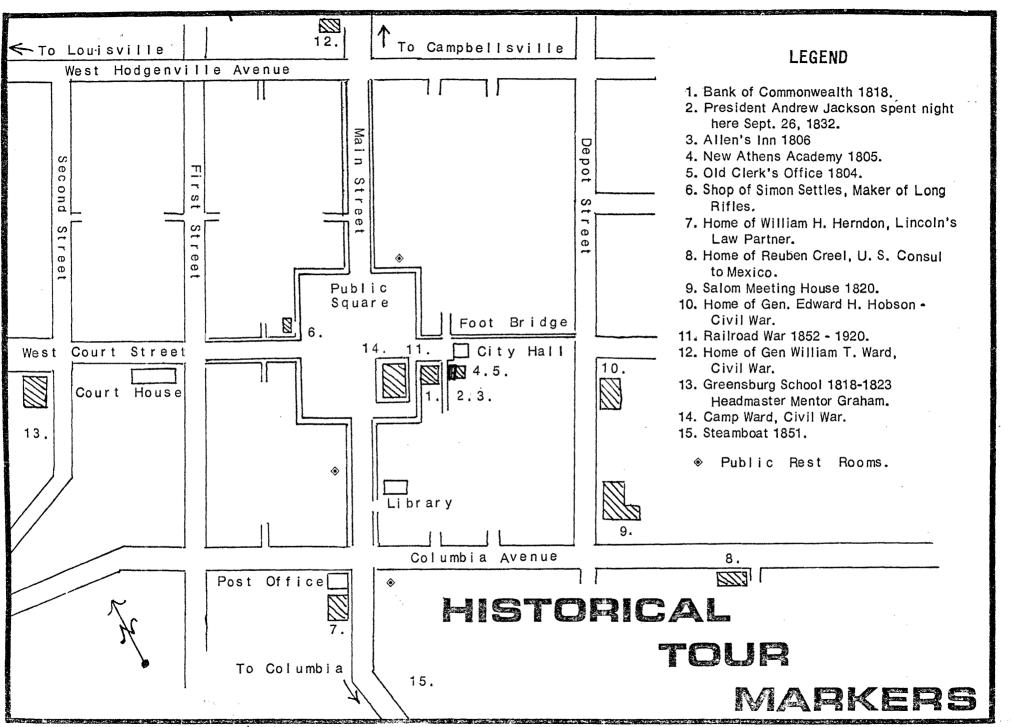
Greensburg Bank Building

| CONTINUATION SHEET | TEM NUMBER 10 | PAGE 2 |
|--------------------|---------------|--------|
|--------------------|---------------|--------|

extending from this imaginary point in a south easterly direction to the imaginary southeast corner of the building for a distance of approximately forty-two feet; extending from this point in a westerly direction for approximately thirty feet which is the back side of the building; extending in a northwesterly direction for approximately forty-two feet to the beginning point. GLOVER'S STATION 1778 GREENSBURGH 1794 ♦♦♦ ۲۵۲

GREENSBURG 1896

Wine SI late



Greensburg (Bank Building f Green County, Kentucky JUN 2 5 1979 Map No. 2 Historical Tour Markers Map Site located in red.

2

÷