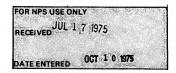


Form No. 10-301a (Rev. 10-74)

> UNITED STATES DEPARTMENT OF THE INTERIOR NATIONAL PARK SERVICE

NATIONAL REGISTER OF HISTORIC PLACES PROPERTY PHOTOGRAPH FORM



SEE INSTRUCTIONS IN HOW TO COMPLETE NATIONAL REGISTER FORMS TYPE ALL ENTRIES -- IENCLOSE WITH PHOTOGRAPH

VICINITY OF

COUNTY

Lake

1 NAME

HISTORIC Wood, John Old Mill

AND/OR COMMON Wood's Mill (John Wood Mill)

2 LOCATION

CITY, TOWN Deep River #1

PHOTO REFERENCE

PHOTO CREDIT Eric Gilbertson

DATE OF PHOTO November 1974

NEGATIVE FILED AT Indiana Dept. of Natural Resources

IDENTIFICATION

DESCRIBE VIEW, DIRECTION, ETC. IF DISTRICT, GIVE BUILDING NAME & STREET

Interiors showing supports

PHOTO NO. 1 73

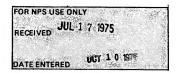
STATE Indiana



Form No. 10-301a (Rev. 10-74)

> UNITED STATES DEPARTMENT OF THE INTERIOR NATIONAL PARK SERVICE

NATIONAL REGISTER OF HISTORIC PLACES PROPERTY PHOTOGRAPH FORM



SEE INSTRUCTIONS IN HOW TO COMPLETE NATIONAL REGISTER FORMS TYPE ALL ENTRIES -- IENCLOSE WITH PHOTOGRAPH

1 NAME

HISTORIC Wood, John, Old Mill

AND/OR COMMON Wood's Mill (John Wood Mill)

2 LOCATION

CITY, TOWN	VICINITY OF	COUNTY	STATE
Deep River	#1	Lake	Indiana

3 PHOTO REFERENCE

PHOTO CREDIT Eric Gilbertson

DATE OF PHOTO November 1974

NEGATIVE FILED AT Indiana Dept. of Natural Resources

IDENTIFICATION

DESCRIBE VIEW, DIRECTION, ETC. IF DISTRICT, GIVE BUILDING NAME & STREET

View from the Southwest.

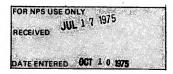




Form No. 10-301a (Rev. 10-74)

> UNITED STATES DEPARTMENT OF THE INTERIOR NATIONAL PARK SERVICE

NATIONAL REGISTER OF HISTORIC PLACES PROPERTY PHOTOGRAPH FORM



SEE INSTRUCTIONS IN HOW TO COMPLETE NATIONAL REGISTER FORMS TYPE ALL ENTRIES -- IENCLOSE WITH PHOTOGRAPH

1 NAME

HISTORIC Wood, John, Old Mill

AND/OR COMMON

Wood's Mill (John Wood Mill)

2 LOCATION

CITY, TOWN	VICINITY OF	COUNTY	STAJE
Deep River #1		Lake	Indiana

PHOTO REFERENCE

PHOTO CREDIT Eric Gilbertson

DATE OF PHOTO November 1974

NEGATIVE FILED AT Indiana Dept. of Natural Resources

IDENTIFICATION

DESCRIBE VIEW, DIRECTION, ETC. IF DISTRICT, GIVE BUILDING NAME & STREET

View from the South.

PHOTO NO. 5