#### KENTUCKY HISTORIC RESOURCES **Individual Inventory Form**

Resource	#45
Madison	County

	Name of Resource:			,
	Moberly House			<del></del>
	Original Owner:			
_	James Moberly Other Names:		<del></del>	
_	N. A. Prehistoric Site	<del></del>		
4.		Building	Objec	
	Historic Site	Structure	X Other	<u> </u>
5.	Location:			
	.3 mile North of		. 52	
	North of Moberly	<u> </u>		
6.	Owner's Name:			
	Mrs. Harold Mobe	rly		[ P ]
7.	Owner's Address:			
	Rt. 8, Box 92			
	Richmond, KY 404	75		
	Evaluation:			[N]
9.	Recognition & Date:			
	Nat.Landmark	Local I	Landmark	
	Nat.Register Highway Marker	HABS/	HAER	
	Highway Marker	KY Inve	entory	1979
	KY Landmark Certif	icate		
10	N.R.Status & Date:		<del> </del>	
11	. N.R.Group:			
	District Name:			[ ]
	Mult.Resource Area:	Madison	County	Ī
	Thematic Name:		·	į
12	. Historical Theme:		<del></del>	
	Primary: Archite	cture		[ 030]
	Secondary:			[ ]
	Other:			į
13	. Statement of Signification	ance:		<del></del>

See attached.

## 14. History:

The first Moberlys in Madison County were John, Benjamin, and Edward who came to this area from South Carolina in 1790. James Moberly was the first owner of this land and was followed by Dr. Tom Moberly. The land for the Flat Woods Christian Church was donated off this land in 1815.

#### 15. Source of historical information and/or contact person:


DAR Place Names

16.	Date:	
	Original Building 1800-1824	[ B ]
	Addition 1825-1849	[7]
17.	Style:	
	Settlement Vernacular	[2v]
	Greek Revival	[31]
18.	Architect/Builder:	
	Unknown	
	No. of Stories:	[2.0]
20.	Original Floor Plan:	
	Single Pen: Rectangular	[ <sub>1R</sub> ]
21.		
22.	21001 1 01 111 × 1114 to 1141	
Ga	ble/Raised seam tin Not Origina	1 X
	Structural Material:	[ 7
24	Log Exterior Material:	<del></del>
<b>44.</b>		[ 117 ]
25.	Frame/Weatherboard Foundation Material:	<u>lw</u> ]
20.	Stone	[ s ]
26-	Major Alterations: None	0 -
	Moved/Rebuilt Other	
	Additions X	
27.	Special Features:	
	N.A.	
28.	Outbuildings:	
	•	[ ]
29.	Log Office Original Function:	
	Single Dwelling	[O1A]
30.	Present Use:	
-	Single Dwelling	[ ]
31.	Condition:	
	Good	<u>[G</u> ]
32.	Endangered: Yes	
	No	X

# 33. Attach Photos:

Roll: Photo Nos:











- 34. Prepared by: S. Willis and H. Powell
  35. Organization: Madison County His. Society 36. Date:
  - 1985
- Resurvey 37. New Survey

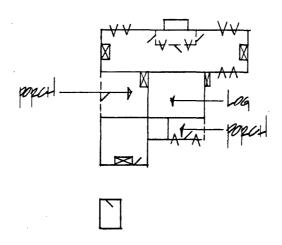
# KENTUCKY HISTORIC RESOURCES Individual Inventory Form

Resource	#	45
ILCOVIII CC		71.

38.	UTM Point of Primary Building: Quadrant:	Zone / 6	Easting 749700	Northing 4181130		G.I.S. Mod. Coordi.Accuracy	[	]
41.	UTM Points of Boundary (for N. R. A. B. C.	eligible	e sites only): D E F	•				
42.	Total Acreage in Present Property	<u>-</u>	43. Acre	age included in p	ropose	d N.R. boundary:		

44. Site Plan (and boundary description and justification for N.R. sites):

See Attached.



#### 45. Description and House Plan:

The Moberly House was originally a log rectangular pen, two stories in height with massive exterior stone chimneys. In the mid 19th century a two story frame dwelling was added to log structure. The front or southwest facade is seven bays. The central three bays, containing a central door flanked on either side by a window is recessed 10-12 feet behind other bays. The central doorway is contained in elaborate entablature and architrave with pilasters and fluted ionic columns. The recessed porch has been screened in. Doors open to front rooms off east and west sides of porch. The Greek Revival portion of house has interior brick end chimneys and a limestone foundation. Windows are 6/6 with drip moldings. The shed porches on northeast facade have been enclosed.\*

\*Site Plan - To the northeast of the residence is a rectangular pen, 1 bay, log building made of Hewn logs with full dovetail notches.





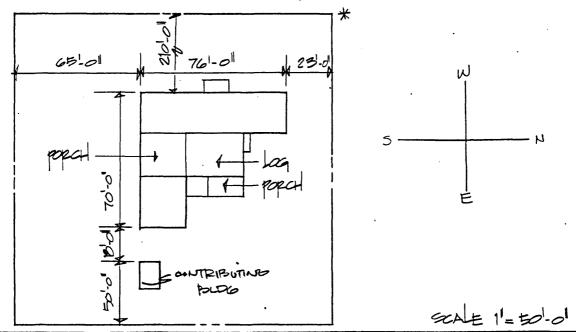


# KENTUCKY HISTORIC RESOURCE INVENTORY SUPPLEMENT BOUNDARY AND LOCATION INFORMATION

Historic Property Name	Moberly Ho	use			Site #	Ma	45
Multiple Resource/Thematic	Nomination 7	litle	MULTIP	LE RES	SOURCES	OF	MADISON
			COUNTY	, KENI	СПСКА		
U.T.M. Coordinates - List				is ten	or more	acr	es.
A		D					·
В		E					
c		F					
Verbal Boundary Descriptio	'n	Acre	age	; 1.3	•		

From the northwest corner of the building, north 23 feet and west 210 feet to a point of beginning; then east 348 feet to a point; then south 164 feet to a point; then west 348 feet to a point; then north 164 feet to the point of beginning.

Sketch of Site Plan (Showing outbuildings, structures, landscape features and the site boundary as described above.)



Official Courthouse Property Reference:

Page 4 of 4 Ma-45 Moberley House

### Statement of Significance

The Moberly House is significant under criterion C for the period can 1820 to 1840 to demonstrate how rectangular pen log houses were incorporated into newer houses when the owner decided to rebuild. The log section became an ell and the new addition was placed closer to the road. The outbuilding dates from the period of the addition.

## Verbal Boundary Justification

The boundary was chosen to provide a minimal setting for the house and to include all of contributing domestic buildings.

The boundary contains two contributing buildings.

**United States Department of the Interior** National Park Service

# National Register of Historic Places Continuation Sheet

Section number Page	_				
SUPPLEMENTARY LISTING RECORD					
NRIS Reference Number: 88003315	Date Listed: 2/	8/89			
Moberly House Property Name	Madison <b>County</b>	KY <b>S</b> tate			
Madison County MRA Multiple Name					
This property is listed in the National Places in accordance with the attack subject to the following exceptions notwithstanding the National Park Sin the nomination documentation.	hed nomination docu , exclusions, or am	mentation endments,			
Signature of the Keeper	$\frac{2/8/89}{\text{Date of Action}}$	-			
Amended Items in Nomination:	=======================================				
On the nomination form this building structure. Marty Perry with the KY oversight. The form is now officia	SHPO says that thi	s was an			

building.