Form 10-300 (Rev. 6-72) UNITED STATES DEPARTMENT OF THE INTERIOR NATIONAL PARK SERVICE

NATIONAL REGISTER OF HISTORIC PLACES INVENTORY - NOMINATION FORM

South Dakota
COUNTY:
Lawrence
FOR NPS USE ONLY

		s - complete a	ppiicable	e sections)		DEC 3 1	1974		
	NAME COMMON:								
	Frawley Historic Ra	anch							
	AND/OR HISTORIC:	.,,,,,,,							
2.	LOCATION					4			
	Gentennial Valley,	R. R. 2	6-2	in E	11	reafish	on a	3-16	Ž,
	CITY OR TOWN:			CON	GRESSION	AL DISTRICT:			
	Spearfish wie				0.2				
	STATE Courts Delegate			CODE				CODE	E
	South Dakota			046 L	awrence	9		081	
	CLASSIFICATION	T				12.2	ACCE	SSIBLE	
	CATEGORY (Check One)		OWNER	SHIP		STATUS		PUBLI	c
	District Building	☐ Public	Public	Acquisition:		▼ Occupied	Yes:		
	☐ Site ☐ Structure	X Private		In Process		☐ Unoccupied	XX Rest		
	☐ Object	☐ Both	1	Being Consid	dered	Preservation wor	k No	stricted	
						in progress	L		
	PRESENT USE (Check One or	More as Appropria	te)				-		_
	/ALA	Government	☐ Park			Transportation	Gomm	ents	
		Industrial Military	Commercial Industrial Private Residence Other (Specific)		1100	1	_		
	Educational		- D 1:		K	anching	4	1	
		5VL 99 5	☐ Relig		Ra	anching	ECEIVEN	13	
		Museum	☐ Relig			A N	ECEIVED 3 0 1972	E	-
4.		5VL 99 5			K	OCT	ECEIVED 3 0 1974	10	
4.	OWNER OF PROPERTY	Museum	☐ Scien	ntific	Re	OCT	ECEIVED 3 0 1974		
4.	OWNER OF PROPERTY OWNER'S NAME: Henry Frawley II, STREET AND NUMBER:	Museum	☐ Scien	ntific	Re	OCT		TO T	
4.	OWNER OF PROPERTY OWNER'S NAME: Henry Frawley II, STREET AND NUMBER: R. R. 2	Museum	☐ Scien	ntific		OCT	TIONAL	S S	
4.	OWNER OF PROPERTY OWNER'S NAME: Henry Frawley II, STREET AND NUMBER: R. R. 2 CITY OR TOWN:	Museum	☐ Scien	ntific	STATE:	OCT NAT	TIONAL	260F	
	OWNER OF PROPERTY OWNER'S NAME: Henry Frawley II, STREET AND NUMBER: R. R. 2 CITY OR TOWN: Spearfish	Henry Frawl	☐ Scien	ntific	STATE:	OCT	TIONAL	A STATE OF THE PARTY OF THE PAR	
	OWNER OF PROPERTY OWNER'S NAME: Henry Frawley II, STREET AND NUMBER: R. R. 2 CITY OR TOWN: Spearfish LOCATION OF LEGAL DES	Henry Frawl	☐ Scien	ntific	STATE:	OCT NAT	TIONAL	260F	
	OWNER OF PROPERTY OWNER'S NAME: Henry Frawley II, STREET AND NUMBER: R. R. 2 CITY OR TOWN: Spearfish LOCATION OF LEGAL DES	Henry Frawl	☐ Scien	ntific	STATE:	OCT NAT	TIONAL	260F	
	OWNER OF PROPERTY OWNER'S NAME: Henry Frawley II, STREET AND NUMBER: R. R. 2 CITY OR TOWN: Spearfish LOCATION OF LEGAL DES COURTHOUSE, REGISTRY OF Lawrence County Co	Henry Frawl	☐ Scien	ntific	STATE:	OCT NAT	TIONAL	260F	
	OWNER OF PROPERTY OWNER'S NAME: Henry Frawley II, STREET AND NUMBER: R. R. 2 CITY OR TOWN: Spearfish LOCATION OF LEGAL DES COURTHOUSE, REGISTRY OF Lawrence County Co STREET AND NUMBER: Sherman Street	Henry Frawl	☐ Scien	ntific	STATE:	OCT NAT	TIONAL BISTER	260F	
	OWNER OF PROPERTY OWNER'S NAME: Henry Frawley II, STREET AND NUMBER: R. R. 2 CITY OR TOWN: Spearfish LOCATION OF LEGAL DES COURTHOUSE, REGISTRY OF Lawrence County Co STREET AND NUMBER: Sherman Street CITY OR TOWN:	Henry Frawl	☐ Scien	ntific	STATE: South	Dakota	TIONAL BISTER	DAG CODE	
	OWNER OF PROPERTY OWNER'S NAME: Henry Frawley II, STREET AND NUMBER: R. R. 2 CITY OR TOWN: Spearfish LOCATION OF LEGAL DES COURTHOUSE, REGISTRY OF Lawrence County Co STREET AND NUMBER: Sherman Street	Henry Frawl	☐ Scien	ntific	STATE: South	OCT NAT	TIONAL BISTER	960F 046	
5.	OWNER OF PROPERTY OWNER'S NAME: Henry Frawley II, STREET AND NUMBER: R. R. 2 CITY OR TOWN: Spearfish LOCATION OF LEGAL DES COURTHOUSE, REGISTRY OF Lawrence County Co STREET AND NUMBER: Sherman Street CITY OR TOWN:	Henry Frawl SCRIPTION DEEDS, ETC:	ey III	ntific	STATE: South	Dakota	TIONAL BISTER	DAG CODE	
5.	OWNER OF PROPERTY OWNER'S NAME: Henry Frawley II, STREET AND NUMBER: R. R. 2 CITY OR TOWN: Spearfish LOCATION OF LEGAL DES COURTHOUSE, REGISTRY OF Lawrence County Co STREET AND NUMBER: Sherman Street CITY OR TOWN: Deadwood REPRESENTATION IN EXIT	Henry Frawl GCRIPTION F DEEDS, ETC: DURTHOUSE	ey III	ntific	STATE: South	Dakota	TIONAL BISTER	DAG CODE	
5.	OWNER OF PROPERTY OWNER'S NAME: Henry Frawley II, STREET AND NUMBER: R. R. 2 CITY OR TOWN: Spearfish LOCATION OF LEGAL DES COURTHOUSE, REGISTRY OF Lawrence County Co STREET AND NUMBER: Sherman Street CITY OR TOWN: Deadwood REPRESENTATION IN EXIT	Henry Frawl SCRIPTION DEEDS, ETC. DURTHOUSE STING SURVEYS	ey III	ntific	STATE: South	Dakota Dakota	TIONAL	DAG CODE	
5.	OWNER OF PROPERTY OWNER'S NAME: Henry Frawley II, STREET AND NUMBER: R. R. 2 CITY OR TOWN: Spearfish LOCATION OF LEGAL DES COURTHOUSE, REGISTRY OF Lawrence County Co STREET AND NUMBER: Sherman Street CITY OR TOWN: Deadwood REPRESENTATION IN EXIT	Henry Frawl SCRIPTION DEEDS, ETC. DURTHOUSE STING SURVEYS DOI: Sites Sine, 1974	ey III	ntific	STATE: South	Dakota Dakota	TIONAL BISTER	DAG CODE	
5.	OWNER OF PROPERTY OWNER'S NAME: Henry Frawley II, STREET AND NUMBER: R. R. 2 CITY OR TOWN: Spearfish LOCATION OF LEGAL DES COURTHOUSE, REGISTRY OF Lawrence County Co STREET AND NUMBER: Sherman Street CITY OR TOWN: Deadwood REPRESENTATION IN EXIT TITLE OF SURVEY: South Dakota Histo DATE OF SURVEY: JUT DEPOSITORY FOR SURVEY:	Henry Frawl SCRIPTION DECEDS, ETC. DURTHOUSE STING SURVEYS DIE, 1974 RECORDS:	ey III	ntific	STATE: South	Dakota Dakota	TIONAL	DAG CODE	DEC.
5.	OWNER OF PROPERTY OWNER'S NAME: Henry Frawley II, STREET AND NUMBER: R. R. 2 CITY OR TOWN: Spearfish LOCATION OF LEGAL DES COURTHOUSE, REGISTRY OF Lawrence County Co STREET AND NUMBER: Sherman Street CITY OR TOWN: Deadwood REPRESENTATION IN EXIT	Henry Frawl SCRIPTION DECEDS, ETC. DURTHOUSE STING SURVEYS DIE, 1974 RECORDS:	ey III	ntific	STATE: South	Dakota Dakota	TIONAL	DAG CODE	DEC 3
5.	OWNER OF PROPERTY OWNER'S NAME: Henry Frawley II, STREET AND NUMBER: R. R. 2 CITY OR TOWN: Spearfish LOCATION OF LEGAL DES COURTHOUSE, REGISTRY OF Lawrence County Co STREET AND NUMBER: Sherman Street CITY OR TOWN: Deadwood REPRESENTATION IN EXIT TITLE OF SURVEY: South Dakota Histo DATE OF SURVEY: Historical Preserv	Henry Frawl SCRIPTION DECEDS, ETC. DURTHOUSE STING SURVEYS DIE, 1974 RECORDS:	ey III	ntific	STATE: South	Dakota Dakota	TIONAL	DAG CODE	DEC 3 1
5.	OWNER OF PROPERTY OWNER'S NAME: Henry Frawley II, STREET AND NUMBER: R. R. 2 CITY OR TOWN: Spearfish LOCATION OF LEGAL DES COURTHOUSE, REGISTRY OF Lawrence County Co STREET AND NUMBER: Sherman Street CITY OR TOWN: Deadwood REPRESENTATION IN EXIT TITLE OF SURVEY: South Dakota Histo DATE OF SURVEY: DEPOSITORY FOR SURVEY I HISTORICAL Preserve	Henry Frawl SCRIPTION DECEDS, ETC. DURTHOUSE STING SURVEYS DIE, 1974 RECORDS:	ey III	Federal	STATE: South STATE South	Dakota Dakota	TIONAL PISTER	DAG CODE	DEC 1 P DIC

. DESCRIPTION						
				(Check One)		
CONDITION	☐ Excellent	Good	☐ Fair	☐ Deteriorated	Ruins	☐ Unexposed
CONDITION	- C 00	(Check Or	1e)		(Che	eck One)
	X Alter	red	☐ Unaltered		☐ Moved	Original Site

DESCRIBE THE PRESENT AND ORIGINAL (If known) PHYSICAL APPEARANCE

The Frawley ranch is located in the Black Hills about seven miles north of Deadwood and seven miles east of Spearfish in Centennial Valley. Abundant winter and summer grasses create a fertile grazing area for this 4,750 acre livestock operation. The terrain is mostly flat except for Elkhorn Peak that rises 4,555 feet and dominates the skyline. Enhancing the natural setting is a profusion of hard woods, ponderosa pines, wildflowers and wildlife. Except for Interstate 90 and U.S. Highway 85, the tract of land remains much as it was hundreds of years ago.

With the arrival of the whiteman, this area consisted of several small homesteads which for various reasons were obtained by Henry J. Frawley I. By 1913, the ranch reached its present size and was divided into four sections: upper, middle, lower, and east ranches.

A portion of the upper section was the original homestead bought by Frawley in 1891. A fire in 1912 destroyed two adjacent courtyard barns except for the cutstone portions. These structures were rebuilt the following year and constitute two of the finest buildings of the ranch. The smaller of these two main barns is a two story cutstone building with tin covered gable roof of medium pitch. A cupola, hay hoist, and a gabled dormer are utilized along with flat and segmented surrounds. Three closely spaced doors and a large stable opening lead to the courtyard. The remaining three sides are a combination of red horizontal siding and cutstone with shed roofs and open livestock stalls. Other features include a snubbing post, tac room, large haylofts, horses' stalls, and carriage stalls.

The larger courtyard's main barn is a combination of horizontal siding and cutstone with the entire south wall of the latter. It has three open stalls with the main entrance offset to the left. Several cupolas are used on the tin covered gable roof. Livestock stalls, a small corral and several haylofts are utilized in the remaining two story gable complex.

The middle ranch's most significant building is the Anna and Marion Draper roadhouse built in 1888. Originally, this seventeen room house served as a hotel and eating establishment for travelers in the Black Hills. Since Henry Frawley bought the acreage in 1912, it has been used for several purposes. It is a two story Neo-colonial style with tar paper covering the original clapboard siding. Wood shingles cover a medium hip roof and a large front dormer. Two flat topped bay windows were built on the front and left side. The remaining openings are flat with lintel and slipsill surrounds with muntin. A small rear addition to the house has little effect upon the building, which is undergoing private restoration.

The lower ranch has two important structures: the grainery and a bunkhouse. The two level grainery is constructed of cutstone on the first story and red horizontal siding on the second. A tall grain grinding section sets on top of the tin-covered gable roof and all the apparatus for this type of building still exists. A one story bunk house constructed of striped pine logs with a double saddle notch and lime mortar chinking has undergone restoration. This building has a board and batten gable with a cutstone

Form 10-300 LEVEL UNITED STATES DEPARTMENT OF THE INTERIOR NATIONAL PARK SERVICE OCT 30 19 ATIONAL REGISTER OF HISTORIC PLACES INVENTORY - NOMINATION FORM

(Continuation Sheet)

STATE	
South Dakota	
COUNTY	
Lawrence	
FOR NPS USE ON	ILY
ENTRY NUMBER	DATE
0.1	1074

(Number all entries

DESCRIPTION -- Page 2

foundation and is in excellent condition.

The east, or James Anderson complex, consists of three significant buildings. A cutstone barn of the Danish type has an "L" floor plan and a jerkin head roof. The two story structure has a hay loft and a large front opening and flat surrounds for all the openings. Built into the side of the hill is a one story cutstone spring house. This low pitched gable roof structure is still in operation. Seeping into the main room is an underground spring that keeps the water level over a foot deep. Initially, this was used to keep dairy products fresh, but now is used in the watering system for the cattle.

Situated on the side of a hill is the hip cottage home which because of the slope appears to be one story from the front but is two from the rear. Wood shingles and a single stack chimney at the center of the cutstone house adorn the roof. Segmented windows and surrounds are utilized along with a similar arch and fan light above the main door. Offset to the left of the facade are three wood encased windows that extend slightly from the walls. This building and the other two are undergoing private restoration and along with their building materials and location create a picturesque setting.

Other sites of the ranch include:

Evidence of Sioux burial grounds at the top of Elkhorn Peak.

The Anderson-Thybo cemetery started in 1880 has several graves of early settlers who were members of the Anderson family.

Polo Canyon cabin was relocated here because of interstate construction. It is a one and one-half story structure built in 1884 of square cut logs with a four-by-four to which they are butted. The outside has been covered with horizontal siding for protection but the logs and lime mortar chinking are exposed in the interior. This structure has undergone private restoration.

The Centennial Valley schoolhouse is a one-story gable structure built in 1809 located at the middle ranch. The outside has been covered with tar paper but the interior is the same including desks, stoves, and the equipment used in a country school.

A two-story cutstone pump and separator room is also located on the middle ranch. Built in 1888, it served as the means to pump water into the Draper roadhouse from a hand-dug well and was also used in the dairy process.

Scattered around the ranch are the remains of seventeen homesteads. These sites consist of foundation, dugouts, dams, hand-dug wells and cultural debris and are a remembrance of a bygone era.

The artistic natural setting, Indian burial ground, homestead remains; and ranch buildings provide a unique picture of the life in western South Dakota.

Nature and man have combined to create visual impact upon the onlooker.

Form 10-3000 ECEIVE UNITED STATES DEPARTMENT OF THE INTERIOR NATIONAL PARK SERVICE OCT 3 0 1974 NATIONAL REGISTER OF HISTORIC PLACES NATIONAL INVENTORY - NOMINATION FORM REGISTER

STATE	
South Dakota	
COUNTY	
Lawrence	
FOR NPS USE ON	LY
ENTRY NUMBER	DATE
0.1	174
DEC 3 ±	19/4

(Continuation Sheet)

(Number all emerica) DESCRIPTION -- Page 3

PRINCIPLE SITES ON THE HISTORIC FRAWLEY RANCH:

- There are the remains of seventeen homesteads located throughout the ranch. These sites vary in what evidence remains of their existence. Sometimes a complete foundation exists; other times, it's a pile of rocks; and still other times, it shows an area of land that has been dug out. These sites are important for they are a testimony to the homesteaders of the nineteenth century.
- Frawley Blacksmith building is a one and one-half story structure with a gabled roof and covered with tar paper. It is important because it still has the blacksmith's equipment stored inside. It represents another era and another mode of transportation--the horse.
- The hand-dug well was left over from 1876. It is rock lined and the depth is about seventy-five feet. It was covered by a house in 1886. The water is still used in the Frawley ranch operation.
- 4. Henry Frawley's home was put together of two old homestead houses around 1886. It is an A-frame house that has been stuccoed but the interior has not changed. It is a good example of a ranch house.
- 5. Two courtyard barns are described in detail in the description.
- 6. Centennial Valley schoolhouse is described in the description.
- 7. The Anna and Marion Draper Spring Building is described in the description.
- The hand-dug well on the Draper Roadhouse is still operating and goes down over fifty feet. It is a rock lined well.
- 9. The Draper Roadhouse is described in detail in the description.
- Another hand-dug well is found on the Draper Roadhouse site; this was used to water the livestock.
- James Carrol home, 1896, is a two and one-half story house with a gabled roof. It has horizontal siding and a dormer, another good example of a rural home.
- 12. James Carrol-Henry Frawley Barn complex is described in the description.
- 13. James Carrol log bunkhouse is described in the description.
- 14. The James Anderson ranch complex is described in detail in the description.

Note the importance of all these sites is that they represent ranching life and homesteads around the turn of the century.

Form 10-300a (July 1969)

UNITED STATES DEPARTMENT OF THE INTERIOR NATIONAL PARK SERVICE

NATIONAL REGISTER OF HISTORIC PLACES INVENTORY - NOMINATION FORM

South Dakota	
Lawrence	
FOR NPS USE ON	ILY
ENTRY NUMBER	DATE
nec 31	1974

(Continuation Sheet)

(Number all entries)

DESCRIPTION -- Page 4

LEGAL DESCRIPTION OF THE HISTORIC FRAWLEY RANCH:

I.	Range	3	E	Township	6	N	

SE 1/4 of NE 1/4 Section 11 SE 1/4 of Section 11 S 1/2 of SW 1/4 Section 12 NW 1/4 of SW 1/4 Section 12

S 1/2 of SE 1/4 Section 12 NE 1/4 of SE 1/4 Section 12

All of Section 13

NE 1/4 of NW 1/4 Section 15 NE 1/4 of Section 15 SE 1/4 of Section 15 SE 1/4 of SW 1/4 Section 15

NE 1/4 of Section 22 S 1/2 of SE 1/4 Section 22

N 1/2 of NW 1/4 Section 23 N 1/2 of NE 1/4 Section 23 SE 1/4 of SE 1/4 Section 23

NW 1/4 of NW 1/4 Section 24 NE 1/4 of Section 24 SE 1/4 of Section 24

N 1/2 of NE 1/4 Section 25 SW 1/4 of NE 1/4 Section 25

NW 1/4 of NW 1/4 Section 26 SW 1/4 of NW 1/4 Section 26

NE 1/4 of NE 1/4 Section 26 SE 1/4 of NE 1/4 Section 26

SW 1/4 of Section 26 SE 1/4 of Section 26

E 1/2 of NE 1/4 Section 27 E 1/2 of SE Section 27

II. Range 4 E Township 6 N

SW 1/4 of NW 1/4 Section 7 SW 1/4 of NE 1/4 Section 7 SW 1/4 of Section 7 W 1/2 of SE 1/4 Section 7

All of Section 18

SW 1/4 of Section 19 NW 1/4 of Section 19

NE 1/4 of NW 1/4 Section 30



SIGNIFICANCE			
PERIOD (Check One or More as .	Appropriate)		
XX Pre-Columbian	☐ 16th Century	☐ 18th Century	X 20th Century
☐ 15th Century	☐ 17th Century	X 19th Century	
SPECIFIC DATE(S) (If Applicable	le and Known) 1876-	1913	
AREAS OF SIGNIFICANCE (Che	ck One or More as Appropri	ate)	
Abor iginal	Education	☐ Political	Urban Planning
X Prehistoric	☐ Engineering	Religion/Phi-	Other (Specify)
X Historic	☐ Industry	losophy	
☐ Agriculture	☐ Invention	☐ Science	
☐ Architecture	☐ Landscape	☐ Sculpture	
☐ Art	Architecture	Social/Human-	
☐ Commerce	☐ Literature	Itarian	
☐ Communications	☐ Military	☐ Theater	
☐ Conservation	☐ Music	X Transportation	

STATEMENT OF SIGNIFICANCE

The Frawley Ranch is one of the largest and best run cattle ranches in western South Dakota. It is also a living illustration of the failure of the 160 acre homestead concept on land ill-suited for farming. The growth of the Frawley Ranch to its present 4,750 acres was made possible by the acquisition of unsuccessful homesteads, and the application of suitable uses to the natural and economic environment.

Among those who prospered in the Black Hills was Henry J. Frawley. He represented not the itinerant prospector, but the professional class of men who came to provide services and to gain wealth. Frawley migrated from Eau Claire, Wisconsin, to Deadwood in 1877 with a law degree from the University of Wisconsin. He soon became successful by representing such clients as the Burlington, Chicago, and Quincy railroad, the American National Bank, and several mining companies. In 1890, he married Christiana Anderson (1870-1942), daughter of James Anderson, a prominent dairy man and state legislator. About this time, Frawley obtained a tract of land in the Centennial Valley which formed the beginning of his vast ranch.

The valley was named for the Centennial Party who were the original group of settlers to this region in 1876. The area's native grasses were excellent for livestock grazing but unfortunately the soil and rain were unsuited for farming 160 acre plots. Gradually, then, homesteaders sold out or failed to meet mortgages and Henry Frawley bought their lands. With the death of Christina Anderson Frawley's mother, he acquired a large tract of good grazing land. By 1913, the ranch reached its present size and Frawley became the largest real estate owner in Lawrence County.

When Henry Frawley Sr. died in 1926, the responsibility of running the ranch became that of his wife and his two sons, Henry J. II, and William who died in 1933. With the marriage of Henry to Anne Hanna in 1935, the management of the ranch was theirs. Henry II was a graduate of Notre Dame preparatory school and college where he received his bachelor degree in philosophy. Anna came from a prominent family in Rochester, New York, and attended college in San Rafel, California, where she prepared for social work and teaching. They kept the ranch operating during the depression and severe drought years.

The only child, Henry J. Frawley III took over the management of the ranch in 1962. Like his father, he also attended Notre Dame where he studied business and drama. "Hank" Frawley completed his Masters work in

tional Historic Preservation Act of 1966 (Public Law 89-665), I hereby nominate this property for inclusion in the National Register and certify that it has been evaluated according to the c-iteria and procedures set forth by the National Park Service. The recommended level of significance of this nomination is:

National

Local

Name

James E. Gillihan, State Historic Preservation Officer

Date 10-10-74

I hereby certify that this property is included in the National Register.

Director, Office of Archeology and Historic Preservation

DEC 3 1 1974

ATTEST

Keeper of The National Register DEC 3 1 1974 Date

GPO 931-894

Form 10:3006 110 (July 1969) 110

UNITED STATES DEPARTMENT OF THE INTERIOR NATIONAL PARK SERVICE

NATIONAL REGISTER OF HISTORIC PLACES INVENTORY - NOMINATION FORM

OCT 3 0 1974

NATIONAL OF THE PARTY

(Continuation Sheet)

South Dakota	
COUNTY	
La wrence	
FOR NPS USE ON	LY
ENTRY NUMBER	DATE
114	-4

SIGNIFICANCE--Page 2

drama at Yale but forsook an acting career for a rancher's life. Frawley applies modern business principles to raising livestock, so the ranch continues to prosper. With this management process, he has attempted to have the land reach its full potential at the same time he has striven to preserve the cultural and natural resources of the property. Many of the original buildings have been maintained or restored, and the natural beauty of the region defended against polluters.

Before any whiteman came, this area was a holy place and hunting grounds for Sioux Indians. Scattered remains of aboriginal habitation exist in the form of arrowheads, various flints, and burial grounds. Indentations and rock bases of Sioux burial scaffolds atop Elkhorn Peak bear witness to the presence of an important ceremonial place and provide one of the awesome sites in South Dakota.

Agriculture in the Centennial Valley began with the arrival of homesteaders in the 1880s. Seventeen visible sites consisting of dugouts, cutstone foundations, dams, hand-dug wells, and cultural debris testify to the earnest but futile attempts at farming. Gradually, the disenchanted sold their lands to Frawley who put it to a different use--a large livestock ranch. Frawley's operation grew to an excess of 5000 acres by 1900 and became the largest ranch in Lawrence County. The size necessitated dividing the spread into four sections and the employment of a number of hired hands. The advent of mechanization and shortage of labor led to changes that resulted in the present modern operation. By making sympathetic use of the land and adjusting to economic realities, the Frawley's have established a tradition of success where others failed.

The Frawley Ranch was significant in other ways. It was located along early routes for several stagecoach and freight companies. The Centennial Park and Hotel, a major stage stop for Black Hills traffic destroyed by fire in 1883, stood on the site of the present Frawley home. Only the hand-dug well remains to signify the hotel's existence.

Anna and Marion Draper replaced the hotel with one of their own to the north of the original. Their seventeen room structure is one of the few of its type still standing.

Another significant sight on the ranch is the Centennial Valley School house, 1895. This structure provided education for two or three generations of local school children. Its original desks, blackboard, and stove exist in good condition, even though the school closed in 1936.

Many of the sites on the ranch are important for architectural reasons. Among these are two well-preserved courtyard barns of cutstone and horizontal siding that are unique styles in the United States. The Draper roadhouse is important because of its original purpose and is more ornate and larger than

Form 10-300a (July 1969)

UNITED STATES DEPARTMENT OF THE INTERIOR NATIONAL PARK SERVICE

NATIONAL REGISTER OF HISTORIC PLACES INVENTORY - NOMINATION FORM

TATE	
South Dakota	
OUNTY	
Lawrence	
FOR NPS USE ONL	Y
ENTRY NUMBER	DATE
DED 3 1 1974	

(Continuation Sheet)

(Number all entries)

SIGNIFICANCE -- Page 3

most rural houses. The three main structures on the Anderson ranch show a continuity in materials: cutstone and excellent examples of rural architecture. Two types of log cabins--round log and square log--relate how homes of this type were built. All these sites show the type of architecture used on ranches and homesteads in the late nineteenth century.

The ranch encompasses visually and historically the procession of western rural life from the American Indian through homesteaders to the large ranch. The site is also a testimony to the success of one family where many others had failed.

¹Eric Arthur and Dudley Witney, THE BARN: A VANISHING LANDMARK (New York Graphic Society LTD.; Greenwich, Connecticut, 1972), p. 62.



Form 10 300 d (July 1949)

NATIONAL

UNITED STATES DEPARTMENT OF THE INTERIOR NATIONAL PARK SERVICE

NATIONAL REGISTER OF HISTORIC PLACES INVENTORY - NOMINATION FORM

(Continuation Sheet)

STATE	
South Dakota	
COUNTY	
Lawrence	
FOR NPS USE ONL	Υ
ENTRY NUMBER	DATE
Bro 3 1 197	M.

(Number all entries)

HAND DRAWN MAP CODING--Page 1

FRAWLEY HISTORIC RANCH LEGEND---code for hand-drawn map

- Nelson and William E. Bushnell homestead remains, 1884.
- 2. Machine shed, 1973.
- 3. Frawley Blacksmith building, early 1890s.
- 4. Cake shed and three garages from Bushnell homestead, 1884-1890.
- 5. Well house and hand-dug well, 1877-1886.
- 6. Henry Frawley home, 1886.
- 7. Two courtyard barns, 1895-1912.
- 8. Preacher James Williams' dugout remains and hand-dug well, 1887.
- 9. Centennial Valley schoolhouse, late 1890s.
- 10. Anna and Marion Draper dugout remains and hand-dug well, 1887.
- 11. Thomas B. Hammond homestead remains, 1885.
- 12. Open livestock barns, 1967.
- 13. Anna and Marion Draper spring and separator building, 1888.
- Anna and Marion Draper roadhouse or stagestop, 1888.
- 15. Roadhouse's hand-dug well, 1887.
- 16. Livestock hand-dug well, 1887.
- 17. Edwin Thurlow dugout, homestead remains, and hand-dug well; 1881.
- Woolsey Burton homestead remains and Second Centennial Valley Post Office remains, 1890.
- 19. Williams Grants homestead barn, 1896.
- James Carrol and Henry Frawley Barn complex: grainery, tac room, horse barn, and shed; 1907, additions 1968.
- 21. James Carrol home, 1896.
- 22. James Carroll log bunk house, 1888.

Form 10-300a (July 1969)

UNITED STATES DEPARTMENT OF THE INTERIOR NATIONAL PARK SERVICE

NATIONAL REGISTER OF HISTORIC PLACES INVENTORY - NOMINATION FORM


STATE
South Dakota
COUNTY
Lawrence
FOR NPS USE ONLY
ENTRY NUMBER DATE
DEC 3 1 1974

(Continuation Sheet)

(Number all entries)

HAND DRAWN MAP CODING--Page 2

- 23. Frances and James Monnaghan dugout remains, 1888.
- 24. Michael Driscoll's red corrals, 1890s.
- 25. Michael Driscoll dugout and hand-dug well, 1888.
- 26. Swan Hollstein dugout remains, 1884.
- 27. Enus Lane homestead and dugout remains, 1886.
- 28. Thomas Jones' dugout remains, 1889.
- 29. James Anderson cutstone barn, 1888.
- 30. James Anderson bunkhouse, 1888.
- 31. James Anderson cutstone spring house, 1888.
- 32. James Anderson cutstone home from 1888.
- 33. John Mahoney dugout remains, 1889.
- Anderson-Thybo cemetery, 1880.
- 35. Amos Goodwin dugout, 1890.
- 36. Martin Wagner dugout remains, 1901.
- 37. George and David Maxwell dugout remains, 1883.
- 38. John Lewis dugout remains and hand-dug well, 1891.
- 39. Catherine Hall dugout remains, 1899.
- 40. Elkhorn peak and Indian burial site.
- 41. Woolsey Burton horse corrals in Polo Creek Canyon.
- 42. Polo Creek Canyon Cabin, William Grant's Homestead; 1884.



S

UNITED STATES DEPARTMENT OF THE INTERIOR NATIONAL PARK SERVICE

PROPERTY PHOTOGRAPH FORM

(Type all entries - attach to or enclose with photograph)

STATE	
South Dakota	
COUNTY	
Lawrence	
FOR NPS USE ON	LY
ENTRY NUMBER	DATE
91	1974
DEC III	

				31	3/9
I. NAME				Dra	
соммог	Frawley Historic Ranch			100	***************************************
AND/OF	HISTORIC:			10 14	
2. LOCATI	ON		-		
The state of the s	ntennial Valley, R. R. 2			OCT 3 0 1974	122
Tarana and a second	r town: pearfish		\	NATIONAL REGISTS	9
STATE:	outh Dakota	046	Lawrence	The said	081
3. РНОТО	PHOTO REFERENCE				
РНОТО	CREDIT: Scott Gerloff, Cons	sultant			
DATE O	ғрното: June, 1974				
Hi	ve filed at: storical Preservation Cente	er. USD Al	umni House.	Vermillion, SD	57069
4 IDENTI					
DESCR	IBE VIEW, DIRECTION, ETC.				
En	trance to large courtvard				

#10410

Facing west



UNITED STATES DEPARTMENT OF THE INTERIOR NATIONAL PARK SERVICE

NATIONAL REGISTER OF HISTORIC PLACES PROPERTY PHOTOGRAPH FORM

STATE South Dakota COUNTY Lawrence FOR NPS USE ONLY

	(Type all entries - attach to or enclose	e with pho	otograph)	ENTRY N	UMBER 7/4	DATE
1. NAM	E			DEU	137	
	MON: Frawley Historic Ranch	***************************************			120	
ANE	OF HISTORIC:			(A	1	
2. LOC	ATION			TEEP.	VER SEV	
STR	Centennial Valley, R. R. 2			OCT 3	0 1974	
CIT	y on town: Spearfish			NATIO REGIS	NAL S	
STA	South Dakota	046	Lawren	2	12	081
3. PHO	TO REFERENCE .					
РНО	TO CREDIT: Scott Gerloff, Consul	tant	and the second second			
DAT	E оf рното: June, 1974					
	Historical Preservation Cente	r. USD	Alumni Hou	se, Vermi	llion, SD	5706
\$5000000000000000000000000000000000000	SCRIBE VIEW, DIRECTION, ETC.				****	
10	Two courtyard barns Frontal view Facing northwest					



S

UNITED STATES DEPARTMENT OF THE INTERIOR NATIONAL PARK SERVICE

PROPERTY PHOTOGRAPH FORM

(Type all entries - attach to or enclose with photograph)

STATE
South Dakota
COUNTY
Lawrence
FOR NPS USE ONLY
ENTRY NUMBER DATE

I. NAME		<u> </u>	
COMMON: Frawley Historic	Ranch	(8)	
AND/OR HISTORIC:		Who was AM	
2. LOCATION		· PLANTING	
STREET AND NUMBER:		DOT O	1
Centennial Valley, R.	R. 2	OCT 3 0 1974	5
CITY OR TOWN:		NATIONAL	1
Spearfish		REGISTER C	
STATE:	CODE		C
South Dakota	046	Lawrence	0
3. PHOTO REFERENCE			
PHOTO CREDIT: Scott Gerloff	. Consultant		
DATE OF PHOTO: June, 197			
NEGATIVE FILED AT:			
Historical Proservation	n Center IISD	Alumni House, Vermillion, SD	570
4. IDENTIFICATION	II CEILCEL & COD	Aromari House, Verminition, Su	<i>37</i> U
DESCRIBE VIEW, DIRECTION, ETC.			

#3410

James Anderson complex Facing southeast



S

UNITED STATES DEPARTMENT OF THE INTERIOR NATIONAL PARK SERVICE

NATIONAL REGISTER OF HISTORIC PLACES PROPERTY PHOTOGRAPH FORM

(Type all entries - attach to or enclose with photograph)

Frontal and south side

Facing northwest

TATE	
South Dakota	
COUNTY	
Lawrence	
FOR NPS USE ON	LY
ENTRY NUMBER	DATE
DEC 3 1 1979	1

COMMON: Frawley Historic	Ranch
AND/OR HISTORIC:	AN Pros
2. LOCATION	
STREET AND NUMBER:	007 9
Centennial Valley, R.	R. 2
CITY OR TOWN:	TATIA.
Spearfish	REGISTES
STATE:	CODE COUNTY:
South Dakota	046 Lawrence 0
3. PHOTO REFERENCE	
PHOTO CREDIT: Scott Gerloff	f, Consultant
DATE OF PHOTO: June, 1974	
NEGATIVE FILED AT:	
	on Center, USD Alumni House, Vermillion, SD 570
	on Center, USD Alumni House, Vermillion, SD 570
Historical Preservation	




UNITED STATES DEPARTMENT OF THE INTERIOR NATIONAL PARK SERVICE

NATIONAL REGISTER OF HISTORIC PLACES PROPERTY PHOTOGRAPH FORM

STATE	
South Dakota	
COUNTY	
Lawrence	
FOR NPS USE ON	LY
ENTRY NUMBER	DATE
pro 3 1 1974	

	COMMON: Frawley Historic Ranch			- WILLIAM / //	Van.
	AND/OR HISTORIC:			0.2	32
2.	LOCATION			HUENT	7.14
	Centennial Valley, R. R. 2		18	OCT 3 0 1974	
	Spearfish		1	REGISTE	H
	South Dakota	046	Lawrence	E1	081
3.	PHOTO REFERENCE	-			1901
	PHOTO CREDIT: Scott Gerloff, Consultant				
	DATE OF PHOTO: June, 1974				
	Historical Preservation Center, l	JSD A	lumni House	. Vermillion.	SD 570
	The second secon				

Facing east




Facing northwest

UNITED STATES DEPARTMENT OF THE INTERIOR NATIONAL PARK SERVICE

NATIONAL REGISTER OF HISTORIC PLACES PROPERTY PHOTOGRAPH FORM

Υ
DATE

COMMON: Frawley Historic	Panch			/3		
AND/OR HISTORIC:	Marien	_		1	Denniurn	100
2. LOCATION					THEBEIVEU	
Cen tennial Valley, R.	R. 2				UU1 3 0 197	4
Spearfish				F	REGISTER	5
South Dakota	-	146	Lawrenc	e	FITTE	2/10
PHOTO REFERENCE						
PHOTO CREDIT: Scott Gerl	off, Consultar	nt				
DATE OF PHOTO: June, 1	974					
Historical Preservation 4. IDENTIFICATION	n Center, USD	Alu	mni House,	Vermi	llion, SD	5706
DESCRIBE VIEW, DIRECTION, ET						



S

UNITED STATES DEPARTMENT OF THE INTERIOR NATIONAL PARK SERVICE

PROPERTY PHOTOGRAPH FORM

STATE
South Dakota
COUNTY
Lawrence
FOR NPS USE ONLY
ENTRY NUMBER
DATE

(Type all entries - attach to or enclose with photograph)

A	ND/OR HISTORIC:				NCM	1.00
2. L(DCATION			1	MEDEINER	1000
s	Centennial Valley, R. R. 2			[5]	OCT 3 0 1974	123
	Spearfish			10	REGISTE	E.
	South Dakota	046	Lawrence	X	ETTETT (1)	08
3. PH	HOTO REFERENCE					
P	HOTO CREDIT: Scott Gerloff, Consultan	t				
D	ATE OF PHOTO: June, 1974					
	Historical Preservation Center, USD	A1un	nni House, V	ermil	1ion, SD 57	7069
	ENTIFICATION DESCRIBE VIEW, DIRECTION, ETC.					



UNITED STATES DEPARTMENT OF THE INTERIOR NATIONAL PARK SERVICE

PROPERTY PHOTOGRAPH FORM

STATE
South Dakota
COUNTY
Lawrence
FOR NPS USE ONLY
ENTRY NUMBER
DATE

	(Type all entries - attach to or enclose with	nhotodes	140	ENTRY NUMBE	R	DATE
	(Type art chirles - attach to or chiclose with	photogra	pily	nec 3 1 19	374	
1.	NAME			<i>yeo</i> .		
	COMMON: Frawley Historic Ranch				BUIL	
	AND/OR HISTORIC:	444		Dear	en V	2
2.	LOCATION			, NELLI	YEU	
	STREET AND NUMBER:			DOT 0	0 1074	155
	Centennial Valley, R. R. 2			OCT 3	U 13/4	5
	CITY OR TOWN:			NATIO	NAL	1-1
	Spearfish			REGIS	TE.	5/
	STATE: CO	DE COUN	TY:	107	-30	CODE
	South Dakota	46	Lawrence	X BITTI	0110	081
3.	PHOTO REFERENCE					
	PHOTO CREDIT: Scott Gerloff, Consultant			1		
	DATE OF PHOTO: June, 1974					
	NEGATIVE FILED AT:			Add the second		32333
	Historical Preservation Center, USD	Alum	ni House	, Vermillio	n, SD	57069
4.	IDENTIFICATION			-		
	DESCRIBE VIEW, DIRECTION, ETC.					
)	James Anderson Home Frontal and South side Facing northwest					

#8410



UNITED STATES DEPARTMENT OF THE INTERIOR NATIONAL PARK SERVICE


NATIONAL REGISTER OF HISTORIC PLACES PROPERTY PHOTOGRAPH FORM

(Type all entries - attach to or anclose with shotograph)

STATE South Dakota COUNTY Lawrence FOR NPS USE ONLY ENTRY NUMBER DATE

(Type an entres - attach to of	cherose with photo	graphy	DEC 3 1 1974	
1. NAME			OF CO.	
COMMON: Frawley Historic Rand	ch		100 A 400	λ
AND/OR HISTORIC:			MY RECEIVED	131
2. LOCATION			Do-	
Centennial Valley, R. R. 2	2	(4)	001 3 0 1974 NATIO	12
Spearfish			REGISTE:	6
South Dakota	046	Lawrence	TIETTE STEET	08
3. PHOTO REFERENCE	•			
PHOTO CREDIT: Scott Gerloff, Co	onsultant			
DATE OF PHOTO: June, 1974				
Historical Preservation Co	enter, USD Alu	mni House, V	ermillion, SD	57069
4. IDENTIFICATION				
DESCRIBE VIEW, DIRECTION, ETC.				*****************
Edward Thurlow homestead	remains			

(Note the old 1872 stove)



UNITED STATES DEPARTMENT OF THE INTERIOR NATIONAL PARK SERVICE

NATIONAL REGISTER OF HISTORIC PLACES

PROPERTY PHOTOGRAPH FORM

(Type all entries - attach to or enclose with photograph)

STATE South Dakota COUNTY Lawrence FOR NPS USE ONLY ENTRY NUMBER

1. NAME		DEC .	
COMMON: Frawley Historic Ranch		/20 A 30	
AND/OR HISTORIC:		RECEIVED	2
2. LOCATION		30 Section	
Centennial Valley, R. R. 2		OCT 3 0 1974	12
Spearfish		REGISTER	5/
South Dakota		Lawrence	08
3. PHOTO REFERENCE		-	
PHOTO CREDIT: Scott Gerloff, Cons	sultant		
DATE OF PHOTO: June, 1974			
NEGATIVE FILED AT:			
Historical Preservation Cent	ter. USD Alum	mi House, Vermillion, SD	5706
4. IDENTIFICATION			
DESCRIBE VIEW, DIRECTION, ETC.			
Interior of large courtyard	barn		



Facing northwest

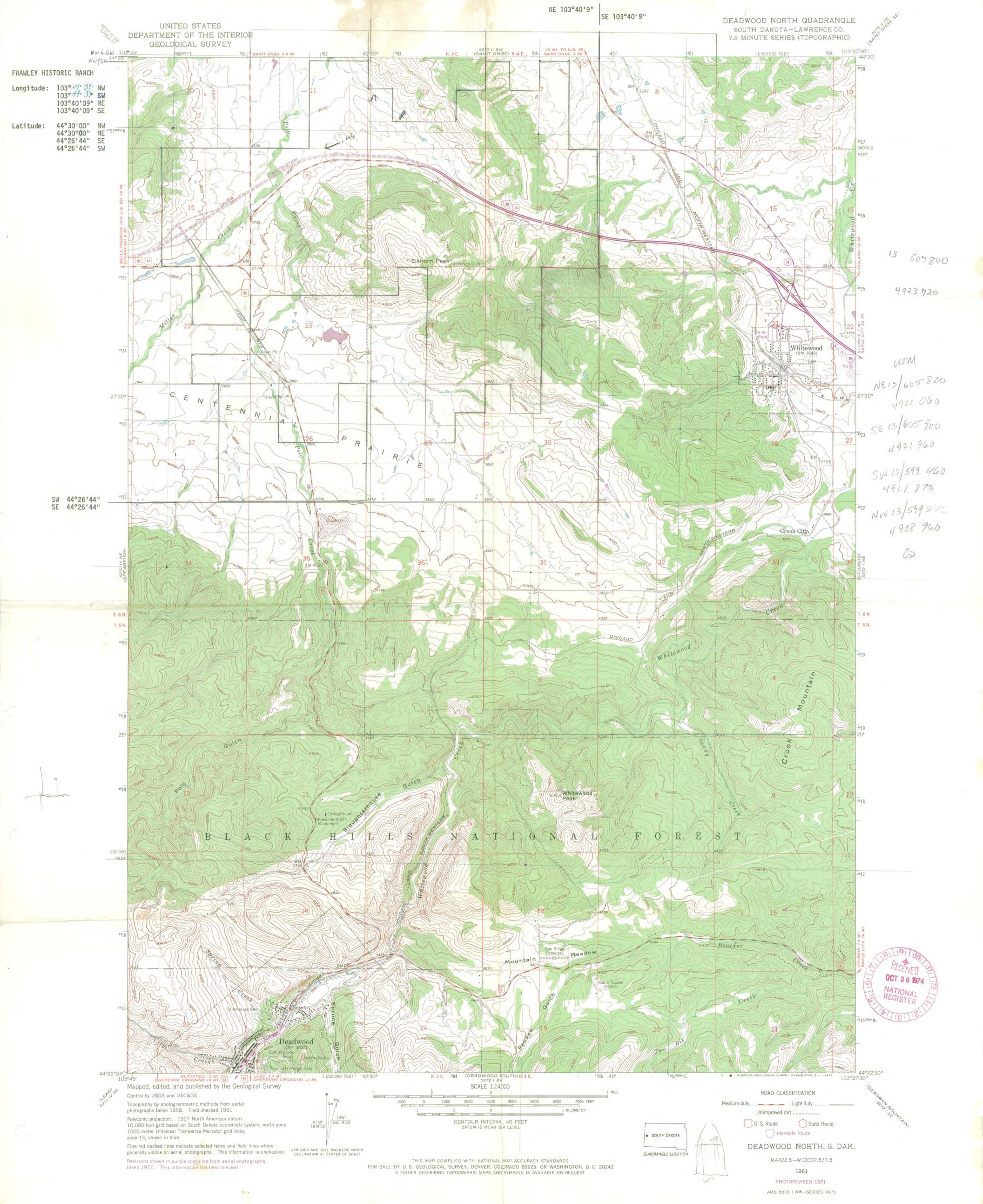
Form No. 10-301 Rev. 7-72

UNITED STATES DEPARTMENT OF THE INTERIOR NATIONAL PARK SERVICE

NATIONAL REGISTER OF HISTORIC PLACES PROPERTY MAP FORM

STATE	
South Dakota	
COUNTY	
Lawrence	
FOR NPS USE ON	_Y
ENTRYONUMBER	DATE
DEC	

(Type all entries - attach to or enclose with map)		DEC	
1. NAME			
COMMON: Frawley Historic Rand	ch		
AND/OR HISTORIC:			
2. LOCATION			
STREET AND NUMBER:			
Centennial Valley, R.	R. 2		
CITY OR TOWN:			
Spearfish			
STATE:	CODE COUN	TY:	COD
South Dakota	046 Law	rence	08
3. MAP REFERENCE			
SOURCE:			
USGS - Deadwood, North		1.9110	
SCALE: 1:24.000		(8)	
DATE: Revised 1971		Promien	121
4. REQUIREMENTS		NECEIVED	K
TO BE INCLUDED ON ALL MAPS		0013019	12
1. Property broundaries where required	-	-	F
2. North arrow.		NATIONAL	
3. Latitude and longitude reference.		REGISTER	27
- 42 - 430 (124 200 200 200 200 200 200 200 200 200 2		/rc/	4



Form No. 10-301 Rev. 7-72

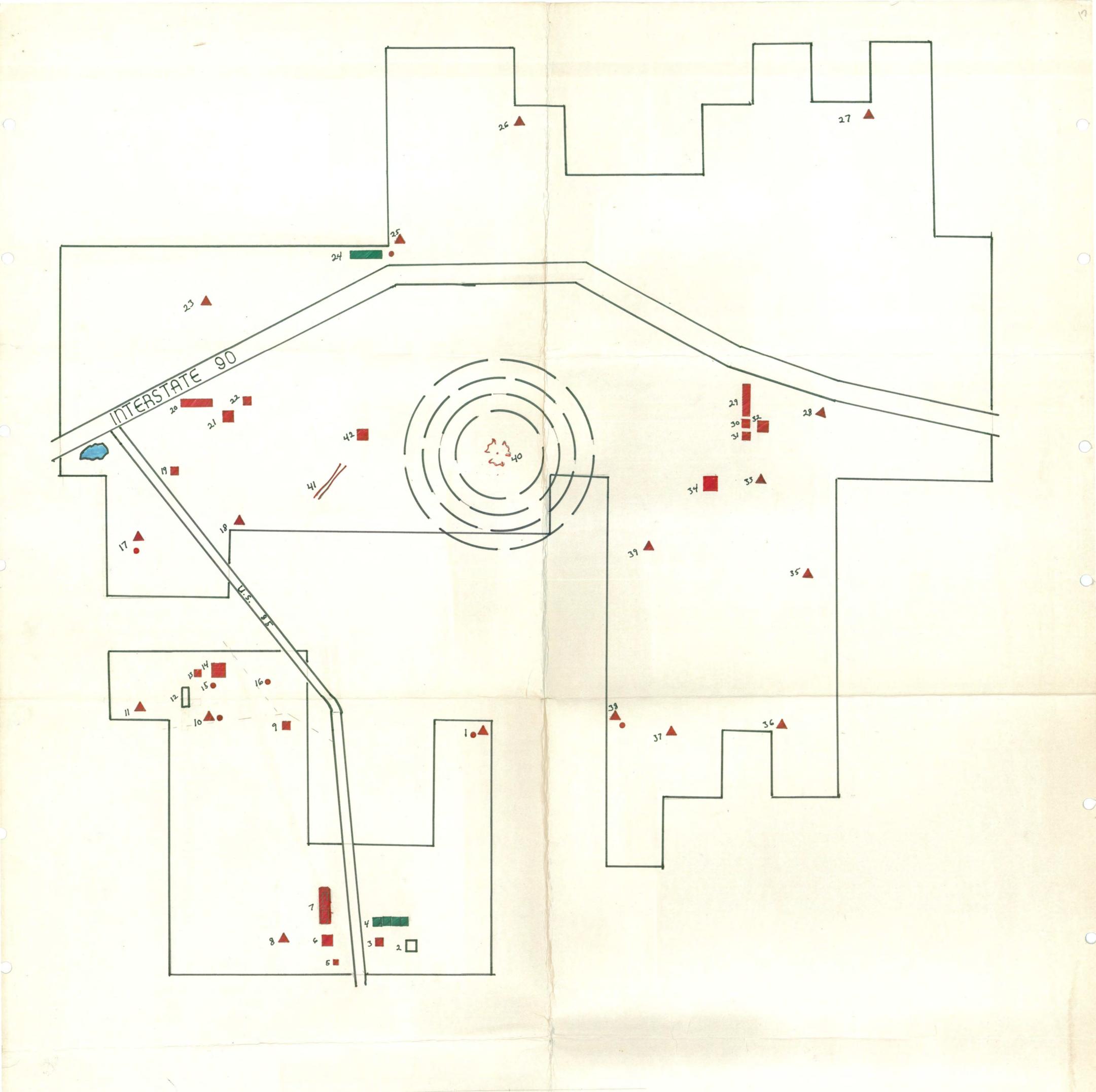
ш

UNITED STATES DEPARTMENT OF THE INTERIOR NATIONAL PARK SERVICE

NATIONAL REGISTER OF HISTORIC PLACES PROPERTY MAP FORM

South Dakota	
COUNTY	
Lawrence	
FOR NPS USE ON	LY
ENTRY NUMBER	DATE
***	91 1914

(Type all entries - attach to or enclose with map)		man) ENTE	TY NUMBER DATE
			1 7 1
1. NAME			UEC
COMMON: Frawley Historic Ranch			
AND/OR HISTORIC:			
2. LOCATION		4	
Centennial Valley, R. R.	2		
Spearfish			
STATE:	CODE	COUNTY:	CODE
South Dakota	046	Lawrence	081
3. MAP REFERENCE			
Hand-drawn by Scott Gerloff, C	onsultant	(81)	191/110
SCALE: 2:24,000		A P	100
DATE: July, 1974		/S/ 11	CEIVED S
4. REQUIREMENTS		- 000	. [-]
TO BE INCLUDED ON ALL MAPS		9 401	30102
1. Property broundaries where required.		NAT	IONAL -
2. North arrow.		INC REG	ISTER -
Latitude and longitude reference.			
		TAT	101112



FRAWLEY

HISTORIC RANCH

- EXCEPTIONAL PERIOD
- GOOD PERIOD
- □ I3LENDING
- A HOMESTEAD REMAINS
- HAND-DUG WELLS



National Register of Historic Places

Note to the record

Additional Documentation: 2015







12 May 2015

Keeper of the National Register National Register of Historic Places National Parks Service 1201 Eye St NW 8th Floor (MS 2280)

Washington DC 20005

RECEIVED 2280

MAY 2 2 2015

Nat. Register of Historic Places National Park Service

Dear Keeper of the National Register:

The SD SHPO requests a technical correction to the *Frawley Historic Ranch* nomination (NRRef#74001893) (NHL5/05/77).

On page "Description – Page 4" there is the legal description of the Historic Frawley Ranch. Judging from the nomination text, USGS boundary map, and nomination sketch map, it appears that Section 14 was inadvertently left out of the ranch's legal description. The SHPO requests that a technical correction be made to add Section 14 to the legal description.

Enclosed is a copy of the National Register nomination.

Sincerely,

Chris B. Nelson

Historic Preservation Specialist

UNITED STATES DEPARTMENT OF THE INTERIOR NATIONAL PARK SERVICE

NATIONAL REGISTER OF HISTORIC PLACES EVALUATION/RETURN SHEET

REQUESTED ACTION: ADDITIONAL DOCUMENTATION
PROPERTY Frawley Historic Ranch NAME:
MULTIPLE NAME:
STATE & COUNTY: SOUTH DAKOTA, Lawrence
DATE RECEIVED: 5/22/15 DATE OF PENDING LIST: DATE OF 16TH DAY: DATE OF 45TH DAY: 7/07/15 DATE OF WEEKLY LIST:
REFERENCE NUMBER: 74001893
NOMINATOR: OTHER
REASONS FOR REVIEW:
APPEAL: N DATA PROBLEM: N LANDSCAPE: N LESS THAN 50 YEARS: N OTHER: N PDIL: N PERIOD: N PROGRAM UNAPPROVED: N REQUEST: N SAMPLE: N SLR DRAFT: N NATIONAL: N
COMMENT WAIVER: N
ABSTRACT/SUMMARY COMMENTS:
Additional Documentation Approved

RECOM. / CRIPERIA LE CANAL DISCIPLINE MUSTERS
TELEPHONE DATE 7 7.15

DOCUMENTATION see attached comments Y/N see attached SLR Y/N

If a nomination is returned to the nominating authority, the nomination is no longer under consideration by the NPS.

National Register of Historic Places Memo to File

Correspondence

The Correspondence consists of communications from (and possibly to) the nominating authority, notes from the staff of the National Register of Historic Places, and/or other material the National Register of Historic Places received associated with the property.

Correspondence may also include information from other sources, drafts of the nomination, letters of support or objection, memorandums, and ephemera which document the efforts to recognize the property.

ENTRIES IN THE NATIONAL REGISTER

STATE SOUTH DAKOTA

Date Entered DEC 3 1 1974

Name

Location

Frawley Historic Ranch

Spearfish Lawrence County

Lead Historic District

Lead

Lawrence County

Also Notified

Hon. George McGovern

Hon. James G. Abourezk

Hon. James Abdnor

State Historic Preservation Officer

Dr. James E. Gillihan

Cultural Preservation Director

Department of Education and Cultural

Affairs

Office of Cultural Preservation

State Capitol

Pierre, South Dakota 57501

Regional Director, Rocky Mountain
Region

MMott/cha

1-3-75

PROPERTY trawley Historic Kanch STATE S. D.	
WORKING NUMBER 10. 30. 74. 1837	
TECH REVIEW PHOTOS // MAPS /	Lawrence
CONTROL REVIEW Design March	cm 11.15. OK 74
HISTORIAN	12/18/74
ARCHITECTURAL HISTORIAN impact of figures? why boundaries drown leastly thanklo? why boundaries drown in authoria. Two distinct was could not buy land self-	Hocephales LFBOURH 11-20-74
ARCHEOLOGIST	
REVIEW UNIT CHIEF	Acizos Cole 12/19/74
BRANCH CHIEF	
KEEPER	Quelle 100 101
National Register Write-up 1/08/75 Send-back	

Frauley Historic Rench (Resource Name) Lawrence (County)	* 7400/893 (Reference Number[s]) South Daltots (State)	June 123 11986 (Date form completed) Mike White (Completed by)
STATUS: 1. MISSING 2. REMOVED/ 3. NHL 4. TR 5. MRA DEMOLISHED 5. MRA		8. DOE 9. RESTRICTE OWNER OBJECTION
EXPLANATION: 1. Missing Status: Entire Folder (); Nomination (); Map(s) (); Photos Available on: Microfiche (); Optical Disk ()	()	
2. (Cause for removal)		(Date Removed)
3. (NHL Name, if different than NRHP Name) 4.		May / S //977 (Date Designated)
(If multi-state/county TR, state/county where filed and location) (TR or MRA Name)		
5. (If multi-state/county MRA, state/county where filed and location)		
6. (Location of oversize file) 7.		
(Current source of partial documentation)		(Target Date)
COMMENTS: (Where found, or source of replacement)		(Date Found/Replaced)
NATIONAL PARK SERVICE National Register of Historic F	Places	WASO 21