UNITED STATES DEPARTMENT OF THE INTERIOR NATIONAL PARK SERVICE

#### NATIONAL REGISTER OF HISTORIC PLACES INIVENITODV NIOMINIA TIONI PODM

PHO	6	25	5 3	9	3
FOR NIDO LIC	<b>*****</b>	77.7WW			***********

RECEIVED

APR 1 8 1979

/ 29

NVENTORT NOMINATION	r Okivi <u>Dans</u>	ENIEREU	
SEE INSTRUCTIONS IN <i>HOW T</i> TYPE ALL ENTRIES	O COMPLETE NATIONA COMPLETE APPLICABL		1S
NAME			
HISTORIC			
Arnold-Wooldridge Hous	e;(Prospect Hill)		
AND/OR COMMON			
LOCATION 5 of V	ersalles		
STREET & NUMBER Off McCowans Ferry Ro			
CITY, TOWN		NOT FOR PUBLICATIO  CONGRESSIONAL DIS	
· ·	VICINITY OF	6	THIO!
STATE Kentucky	CODE 021	COUNTY Woodford	CODE 239
CLASSIFICATION	021	Woodford	200
GLASSIFICATION			
CATEGORY OWNERSHIP	STATUS	PRE	SENT USE
DISTRICTPUBLIC	OCCUPIED	AGRICULTURE	MUSEUM
XBUILDING(S) XPRIVATE	X_UNOCCUPIED	COMMERCIAL	PARK
STRUCTUREBOTH	WORK IN PROGRESS	EDUCATIONAL	XPRIVATE RESIDEN
SITE PUBLIC ACQUISITION	ACCESSIBLE	ENTERTAINMEN	
OBJECTIN PROCESS	YES: RESTRICTED	GOVERNMENT	SCIENTIFIC
BEING CONSIDERED	YES: UNRESTRICTED	INDUSTRIAL	_TRANSPORTATION
	NO	MILITARY	OTHER:
OWNER OF PROPERTY	·		
			,
NAME	Door		
Mr. & Mrs. James A	ROSS	·	
257 Lexington Avenue			
CITY, TOWN		STATE	· · · · · · · · · · · · · · · · · · ·
Lexington	VICINITY OF	Kentucky 4	10508
LOCATION OF LEGAL DESCR	RIPTION		
COURTHOUSE,			
REGISTRY OF DEEDS, ETC. Woodford County	Courthouse		
STREET & NUMBER			
CITY, TOWN		STATE	
Versailles		Kentucky	
REPRESENTATION IN EXIST	'ING SURVEYS		
ŤĬTLE			
DATE			
DEPOSITORY FOR	FEDERAL:	STATECOUNTYLOC	AL
DEPOSITORY FOR SURVEY RECORDS			
CITY, TOWN		STATE	

CONDITION

**CHECK ONE** 

**CHECK ONE** 

\_\_EXCELLENT

\_\_FAIR

\_\_DETERIORATED
XRUINS

UNEXPOSED

XUNALTERED \_\_ALTERED

XORIGINAL SITE

MOVED DATE

DESCRIBE THE PRESENT AND ORIGINAL (IF KNOWN) PHYSICAL APPEARANCE

The Wooldridge House is a six-bay, one and one-half story brick residence in late Georgian style (Newcomb, p. 61), located in rural Woodford County, Kentucky on the McCowan's Ferry Road near its crossing with the Bluegrass Parkway. The area consists of large farms with land immediately surround the house in pasture. The house is characterized by rigid symmetry, projecting portico with pedimented gable which contains a large Palladian window and various Georgian and Federal style details. The original design of the house has not been modified, save replacing the back porch with one which contains a bathroom. This lack of modification of the original design can be attributed to the fact that the house has not had a resident-owner since 1884. Leasors apparently never were allowed to modify the design, nor was it a requirement to obtain leasors until the plumbing was brought inside. The plumbing was probably installed in the 1950's. During the winter of 1976, fire severely damaged the house, demolishing the second floor and the back section of the roof.

Full dimensions of the house less the porches are approximately 44' wide by 40' deep. The facade is laid in Flemish bond, and the masonry work is in excellent condition with tight mortar joints over 80% of its surface. The nine-over-six pane windows have flat brick arches as do the two centrally located doorways. Each gable end contains two chimneys which project one brick from the wall. A simple box cornice with a deep bed molding runs across the front and rear of the building.

Clearly the dominant feature of the facade is the projecting, pedimented portico displaying plain entablature supported by four columns. A Palladian window with reeded trim and circular corner blocks pierces the tympanum. Shutters are now missing. Most of the shutter bolts (part of the hinge) are still intact and shutter hold-opens of a unique wrought iron design (not "S" curved) remain in the brick near the second floor windows.

The portico is approached by three semi-circular steps of limestone. The sidewalk leading to these steps is also unique. It is 4' wide, paved with brick and curbed with limestone. It presently lies below the grade and is totally covered with grass. Its length is over and was longer; a farm road now cuts into the sidewalk's end.

Four large rooms contained by 14" thick limestone foundation walls on the outside and 12" thick limestone walls on the inside with 8' clear from floor to underside of joist, constitute the full basement. Stones exposed to view from the outside are hand-hewn, with strategic corner stones. One fireplace is located in the rear—right—room of larger than normal size, adjacent to one outside entry on the side with stone steps and retaining walls (intact) and another which has since been filled with stone which led to the rear of the house. Foundation for the porches were limestone, with the front portico's still intact. Evidence indicates that the floor of this portico was also limestone. No changes other than filling the one exit have been made. Stone walls are still straight and true; wood lintels over basement windows need replacing although only one has broken. Walls show signs of leaching and leaking considerable water, therefore exterior sealing is necessary.

(continued)

#### 8 SIGNIFICANCE

SPECIFIC DATES ca. 1810 BUILDER/ARCHITECT				
1500-1599 1600-1699 1700-1799 1800-1899 1900-	AGRICULTURE XARCHITECTUREARTCOMMERCECOMMUNICATIONS	ECONOMICSEDUCATIONENGINEERING X_EXPLORATION/SETTLEMENTINDUSTRYINVENTION	LITERATURE  MILITARY  MUSIC  PHILOSOPHY  POLITICS/GOVERNMENT	SCIENCE SCULPTURE SOCIAL/HUMANITARIAN THEATER TRANSPORTATION OTHER (SPECIFY)
PREHISTORIC 1400-1499	ARCHEOLOGY-PREHISTORIC	COMMUNITY PLANNINGCONSERVATION	LANDSCAPE ARCHITECTURE	RELIGION
PERIOD	AF	REAS OF SIGNIFICANCE CH	IECK AND JUSTIFY BELOW	

STATEMENT OF SIGNIFICANCE

The Arnold-Wooldridge House, apparently constructed c. 1810 by Lewis Arnold, a member of one of Woodford County's early pioneer families, represents what has been described as the 'late Georgian' style of the Bluegrass region. This classification is meant to characterize the emergence of the Federal style from Kentucky's earlier, eighteenth century, brick houses (Newcomb, p. 61). In addition to displaying well-executed Federal detailing, the Arnold-Wooldridge House embodies some rather unique elements. The six-bay facade with its two central doors is not a charactertistic feature of this period, although a similar  $l\frac{1}{2}$  story structure believed to be of a slightly later construction date, does exist in adjoining Jessamine County. Both buildings are six bays wide with two entrances and a projecting porch with pediment containing a Palladian window. However, the Arnold-Wooldridge House, unlike the Jessamine County structure which appears to be a hall-and-parlor plan, is two rooms deep, thus giving it a roughly square massing. Furthermore, the existence of such a portico not only indicates an awareness of the spreading influence of Roman classicism, but foreshadows the Greek Revival.

The interior is equally as impressive in that much of the delicate Eederal woodwork remains despite the damage to the house resulting from a fire in 1976. Door frames are reeded with circular corner blocks as are the windows which reveal paneled jambs. Chair rails and baseboards are also intact in the two front rooms. The south parlor contains the most elaborate of the three surviving mantles, displaying paired colonnettes, oval medallions, and reeding.

The area has remained rural, with large farms and many early houses characterizing the countryside. Woodford County was established in 1788, the last of the nine counties organized by Virginia just prior to her admission into the Union (Collins, p. 763).

Only two miles to the northeast of the Wooldridge House is Versailles, the county seat, founded in 1792. McCowans Ferry Pike is one of the older roads radiating from this 18th century town, and contains several 18th and 19th century buildings.

The house, commonly known as the "Wooldridge House," is thought to have been built by Lewis Arnold, following his acquistion of the land in 1800 from his father John Arnold (Deed Book C-2, p. 432). This sale of 65 acres, which was previously owned by Joseph Patterson and his wife Ann is confirmed in the will of John Arnold dated April 23, 1818 (Will Book F, p. 41).


(continued)

#### 9 MAJOR BIBLIOGRAPHICAL REFERENCES

Atlas of Bourbon, Clar D.G. Beers and Co		ne and Woodfor	rd Counties, Kentucky,	Philadelphia:
Newcomb, Rexford. <u>A</u> 1953, p. 42.	rchitecture in Old Ke	entucky. Urba	na: University of Illino (continued)	ls Press,
10 GEOGRAPHICAL D	ATA			
ACREAGE OF NOMINATED PROPERT	7± comos			
QUADRANGLE NAME Tyron	e, Ky.		QUADRANGLE SCALE 1:24	1000
UTM REFERENCES				4 01
A 1 6 6 9 6 3 5 0 ZONE EASTING	4, 2, 0, 8, 7, 2, 0 NORTHING		9,6 3,7,5   4,2 0,8 5 STING NORTHING	14,0
c 1,6 [6]9,6[2,0,0]	4, 2, 0, 8, 5, 3, 0		9,6[1,8,0] [4,2]0,8[7	4 0
EL LILI		FLI L		لب
G VERBAL BOUNDARY DESCRI	PTION	н		
Deed Book 98, p. 110.		neet.)		,
LIST ALL STATES AND (	COUNTIES FOR PROPERTI	ES OVERLAPPING	STATE OR COUNTY BOUNDAR	IES
STATE	CODE	COUNTY	C	ODE
STATE	CODE	COUNTY	C	CODE
11 FORM PREPARED IN NAME / TITLE  Mr. & Mrs. James Ros		storian/Charlo	tte Schneider, Architect	ural Histor <b>ica</b>
organization /Ke	ntucky Heritage Con	nmission	November 1978	
STREET & NUMBER			TELEPHONE	
257 Lexington Amenue/1	04 Bridge Street		502/564-3741	
city on town Lexington/Frankfort	•		STATE Kentucky	
		· OFFICER A		
12 STATE HISTORIC				
THE EVALU	ATED SIGNIFICANCE OF T	HIS PROPERTY WI	THIN THE STATE IS:	
NATIONAL	STATE		LOCAL X	
As the designated State Historic Pro- hereby nominate this property for criteria and procedures set forth by	nclusion in the National Re			
Sittoria dila producardo del lectar dy		- /0	$\mathcal{L}'$	
STATE HISTORIC PRESERVATION OFF	ICER SIGNATURE	mac.	Hopkin	
	reservation Officer		DATE 4-10-	79
FDR/MPS USE ONLY I HEREBY CERTIFY THAT THIS	PROPERTY IS INCLUDED I	N THE NATIONAL F	REGISTER	
Mysel	ey Affyr.	4	DATE 5-29	19
ATTEST/ KEEPEROF THE MATERIAL	グラット		DATE 5/24	170
CHIEF OF REGISTRATION	7 7 7 7 7 7		77	

### UNITED STATES DEPARTMENT OF THE INTERIOR NATIONAL PARK SERVICE

#### NATIONAL REGISTER OF HISTORIC PLACES INVENTORY -- NOMINATION FORM



Arnold-Wooldridge House

ITEM NUMBER

7 PAGE

2

Four large rooms, each approximately 20'-6" wide and 18'-6" deep with brick masonry walls 13" thick where load bearing or outside and 9" thick partitions telescope the basement walls. All rooms have 12' ceilings and the rear—right—room has a closed stair starting at the back wall and going to the second level, with the interior basement stair paralleled under. All four rooms have fireplaces with the one containing the stairs having a much larger one than the other three. Outside doors include one from each of the two rear rooms onto the now missing rear porch, and two identical doors onto the front portico; one from each room. All outside doors have 8 panels surmounted by four-pane transoms. The windows, three from each of the front rooms and two from each of the rear rooms, are 3'-8" wide (masonry opening) and 6'-4" tall (masonry opening), simple framed, with 4" wood sills.

Woodwork is of exceptionally fine detail and remains in two of the four downstairs rooms in excellent condition. Three mantels still exist in near perfect condition, are all of different designs, and are of very fine quality. The two front rooms contain exceptionally well-executed Federal mantles. In the south room, paired colonnettes support a mantle displaying oval shell-patterned inedallions. The central medallion is enclosed by rope molding. The frieze is reeded, and a twining stem molding surrounds the fireplace opening. In the north room, a similar mantle, also consists of paired colonnettes with the central and end blocks containing diamond-shaped panels. Door jambs and architraves are all reeded. Door archtraves are  $6\frac{1}{2}$ " wide with plain plinth blocks and circular corner blocks. Window casings are similar with paneled jambs. Chair rails are all  $4\frac{1}{2}$ " wide by 2" with each room having a different, yet well-executed profile. Baseboards are between 8 and 12".


Original paint is an extremely interesting use of blue, cream, and green colors. The front north room had woodwork painted cream-yellow with wood panels and carvings highlighted with mint green striping one half inch wide. The rear left room was painted soft gray-blue, but more vibrant that that which is normally seen. Cupboards existed in three rooms, two still intact, beside the fireplace, opposite hand of the window. These cupboards have very handsome four paneled doors (two sets) and shelves on the inside.

(continued)

Form No. 10-300a (Hev. 10-74)

UNITED STATES DEPARTMENT OF THE INTERIOR NATIONAL PARK SERVICE

## NATIONAL REGISTER OF HISTORIC PLACES INVENTORY -- NOMINATION FORM



Arnold-Wooldridge House CONTINUATION SHEET

ITEM NUMBER

PAGE 3

The stairwell to the second level opened into a hall  $6\frac{1}{2}$ ' wide, centered on the portico and running the full length of the portico and half the depth of the house; approximately 28'. The hall area within the portico has knee-walls  $6\frac{1}{2}$ ' high with 21" of raftered ceiling (measured with the rafters) and 3' of flat ceiling formed by a rafter-to-rafter ceiling joist. The room terminates with the Palladian window approximately 5' high starting 6" off the floor in the portico.


Two large room?(17' x 17'-8") one on each side of the hall occupy the second level. The left side room has a 3' deep closet with balances out the area taken by the stair. Both rooms have 6'88" knee-walls and are without fireplaces although the chimney takes 13" x 39" out of the outside corners and fireplaces could have been in one of the rooms. Between the chimneys are located two windows in each room located directly over windows on the first floor. Second floor windows are six panes over six panes.

The setting of this rural site is particularly impressive, with trees ringing the house separating it from open fields to the south and pasture to the north. The house sits at a comfortable distance from the main road, on a slight rise. The nominated area is established by the present legal boundary for the property, encompassing the house and extending west to McCowans Ferry Road and north to Scotts Ferry Pike. The land included is important to the visual qualities and historic agricultural nature of the site.

Form No. 10-300a (Rev. 10-74)

### UNITED STATES DEPARTMENT OF THE INTERIOR NATIONAL PARK SERVICE

### NATIONAL REGISTER OF HISTORIC PLACES INVENTORY -- NOMINATION FORM



Arnold-Wooldridge House

**CONTINUATION SHEET** 

ITEM NUMBER

PAGE

8

2


The Arnold family was one of the earliest in Woodford County. John Arnold (1754-1818) emigrated from Virginia to Kentucky in 1781. "They came with John Craig and made their first stop at Bryant's Station and were there when the siege took place in August 1782.... Lewis Arnold, a son of John, the pioneer, evidently came to the state with his parents, as he was present at the siege of the fort (Draper MSSS., lc.c. 245 as quoted in Railey, p. 269).

"From Bryant's Station or Fort, John Arnold and his wife moved to what is now Woodford County, and settled at a small fort known as Craig's Fort... Later John Arnold owned a great deal of land in the neighborhood which he divided among his children" (Ibid., p. 269). Lewis Arnold lived on the property until his death in 1847 at which time the property passed on to his widow in 1848 (Will Book N., p. 190). It was then sold to Martin S. McFall by George W. Arnold, son of the deceased Lewis (Will Book N, p. 190). Upon the death of McFall, it passed to his widow. In 1874, the house and land was sold to William H. Wooldridge (Deed Book 2, p. 266). It was apparently around this time the house acquired the name "Prospect Hill," as indicated on a map published in 1877.

After Wooldridge's death in 1884, the house was used as rental property until recent years. During the winter of 1976, the house suffered a fire and consequently lost the back half of its roof and the two rooms upstairs. The two back rooms on the first floor were also damaged somewhat by the fire, as were the stairs leading to the basement. The house was recently acquired by James Ross, an architect, who wishes to restore it for use as his residence. His plans call for faithful restoration of the front parlors, with the only new construction consisting of a small wing off the back for the bath. The upstairs will be remodeled for bedrooms.

UNITED STATES DEPARTMENT OF THE INTERIOR NATIONAL PARK SERVICE

# NATIONAL REGISTER OF HISTORIC PLACES INVENTORY -- NOMINATION FORM



Arnold-Wooldridge House CONTINUATION SHEET

ITEM NUMBER

PAGE

2

9


Railey, Wm. E. History of Woodford County Versailles, Ky.: Woodford Improvement League, 1968, pp. 269-270, 317, (Originally published 1938).

Woodford County Deed Book B, p. 8; C, p. 58; C-2, p. 432; T, p. 427; 2, p. 266; 51, pp. 444, 22; 52, p. 460; 98, p. 110.

Woodford County Will Book F, p. 41; N, p. 190; Q, p. 550; Y, Item 7.

#### UNITED STATES DEPARTMENT OF THE INTERIOR NATIONAL PARK SERVICE

### NATIONAL REGISTER OF HISTORIC PLACES INVENTORY -- NOMINATION FORM



Arnold-Wooldridge House; Prospect Hill, Woodford Co.

Legal Boundary Description

**CONTINUATION SHEET** 

ITEM NUMBER 10

PAGE

2

Beginning at an iron pin on the center line of the McCowans Ferry Road marking an intersection of that center line with the center line of the Scotts Ferry Road, thence with the center line of the McCowans Ferry Road S O degrees 47' E 525.4 feet to an iron pin on the center line of the McCowans Ferry Road, thence leaving the McCowans Ferry Road 71 degrees 13' E 550.8 feet to a point corner to other land owned by Matt T. Blackard, thence N 15 degrees 11' E 169 feet to an end post in the fence line, thence N 5 degrees 01' W 433 feet to an iron pin in the center line of the Scoots Ferry Road and corner to the property of Matt T. Blackard, thence with the center line of the Scotts Ferry Road N 74 degrees 59' W 554 feet to the point of beginning and containing 7.246 acres, more or less, and being a part of the same conveyed to Matt T. Blackard by Powhatan Wooldridge, Jr. and his wife, by deed dated October 19, 1954, and of record in the Office of the Clerk of the Woodford County Court in Deed Book 51, Page 22, and a part of the same conveyed to the said Matt T. Blackard by James E. Searcy and wife by deed dated July 5, 1956, of record in said Clerk's Office in Deed Book 52, at Page 460, the land hereby conveyed having recently been surveyed by William Hippe and J. M. McCreight, land surveyors of Woodford County, Kentucky.

Being the same property conveyed to Grantor from Matt T. Blackard and Helen C. Blackard, his wife, by deed dated the first day of October, 1978, and of record in Deed Book 98, at Page 110, in the aforesaid Clerk's Office.

NATIONAL REGISTER T. H. Denn H.I.Hngatt T.T.J.Sellers W. H. Wouldridge J.W.Arnold PROSPECT HILL) DM.Ball. S.H.Shouse T.Arnold D. Wash COTTAGE HOME) Mrs B. Mosehy KSO Jeul W.J. Turner S.H. Showse Mrs Wilson GY. O'Neal -Mrs Burford A.W. Dale Mrs. Sathvan M.M. Barch W.Rennick Hillsboro Burt D!R.Sulivan Bryant Es WAL Morris J. C. Mari Allen As Enton Jr Z. Ford TMSWILLOWN J. P. Ford Sen. "Mrs Donellen as Euton MORTONSVILLEA Harri G.I.Chapman  $J_{J,R}$ . W.W.Trabae N.S.Effiston R.H.Gray G.W.Sea G.Hatchison\_ J.P.Ford.Jr Distillary Mrs. Neal C. Castle (OAK HILL) J.S.Woolfolk MrsSmithers S.C.Hag C.Withoite. 950 g ELM CORNER S I Hulson \* ·T. Hifner J. Woolfokke Miss Worton tl.Jelf J Ellisum on sill DNash J.D.S. S.Gray Hill & Mose 4 Hatchinson (HILLSIDE) W.B. Halloway LAllen S. Brandefshy J. Milmer I. W. J.amkin W.W. Johnson J. Illen S.Overstreet S.Hitner TMC Cauley 60 g. W. Johnso M. Sollins F.T.Ransdell E. Marton Cloveland Est S. F. Ryler S. E. Heley T. Gillespie . S.Thomas Jans. Wilson Ess Mill my to 10 H. Hickory

omining 10 H. Hickory

omining 10 H. J. C. Lingry

B. Garrin 2 31: H. Paril \*Chapman J.MCD. Clovelanit Est Wilson W. M. D. Chaffinan Mrs C. Misan W. Shanktin Think Pure. W. Wilson O MS Hill Poul Est E Wilson B O LTowlets Est. T.E. Mitchell JMoore W.H. J.T. Mirris W. Hamilton W. Garn Cleveland Mexic Sugn 1 vs TH. Haveon T.R. Guyn Mrs. Richer \*C.M. Cantor S. G. Garn S. W. Beckingum W. Moore! }.W.L.Garn Hownfan Est. Distillary ( Cumining Formy T. M. Fromon 1. S. Hawkins J. S. Shropshire

Arnold-Wooldridge House; Prospect Hill Woodford County Versailles, Kentucky Atlas of Bourbon, Glark, Fayette, Jessamine and Woodford Counties, Kentucky

D.G. Beers & Co. MAY 29 19(9) Philadelphia 1877

Map 2 APR 1 8 1979