

HISTORIC RESOURCES OF FAIRFIELD COUNTY, SC ROCKTON AND RION RAILROAD HISTORIC DISTRICT H. Carter Siegling, May 1984 South Carolina Railroad Museum Columbia, South Carolina

Greenbrier School and Sprawls Fence - north view #1



Brooks Granite Company Office - northeast view #3



Brooks Granite Company Blacksmith Shop - foreground #2; compressor house behind #4



Brooks Granite Company Finishing Plant - southeast view #5



Columbia, South Carolina
Rion Granite Quarry, south face #6



Rion Quarry Crush Stone Plant - looking southeast #7



Rion Quarry Machine Shop - south facade #8



HISTORIC RESOURCES OF FAIRFIELD COUNTY, SC ROCKTON AND RION RAILROAD HISTORIC DISTRICT Nancy Fox, May 1984 Central Midlands Regional Planning Council

Rion Quarry Parts Shed - foreground, northwest view #9



Rion Quarry welding shop - southeast view #10



#11

Rion Quarry - Office, north facade.



Columbia, South Carolina


Rion Quarry Magazine - east facade #12



Columbia, South Carolina

~

ROR Ry. Baldwin 712 facing east, #13



Columbia, South Carolina

ROR Ry. Saddletank Switcher facing east,

#14



Columbia, South Carolina

Phillips Granite Works Finishing Plant - looking southwest #15



HISTORIC RESOURCES OF FAIRFIELD COUNTY, SC ROCKTON AND RION RAILROAD HISTORIC DISTRICT Nancy Fox, May 1984

Central Midlands Regional Planning Council
Phillips Granite Company Finishing Plant -

center northwest view #15



HISTORIC RESOURCES OF FAIRFIELD COUNTY, SC ROCKTON AND RION RAILROAD HISTORIC DISTRICT Nancy Fox, May 1984 Central Midlands Regional Planning Council

Phillips Granite Company Oil House -

southwest view #16



Phillips Granite Works Finishing Plant Bath House - east facade #17

Columbia, South Carolina



Phillips Granite Works Finishing Plant Dust Collector Base - looking southwest #18

Columbia, South Carolina



Phillips Granite Works south facade #19



Historic Resources of Fairfield County, S.C. Rockton and Rion Railroad Historic District Nancy Fox, April 1984

Columbia, South Carolina

Phillips Granite Works Office #20

Central Midlands Regional Planning Council



Phillips Granite Works Office #21




Rockton and Rion Engine House #23



Central Midlands Regional Planning Council

Anderson Quarry Compressor House - southwest

view #32



HISTORIC RESOURCES OF FAIRFIELD COUNTY, SC ROCKTON AND RION RAILROAD HISTORIC DISTRICT Nancy Fox, May 1984

Central Midlands Regional Planning Council

Left to right: Anderson Quarry Pump House, Water Tanks, Switch House #35, 34, 33




Central Midlands Regional Planning Council Winnsboro Granite Company Office, southeast

facade #36




Anderson Quarry Pipe House - southeast view

#37



Anderson Quarry left face looking north #39



Anderson Quarry right face looking north



Earle Eisenhower Residence, southeast view, Anderson Quarry #41



Ernest Miner Residence, east facade, Anderson Quarry #42



Rockton and Rion Railroad Historic District Nancy Fox, April 1984 Central Midlands Regional Planning Council Columbia, South Carolina

Historic Resources of Fairfield County, S.C.


Ernest Miner Residence Garage, northeast view, Anderson Quarry #42




C. E. Glover Residence, southwest view,
Anderson Quarry #43



Hobgood-Sellers Residence, southwest view, Anderson Quarry #44



Hobgood-Sellers Residence Pump House, west view, Anderson Quarry #44




#44

Hobgood-Sellers Garage - west facade



John Sapp Residence, southeast view, Anderson Quarry #45



Columbia, South Carolina

Rockton and Rion Railroad #47



Anderson Quarry blacksmith shop - southeast view #46