



	N	ATIONAL REGISTER OF	HISTORIC PLACES	Minnesota COUNTY		
				Rice		
		PROPERTY PHOTOGRAPH FORM			FOR NPS USE ONLY	
S	(Ty	(Type all entries - attach to or enclose with photograph)			DATE	
z			APR 4 19	APR 4 1975		
	1. NAME					
0	COMMON:	Chapel of the G	Good Shepherd			
	AND/OR HIST	ORIC: Chapel of the G	Good Shepherd (Shatt	uck School)		
-	2. LOCATION		-	A 1177		
U	STREET AND			THE		
		Shattuck School		6		
×	CITY OR TOW			RECEIVED		
		Faribault		He MICLIVED		
-	STATE:		CODE COUNTY:	17-1 100196 10	15 COD	
2		Minnesota	27 Ric	e 3 JAN 16 197	131	
Z	3. PHOTO REFE			NATIONAL		
	PHOTO CREDI	Delloor		REGISTER		
	DATE OF PHO	OIIIIIIOWII		- REGISTER		
	NEGATIVE FI					
Ш	Minnesot	a Historical Society,	690 Cedar Street,	St. Paul, Minnesota	55101	
2	4. IVENTIFICAT	ION				
	DESCRIBE V	IEW, DIRECTION, ETC.				
	Historica	al view of the Chapel	soon after complet	ion		
	A STATE OF		GITSIAT DECICTED			
		PERTY OF THE NAT	IIIKAL KLUIJILK			
5		STATISTICS AND A DESTINATION OF A DESTIN	B Robit on and			

¥



orm No. 1 /72)	10-301a UNITED STATES DEPARTMENT OF THE INTERIOR NATIONAL PARK SERVICE NATIONAL REGISTER OF HISTORIC PLACES		STATE Minnesota county Rice FOR NPS USE ONLY				
	PROPERTY PHOTOGRAPH FORM						
0	(Tune all entries - attach to or anclose with photograph)		ENTRY NUMBER	DATE			
	(Type all entries - attach to or enclose with photograph)			graph)	APR 4 1975		
Z 1.	NAME						
>	COMMON:	Chapel of the Good SI	hepherd		and the second		
-	AND/OR HISTORIC:	Chapel of the Good SI	hepherd	(Shattu	ck School)		
- 2.	LOCATION			_		Cas.	
)	STREET AND NUMB	ER:			1.7	27	
		Shattuck School			RECEIVED	E	
	CITY OR TOWN:				12.	FT	
:		Faribault			I- JANISCO	-	
	STATE:		CODE	COUNTY:	10 1975	dor	
,		Minnesota	27	Rice	I- NATIONAL	13	
3.	PHOTO REFERENC	E ,	1		LECISTER	2	
	PHOTO CREDIT:	Chester Freden			12 internet	1	
	DATE OF PHOTO:	ca 1970				13/	
1	NEGATIVE FILED A	Т:			CATTR		
	Minnesota Hi	storical Society, 690 (Cedar St	reet. S	t. Paul, Minnesota	5510	
4	IDENTIFICATION						
	DESCRIBE VIEW,	DIRECTION, ETC.					
			1				
	Front (west) elevation of the Chapel						
	DDODTDI						
		OF THE NATIONAL I	RECICT				




	No. 10-301a UNITED STATES DEPARTMENT OF THE INTERIOR NATIONAL PARK SERVICE			Minnesota.		
	NATIO	NAL REGISTER OF HISTORIC	PLACES	Rice		
	PRO	PERTY PHOTOGRAPH FORM		FOR NPS USE ONLY		
S	(Type all	entries - attach to or enclose with	nhotostanh)	ENTRY NUMBER	DA	
			photography	APR 4 1975		
	NAME					
0	COMMON:	Chapel of the Good Sheph		Tiert		
-	AND/OR HISTORIC:	Chapel of the Good Sheph	erd (Shattu	ick School)		
⊢ <u>2</u> .	LOCATION				\mathbb{X}	
U	STREET AND NUMBE			1cy	1	
		Shattuck School		RECEIVED	FI	
R	CITY OR TOWN:			17/	F	
199		Faribault		2- IAN 16 1975		
F	STATE:	cor	DE COUNTY:	-	c	
5		Minnesota 2	7 Rice	NATIONAL	/1	
z 3.	PHOTO REFERENC	Ε		REGISTER		
-	PHOTO CREDIT:	Thomas Lutz				
	DATE OF PHOTO:	1973		(a)	-	
ш	Minnesota Historical Society, 690 Cedar Street, St. Paul, Minnesota 5510					
ш						
s 4	IDENTIFICATION					
	DESCRIBE VIEW, DIRECTION, ETC.					
	Northwest vie	ew of the Chapel with sligh	nt view of	the gravesite of Mrs.	•	
	J. Lloyd Bre	ck.				
45		PROPERTY OF THE	NATIONA	L REGISTER		



Form No. 1	10-301a UNITED STATES DEPARTMENT OF THE INTERIOR NATIONAL PARK SERVICE	state Minnesota
(7/72)	NATIONAL REGISTER OF HISTORIC PLACES	COUNTY
	NATIONAL REGISTER OF INSTORIO FEROLO	Rice
	PROPERTY PHOTOGRAPH FORM	FOR NPS USE ONLY
		ENTRY NUMBER DATE
S	(Type all entries - attach to or enclose with photograph)	AIPR 4 1975
Z I.	NAME	
0	COMMON: Chapel of the Good Shepherd	
	AND/OR HISTORIC: Chapel of the Good Shepherd (Shat	tuck School)
⊢ 2.	LOCATION	A A
U	STREET AND NUMBER:	A The second sec
-	Shattuck School	E RECEIVED
2	CITY OR TOWN:	H inter F
R	Faribault CODE COUNTY:	IN 1619/2 CODE
H	STATE:	101 01 101
s	Milliesota	NATIONAL
Z, 3.	PHOTO REFERENCE	REGISTER
_	PHOTO CREDIT: Chester Freden	NA /
	DATE OF PHOTO: Ca 1970	CONTENTS!
ш	Minnesota Historical Society, 690 Cedar Street,	St. Paul, Minnesota 55101
ш		
S	DESCRIBE VIEW, DIRECTION, ETC.	
	Interior view of the Chapel, looking east to t	the Sanctuary and showing
	Interior view of the oneper, rounds and	
	center facing pews in the nave	THE MATIONAL REDIDIEN
4.25	PROPERTY UF	THE NATIONAL REGISTER
1.0	会 U.S	5. GOVERNMENT PRINTING OFFICE: 1973-729-152/1446 II-1

)



"Memorial" Chapel, Interior.

rm No. 10-301a	10-301a UNITED STATES DEPARTMENT OF THE INTERIOR NATIONAL PARK SERVICE		Minnesota					
72)								
	NATIONAL REGISTER OF HISTO	RICPLACES	Rice					
	PROPERTY PHOTOGRAPH F	FOR NPS USE ONLY						
	(Type all entries - attach to or enclose with photograph)			DAT				
(
I. NAME								
COMMON:	Chapel of the Good Shepherd							
AND/OR HI	ISTORIC: Chapel of the Good S	hepherd (Shattu	ick School)					
2. LOCATION				\sim				
STREET A	ND NUMBER:		187	K				
	Shattuck School		RECEIVED	14				
CITY OR T			171	1				
	Faribault	CODE COUNTY:	JAN 16 1975	- CC				
STATE:		27 Ric	A	13				
	Minnesota	21 KIC	NATIONAL					
	FERENCE Shattuck School		REGISTER					
PHOTO CF	The law extra			1				
DATE OF				/				
Minno	sota Historical Society, 690	Cedar Street,	St. Paul, Minnesota	5510				
4. IDENTIFI								
	E VIEW, DIRECTION, ETC.							
	Interior view of the Chapel showing the original shape of the							
Inter								
Sanctu	Sanctuary before alteration							
15	PR	NPFKIY UF I	HE NATIONAL KED					
3	11	VI MILL -						
		公 U.S.G	OVERNMENT PRINTING OFFICE: 1973-729	-152/1440				

X