

1 of 17

Canemah viewed from the north bank of the Willamette River. Falls of Willamette in foreground. Watkins photo, 1867.

Oregon Historical Society Neg. #21601 1230 SW Park Ave. OCT 11 1978 Portland, OR 97205

JUL 3 1978

THIS PHOTOPRINT IS ISSUED FOR REFERENCE USE ONLY. PERMISSION FOR EACH REPRODUCTION MUST BE REQUESTED.


Oregon Historical Society 1230 S. W. PARK AVENUE PORTLAND, OREGON 97205

NEGATIVE NUMBER:

21601

PROPERTY OF THE NATIONAL REGISTER

Canemah & the Willamothe Falls from West Shure Watkins photo 1867



2 of 17

Canemah viewed from the south bank of the Willamette River. Looking north from Canemah School ca.1903. Oregon City in the distance. Note picket fences enclosing yards, etc.

Oregon Historical Society Neg.#23628 1230 SW Park Ave. Portland, OR 97205

JUL 3 1978


THIS PHOTOPRINT IS ISSUED FOR REFERENCE USE ONLY. PERMISSION FOR EACH REPRODUCTION MUST BE REQUESTED.

Oregon Flistopical Society 1230 C. W. PAGE, AVENUE PORTLAND, OREGON 97205

NEGATIVE NUMBER:

23628

Oregon City - Northward From Canemah School. ca. 1900



3 of 17

DCT 1 1 1978

Canemah viewed from the north bank of the Willamette River Jeff Lohr photo, 1977 1206 Washington Street Oregon City, OR 97045



4 of 17

Cochran (Captain John) House, 1885 view 708 South McLoughlin Boulevard Clackamas County Historical Society 603 6th St.
Oregon City, OR 97045 JUL 3 1978



5 of 17

OCT 1 1 1978

Coburn (John) House, north elevation 902 S. McLoughlin Boulevard Jeff Lohr photo, 1975 1206 Washington St. Oregon City, OR 97045 JUL 3 1978



6 of 17

OCT 1 1 1978

Stevens (Samuel) House, nroth elevation 316 South McLoughlin Boulevard Jeff Lohr photo, 1976 1206 Washington St.
Oregon City, OR 97045 JUL 3 1976



Canemah Historic District Oregon City, Clackamas County, Oregon

7 of 17

Miller (Captain Sebastian) House, east and north elevations 402 South McLoughlin Boulevard Jeff Lohr photo, 1977 1206 Washington St.

Oregon City, OR 97045



8 of 17

OCT 11 1978

Looking northeasterly along South McLoughlin Boulevard, showing north elevations of Fellows (E.B.) House and Miller (Captain Sebastian) House. Jeff Lohr photo, 1977

1206 Washington St. Oregon City, OR 97045

JUL 3 1978



9 of 17

OCT 1 1 1978

Fellows (E.B.) House, north elevation 416 South McLoughlin Boulevard Jeff Lohr photo, 1977 1206 Washington St. JUL 3 1978 Oregon City, OR 97045



Canemah Historic District Oregon City, Clackamas County, Oregon

10 of 17

DCT 1 1 1978

Looking northwesterly, showing rear and side elevations of Marshall (George)
House and Fellows (E.B.) House. Note wide chimney at ridge of Marshal'. House.

Jeff Lohr photo,1977 1206 Washington St. Oregon City, OR 97045



Canemah Historic District Oregon City, Clackamas County, Oregon

11 of 17

OCT 1 1 1978

Looking north on south McLoughlin Boulevard, showing the Fellows (E.B.) House and Miller (Captain Sebastian) House. Jeff Lohr photo, 1977 1206 Washington St.

Oregon City, OR 97045



Canemah Historic District Oregon City, Clackamas County, Oregon

12 of 17

OCT 11 1978

Looking northwesterly on South McLoughlin Boulevard from Jerome Street, showing property nos. 29, 4, 27, 61, and 92. Second property from left is the Hollenbear House, 509 South McLoughlin Blvd.

Jeff Lohr photo, 1977 1206 Washington St. Oregon City, OR 97045



Canemah Historic District Oregon City, Clackamas County, Oregon

13 of 17

OCT 1 1 1978

Wilson (Captain James) House, north elevation 604 South McLoughlin Boulevard Jeff Lohr photo, 1977 1206 Washington St.

Oregon City, OR 97045



Canemah Historic District Oregon City, Clackamas County, Oregon OCT 11 1978

14 of 17

Looking northeasterly on South McLoughlin Boulevard from Apperson Street, showing property nos. 65, 94, (Captain James Wilson House), etc. Jeff Lohr photo, 1977

1206 Washington St. Oregon City, OR 97045



Canemah Historic District Oregon City, Clackamas County, Oregon

15 of 17

OCT 1 1 1978

Jerome (Captain George) House, north and west elevations 215 Jerome Street Jeff Lohr photo, 1977 1206 Washington St.

Oregon City, OR 97045



Canemah Historic District Oregon City, Clackamas County, Oregon

16 of 17

DCT 1 1 1978

Looking southwesterly on Third Avenue from Miller Street, showing property nos. 10 (Ma y House),77, 9 (Captain George Jerome House), etc. Jeff Lohr photo, 1977


1206 Washington St. Oregon City, OR 97045



17 of 17

OCT 11 1978

Carothers House, north elevaton 310 Third Avenue Jeff Lohr photo, 1975 1206 Washington St. Oregon City, OR 97045



Looking northeast at Canemah, Oregon in 1890.



CANEMAH HD CLACKAMAS, OR





3/19

CAHEMAH HD CLACKAMAS, OR





CLXXXMMAS, OR



CANEMAH AD 6/19 CLACKAMAS, OR



.





CANEMAH HD 9/19 CLACKAMAS, OR







CAHEMAH HD CLACKAMAS, OR



CANEMAH HD 12/19 CLACKAMAS, OK





CANEMAH AD 14/19 CLACK-AMAS, OR



CANEMAH HO CLACKMAS, OR





CANBMAH HD 17/19 CUCKAMAS IOR



