

Site # SH 267 **Kentucky Heritage Council** Frankfort, Kentucky 40601 Photo # 19-20 (1) Group Nomination Shelby County MRA Historic Property Name Cameron Brown Farm Address E.S. Eminence Road, KY 55 Photographer C. Amos Negative Location KHC, Frankfort View or Elevation front entry gates and wall looking northeast from W. S. of KY 55

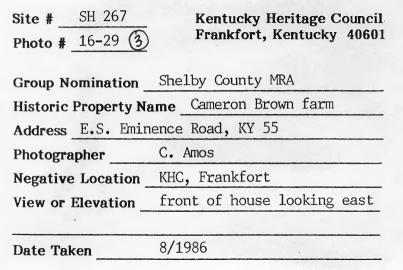
10/1986

Date Taken



SH 267 Site # **Kentucky Heritage Council** Frankfort, Kentucky 40601 Photo # 16-28 Group Nomination Shelby County MRA Historic Property Name Cameron Brown farm Address E.S. Eminence Road KY55 C. Amos Photographer Negative Location KHC, Frankfort front of house looking NE View or Elevation 8/1986 Date Taken







Site # SH 267

Photo # 16-30 4

Group Nomination	Shelby County MRA			
Historic Property Name Cameron Brown farm				
Address E.S. Eminence Road. KY 55				
Photographer C. Amos				
<b>Negative Location</b>	KHC, Frankfort			
View or Elevation	north side and front of			
house looking southeast				
Date Taken	8/1986			



Site # SH 267

Photo # 16-31 (5)

Group Nomination	Shelby County MRA		
Historic Property Name Cameron Brown farm			
Address E.S. Emi	nence Road, KY 55		
Photographer C. Amos			
Negative Location KHC, Frankfort			
View or Elevation	cabin (left)and meat house		
in rear yard ar	ea, looking northeast		
Date Taken	8/1986		



Site # SH 267
Photo # 17-1 6

Kentucky Heritage Council Frankfort, Kentucky 40601

Group Nomination Shelby County MRA Historic Property Name Cameron Brown farm Address E.S. Eminence Road, KY 55 Photographer C. Amos Negative Location KHC, Frankfort View or Elevation cow barn/machine shop in southeast corner of domestic area, looking SE Date Taken 8/1986



Site # SH 267
Photo # 16-36 (7)

Group Nomination	Shelby County MRA	
Historic Property N	ame <u>Cameron Brown farm</u>	
Address E.S. Eminence Road, KY 55		
	C. Amos	
Negative Location	KHC, Frankfort	
View or Elevation _	garage to south of residence,	
looking south-southeast		
Date Taken	8/1986	



Site # SH 267
Photo # 17-3 (8)



Site # SH 267
Photo # 17-4 9

Kentucky Heritage Council Frankfort, Kentucky 40601

Group Nomination Shelby County MRA Historic Property Name Cameron Brown farm Address E.S. Eminence Pike, KY 55 Photographer C. Amos KHC, Frankfort **Negative Location** looking SW to crib and mule View or Elevation and horse barn 8/1986 Date Taken




	Kentucky Heritage Council	
Photo # 17-5 (0) Fran	nkfort, Kentucky 40601	
Group Nomination Shelby Con	unty MRA	
Historic Property Name Camero	on Brown Farm	
Address E.S. Eminence Road, KY 55		
Photographer C. Amos		
Negative Location KHC, Frank	kforty	
View or Elevation _ crib and t	tobacco barn	
looking southeast		
Date Taken 8/1986		

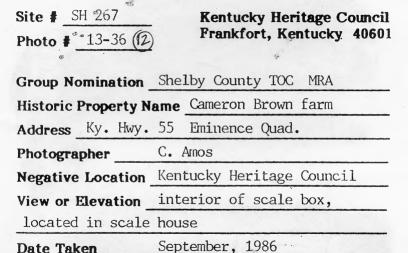


Site # SH 267

Photo # 13-35 (1)

Group Nomination	Shelby County TOC MRA
Historic Property N	ame Cameron Brown farm
Address Ky. Hwy.	55 Eminence quad.
Photographer	
Negative Location	Kentucky Heritage Council
View or Elevation	scale house and loading chute
southeast of mul	e barn, looking south
Date Taken	September 1986







Site # SH 267
Photo # 17-8 (3)

Kentucky Heritage Council Frankfort, Kentucky 40601

Group Nomination Shelby County MRA Historic Property Namemeron Brown Farm Address E.S. Eminence Road, KY 55 Photographer C. Amos Negative Location KHC, Frankfort southside of crib, tobacco View or Elevation barn and garden barn in distance, lookingNE Date Taken 8/1986



Site # SH 267 Kentucky Heritage Council Frankfort, Kentucky 40601 Photo # 16-37 (A Group Nomination . Shelby County MRA Historic Property Name Cameron Brown farm Address E.S. Eminence Road, KY 55 Photographer C. Amos Negative Location KHC, Frankfort View or Elevation looking north in driveway between house and garage to cow barn and yard

Date Taken 8/1986




Site # SH 267

Photo # 13-34 (5)

Kentucky Heritage Coun Frankfort, Kentucky 40

Group Nothination Shelby County TOC MRA Historic Property Name Cameron Brown farm Address Ky. Hwy. 55 Eminence Quad. Photographer C. Amos Negative Location Kentucky Heritage Council View or Elevation 1. to r.: garden, tobacco and implement/feed barn, looking northeast Date Taken September, 1986



Site # SH 267

Photo # 13-26 (16)

## Kentucky Heritage Council Frankfort, Kentucky 40601

Historic Property Name Cameron Brown farm Address Ky. Hwy. 55 Eminence Quad. Photographer C. Amos Negative Location Kentucky Heritage Council View or Elevation tobacco barn and garden barn looking north from between above and cattle bn. September, 1986 Date Taken

Group Nomination Shelby County TOC MRA



Site # SH 267

Photo # 13-25 (17)

Kentucky Heritage Coun Frankfort, Kentucky 40

Group Nomination Shelby County TOC MRA Historic Property Name Cameron Brown farm Address Ky. Hwy. 55 Eminence Quad. Photographer C. Amos Negative Location Kentucky Heritage Council View or Elevation feed barn/implement storage barn, looking northeast September, 1986 Date Taken



Photo # 13-24 (18)

**Site #** SH 267

Frankfort, Kentucky 406 Group Nomination Shelby County TOC MRA

Kentucky Heritage Coun-

Historic Property Name Cameron Brown farm Address KY. Hwy. 55 Eminence Quad. Photographer C. Amos Negative Location Kentucky Heritage Council View or Elevation "garden barn", west gable end and south side; continuous vent and mow Date Taken September, 1986



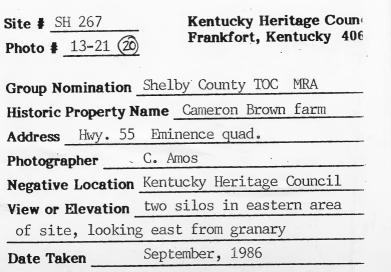
Site # SH 267

Photo # 13-19 (9)

## Kentucky Heritage Council Frankfort, Kentucky 40601

Group Nomination	Shelby County TOC MRA
Historic Property Name Cameron Brown farm	
Address HWy. 55	Eminence Quad
Photographer	C. Amos
Negative Location	Kentucky Heritage Council
View or Elevation	concrete based granary,
looking northwest to southside	
Date Taken Sept	tember, 1986







Site # SH 267 , Kentucky Heritage Council Frankfort, Kentucky 40601 Photo # 13-27 (21) Group Nomination Shelby County TOC MRA. Historic Property Name Cameron Brown farm Address Ky. Hwy. 55 Eminence quad. Photographer C. Amos Negative Location Kentucky Heritage Council View or Elevation cattle barn with gambrel roof to south edge of site boundary, looking southeast

Date Taken September, 1986



Site # SH 267

Photo # 13-29 (2)

Kentucky Heritage Council Frankfort, Kentucky 40601

Group Nomination Shelby County TOC MRA Historic Property Name Cameron Brown farm Address Ky. Hwy. 55 Eminence Quad. Photographer C. Amos Negative Location Kentucky Heritage Council View or Elevation interior of cattle barn. feed troughs and hay racks September, 1986 Date Taken

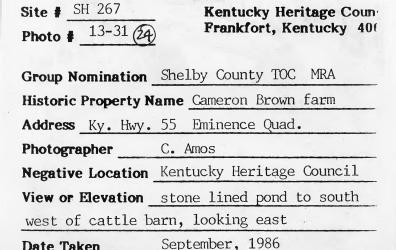


Site # SH 267 Photo # 13-32 (23) Group Nomination Shelby County TOC MRA

Kentucky Heritage Coun Frankfort, Kentucky 401

Historic Property Name Cameron Brown farm Address Ky. Hwy. 55 Eminence Quad. Photographer C. Amos Negative Location Kentucky Heritage Council View or Elevation cattle barn and roof of implement/feed barn, looking northeast September, 1986 Date Taken





Date Taken