### National Register of Historic Places Registration Form

This form is for use in nominating or requesting determinations for individual properties and districts. See instructions in National Register Bulletin, How to Complete the National Register of Historic Places Registration Form. If any item does not apply to the property being documented, enter "N/A" for "not applicable." For functions, architectural classification, materials, and areas of significance, enter only categories and subcategories from the instructions.

1. Name of Property	District
Historic name: <u>Moose Lake Camp Historic</u> Other names/site number: The Itter/Savage/I	
Name of related multiple property listing:  N/A	rauck Camp
(Enter "N/A" if property is not part of a multiple	e property listing
2. Location  Street & number: Moose Lake Residential Sit City or town: Philipsburg State: MT Not For Publication: Vicinity: X	
3. State/Federal Agency Certification	
As the designated authority under the National	Historic Preservation Act, as amended,
I hereby certify that this <u>x</u> nomination <u>the documentation standards for registering proplaces and meets the procedural and profession</u>	perties in the National Register of Historic
In my opinion, the property <u>x</u> meets <u>d</u> recommend that this property be considered significance:	
XA B C D	
Join Clark	11/8/17
Signature of certifying official/Title:	Date
State or Federal agency/bureau or Triba	I Government
Signature of commenting official:	does not meet the National Register criteria.  10 23 2017  Pate  P
Title:	State or Federal agency/bureau
	or Tribal Government

National Park Service / National Register of Historic Places Registration Form NPS Form 10-900 OMB No. 1024-0018

Moose Lake Camp Historic District  Name of Property	Granite County, MT County and State
4. National Park Service Certification	County and State
I hereby certify that this property is:	
v entered in the National Register	
determined eligible for the National Register	
determined not eligible for the National Register	
removed from the National Register	
other (explain:)	
Signature of the Keeper	12.26.17 Date of Action
5. Classification	
Ownership of Property	
(Check as many boxes as apply.)	
Private: X	
Public – Local	
Public – State	
Public – Federal	
Category of Property	
(Check only one box.)	
Building(s)	
District	
Site	
Structure	
Object	

ose Lake Camp Historic District		Granite County, MT
ne of Property		County and State
<b>Number of Resources within</b>		
(Do not include previously liste		
Contributing	Noncontributing	
9		buildings
		sites
	1	
<del></del>	1	structures
		objects
		J
9	1	Total
Historic Functions (Enter categories from instruction DOMESTIC/camp DOMESTIC/secondary structure)	ons.)	
<b>Current Functions</b>		
(Enter categories from instruction	ons.)	
DOMESTIC/camp_		
DOMESTIC/secondary structure		
2 31.125 110, 5000 many structure		

Principal exterior materials of the property:

County and State

### **Narrative Description**

CONCRETE: block ASPHALT (Roof) WOOD: Log

(Describe the historic and current physical appearance and condition of the property. Describe contributing and noncontributing resources if applicable. Begin with **a summary paragraph** that briefly describes the general characteristics of the property, such as its location, type, style, method of construction, setting, size, and significant features. Indicate whether the property has historic integrity.)

### **Summary Paragraph**

The Moose Lake Camp Historic District is a recreational cabin site located along the north shore of Moose Lake in the Pintler Mountains of southwest Montana. The site is set back from the shoreline and consists of nine buildings and a structure: the Itter/Savage Cabin, cookhouse, two sleeping cabins, a studio cabin, barn, outhouse, ice house/woodshed, dock, and pump house. The historic district encompasses approximately 1.55 acres and sits in a clearing at the northern-most end of Moose Lake. The district is occupied under a Forest Service special use permit first issued in 1928. The site is within the Beaverhead-Deerlodge National Forest, approximately 38 miles south of Philipsburg, the seat of Granite County, Montana.

### **Narrative Description**

The Moose Lake Camp Historic District is situated on the north slope above Moose Lake within the Middle Fork of Rock Creek drainage in the Pintler Mountains of southwestern Montana. The 1.55-acre district consists of ten buildings and structures enclosed by an artisan pole and stringer fence on the east

	Moose	Lake	Camp	Historic	Distric
--	-------	------	------	----------	---------

Name of Property

Granite County, MT
County and State

and north sides. Moose Lake provides the boundary on the south side of the district. A recently installed jack leg fence provides the west boundary of the historic district. The buildings and structures (with the exception of two) on the site were built from 1918 to 1925 and display uniformity in design of materials, function, and paint scheme. The historic district is reached by a public access road that enters the historic district from the northwest.

### Itter/Savage Cabin (one contributing building, 1918)

The main cabin is a one-story log and frame residence with additions. The 28 ft. x 38 ft. cabin consists of three sections built over a span of several years plus a later 1963 addition. The cabin rests on sill logs with some visible irregularly placed foundation stones. The rectangular core cabin is covered by a gable roof with a 12 ft. x 38 ft. shed roof extension on the north and a 7 ft. x 36 ft. shed roof enclosed porch on the south. The roofs are sheathed in asphalt shingles with green-painted metal fascia. A brick chimney poking up from the south roof slope is topped with a tall wind directional stainless steel chimney cap. The fascia partially obscures round log roof purlins. The walls of the main mass are comprised of round logs, square-notched at the corners, with pole chinking. Windows throughout are multi-light sliding windows or fixed light units, all with green trim. Doorways appear on the north façade opening into the kitchen, on the east wall of the north addition, and leading into the enclosed porch on the east. All display original screen doors. The original door on the east end of the enclosed porch is a wood door with nine upper lights with a fixed light side light. An original exterior light fixture illuminates this entry. The door on the east end of the north addition is also an original door that exhibits iron hardware. An original window is immediately adjacent to the door to the north.

An enclosed glassed-in porch extends the entire length of the south wall. Originally an open shed roof porch, Leslie L. Savage enclosed the approximately 7 ft. x. 36 ft. porch in circa 1924. He also built a gable roof sun porch addition measuring 11.8 ft. x 12.5 ft. that extends from the center of the porch. The round log addition, called a veranda by its builder, displays a gable roof clad in asphalt shingles, extended enclosed eaves, and metal fascia. The addition sits on sill logs. The east, west, and south elevations of the enclosed porch exhibit a combination of sliding and fixed multi-light windows. All window trim is painted green and all sliding windows are accompanied with screens.

In 1963, John C. and Elizabeth C. Hauck built a 17 ft. x 16 ft. gable roof kitchen/dining frame addition off the east gable end of the core cabin. The addition has clapboard cladding. The addition displays a large fixed light window on the south facing Moose Lake and two two-light sliders on the east elevation. A doorway on the north side of the addition has a three-panel wood door with a single upper light and an original screen door. A concrete stoop sits in front of the door.

The Itter/Savage Cabin was likely constructed in 1918 by Martin "Moose" Johnson. When completed, the cabin exhibited high ceilings and was divided into three rooms. When Savage purchased the cabin in 1922, he expanded the cabin by adding two back rooms to the north, using one for an office. He removed the original room divisions and built a substantial fireplace of stones taken from Rock Creek. Les Savage

<sup>&</sup>lt;sup>1</sup> All roofs within the district have been built up for insulation and metal fascia installed.

	Moose	Lake	Camp	Historic	Distric
--	-------	------	------	----------	---------

Name of Property

Granite County, MT

County and State

enclosed the front porch in about 1924 and added a sun porch. The cabin was further enhanced by awnings, but they have since been removed.<sup>2</sup>

Joe and Mae Lyden, who purchased the property from the Savages in 1945, "repaired floors and roofs, rewired, replaced the simple toilet facilities with a bathroom." When the Haucks bought the property, they hired Elmo Briggs of Butte to add a kitchen-dining room on the east end of the cabin in 1963.

The interior of the main cabin still reflects much of its original historic character with its exposed logs, high ceiling, and exposed log purlins. Other historic features include the stone fireplace and its historic light fixtures, and solid interior wood doors exhibiting original hand-forged iron hardware. Original wagon wheel ceiling light fixtures with battered tin cones illuminate the sun porch and the main cabin.

### Cookhouse (Cookie cabin) (one contributing building, 1924)

Standing east of the main cabin, the Cookhouse is a 27 ft. x 27 ft. one-story wood frame building with a 7 ft. x 27 ft. shed roof screen-in porch across south wall. The Cookhouse is covered by a gable roof with shed roof extensions on the north and south walls. Only the main mass of the building sits on a concrete block foundation. The building is clad in half-log siding. The north façade wall is symmetrical with a centrally located gable-roof entry section that holds a four-light door flanked to either side by fixed lights.

The entry opens into a small room where lapped siding covers the walls. A four-by-four slider window is centered on the south interior wall. The east and west interior entry walls each hold a solid wood door. The west door originally accessed the cookhouse pantry and the east door opens into the cabin proper.

The Cookhouse east wall holds a small four by four sliding window centered on the wall over the kitchen sink. The west elevation holds a large picture window also centered on the wall. A wood deck extends across the west wall of the building. It stands on a wood pier foundation.

A shed roof screened-in porch covers the length of the south wall. A screen door opens into the porch from the west end. The interior porch walls display lapped siding, a door entry into the main cabin, and a multi-pane sliding window to each side of the door.

This building was constructed for Savage's mining partner, Inglis M. Uppercu, so "all in camp could have their meals together." When originally constructed in the 1920s, the building only had a screen porch across the south wall but a second shed roof addition across the north wall was soon added. The Lydens modified the front (north) façade entrance. Tom and Jane Van Dyk remodeled the cookhouse interior in 1997.<sup>4</sup>

<sup>&</sup>lt;sup>2</sup> Elizabeth C. Hauck, *The Story of Moose Lake*, (self-published, 1978), np.

<sup>&</sup>lt;sup>3</sup> Hauck, The Story of Moose Lake, np.

<sup>&</sup>lt;sup>4</sup> Hauck, The Story of Moose Lake, np; Tom and Jane Van Dyk, personal communication with authors, June 2017.

Moose Lake Camp Historic District	
Name of Property	

Granite County, MT
County and State

### Icehouse/woodshed (one contributing building, 1924, remodeled 2013)

This 13 ft. x 17 ft. building exhibits a rectangular footprint and rests about 12 ft. east of the Cookhouse. The building sits on a recent concrete slab foundation placed under it in 2013. The asphalt shingle covered saltbox roof features open eaves with enclosed rafters and green-painted metal fascia. The woodframe building is clad in weatherboard siding with corner boards. The west-facing façade holds two staggered doors. The northern-most door is the original icehouse door. The second doorway is off center to the north and contains a replacement paneled metal door with upper fixed lights. A six-light casement window is also on the west façade. No window or door openings appear on the north elevation or east facade, but the south elevation has a cutout on the west. A recent (2013) six-light window is central to the south elevation.

The building originally functioned as an icehouse/wood shed. Ice cut on Moose Lake during the winter months was stored in sawdust in the icehouse for use in the summer months. The 2013 re-purposing of the building for use as a bathhouse followed Forest Service guidelines for historic recreational residences.

### Outhouse (one contributing building, circa 1945)

This one-seater outhouse sits about 57 ft. north of the icehouse/woodshed along the east edge of the valley floor above a swale. The 5 ft. x 7 ft. outhouse sits on concrete blocks at the corners with scattered stones underneath the frame. The outhouse has a gable roof sheathed in plywood with exposed 2 in. x 4 in. purlins that extends over the façade. The frame walls are covered with half-log siding. The east façade holds a centered vertical log slab door. A sign reading "The Unflushables" graces the exterior over the doorway and the door itself features the classic half-moon cut-out vent. A small wood plank deck is attached to the façade with wood railings supported by vertical log posts. This outhouse replaced the original outhouse and was built by the Lyden's in the 1940s.

### Sleeping (Maid's) cabin 1 (one contributing building, 1924)

Built as one of two maid's cabins by Savage, this 10 ft. x 12 ft. one-room building faces east and is about 9 ft. east of the Sleeping (Maid's) cabin 2, described below. The building has a nearly square footprint and displays a steeply pitched gable roof sheathed in asphalt shingles with open eaves. The walls are clad in wide horizontal tongue-and-groove siding with corner boards and a wide wood water table. The cabin sits on concrete blocks and other miscellaneous materials including wood and stone. The entry to the cabin is central to the east façade and holds a wood door with four fixed upper lights and exterior cross bracing below the window. The door also has a green-painted lintel and wide trim flanking the door. The north elevation holds a centered fixed window and the south elevation holds a centered six-light awning window. There is no window opening on the rear (west) façade. An 8 ft. x 10 ft. wood deck with wood benches and a wood railing attaches to the façade of the cabin. Over the door are affixed letters spelling "NEEPWAKAWIN" for the name of the cabin.

### Sleeping (Maid's) cabin 2 (one contributing building, 1924)

Also built as one of two maid's cabins by Savage, this one-room cabin sits 9 ft. west and at a right angle to the above cabin. Similar in design to Cabin 1, it sports a steeply pitched gable roof with open extended

	Moose	Lake	Camp	Historic	Distric
--	-------	------	------	----------	---------

Name of Property

Granite County, MT

County and State

eaves. The cabin has horizontal tongue-and-groove siding with corner boards, and a concrete block foundation. The north façade holds a centrally located doorway with a braced wood door with decorative green-painted lintel and wide trim. Six-light awning windows with screens are centered on the west and south elevations.

### Studio cabin (one contributing building, circa 1945)

The studio cabin measures 13 ft. x 18 ft. and is located about 18 ft. east of the barn. This log cabin displays a rectangular footprint and shows irregularly placed stone for the foundation. It has a gable roof sheathed in asphalt shingles. A recently installed sheet metal stove pipe pierces the roof. The roof features wide green metal fascia on the extended eaves, now enclosed by wire screens to keep bats out. Round log purlins extend over the south façade. The round log walls are square-notched, exhibit sawn log ends with both round pole chinking and aggregate daubing. The doorway on the south façade holds a vertical tongue-and-groove wood door. A two-light awning window flanks the door to the east. No window or door openings appear on the west wall, but the east elevation contains a screened opening covered with a log slab shutter near the northeast end of the wall. A six-light awning window sits central to the north façade of the building. This building, built by the Lydens for a generator, is used today as a studio.

### Barn/Garage (one contributing building, 1924)

The 24 ft. x 24 ft. gable barn sits about 105 ft. north of the Itter/Savage cabin and faces south. The wood frame barn has a square footprint and has no visible foundation. The gable roof is sheathed in corrugated metal, has extended open eaves, and the walls are clad in weatherboard siding with corner boards. The south-facing façade has a four by four sliding window centered on the gable-end. The bay doorway has three vertical cross-braced tongue-and-groove doors mounted on an horizontal exterior track with decorative metal hangers.<sup>5</sup> There are no window or doorways on the east and west walls of the barn. The north façade contains a four by four sliding window centered on the gable-end. The north end wall holds a bay doorway central to the façade with a vertical tongue-and-groove door with cross braces. The bay doorway is flanked by a single eight-light window to the east and west.

The barn, built by Savage for the Uppercu family, later changed into a garage. The interior has a dirt floor with the upper level supported by vertical posts. The loft is partitioned into two rooms and still houses the original wood stove. The loft served as sleeping quarters for hired help.

### **Pumphouse (one contributing building)**

The pumphouse, built into the north slope immediately above the lake shore, stands at the southwest corner of the property and faces south toward Moose Lake. The 5 ft. x 5 ft. building is frame construction with vertical and horizontal board cladding. The structure has a shed roof covered in rolled asphalt. The doorway is centered on the façade and holds a vertical board door. The pumphouse is flanked to either side by dried laid stone retaining walls. The pumphouse originally had an electric pump with pipes to bring lake water for the camp.

<sup>&</sup>lt;sup>5</sup> The current owners replaced the bay doors to the exact specification of the original doors in the late 1990s.

Moose	Lake	Camp	Historic	District

Name of Property

Granite County, MT
County and State

### **Dock (one non-contributing structure)**

The dock consists of three sections. The main portion extends 20 ft. onto Moose Lake and measures 6 ft. wide. It extends to a smaller original wood frame portion of the dock, now filled with grass. A secondary detachable floating 12 ft.-square dock sits and attaches to the east side of the longer portion of the dock. Stone steps laid in the slope lead from the main cabin down to the dock.

### Landscaping

The Moose Lake Camp Historic District presents a parklike appearance and the grounds are beautifully kept. Tom and Jane Van Dyk removed numerous young beetle-killed trees, and continue to create a defensible perimeter around the site in case of fire. All of the larger trees surrounding the main cabin are Douglas Fir.

Historic rock work remains visible although no longer maintained. A dry-laid lichen covered stone retaining wall still stands immediately south of the main cabin's enclosed porch along the edge of the slope. Made of locally available stones, the wall stands two to three courses high. At the southwest corner of the sun porch are the remnants of a rock garden. Fifty-one lichen covered single stone steps embedded into the slope lead from the main cabin down to the dock.

### **Integrity**

The Moose Lake Camp Historic District stands in its original location and the setting remains greatly undisturbed. The location of the cabin at the north end of the recreational group has protected the site from any new construction or development. Over the years, trees have covered the once bare slope behind the cabin. The district retains considerable integrity of design, workmanship and materials. The outbuildings retain their overall integrity with no significant changes in spacing occurring between them. The site functions much as it did when established in the 1920s. While some minor modifications have occurred to most of the buildings within the district, none have significantly diminished their integrity as they retain their historic appearance and, the majority, their historic function. The Itter/Savage Cabin stands as the only structure to display a full log design, but others exhibit log slab walls, weatherboard cladding, and multi-pane sliding windows representative of the time they were constructed. The buildings, moreover, offer a uniformity of design enhanced by the brown staining of the building exteriors, and the green trim on the eaves and around the doorways and windows. The materials are original to the site and little change has occurred to the setting.

Many of the modifications to the buildings within the Moose Lake Camp Historic District occurred within the period of significance and are compatible with the historic character of the cabin. The main cabin illustrates the evolution of a recreational retreat, from a crude building with no electricity and running water to the "improved" cabin of the early 1930s with its enclosed porches, the late 1930s introduction of running water, and the early 1960s installation of a full indoor bath. In 1963, still within the period of significance, the Haucks added a kitchen/dining room to the east end of the main log cabin. It has not been extensively remodeled like many other cabins within the group of recreational cabins surrounding Moose Lake and continues to strongly evoke its aesthetic and historic character.

|--|

Name of Property

Granite County, MT

County and State

Modifications that occurred outside the period of significance are few and not overly intrusive. In 1997, the Haucks installed the picture window on the west elevation of the Cookhouse, and in 2013, the icehouse/woodshed was re-purposed into a bathhouse. Since the 1980s, all of the building roofs, with the exception of the barn, were raised to install insulation; this occurred without altering the original roof lines.

The outbuildings within the site area retain their overall integrity with no significant changes in the appearance. The site functions much as it did when established in the 1920s.

The present owners have successfully, through considerable time and effort, preserved the historic character and integrity of the Moose Lake Camp Historic District.

Moose Lake	e Camp Historic District	Granite County, MT County and State
vame or Frope	erty	County and State
8. Sta	atement of Significance	
	able National Register Criteria "x" in one or more boxes for the criteria qualifying the property for )	National Register
X	A. Property is associated with events that have made a significant broad patterns of our history.	t contribution to the
	B. Property is associated with the lives of persons significant in o	our past.
	C. Property embodies the distinctive characteristics of a type, per construction or represents the work of a master, or possesses h or represents a significant and distinguishable entity whose continuity individual distinction.	igh artistic values,
	D. Property has yielded, or is likely to yield, information importa history.	nt in prehistory or
	ta Considerations "x" in all the boxes that apply.)	
	A. Owned by a religious institution or used for religious purposes	S
	B. Removed from its original location	
	C. A birthplace or grave	
	D. A cemetery	
	E. A reconstructed building, object, or structure	
	F. A commemorative property	
	G. Less than 50 years old or achieving significance within the pas	st 50 years

ose Lake Camp Historic	District
me of Property	
Areas of Significanc	e <b>e</b>
(Enter categories from	
ENTERTAINMENT/R	· ·
ENTERTAINMENT/N	<u>LCREATION</u>
D 1 1 6 C1 16	
Period of Significan	
_1918-1967	_
	<del>_</del>
<b>Significant Dates</b>	
1918, 1924, 1945	
1910, 1924, 1943	•
CA 400 . T	
Significant Person	
(Complete only if Cri	iterion B is marked above.)
	<u></u>
<b>Cultural Affiliation</b>	
	<del>_</del>
Architect/Builder	
Martin Johnson/Buil	der
iviai uni jonnison/Dun	uci

Leslie L. Savage/Builder

**Statement of Significance Summary Paragraph** (Provide a summary paragraph that includes level of significance, applicable criteria, justification for the period of significance, and any applicable criteria considerations.)

Granite County, MT

County and State

The Moose Lake Camp Historic District is eligible for listing in the National Register of Historic Places under Criterion A at the local level of significance. The period of significance for the Moose Lake Camp Historic District begins in 1918 and extends to 1967 (the present 50-year termination date for eligibility). The Moose Lake Camp Historic District is significant under Criterion A for its historic association with recreational residences within the Philipsburg Ranger District Beaverhead-Deerlodge National Forest. The Moose Lake Camp Historic District history represents the evolution of one of the oldest recreational cabin groups in the Beaverhead-Deerlodge National Forest that retains integrity to reflect its historic appearance and character.

Moose Lake Camp Historic District	
Name of Property	

Granite County, MT	
County and State	

**Narrative Statement of Significance** (Provide at least **one** paragraph for each area of significance.)

In 2006, the Forest Service Northern Region (Region One) developed a regional-level approach to understand and evaluate the historical significance of recreation tracts and their individual residences. This approach recommended actions for evaluating residences for National Register of Historic Places eligibility. Using these recommendations, the Moose Lake Camp Historic District is locally significant under Criterion A as a representative example of recreational residences built during the early development period on forest lands (1915-1932) after the passage of the Term Occupancy Act of 1915. The occupancy act allowed private citizens to construct recreational residences on forest lands under a permitting system in recognition of the growing importance of recreation on forest lands.<sup>6</sup>

The Moose Lake Camp Historic District is a pristine example of a recreational residence site established in the early twentieth century. Moose Lake originated as the scene of considerable mining and mining speculation in the late nineteenth century. The area's isolation and scenic qualities gradually outweighed the mineral wealth locked up in the native rocks. By the early 1920s, mining promoters began building cabins and summer homes on the lake, taking advantage of the area's natural attractions instead if its gold and silver. Many of those occupying seasonal cabin sites, including Julian Itter, Leslie Savage, and Inglis Uppercu, continued to mine in the Moose Lake region until the 1930s. Today, Moose Lake is surrounded by summer residences. The Moose Lake Camp Historic District, perhaps more than any other recreational site in the area, represents that transformation from mining to recreation in what can be regarded as an unspoiled region of southwestern Montana.

### Geology of the Moose Lake Area

Moose Lake is a kettle lake located within the Pintler Mountains of southwestern and western Montana. The Pintlers were formed about 70 million years ago when the leading edge of the Sapphire Block collided with the Flint Creek Mountains. The collision caused the leading edge of the block to crumple and fold, allowing magma from the Idaho Batholith to flow into the thrust faults. Ore deposits are located in the fringes of the granite intrusion in what is a complex geological feature. The Pintlers host several kettle lakes in addition to Moose Lake. These lakes are typically shallow, sediment-filled bodies of water formed by retreating glaciers. Moose Lake, at an altitude of 6,040 ft., likely formed about 15,000 years ago when the Pinedale ice sheet retreated northward.<sup>7</sup>

<sup>&</sup>lt;sup>6</sup> The significance statement follows "recommended actions for evaluating residences" presented in "Recreation Residence Historic Contexts for Eight National Forests in USDA-Region One Beaverhead-Deerlodge National Forest Montana," Prepared for USDA Forest Service Northern Region One, Missoula, MT by HHM, Inc, Austin, TX, July 2006.

<sup>&</sup>lt;sup>7</sup> David Alt and Donald W. Hyndman, *Roadside Geology of Montana*, (Missoula: Mountain Press Publishing Co., 1986), 17-18, 31, 189.

Moose Lake Camp Historic District	
Name of Property	

Granite County, MT
County and State

### Recreational Residences on National Forest Lands<sup>8</sup>

Congress seriously debated the concept of forest reserves as early as the 1880s, but it was not until March 1891 when they enacted the Forest Reserve Act that allowed the President to withdraw and reserve public lands "wholly or in part covered with timber and undergrowth, whether of commercial value or not." In 1897, the Forest Management Act provided management provisions and monies to protect these newly-created forest reserves and declared the forests were to be managed for "the greatest good of the greatest number in the long run." For most of the twentieth century, this "organic act" served as the standard for all public land management agencies.<sup>9</sup>

In the early twentieth century, President Theodore Roosevelt, an ardent conservationist, set aside over 140 million acres of western forests under the Forest Reserve Act. Roosevelt also transferred the forest reserves from the Department of Interior to the Department of Agriculture and established the Forest Service as we know it today. All reserves were renamed national forests in 1907.

The creation of the Forest Service paralleled the "growing national outdoor recreational movement" in the West. In 1905, Gifford Pinchot, the first chief forester of the Forest Service, in his *The Use of the National Forest Reserves*, presents the first policies pertaining to recreational use of forests. Although not a priority in the early years of the Forest Service, by 1912 recreation, augmented by improved access, increased on forest lands. A 1912 *Report of the Forester* noted: "In some of the most accessible and desirable localities the land has been divided into suitable lots of from 1 to 5 acres to accommodate as many visitors as possible." The following year, the 1913 annual report stated "recreation use of the Forest is growing very rapidly" with "hundreds of…camps and cabins built" on forest lands "obtained through permits…" 10

In response to increased recreational use on forests, Congress passed the Act of March 4, 1915, the Term Occupancy Act, which granted permits for private use and development of forest lands including hotels, cabins and resorts. Of particular interest is the permitting for "the use and occupancy of suitable areas of land within the national forests, not exceeding five acres and for periods not exceeding thirty years, for the purpose of constructing or maintaining summer homes and stores...."<sup>11</sup>

In 1917, the Forest Service hired Frank Waugh, a landscape architect, to conduct a survey of recreation on forest public lands. In his report, Waugh strongly recommended that recreation be recognized equal in importance with other forest uses like timber and grazing. He presented an outline in regard to summer

<sup>&</sup>lt;sup>8</sup> In 2006, USDA Forest Service Region 1 which manages public lands in Montana and Idaho under its Section 106 responsibilities of the National Historic Preservation Act of 1966 prepared a historic context that addresses historic recreation residences within Region 1. The following discussion on the Forest Service is partially derived from this report. HHM Inc. "Recreation Residence Historic Contexts for Eight National Forests in USDA-Region 1 Gallatin National Forest Montana,"

<sup>&</sup>lt;sup>9</sup> Harold K. Steen, "The Origins and Significance of the National Forest System," *The Origins of the National Forest*, ed. Harold Steen, (Durham, NC: Forest History Society, 1992): 3-9.

<sup>&</sup>lt;sup>10</sup> William C. Tweed, *Recreation Site Planning and Improvement in National Forests 1891-1942* (Washington, DC: United States Department of Agriculture, Forest Service, 1980), 1-3.

<sup>&</sup>lt;sup>11</sup> Act of March 4, 1915 (P.L. 63-293, Ch. 144. 38 Stat. 1101), as amended, in United States Department of Agriculture Forest Service, *The Principal Laws Relating to Forest Service Activities* (Washington, DC: US Government Printing Office, 1993).

	Moose	Lake	Camp	Historic	Distric
--	-------	------	------	----------	---------

Name of Property

Granite County, MT
County and State

home development that adhered to his landscape ideals, emphasizing that "lots and summer homes ... must be arranged according to environmental conditions and with minimal impact upon the natural beauty of the landscape." Waugh's recommendations greatly influenced Forest Service recreational planning into the future. 12

In the 1920s, as the demand for summer homes on forest lands increased, recreation regulations became more defined. The Forest Service required plans of proposed buildings and tract developments that emphasized the importance of being in harmony with the environment. The summer home tracts were reduced to one acre or less and term permits ranged from 5 to 15 years.<sup>13</sup>

In the 1930s, under President Franklin D. Roosevelt's administration, New Deal programs like the Civilian Conservation Corps (CCC) concentrated their efforts on public recreation facilities. The CCC developed campgrounds and built roads and trails throughout national forests in the West. Since the Forest Service held the responsibility for the administration of the CCC on forest lands, other land uses, like recreational homes, received less attention.

In 1937, the Forest Service created the Division of Lands and Recreation to coordinate policies and management. The expansive public recreation improvements of the 1930s also brought a changing philosophy regarding summer homes. The 1938 recreational policies declared "overall mission" stated that "recreational resource of the National Forests will be managed for the fullest use of the general public and not for the exclusive use of individuals or small groups." Furthermore, "additional summer homes will be granted only where there appears to be no reasonable possibility of any need ... by recreational uses of a less exclusive nature" and where summer homes exist, "... if lands are needed for campgrounds, picnic grounds or other higher priorities of recreational use, the permits will be terminated after due notice." 14

Forest Service recreational use and development stalled during World War II but exploded after the war. Public recreation on forest lands expanded to serve the growing needs of the public. Eventually the Forest Service ceased issuing new permits for recreational residences on forest lands.

Recreational Residences, Philipsburg Ranger District, Beaverhead-Deerlodge National Forest Originally, the Moose Lake Camp Historic District sat within the Hell Gate Forest Reserve established in 1905. In 1908, Hell Gate Forest Reserve lands were divided with the dissolution of the reserve. The Moose Lake Camp Historic District fell into the Missoula National Forest created in 1906. In 1931, the Missoula National Forest transferred all its lands between the Deerlodge and Lolo National Forests resulting in Moose Lake's placement within the Deerlodge Forest.

<sup>&</sup>lt;sup>12</sup> HHM, Inc., "Recreational Residences Historic Contexts-Deerlodge National Forest," 5-4; Tweed, "Recreation Site Planning," 6-7.

<sup>&</sup>lt;sup>13</sup> HHM. "Recreational Residences Historic Contexts-Gallatin National Forest," 5-6, 5-7.

<sup>&</sup>lt;sup>14</sup> Ibid, 5-10, 5-11.

Moose Lake Camp Historic District
-----------------------------------

Name of Property

Granite County, MT
County and State

Change occurred again in 1996 when the Deerlodge National Forest combined with the Beaverhead National Forest. The Beaverhead-Deerlodge National Forest is part of Region One or Northern Region (designated in 1908) which encompasses 3.36 million acres of public lands in Montana and Idaho.<sup>15</sup> Today, the Philipsburg Ranger District of the Beaverhead-Deerlodge National Forest holds many recreational residences. There are 12 permitted recreational residences surrounding Moose Lake.<sup>16</sup>

### The Moose Lake Mining Area

The promise of rich gold and silver mines, not recreation, first brought people into the Moose Lake area. A national economic depression sparked a resurgence in mineral prospecting for many looking to make it rich. Prospectors from Butte, Anaconda, Philipsburg, and the Bitterroot Valley crossed into the Pintler Mountains beginning about 1895. Although many filed claims on prospective lode claims, only a few were developed to any great extent. Promoters, moreover, recognized the potential of the area, but few syndicates were willing to invest enough money to make the claims paying propositions. Instead, much of the development in the area was accomplished by those familiar with the district or by small groups of investors from Philipsburg and Anaconda. The inaccessibility of the claims and the lack of a reliable allseason road slowed development of the Moose Lake area. Mining in the unorganized Moose Lake Mining District occurred from 1898 to 1935, peaking in 1903. That year the Moose Lake Mining Company incorporated in Anaconda to develop its Daisy and Dandy lodes to the southeast of Moose Lake. Other mining companies soon followed, but, like the Moose Lake company, failed to produce enough high-grade ore to make the mines profitable enterprises. By the 1930s and the Great Depression, mining in the district was only desultorily conducted and, by 1935, had largely ended. Many of the men and women who came to the district, however, stayed on as homesteaders or as, essentially, hired hands employed by the "summer people" who had discovered the attractions of Moose Lake. One of those was Martin "Moose" Johnson, for whom the lake was named. 17

Born in Iowa in 1862, Moose Johnson came to Montana from Nebraska in 1887. He settled first in Hamilton in the Bitterroot Valley with his brother, before moving to Granite County about 1897. Throughout his long life, Johnson was involved with mine prospects in the Frog Pond and Moose Lake districts. In June 1897, he and several other men filed on an unpatented mining claim south of Moose Lake. Johnson soon filed on additional claims in the area, but failed to patent the properties. In the early 1930s, he, with several partners, filed on a 19-acre claim about five miles north of Moose Lake. They obtained the patent to the Senate Lode in November 1934. It is unclear if the mine produced anything, however. Johnson also worked several placer claims in the districts.<sup>18</sup>

US Department of Agriculture Forest Service, "Establishment and Modifications of National Forest Boundaries A Chronologic Record, 1891-1968," Compiled by Division of Engineering, June 1968, in possession of authors.

<sup>&</sup>lt;sup>16</sup> Recreational residences structures are privately owned by permit holders. A new permit is required either with the transfer or sale of recreational residence structures or if names are added or removed from a permit. For further information, see *Forest Service Handbook* Supplement for the Administration of Recreation Residence Permits on the Gallatin National Forest; link available on Gallatin National Forest home page at <a href="http://www.fs/usda.gov">http://www.fs/usda.gov</a>.

<sup>&</sup>lt;sup>17</sup> Hauck, *The Story of Moose Lake*; General Land Office (GLO) Records, viewed at <a href="www.glorecords.blm.gov">www.glorecords.blm.gov</a>; "Moose Lake Surprised," *The Anaconda Standard*, March 2, 1898; "Moose Lake Incorporated," *The Butte Inter Mountain*, April 3, 1903.

<sup>&</sup>lt;sup>18</sup> Elizabeth C. Hauck, *Gold on a Shoestring: Tales of Moose Lake as a Mining Camp*, (Wenatchee, WA: Jursnick Printing Co., 1984), 15, 17; GLO Records, viewed at <a href="https://www.glorecords.blm.gov">www.glorecords.blm.gov</a>; US Census Records, viewed at <a href="https://www.ancestry.com">www.ancestry.com</a>.

Name of Property

Granite County, MT
County and State

A true jack-of-all-trades, Johnson also survived as a guide, trapper, builder, wrangler, and caretaker in the Moose Lake area for over five decades. As Moose Lake evolved from a mining district into a recreational area, Johnson found work building summer cabins around the lake. He also worked trap lines. Definitely a local character, he was popular with the part time residents of the area, especially the children. Moose Johnson died in October 1941.<sup>19</sup>

### Mining in the Moose Lake Area (Section 36, Township 4 North, Range 16 West)

Prospectors and miners had been active in the Moose Creek mining area since the 1890s and some filed claims on unsurveyed mineral lodes. The release of the General Land Office survey map of the township in May 1915 initiated the formal development of the Moose Lake area. Of the six formal mineral and homestead filings in the district, only one was for a homestead. Five were made by individuals or mining companies to formally gain title to potentially rich mining claims. The residual land was incorporated into the Missoula National Forest in 1906. The Banner Mining Company, J. P. Dunn Mining Company, and the Moose Lake Mining Company were active in the district from 1903 until the 1930s. The owners of the companies also established recreation residences around the lake, while the mining operations were located in the surrounding mountains. Mining entrepreneurs included J. P. Dunn, Betsy Musselman, Julian Itter, Leslie Savage, Inglis Uppercu, and Moose Johnson. Most stayed as long as their mining properties paid at least some kind of dividend. The mining men and woman established the original industrial character of Moose Lake. That character changed as the "old timers" passed away or left when their mines were no longer profitable. By the end of World War II, the mining past of Moose Lake largely vanished as more summer residences were established by non-miners from western Montana.<sup>20</sup>

### **Moose Lake Camp Historic District**

Mining prospects changed the character of Moose Lake, but not in the way the promoters and speculators intended. Instead of becoming a center of mining activity, Moose Lake became a haven for "summer people" looking to get away from the hustle and bustle of civilization. Local historian Elizabeth Hauck described the transformation of Moose Lake in her excellent history of the area, *Gold on a Shoestring:* Tales of Moose Lake as a Mining Camp. She wrote of the new part time residents of the lake:

They were city people, people with money. Some were Montanans, drawn by the beautiful lake, loving the leisurely summer days for themselves and their growing families; others were Easterners, drawn to the state by their mining interests. These newcomers created a world of sophistication, of moneyed people with impressive cars, of "modern" conveniences, servants, parties, even golf.

The "sophistication" manifested itself in idyllic summer days of card parties, cocktails on the veranda, horseback rides, and substantial cabins that belied the area's mining origin.<sup>21</sup>

<sup>&</sup>lt;sup>19</sup> Hauck, Gold on a Shoestring, 17, 19; "Body of Trapper is Found Near Bottom of Cliff," The Montana Standard, October 26, 1941

<sup>&</sup>lt;sup>20</sup> Hauck, The Story of Moose Lake; GLO Records.

<sup>&</sup>lt;sup>21</sup> Hauck, Gold on a Shoestring, 33.

MOUSE Lake Gailly Historic Di	loose L	p Historic Distric
-------------------------------	---------	--------------------

Name of Property

Granite County, MT
County and State

The prospect of mineral wealth in the Moose Lake mining district attracted the attention of landscape painter and British Columbia mining promoter Julian E. Itter in 1917 or 1918. Born in Ontario, Canada in 1873, Itter and his brother, William, operated a photography studio in Rossland, British Columbia in the late nineteenth century. When other opportunities drew William to Vancouver, Julian immigrated to the United States in 1898, settling first in Republic, Washington. Largely a self-taught painter, Itter specialized in impressionist-style landscapes on large canvases. The Cascade Mountains proved a fertile subject for his early works. In 1904, the State of Washington selected some of Itter's paintings for exhibit at the Louisiana Purchase Exposition in St. Louis in 1904. After a dispute with his supervisor, he left St. Louis and returned to Washington. He also spent time painting landscapes of the Bitterroot Mountains of western Montana for the Milwaukee Road Railroad. In 1913, Itter moved to New York City where he met and married socialite Gladys Smallwood later that year.<sup>22</sup>

The newlyweds sailed to Europe in 1914, but were forced to return to New York at the outbreak of World War I. The couple moved west in 1918. Reports of potentially rich mineral deposits in southwestern Montana aroused Julian's interest and lured the couple to Moose Lake. In 1919, he filed on a mining claim in the Frog Pond Basin a few miles west of Moose Lake. Over the next five years, he filed on an additional 14 claims in the district. There is no evidence, however, that he did much development work on his mining properties or even was very knowledgeable about mining in general.<sup>23</sup>

Although the prospect of mineral wealth brought Julian and Gladys Itter to the Moose Lake, they were also captivated by the scenic beauty of the area. In 1918, they hired local prospector and hunter Martin Johnson to build them a cabin at the north end of Moose Lake. The cabin, according to local author Elizabeth Hauck, "was a larger structure, with sizeable windows, constructed of huge logs and with a high log-beamed ceiling." Evidence suggests that Itters spent the summers at the cabin and wintered in New York with Gladys's family, especially after the birth of their son, Julian Jr. in 1922.<sup>24</sup>

Although only in the area for a short time, Julian made a big impression on residents in nearby Philipsburg, the Granite County seat, and in the Moose Lake area. According to one reminiscence, Itter "spoke often of being an Austrian count, of his years in Vienna, of his training at the L'Ecole des Beaux Arts and L'Ecole Escoffier in Paris, and his career as a chef at the Ritz." Indeed, at a Philipsburg Women's Club meeting held in October 1921, Itter claimed to have "studied abroad for 14 years under celebrated masters," with his paintings on display at the Metropolitan Museum of Art in New York and the Louvre in Paris. Although an accomplished and recognized artist, Itter was also somewhat of a fraud in that many of his claims were patently untrue. But his beliefs in the richness of the Frog Pond Mining District did attract some attention.<sup>25</sup>

<sup>&</sup>lt;sup>22</sup> "Julian Edward Itter: Father of North Cascades National Park," article retrieved from <a href="http://spokanehistorical.org/items/show/615">http://spokanehistorical.org/items/show/615</a> on October 21, 2016; see also recently completed Master's Thesis by Adrienne Nicole Sadlo, "Painter and Miner: The Life and Times of Julian Edward Iter, 'Father' of North Cascades National Park," MA Thesis in History, Eastern Washington University, Cheney, Washington, 2017.

<sup>&</sup>lt;sup>23</sup> Sadlo, Ibid; Hauck, *Gold on a Shoestring*, 30; GLO Records.

<sup>&</sup>lt;sup>24</sup> Hauck, Gold on a Shoestring, 31.

<sup>&</sup>lt;sup>25</sup> The 1910 US census indicates that Itter's parents were both born in Canada. Further, a timeline of his life developed by Adrienne Sadlo would seem to indicate that Itter never spent any appreciable time in Europe prior to World War I studying under

Moose	Lake	Camp	Historic	District
	_			

Name of Property

Granite County, MT
County and State

In 1923, Itter's reports of the potential value of silver deposits in the Frog Pond Basin brought Leslie "Les" Savage to Moose Lake. Born in Oakland, California in 1880, Savage graduated from Columbia University about 1902 and was operating a mine near Elko, Nevada in 1910. Savage and Itter formed a business partnership to develop mining claims in the basin. From the beginning, the partnership was an uneasy one with Savage suggesting in his diary that Itter was unfocussed and knew little about the mining industry. Savage met and fell in love with Edith Terhune, the niece of a local mine owner, in 1924. Savage bought out Itter's interests in the mining properties and the cabin on the north side of Moose Lake in January 1924. The Itters then left Montana, never to return.<sup>26</sup>

During their tenure on Moose Lake, Leslie and Edith Savage expanded the home site, building at least six structures. With Itter's departure, Savage was able to convince an old classmate, Inglis M. Uppercu, to invest in the Frog Pond mining properties. In February 1924, the men formed The Montana Prince Mining Company, incorporating it in New York City. Uppercu was a well-known New York businessman. Born in Illinois in 1877, he moved to New York City in 1888 and later graduated from Columbia University. A lawyer by training, he established the Motor Car Company in New Jersey in 1902 and then formed the Detroit Cadillac Motor Car Company in New York City in 1908. Uppercu became wealthy selling Autocars, Cadillacs, and Packards in the Big Apple. In 1914, he organized the Aeromarine Plane & Motor Company to manufacture airplanes. He obtained contracts from the US Army and Navy during World War I to build observation and trainers for the military. Through those contracts, he expanded the business into providing passenger services and Air Mail delivery on the East Coast. After visiting the district with Savage in 1923, Uppercu arrived on Moose Lake with his wife, five daughters, chauffeur, and governess in two brand new Cadillacs in the summer of 1924.<sup>27</sup>

In anticipation of the Uppercu's arrival, Savage built the cookhouse so the two families could eat together, two small cabins for maids, an icehouse, and a barn. The help including a cook, handy-man, maids, and a wrangler. Savage constructed a "bungalow" for the Uppercu family on the adjoining parcel. Electricity for what Savage called "The Colony" was provided by a generator. Savage added a glassed-in porch (later to become a veranda) on his cabin and erected a flagpole in the compound. It wasn't until February 1928 that the families obtained Forest Service Recreational Use Permits for their improvements on the north end of Moose Lake. By all accounts, life during the summers on Moose Lake was idyllic for the families as they canoed and swam in the lake and rode horses into the surrounding forest. The good times couldn't last forever, however. The Great Depression hit Savage hard. By the mid-1930s, the mines ceased to provide him with an income. Consequently, he attempted to sell the mining claims and

the "masters." That he was a recognized talent would suggest that he had some training, but was probably mostly self-taught. Hauck, Gold on a Shoestring, 30; US Census Records; "Philipsburg News Notes," *The Anaconda Standard*, October 21, 1921.

<sup>&</sup>lt;sup>26</sup> Hauck, Gold on a Shoestring, 30-33; Hauck, The Story of Moose Lake, np; US Census Records; "Philipsburg News," The Anaconda Standard, January 10, 1924; "Philipsburg Bureau," The Anaconda Standard, October 14, 1924.

<sup>&</sup>lt;sup>27</sup> Hauck, *Gold on a Shoestring*, 33, 37; Hauck, *The Story of Moose Lake*, np; "Aeromarine Plane & Motor Co.," <a href="http://coachbuilt.com">http://coachbuilt.com</a>, retrieved June 16, 2017.

<sup>&</sup>lt;sup>28</sup> The site relied on the generator for power until 1964 when the Moose Lake properties were hooked up to a power line.

Moose Lake Camp F	Historic District
-------------------	-------------------

Name of Property

Granite County, MT
County and State

put the improvements on his Moose Lake lot on the market. Les and Edith Savage left Moose Lake in 1936 and moved to New Jersey. The Uppercus, too, left the area and never returned.<sup>29</sup>

Despite being placed up for sale, there were no buyers for the two lots and the buildings on it began to deteriorate. It wasn't until 1945 that Butte tobacconist and saloonkeeper Joseph Lyden and his wife, Mae, purchased the property. They obtained the Recreational Use permit in October 1945. The Lydens repaired the deteriorating roofs and floors of the buildings, re-wired the cabins, replaced privies with indoor bathrooms, and built a new generator house. The Lydens sold the property to John and Elizabeth Hauck, who obtained a Recreational Use Permit in October 1962. In 1986, the Haucks transferred ownership of the Moose Lake Camp Historic District to Thomas and Jane Van Dyk, who currently own the property.<sup>30</sup>

Jane Van Dyk offered the following about their Moose Lake camp:

Our family has been coming to the lake for over 70 years, with fourth generation youngsters now discovering its magic. It has become a symbolic place for us, a wellstone for re-connecting with nature and with each other. Here we experience many things from a bygone era: getting wood to build fires to keep warm; horseback riding in the Pintler Wilderness; hunting in the fall to bring meat to the table; seeing wildlife such as moose, deer, elk, fox, sandhill cranes, great blue herons; pausing in awe to experience the silence and solitude of the frozen lake in the winter, seeing the stars peppered across the night sky.

Family members and friends come year after year from far and wide to take away what each one needs from spending time in the natural world. Over the years there have been many gatherings, including family reunions, memorial concerts, weddings, and wedding anniversaries. Grandson Jasper Van Dyk, age 7, wrote this poem when asked to describe what Moose Lake means to him:

Cookie cabin, main cabin, Both are fun Floating dock and a canoe, All are fun things to do!<sup>31</sup>

### **Summary**

The Moose Lake Camp Historic District stands as one of the best representative examples of a recreational property established in the early twentieth century in the Moose Lake area. While the area originally drew interest from miners, it soon garnered attention for the beauty of the surrounding landscape. The Moose Lake Camp Historic District continues to present a parklike appearance dating to its origin as a recreational facility. Few changes have occurred to the collection of resources that together

<sup>&</sup>lt;sup>29</sup> Hauck, Gold on a Shoestring, 34-35; Hauck, The Story of Moose Lake, np.

<sup>&</sup>lt;sup>30</sup> Jane Van Dyk is John and Elizabeth Haucks daughter. Hauck, *Gold on a Shoestring*, 36, 38.

<sup>&</sup>lt;sup>31</sup> Jane Van Dyk, July 2017.

Moose Lake Camp Historic District	Granite County, MT
Name of Property	County and State

tell the story of the evolving property. It functions today much as it did historically as a recreational destination located in a National Forest under a special use permit.

Moose Lake Camp Historic District	
Name of Property	

Granite County,	MT
County and State	

### 9. Major Bibliographical References

**Bibliography** (Cite the books, articles, and other sources used in preparing this form.)

- Anaconda Standard, March 2, 1898; October 21, 1921; January 10 and October 14, 1924.
- Alt, David D. "Profiles of Montana Geology A Layman's Guide to the Treasure State." *Montana Bureau of Mines and Geology Special Publication 89*, August 1984.
- Alt, David and Donald W. Hyndman. *Roadside Geology of Montana*. Missoula: Mountain Press Publishing Co., 1986.
- Athearn, Robert G. *The Mythic West in Twentieth-Century America*. Lawrence, KS: University Press of Kansas, 1986.
- Baker, Robert D, Larry Burt, Robert S. Maxwell, Victor H. Treat and Henry C. Dethloff. *The National Forests of the Northern Region Living Legacy* ---. Prepared for US Department of Agriculture Forest History Unit by Intaglio, Inc., College Station, Texas, November 1993.
- Brownell, Joan L. Lonesomehurst Cabin. National Register of Historic Places Nomination (NR# 11000541). Listed August 18, 2011. On file at the Montana State Historic Preservation Office. Helena, MT.
- Burlingame, Merrill G. The Montana Frontier. Helena, MT: State Publishing Company, 1942.
- Butte Inter Mountain, April 3, 1903.
- Deerlodge National Forest, "Moose Lake Tract B Lot #4&5." Cultural Resource Records form, 1992.
- Department of the Interior, General Land Office Records, available at www.glorecords.blm.gov.
- Granite County. Deed Records and Index to Lodes, Office of Clerk and Recorder, Granite County Courthouse, Philipsburg, MT.
- Hauck, Elizabeth C. The Story of Moose Lake. Self-published, July 1978.
- \_\_\_. *Gold on a Shoestring: Tales of Moose Lake as a Mining Camp.* Wenatchee, WA: Jursnick Printing Co., 1984.
- HHM, Inc. "Recreation Residence Historic Contexts for Eight National Forest in USDA-Region 1 Gallatin National Forest Montana." Prepared for USDA Forest Service Northern Region One, Missoula, MT by HHM, Inc., Austin, TX, July 2006.
  - "Recreation Residence Historic Contexts for Eight National Forest in USDA-Region 1 Beaverhead-Deerlodge National Forest Montana." Prepared for USDA Forest Service Northern Region One, Missoula, MT by HHM, Inc., Austin, TX, July 2006.

NPS Form 10-900	OMB No. 1024-0018	
Moose Lake Camp Historic District Name of Property		Granite County, MT County and State
Huth, Hans. "Yosemite: The Story of at at http://www.yosemite.ca.us/lib	n Idea," Sierra Club Bulletin 33( brary/yosemite_story_of_an_idea	
Malone, Michael P., Richard B. Roeder, Revised edition Seattle: University		a: A History of Two Centuries.
Montana Department of Revenue, Appr	raisal Records, Granite County Co	ourthouse, Philipsburg, MT.
Montana Historic Property Record Form	n, Montana State Historic Preserv	vation Office, Helena, MT, 2010.
Montana Standard, October 26, 1941.		
Moschelle, Justin and John N. MacLean "Maclean Cabin." Montana State	Ç	
Nash, Roderick. Wilderness and the An	nerican Mind. New Haven: Yale	University Press, 1967.
Sadlo, Adrienne Nicole. "Painter and M Cascades National Park." MA The Washington, 2017.		
Smith, Henry Nash. Virgin Land, the Air 1950.	merican West as Symbol and My	th. New York: Vintage Books,
Steen, Robert K. "The Origins and Sign National Forests. edited by Har	nificance of the National Forest S rold K. Steen. Durham, NC: Fore	
Tweed, William C. Recreation Site Plat Washington, DC: US Departme	nning and Improvements in National of Agriculture, Forest Service.	
US Census, 1910.		
US Department of Agriculture Forest Se	ervice. Establishment and Modif ord 1891-1968. Compiled by Di	=

\_\_\_\_\_. Closed Files, Philipsburg Ranger District, Beaverhead-Deerlodge National Forest, Philipsburg, MT.

\_\_\_\_\_. *The Principals Laws Relating to Forest Service Activities.* Washington, DC: US Government Printing Office, 1993.

Van Dyk, Thomas and Jane, Personal Communications with authors, October 2016 to September 2017.

Wolle, Muriel Sibell. Montana Pay Dirt. Athens, OH: Sage Books, 1963.

Washington, DC, June 1968.

ose Lake Camp Historic District ne of Property	Granite County, M County and State
e of Property	County and State
Previous documentation on file (NPS):	
preliminary determination of individual listing (36 CFI	R 67) has been requested
previously listed in the National Register	
previously determined eligible by the National Registe	r
designated a National Historic Landmark	
recorded by Historic American Buildings Survey #recorded by Historic American Engineering Record #	
recorded by Historic American Landscape Survey #	
Primary location of additional data:	
State Historic Preservation Office	
Other State agency	
Federal agency	
Local government University	
Other	
Name of repository:Thomas and Jane Van Dyk	
Historic Resources Survey Number (if assigned):	
10. Geographical Data	
Acreage of Property1.55	
Use either the UTM system or latitude/longitude coordinates	3
Latitude/Longitude Coordinates	
Datum if other than WGS84:	
(enter coordinates to 6 decimal places)	
The center of the property is located at:	
<b>1.</b> Latitude: 46.054208 Longitude: -113.53	2196
-	
Or	
UTM References Datum (indicated on USGS map):	
NAD 1927 or X NAD 1983	
1. Zone: 12 Easting: 304120	Northing: 5103188

Moose Lake Camp Historic District	
Name of Property	_

Granite County, MT
County and State

### **Verbal Boundary Description** (Describe the boundaries of the property.)

The Moose Lake Camp Historic District is located in Granite County, Montana at Latitude: 46.054208 Longitude: -113.532196 (NW¼ NW¼ SE¼ of Section 36, T4N, R16W). It is within the boundaries of the Philipsburg Ranger District, Beaverhead-Deerlodge National Forest, Montana.

**Boundary Justification** (Explain why the boundaries were selected.)

The boundary of the site encompasses Lots 4 and 5 of the Moose Lake Tract B, Philipsburg Ranger District, Beaverhead-Deerlodge National Forest.

11. Form Prepared By					
name/title: _Jon Axline and Joan Br	ownell/His	etorians			
organization:		storians			
street & number: _448 Parriman Str					
city or town: Helena		MT	zip code:	59602	
e-mailjaxline@mt.gov _	state		zip code	<u> 37002</u>	
telephone:_406-422-2111					
date:July 7, 2017	•				
date					
Property Owner:					
(Complete this item at the request	of the SHD(	O or FPO	•		
(Complete this item at the request)	or the Stir (	0 01 11 0.,			
name					
street &					
number			telephone		
			totopriorio		
city or				MT	
town			state		zip code_

### **Additional Documentation**

Submit the following items with the completed form:

- Maps: A USGS map or equivalent (7.5 or 15 minute series) indicating the property's location.
  - **Sketch map** for historic districts and properties having large acreage or numerous resources. Key all photographs to this map.
- Additional items: (Check with the SHPO, TPO, or FPO for any additional items.)

Moose Lake Camp Historic Distri
---------------------------------

Name of Property

Granite County, MT
County and State

### **Photographs**

### **Photo Log, All Photographs:**

Name of Property: Moose Lake Camp Historic District

City or Vicinity: Philipsburg vicinity

County: Granite State: MT

Photographer: Kristi Hager Date Photographed: May 2017

Please See Continuation Sheets

Paperwork Reduction Act Statement: This information is being collected for applications to the National Register of Historic Places to nominate properties for listing or determine eligibility for listing, to list properties, and to amend existing listings. Response to this request is required to obtain a benefit in accordance with the National Historic Preservation Act, as amended (16 U.S.C.460 et seq.).

**Estimated Burden Statement**: Public reporting burden for this form is estimated to average 100 hours per response including time for reviewing instructions, gathering and maintaining data, and completing and reviewing the form. Direct comments regarding this burden estimate or any aspect of this form to the Office of Planning and Performance Management. U.S. Dept. of the Interior, 1849 C. Street, NW, Washington, DC.

# United States Department of the Interior National Park Service

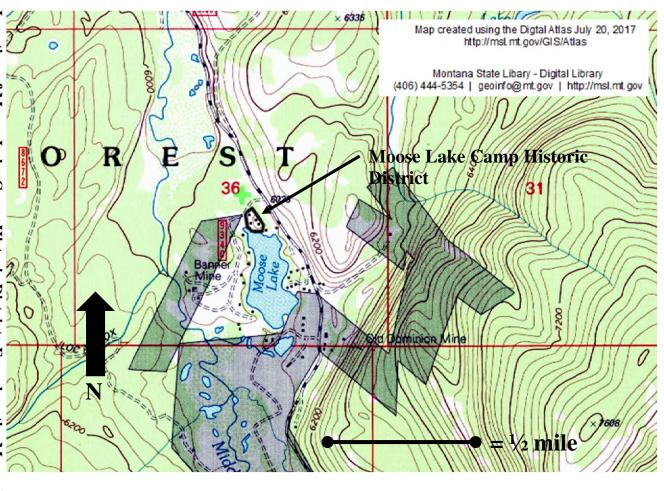
# National Register of Historic Places Continuation Sheet

Moose Lake Camp Historic District
Name of Property
Granite County, MT
County and State

Name of multiple listing (if applicable)

Section number Maps and Additional Documentation

\_Page \_\_\_\_\_27



Provisional Edition topographic map, 1974. Location of Moose Lake Camp Historic District. Found on the Moose Lake, Montana, 7.5

# United States Department of the Interior National Park Service

# National Register of Historic Places Continuation Sheet

Section number Maps and Additional Documentation

Page 28



Aerial Photograph of the Moose Lake Camp Historic District.

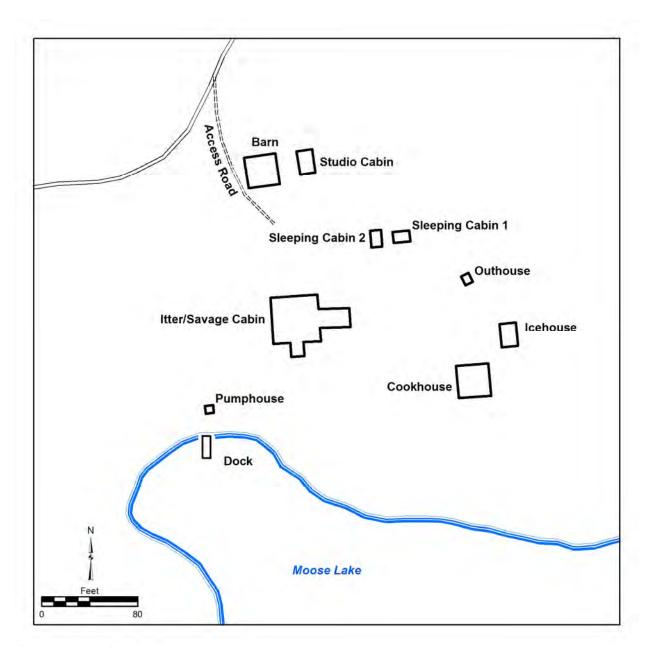
**United States Department of the Interior** National Park Service

## **National Register of Historic Places Continuation Sheet**

Moose Lake Camp Historic District
Name of Property
Granite County, MT
County and State
Name of multiple listing (if applicable)

Section number <u>Maps and Additional Documentation</u>

\_Page \_\_\_\_\_29



Sketch map of the Moose Lake Camp Historic District.

**United States Department of the Interior** National Park Service

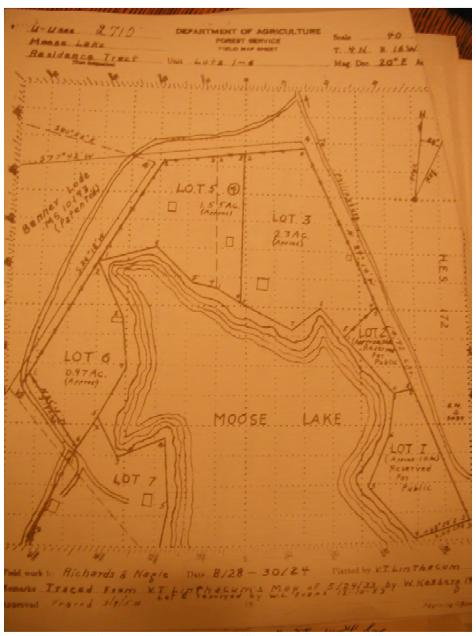
### National Register of Historic Places Continuation Sheet

Moose Lake Camp Historic District
Name of Property
Granite County, MT
County and State

Name of multiple listing (if applicable)

Section number <u>Maps and Additional Documentation</u>

Page 30



Department of Agriculture, Forest Service Field Map Showing the Moose Lake Residence Tract, Lots 1-5. From the V.T. Linthacum Map of 5/24/1933 (March 9, 1954).

**United States Department of the Interior** National Park Service

# **National Register of Historic Places Continuation Sheet**

Moose Lake Camp Historic District
Name of Property
Granite County, MT

County and State

Name of multiple listing (if applicable)

Section number <u>Maps and Additional Documentation</u>

Page <u>31</u>



Martin "Moose" Johnson bottle feeding Bosco the Moose, ca. 1925.

**United States Department of the Interior** National Park Service

# **National Register of Historic Places Continuation Sheet**

Moose Lake Camp Historic District
Name of Property
Granite County, MT

County and State

Name of multiple listing (if applicable)

Section number Maps and Additional Documentation

Page \_\_\_\_\_32



Julian and Glady Itter at cabin, ca. 1920.

**United States Department of the Interior** National Park Service


# **National Register of Historic Places Continuation Sheet**

Moose Lake Camp Historic District
Name of Property
Granite County, MT
County and State

Name of multiple listing (if applicable)

Section number Maps and Additional Documentation

Page \_\_\_\_\_33



Leslie "Les" Savage, circa 1936 at Moose Lake.

**United States Department of the Interior** National Park Service

# **National Register of Historic Places Continuation Sheet**


Moose Lake Camp Historic District
Name of Property
Granite County, MT

County and State

Name of multiple listing (if applicable)

Section number <u>Maps and Additional Documentation</u>

\_Page \_\_\_\_\_34



Moose Lake Camp overview, view to west, circa 1930.

**United States Department of the Interior** National Park Service

# **National Register of Historic Places Continuation Sheet**

Moose Lake Camp Historic District
Name of Property
Granite County, MT
County and State

Name of multiple listing (if applicable)

35

Section number <u>Maps and Additional Documentation</u>

Page \_\_\_\_



The Itter/Savage Cabin with Barn on left, ca. 1936.

**United States Department of the Interior** National Park Service

# **National Register of Historic Places Continuation Sheet**

Moose Lake Camp Historic District
Name of Property
Granite County, MT
County and State

Name of multiple listing (if applicable)

Section number <u>Maps and Additional Documentation</u>

Page <u>36</u>



The Itter/Savage Cabin, ca. 1950.

**United States Department of the Interior** National Park Service

# **National Register of Historic Places Continuation Sheet**

Moose Lake Camp Historic District
Name of Property
Granite County, MT
County and State

Name of multiple listing (if applicable)

Section number Maps and Additional Documentation

Page <u>37</u>



Idyll at the Moose Lake Camp Historic District, 1960s.

**United States Department of the Interior** National Park Service

## **National Register of Historic Places Continuation Sheet**

Moose Lake Camp Historic District
Name of Property
Granite County, MT

County and State

Name of multiple listing (if applicable)

Section number National Register Photographs

Page \_\_\_\_\_38



Photo MT\_GraniteCounty\_MooseLakeCampHD\_#0001: The Moose Lake Camp Historic District. Overview. View to the north-northwest. Photo date: May 2017.

**United States Department of the Interior** National Park Service

#### National Register of Historic Places Continuation Sheet

Moose Lake Camp Historic District
Name of Property
Granite County, MT

County and State

Name of multiple listing (if applicable)

Section number National Register Photographs

Page



Photo MT\_GraniteCounty\_MooseLakeCampHD\_#0002: The Moose Lake Camp Historic District. Overview. View to the east-southeast. Photo date: May 2017.

**United States Department of the Interior** National Park Service

#### National Register of Historic Places Continuation Sheet

Moose Lake Camp Historic District
Name of Property
Granite County, MT

County and State

Name of multiple listing (if applicable)

40

Section number National Register Photographs

Page



Photo MT\_GraniteCounty\_MooseLakeCampHD\_#0003: The Moose Lake Camp Historic District. Itter/Savage Cabin. Front (south) and east addition. View to northwest. Photo date: May 2017.

**United States Department of the Interior** National Park Service

## **National Register of Historic Places Continuation Sheet**

Moose Lake Camp Historic District
Name of Property
Granite County, MT

County and State

Name of multiple listing (if applicable)

Section number National Register Photographs

Page



Photo MT\_GraniteCounty\_MooseLakeCampHD\_#0004: The Moose Lake Camp Historic District. Itter/Savage Cabin. Front (south) and east side. View to northwest. Photo date: May 2017.

**United States Department of the Interior** National Park Service

## National Register of Historic Places Continuation Sheet

Moose Lake Camp Historic District
Name of Property
Granite County, MT

County and State

Name of multiple listing (if applicable)

Section number National Register Photographs

Page




Photo MT\_GraniteCounty\_MooseLakeCampHD\_#0005: The Moose Lake Camp Historic District. Itter/Savage Cabin. East and rear (north) sides. View to southwest. Photo date: May 2017.

**United States Department of the Interior** National Park Service

## **National Register of Historic Places Continuation Sheet**

Moose Lake Camp Historic District
Name of Property
Granite County, MT

County and State

Name of multiple listing (if applicable)

Section number National Register Photographs

Page



Photo MT\_GraniteCounty\_MooseLakeCampHD\_#0006: The Moose Lake Camp Historic District. Itter/Savage Cabin. Rear (north) side. View to the south. Photo date: May 2017.

**United States Department of the Interior** National Park Service

## **National Register of Historic Places Continuation Sheet**

Moose Lake Camp Historic District
Name of Property
Granite County, MT

County and State

Name of multiple listing (if applicable)

Section number National Register Photographs

Page



Photo MT\_GraniteCounty\_MooseLakeCampHD\_#0007: The Moose Lake Camp Historic District. Itter/Savage Cabin. West side. View to the east. Photo date: May 2017.

**United States Department of the Interior** National Park Service

## **National Register of Historic Places Continuation Sheet**

Moose Lake Camp Historic District
Name of Property
Granite County, MT

County and State

Name of multiple listing (if applicable)

Section number National Register Photographs

Page



Photo MT\_GraniteCounty\_MooseLakeCampHD\_#0008: The Moose Lake Camp Historic District. Outhouse. North and east side. View to the southwest. Photo date: May 2017.

**United States Department of the Interior** National Park Service

## National Register of Historic Places Continuation Sheet

Moose Lake Camp Historic District
Name of Property
Granite County, MT

County and State

Name of multiple listing (if applicable)

Section number National Register Photographs

Page




Photo MT\_GraniteCounty\_MooseLakeCampHD\_#0009: The Moose Lake Camp Historic District. Cookhouse. Front (north) and east side. View to the southwest. Photo date: May 2017.

**United States Department of the Interior** National Park Service

## **National Register of Historic Places Continuation Sheet**

Moose Lake Camp Historic District
Name of Property
Granite County, MT

County and State

Name of multiple listing (if applicable)

Section number National Register Photographs

Page



Photo MT\_GraniteCounty\_MooseLakeCampHD\_#0010: The Moose Lake Camp Historic District. Cookhouse. South (rear) and west sides. View to the east. Photo date: May 2017.

**United States Department of the Interior** National Park Service

## **National Register of Historic Places Continuation Sheet**

Moose Lake Camp Historic District
Name of Property
Granite County, MT

County and State

Name of multiple listing (if applicable)

Section number National Register Photographs

Page



Photo MT\_GraniteCounty\_MooseLakeCampHD\_#0011: The Moose Lake Camp Historic District. Sleeping (Maid's) Cabin 1. Front (east) and south side. View to the northwest. Photo date: May 2017.

**United States Department of the Interior** National Park Service

## **National Register of Historic Places Continuation Sheet**

Moose Lake Camp Historic District
Name of Property
Granite County, MT

County and State

Name of multiple listing (if applicable)

Section number National Register Photographs

Page



Photo MT\_GraniteCounty\_MooseLakeCampHD\_#0012: The Moose Lake Camp Historic District. Sleeping (Maid's) Cabin 2. Front (north) and west side. View to the southeast. Photo date: May 2017.

**United States Department of the Interior** National Park Service

## National Register of Historic Places Continuation Sheet

Moose Lake Camp Historic District
Name of Property
Granite County, MT

County and State

Name of multiple listing (if applicable)

Section number National Register Photographs

Page




Photo MT\_GraniteCounty\_MooseLakeCampHD\_#0013: The Moose Lake Camp Historic District. Studio. Front (south) and east side. View to the north-northeast. Photo date: May 2017.

**United States Department of the Interior** National Park Service

#### National Register of Historic Places Continuation Sheet

Moose Lake Camp Historic District
Name of Property
Granite County, MT

County and State

Name of multiple listing (if applicable)

Section number National Register Photographs

Page



Photo MT\_GraniteCounty\_MooseLakeCampHD\_#0014: The Moose Lake Camp Historic District. Barn/Garage. Front (south) and west side. View to the northeast. Photo date: May 2017.

**United States Department of the Interior** National Park Service

## National Register of Historic Places Continuation Sheet

Moose Lake Camp Historic District
Name of Property
Granite County, MT

County and State

Name of multiple listing (if applicable)

Section number National Register Photographs

Page



Photo MT\_GraniteCounty\_MooseLakeCampHD\_#0015: The Moose Lake Camp Historic District. Barn/Garage. Rear (north) and west side. View to the southeast. Photo date: May 2017.

**United States Department of the Interior** National Park Service

## **National Register of Historic Places Continuation Sheet**

Moose Lake Camp Historic District
Name of Property
Granite County, MT

County and State

Name of multiple listing (if applicable)

Section number National Register Photographs

Page



Photo MT\_GraniteCounty\_MooseLakeCampHD\_#0016: The Moose Lake Camp Historic District. Icehouse/Woodshed. Front (west) and north side. View to the east. Photo date: May 2017.

**United States Department of the Interior** National Park Service

## **National Register of Historic Places Continuation Sheet**

Moose Lake Camp Historic District
Name of Property
Granite County, MT

County and State

Name of multiple listing (if applicable)

Section number National Register Photographs

Page



Photo MT\_GraniteCounty\_MooseLakeCampHD\_#0017: The Moose Lake Camp Historic District. Pumphouse. View to the north. Photo date: May 2017.

**United States Department of the Interior** National Park Service

## **National Register of Historic Places Continuation Sheet**

Moose Lake Camp Historic District
Name of Property
Granite County, MT

County and State

Name of multiple listing (if applicable)

Section number National Register Photographs

Page



Photo MT\_GraniteCounty\_MooseLakeCampHD\_#0018: The Moose Lake Camp Historic District. Dock. View to the south. Photo date: May 2017.





































#### UNITED STATES DEPARTMENT OF THE INTERIOR NATIONAL PARK SERVICE

#### NATIONAL REGISTER OF HISTORIC PLACES EVALUATION/RETURN SHEET

Requested Action:	Nomination			
Property Name:	Moose Lake Camp Historic District			
Multiple Name:				
State & County:	MONTANA, Granite			
Date Rece 11/13/20			Date of 45th Day: 12/28/2017	Date of Weekly List: 12/29/2017
Reference number:	SG100001931			
Nominator:	State			
Reason For Review	:			
X Accept	Return _	Reject12/2	<u>26/2017</u> Date	
Abstract/Summary Comments:	All procedural requirements have been met; The nomination form is adequately documented; The nomination form is technically and professionally correct and sufficient.			
Recommendation/ Criteria	Accept			
Reviewer Edson	Beall	Discipline	Historian	
Telephone		Date		
DOCUMENTATION	l: see attached comme	ents : No see attached SI	_R : No	

If a nomination is returned to the nomination authority, the nomination is no longer under consideration by the

National Park Service.

File Code: 2360

Date: November 8, 2017

J. Paul Loether, Keeper, National Register and National Historic Landmark Programs National Park Service National Register of Historic Places 1849 C St., NW - Mail Stop 7228 Washington, DC 20240

Dear Mr. Loether,

Enclosed please find the following nomination for your consideration for listing in the National Register of Historic Places:

Moose Lake Camp Historic District in Granite County, Montana

The enclosed disks contain the true and correct copy of the National Register nomination for the Moose Lake Camp Historic District for listing in the National Register of Historic Places.

Please be advised that owners and public officials were notified in excess of 45 days prior to the Preservation Review Board meeting. The Review Board unanimously recommended that this property be nominated and I concur with its recommendation.

Thank you for your consideration.

Sincerely,

Jorie Clark

Regional Archaeologist, Delegated Federal Preservation Officer

U.S. Forest Service, Northern Region

Enclosure



