

Emmitt Wirt House (1), view from the southwest, now the supertindent's residence

Jicarilla Apache Historic District Jicarilla Apache Indian Reservation Dulce. N.M.

Mary Velarde, Jicarilla Apache Centennial Commission.

January, 1983.

(Photo 1)



Superintendent's

the south, now old Arts and Crafts Museum.

Jicarilla Apache Historic District, Jicarilla Apache Indian Reservation, Dulce, N.M.

Mary Velarde, Jicarilla Apache Centennial Commission, January, 1983.

(photo 2)



Agency storage facility (20), view from the north, 'dirt path' in foreground.

Jicarilla Apache Historic District, Jicarilla Apache Indian Reservation, Dulce, N.M.

Mary Velarde, Jicarilla Apache Centennial Commission, January, 1983.

(photo3)




Agency Residence (6), view from the south.

Jicarilla Apache Historic District, Jicarilla Apache Indian Reservation, Dulce. N.M.

Mary Velarde, Jicarilla Apache Centennial Commission, January, 1983.

(photo 4)



Agency storage facility (19); storage facility (18) in background;

Jicarilla Apache Historic District, Jicarilla Apache Indian Reservation, Dulce, N.M.

view from northeast.

Mary Velarde, Jicarilla Apache Centennial Commission, January, 1983.

(Photo 5)



Agency Storage facility (19), view from the southeast. Agency Storage facility (3) particially Jicarilla Apache Historic District, Showing. Jicarilla Apache Indian Reservation.

Mary Velarde, Jicarilla Apache Centennial Commission, January, 1983.

(photob)

Dulce, N.M.




Agency Official Residence (5), view from the south.

Jicarilla Apache Historic District, Jicarilla Apache Indian Reservation, Dulce, N.M.

Mary Velarde, Jicarilla Apache Centennial Commission, January, 1983.

(photo ?)



Agency Residence (8), view from the south.

Jicarilla Apache Historic District, Jicarilla Apache Indian Reservation, Dulce, N.M.

Mary Velarde, Jicarilla Apache Centennial Commission, January, 1983.

(photo8)



Agency Residence (7), view from the south.

Jicarilla Apache Historic District, Jicarilla Apache Indian Reservation, Dulce, N.M.

Mary Velarde, Jicarilla Apache Centennial Commission, January, 1983.

(photog)




Agency storage facility (13), view from the south.

Jicarilla Apache Historic District, Jicarilla Apache Indian Reservation, Dulce, N.M.

Mary Velarde, Jicarilla Apache Centennial Commission, January, 1983.

(photo 10)



The Old Warehouse (2), view from the northwest.

Jicarilla Apache Historic District, Jicarilla Apache Indian Reservation, Dulce, N.M.

Mary Velarde, Jicarilla Apache Centennial Commission, January, 1983.

(photoll)



Railroad car on abandoned right-of-way (24);
Park (26) in middleground;
Storage facility (18), center bkgd;
Building (16), bkgd. right.

Jicarilla Apache Historic District, Jicarilla Apache Indian Reservation, Dulce, N.M.

Mary Velarde, Jicarilla Apache Centennial Commission, January, 1983.



Agency storage facility (1), 1; Old Blacksmith shop (1), r; Park (1) in middleground;

Narrow Cauge Street in foreground.

Jicarilla Apache Historic District,

Jicarilla Apache Indian Reservation,

Dulce, N.M.

Mary Velarde, Jicarilla Apache Centennial Commission, January, 1983.

(Photo: 73)



Trailer house (24)
Agency Employee Cottages (担), (日), view
from the northwest.

Jicarilla Apache Historic District, Jicarilla Apache Indian Reservation, Dulce, N.M.

Mary Velarde, Jicarilla Apache Centennial Commission, January, 1983.

photo.14)




Agency Employee Cottage (35) (26) particially the northwest.

Jicarilla Apache Historic District, Jicarilla Apache Indian Reservation, Dulce, N.M.

Mary Velarde, Jicarilla Apache Centennial Commission, January, 1983.

(Photo 15)



Agency Employee Cottage (3), view from the north.

Jicarilla Apache Historic District, Jicarilla Apache Indian Reservation, Dulce, N.M.

Mary Velarde, Jicarilla Apache Centennial Commission, January, 1983.



Agency Employee Cottage (29), view from the northwest.

Jicarilla Apache Historic District, Jicarilla Apache Indian Reservation, Dulce, N.M.

Mary Velarde, Jicarilla Apache Centennial Commission, January, 1983.

(photo 17)