United States Department of the Interior Heritage Conservation and Recreation Service

National Register of Historic Places Inventory—Nomination Form

For HCRS use only received SEP 1 6 1980 date entered APR 1 7 1981

See instructions in *How to Complete National Register Forms*Type all entries—complete applicable sections

<u>1.</u>	Nam	ie		3				
historic		Nanyo Kohatsu Kabushiki Kaisha Ice Storage Building						
and/o	r common		Ice Sto	rage Building				
2.	Loca	ation						
street	t & number					not for publication		
city, t	own			vicinity of	congressional district			
state		ealth of n Mariana		ode county	Tinian	code		
3.	Clas	sifica	tion					
_X t	gory district puilding(s) structure site object	Ownership X public private both Public Acc in proc	quisition ess	Status occupied _X_ unoccupied work in progress Accessible yes: restricted _X_ yes: unrestricted no	Present Use agriculture commercial educational entertainment government industrial military	museum park private residence religious scientific transportation X other: abandoned		
<u>4.</u>	Own	er of	Prope	erty				
name	Governme	nt of the	Northern	n Mariana Islands				
street	t & number							
city, t	own ^{Sa}	ipan		vicinity of	state	Commonwealth of the Northern Mariana Is.		
5.	Loca	ation (of Le	gal Descripti	on			
court	house, regi	stry of deeds	, etc. Dep	partment of Land Mana	ıgement			
street	t & number							
city, t	own	aip <i>e</i> n			state	Commonwealth of the Northern Mariana Is		
6.		resent	tatior	n in Existing	Surveys			
title	N.A.			has this pr	operty been determined e	elegible? yes no		
date			· · · · · · · · · · · · · · · · · · ·		federal sta			
	nitary for a	Irvov rocordo			10derai 5ii	uto tourity total		
		urvey records	·					
city, t	own				state			

7. Description

Condition excellent good fair	deteriorated X_ ruins unexposed	Check oneX unaltered altered	Check oneX original site moved date	
-------------------------------	---------------------------------	------------------------------	-------------------------------------	--

Describe the present and original (if known) physical appearance

The Ice Storage Building is a one story rectangular concrete structure $6\ m$ by 4.3m and 3.7m high.

It is divided into two interior spaces, the one at the entry 1.1 m by 4.5 m and the actual storage area 4.5 m by 9.4 m.

The structure faces north with the entry at the northwest corner. There is only one other original opening which is on the west.

The building was damaged during the war. The west wall and interior wall have been severely damaged. There are two major holes in the roof in the storage room. This shell damage exposes a substantial amount of steel reinforcing.

The flat roof has a hardened 1 cm asphalt/tar pitch covering with precast concrete tiles laid on top.

The front and west exterior walls have a cement mortar wainscot with 1 to 2 mm granite agregate exposed. This finishing material has also been found on structures in Rota.

The building was originally unpainted and remains in that condition.

8. Significance

1400-1499 1500-1599 1600-1699 1700-1799 1800-1899	Areas of Significance—C archeology-prehistoric agricultureX architecture art commerce communications	community planning conservation economics education engineering exploration/settlement	landscape architecture law literature military music philosophy politics/government	religion cup science cup sculpture cup social/ humanitarian cup theater cup other (specify)
Specific dates	circa 1930	Builder/Architect		

Statement of Significance (in one paragraph)

The Ice Storage Building is significant because there are a limited number and type of structures remaining from the Japanese era. It is further significant as the only ice storage building. There are several unique details on the building relating to its use. There are also several details including the wainscot and door canopy which tie the structure in with others in Tinian, Rota, and Saipan.

The building was part of the large Japanese corporation Nanyo Kohatsu Kabushiki Kaisha (N.K.K. or N.K.K.), South Sea Development Company, industrial complex in Tinian. The N.K.K. was primarily involved with the sugar cane industry but also had interests in alcohol manufacture, fishing, and ice manufacture.

9. Major Bibliographical References

Paul B. Souder, Island of Rota; late 1940's; Micronesian Area Research Center. Album of the South Sea Islands; the South Sea Islands Assn; Japan, circa 1940; Photographic Essay.

						2	
10.	Geographical D	ata	NUTTE STATE	。			
Acreage of	of nominated property less that	n 1 acre				· · · · · · · · · · · · · · · · · · ·	
-	le name			ı	Quadrang	le scale $\frac{1:1}{1:1}$	25,000
UMT Refe	rences		D				
A 5 5 Zone	3 5 ₁ 1 9 4 ₁ 0 1 6 5 ₁ 5 2 Easting Northing	1210	Zone	Easting		Northing	
С			D				
E			F	Ш	ليليا		
G			н				
Verbal b	oundary description and justifi	cation From	the road	l on the	north	to 5m bey	ond
struct	ire on other sides.				•		
	tates and counties for propert		state or c	ounty bo	undaries	•	
state	mmonwealth of the	de cou	nty			code	
	rthern Mariana Is. co	de cou	nty	and the state of t		code	Tinian
11.	Form Prepared	Ву					
name/title	Jack B. Jones	Proje	ct Evalu	ator			
organizati	on J.B. Jones, Arcl	nitect, AIA	d	ate Apr	i1, 198	0	
street & n	umber P.O. Box 6277		te	elephone	646-1	101	
city or tov	vn Tamuning,		s	tate	Guam	96911	
12.	State Historic F	Preserva	tion	Offic	er C	ertific	ation
The evalu	ated significance of this property w	ithin the state is:					
	national stat	e <u>V</u> loca	al				
665), I her	signated State Historic Preservation eby nominate this property for incl to the criteria and procedures set	usion in the Natior	nal Register	and certif	fy that it h	as been evalı	
_	oric Preservation Officer signature	// 10	Pangeler				
		/		raic		alia lan	
-	ief, Division of Historic	Preservation	L		date 2	1112180	
A STATE OF THE STA	S use only reby certify that this property is inc	luded in the Natio	nal Register				
The	er Mar Amod		The state of the s	EE S	date	4/17/91	
	of the National Register		The second second	entre de la companya		1111	
Attest:	Patrick Andres				date	1/11/8	
Chief of	Registration	· · · · · · · · · · · · · · · · · · ·			1	7 7 7 7	

United States Department of the Interior Heritage Conservation and Recreation Service

National Register of Historic Places Inventory—Nomination Form

For HCRS use only received date entered AM 17, 1981

Continuation sheet

Item number

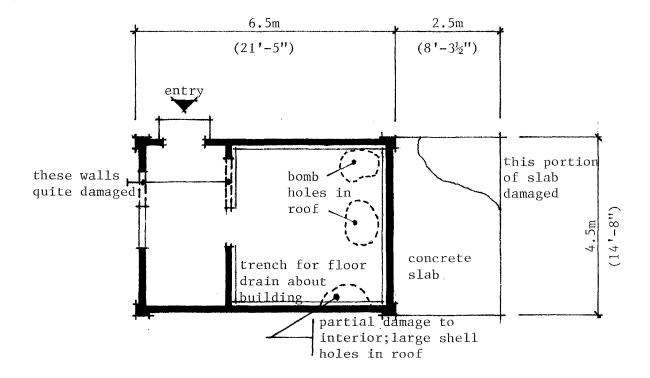
Page

8. Significance:

- 1. Japan seized the Marianas, except for Guam, along with the other German South Sea Islands in October, 1915 and retained them under the Mandates commission of the League of Nations following the Versailles Peace Treaty. During the period from 1922 to 1943 the Japanese South Seas Government maintained a Branch Government in Saipan. In the mid to late 1920's the NKK became very active in Saipan, with some of the major construction in Chalan Kanoa dating from 1928. Major settlements in Rota dated from 1930. Tinian construction was similar to Saipan and Rota.
- The economic organization in the Marianas as in all of the Japanese Mandates were dominated by three large civilian Japanese Corporations: Nanyo Bocki Kaisha, South Seas Trading Company; Nanyo Takushoku Kabushiki Kaisha and Nanyo Kohatsu Kabushiki Kaisha, NKK.
- 3. The NKK was the largest and most influential corporation in the Marianas because it was the most important economic organization in the islands. It operated a system of tenant farming on sugar plantations covering 28, 687 acres. Part of the land was owned by the NKK and part was leased from the native Chamorros. The NKK owned and operated 2 sugar mills on Saipan, I mill on Tinian and 2 on Rota. The Chalan Kanoa area of Saipan was the support base for the major mill on Saipan. Singsong village was the support base for the major mill on Rota. Tinian Village was the support base for the mill on Tinian. The mill capacity for just the two Rota mills was 1,000 tons of sugar cane per day.
- 4. The vast majority of the NKK physical plant was destroyed during World War II.
 Only some of the residential and administrative structures are in use today and
 these are not being used in support of sugar cane or other original NKK enterprises.

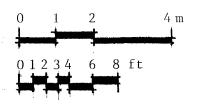
The remaining buildings have all suffered some war damage resulting from the Invasion of U.S. Forces in spring of 1944.





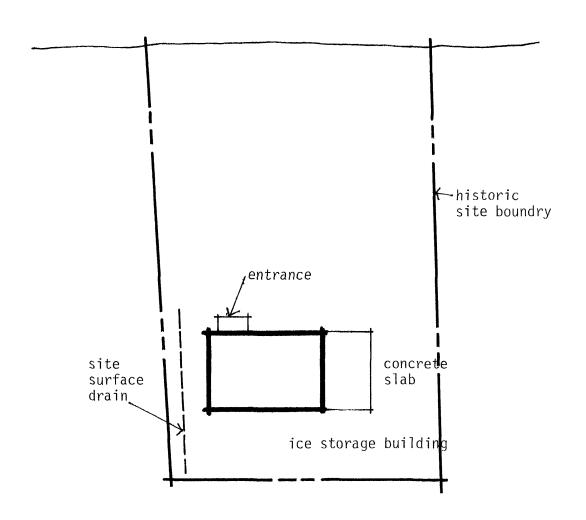
floor plan map no. 3.

ice storage building





coral road



site plan map no. 4 ice storage building





Map No. 1.

ST EDITION - AMS (FEC) ICE STORAGE BUILDING

UTM REFERENCE 55/351940/1655220

TACHUNGNYA



