UNITED STATES DEPARTMENT OF THE INTERIOR NATIONAL PARK SERVICE

NATIONAL REGISTER OF HISTORIC PLACES INVENTORY -- NOMINATION FORM

P	H	0	6	2	8	75	-9	•
OR	NPS		ONL					a
3FC	EIVE		iar 7	•	1979			
	- ' V L	- C	See des	80.00	82978	an barre	i de la com	an a

DATE ENTERED 10-25-

SEE INSTRUCTIONS IN HOW TO COMPLETE NATIONAL REGISTER FORMS TYPE ALL ENTRIES -- COMPLETE APPLICABLE SECTIONS

INAME

HISTORIC

Demopolis Historic Business District AND/OR COMMON

2. LOCATION STREET & NUMBER	J rangely be Resonante	and ded by Capital. and Cedar Dues	and trankle	a Stor,
see continuat	ion sheet		NOT FOR PUBLICATION	
CITY, TOWN			CONGRESSIONAL DIST	RICT
Demopolis		VICINITY OF	7	
STATE Alabama		CODE 01	COUNTY Marengo	code 091
CLASSIFIC	ATION			
CATEGORY	OWNERSHIP	STATUS	PRES	SENTUSE
X_DISTRICT	PUBLIC	X_OCCUPIED	AGRICULTURE	MUSEUM
BUILDING(S)	APRIVATE	UNOCCUPIED	XCOMMERCIAL	PARK
STRUCTURE	BOTH	WORK IN PROGRESS	EDUCATIONAL	

4 OWNER O	DF PROPERTY	,	······	
	BEING CONSIDERED	X YES: UNRESTRICTED	INDUSTRIAL MILITARY	TRANSPORTATION OTHER:
OBJECT	IN PROCESS	YES: RESTRICTED	GOVERNMENT	SCIENTIFIC
SITE	PUBLIC ACQUISITION	ACCESSIBLE	ENTERTAINMENT	RELIGIOUS
		-WORK IN FRUGRESS	EDUCATIONAL	PRIVATE RESIDENT

NAME

SEE CONTINUATION Sheet STREET & NUMBER

CITY, TOWN

VICINITY OF

STATE

5 LOCATION OF LEGAL DESCRIPTION

COURTHOUSE, REGISTRY OF DEEDS, ETC.

Marengo County Courthouse

STREET & NUMBER

CITY, TOWN Linden

STATE Alabam

6 REPRESENTATION IN EXISTING SURVEYS

TITLE

none

DATE

___FEDERAL ___STATE ___COUNTY ___LOCAL

DEPOSITORY FOR SURVEY RECORDS

CITY, TOWN

STATE

DESCRIPTION

CHECK ONE CONDITION _XORIGINAL SITE ___DETERIORATED ___UNALTERED ___EXCELLENT X_ALTERED ___MOVED _XGOOD __RUINS DATE. ___UNEXPOSED __FAIR

DESCRIBE THE PRESENT AND ORIGINAL (IF KNOWN) PHYSICAL APPEARANCE

The Demopolis Historic Business District contains 56 structures within portions of a seven-block area comprising the town's commercial center and the adjacent Confederate Park (NRHP: 10/29/75).

The boundaries were drawn to include those structures built prior to 1930 which were historically important to the town's economy as well as architecturally significant as examples of period commercial styles. The buildings fall into five categories determined by their period appearance and visual significance: eight structures, or 14%, built during the post-Civil War period (1867-1872); thirty-one structures, or 56%, from the late-19th century (1880-1889), twelve structures, or 21%, from the early 20th century (1900-1928); four structures, or 7% built after 1930; and one non-contributing structure, or 2%, built in an earlier period but remodeled in a contemporary style.

The district is bounded by Confederate Park (NRHP 10/29/75) on the northwest and roughly by those streets (Capitol on the north, Cedar on the east, Franklin on the south, and Main on the west) which separate the commercial and residential areas of town. The portions within this area which have been omitted contain non-adjacent and non-clustered commercial buildings from a later period or scattered residential structures. The two buildings (16 and 17) dating from around 1940 were included because they adjoin another district structure, and though given this approximate date by local sources, maintain the appearance of the early-20th century buildings. At the western end of Washington Street, just a block away from the Tombigbee River, are four contributing structures, including three turn-of-the-century commercial buildings and a late-19th century residence, nominated because they are the only other cluster of period structures in the area. They were not joined to the main portion of the district originally because of a number of intrusions which drastically destroy the feeling of continuity. These intrusions have been included in the district.

The area forms an excellent visual representation of a small town commercial district, with the size, scale, and building material of the structures drawing them into a cohesive unit. The district is composed of an even distribution of one- and two-story structures, except for the Mayer Brothers-Robertson Banking Company (1) and a portion of the McClelland Block (49) which are three stories. The large majority of structures (82%) are brick or brick veneer, another significant group (12%) are brick faced with stucco, and the remainder (6%) are stone or frame. In the main portion of the district, the buildings are evenly spaced in portions of a five-block area, with only an occasional alley or vacant lot dividing them.

CHECK ONE

FHR-8-300A (11/78)

UNITED STATES DEPARTMENT OF THE INTERIOR HERITAGE CONSERVATION AND RECREATION SERVICE

NATIONAL REGISTER OF HISTORIC PLACES INVENTORY -- NOMINATION FORM

FOR HCRS USE ONLY RECEIVED

DATE ENTERED.

CONTINUATION SHEET

ITEM NUMBER 2 PAGE 1

The area is roughly bounded by Capitol Street on the north, Cedar Avenue on the east, Franklin Street on the south, and Desnonette Avenue on the west.

UNITED STATES DEPARTMENT OF THE INTERIOR NATIONAL PARK SERVICE

NATIONAL REGISTER OF HISTORIC PLACES INVENTORY -- NOMINATION FORM

CONTINUATION SHEET

Robertson Banking Company P. O. Box 429 Demopolis, Alabama

T. M. Culpepper P. O. Box 610 Demopolis, Alabama

Bates Bell 207 West Decatur Street Demopolis, Alabama

Commercial National Bank P. O. Drawer 280 Demopolis, Alabama

George Williams 101 West Capitol Street Demopolis, Alabama

Bert Rosenbush Route 1, Box 159 Demopolis, Alabama

Mrs. W. P. Breen P. O. Box 141 Demopolis, Alabama

Jimmy Dollar P. O. Box 932 Demopolis, Alabama

J. T. Johnson P. O. Box 793 Demopolis, Alabama

Mrs. Sarah L. Eastman 3531 Bridlewood Drive Montgomery, Alabama 36111 ITEM NUMBER 4 PAGE

Mr. and Mrs. W. C. Eppes 1864 Robinson Hill Road Montgomery, Alabama 36104

1

M. G. McCants P. O. Box 768 Demopolis, Alabama

Mrs. Margaret D. Parker 110 Lake Lane Demopolis, Alabama

C. E. Allen, Jr., Guardian Mary Elizabeth Allen Route 1, Box 276 Gallion, Alabama 36742

Mrs. Vera C. Armstead 500 B. North Main Street Demopolis, Alabama

Don McGee P. O. Box 506 Demopolis, Alabama

John C. Webb Estate P. O. Drawer 10 Demopolis, Alabama

John Selby 306 North 90th Street Birmingham, Alabama 35206

Ronald Kolter 3237 Ridgley Drive Birmingham 35243

Mrs. Nettie Richards P. O. Box 1127 Montgomery, Alabama 36102

FOR NPS USE ONLY RECEIVED MAR 7 1979 DATE ENTERED

UNITED STATES DEPARTMENT OF THE INTERIOR NATIONAL PARK SERVICE

NATIONAL REGISTER OF HISTORIC PLACES INVENTORY -- NOMINATION FORM

CONTI	NU	ATIO	N SH	IEET
-------	----	------	------	------

J. Brock McLeod P. O. Drawer M Demopolis, Alabama

Don Lowe P. O. Box 428 Demopolis, Alabama

Ralph Froshin Froshin's Department Store 68 Broad Street Alexander City, Alabama 35010

Milton Long Estate c/o Mrs. Helen Levi 3384 McGehee Road Montgomery, Alabama 36111

Milton Long Estate c/o Mrs. Harold Marx 1465 Claibourne Towers Canal Street New Orleans, Louisiana 70100

David Lett The Cove Demopolis, Alabama

Dr. William Hill Clover Ridge Drive Demopolis, Alabama

Arthur Cole P. O. Box 164 Demopolis, Alabama

Ed Kyser P. O. Box 340 Demopolis, Alabama

FOR NPS USE ONLY	<u>ې</u>
RECEIVED MAR 7 1979	1 A 1 A 1 A
DATE ENTERED	

ITEM NUMBER 4 PAGE

Wallace Raines 1104 Lake Lane Demopolis, Alabama

2

W. H. Traeger P. O. Box 135 Demopolis, Alabama

Mrs. Robert Jones, Sr. 807 East Jackson Street Demopolis, Alabama

Clinkscales, Webb and Miller P. O. Box 747 Demopolis, Alabama

Cox Webb 801 South Main Street Demopolis, Alabama

Will Moore 403 South Ash Street Demopolis, Alabama

Emanuel Coleman 402 East Perry Street Demopolis, Alabama

Henry Webb Capitol Street Demopolis, Alabama

Mem Stewart Webb c/o Webb Studio Washington Street Demopolis, Alabama

Wayne Williamson Box 1 Gallion, Alabama 36742

HR-8-300A 11/78)

> UNITED STATES DEPARTMENT OF THE INTERIOR HERITAGE CONSERVATION AND RECREATION SERVICE

NATIONAL REGISTER OF HISTORIC PLACES INVENTORY -- NOMINATION FORM

ITEM NUMBER 4 PAGE 3

Mr. and Mrs. Ben George 400 South Strawberry Street Demopolis, Alabama

Braswell, Inc. c/o Mr. Cruise Braswell Drawer B Demopolis, Alabama

Mrs. C. S. Reynolds P. O. Box 216 Demopolis, Alabama

CONTINUATION SHEET

Mrs. James W. Bird RFD 1, Box 311 Forkland, Alabama 36740

Homer Tierce 211 Washington Demopolis, Alabama

T. M. Culpepper, III address already given

Wayne Williamson 1904 Marengo Drive Demopolis, Alabama

Mrs. Leslie Crockette 209 South Walnut Street Demopolis, Alabama

Mrs. W. C. Glover Southmont Drive Demopolis, Alabama

Howard Parr Chevron Oil Station Highway 80 Demopolis, Alabama

THE ZIP CODE FOR DEMOPOLIS, ALABAMA IS 36732

City of Demopolis (Mayor Hugh Allen, Jr.) P. O. Box 580 Demopolis, Alabama (Owner of previously registered Confederate Park)

FOR HCRS USE ONLY

RECEIVED

DATE ENTERED.

> UNITED STATES DEPARTMENT OF THE INTERIOR NATIONAL PARK SERVICE

FC	DR	NP	sυ	SE	ON	LY	
----	----	----	----	----	----	----	--

RECEIVED MAR 7 1979

NATIONAL REGISTER OF HISTORIC PLACES INVENTORY -- NOMINATION FORM

DATE ENTERED

CONTINUATION SHEET ITEM NUMBER 7 PAGE 1

Architecturally, the structures bear distinctive details depicting the various period styles as well as the ongoing physical development of the town. Those from the early period (1867-1872) are generally noted for their simple decorative elements, such as dentilled cornices, segmental and round arches, and cast iron posts. The Ace Hardware Stores (24 and 25) and the A. W. Cooper Dry Goods Store (33) are good examples from this group.

The large number of structures (31) built during the late 19th century (1880-1889) are generally characterized by their elaborate Victorian decorative features or their impressive size. In the smaller structures, this ranges from the segmental parapets of the Jeans & Things building (10) to the ornamental brickwork and Palladian window of the McGrath Building (27). In addition, the five-bay McClelland Block (49) and the three-story Mayer Brothers-Robertson Banking Company (1) are excellent examples of the period's tendency toward extravagant size.

The early 20th century structures, for the most part, retain some of the Victorian features, such as parapets and arches, but they are given a restrained rather than ornate treatment. Most of them (structures 14-15 and 18-22) are clustered at the eastern end of the district, as this was the last area of town to be developed.

Of the five structures which were built or altered after 1930, only three fail to blend into the district. The two buildings (16 and 17) dating from around 1940 retain the simple, clear cut lines of the early 20th century buildings and, therefore, are considered to be contributing elements. However, the alteration of the Alabama Employment Office (5) in the 1950's destroyed its period appearance, though not to a detractive degree. Since it maintains the scale of the other buildings, it has been categorized as non-contributing rather than intrusive. Though other structures have been given modern display windows or facade coverings, these alterations do not destroy their architectural integrity. A number of property owners have recently expressed an interest in returning their structures to their original appearances. The Merchants Grocery Company-Rosenbush Furniture building (44) is a particularly impressive example of a restoration which was completed in January, 1979.

UNITED STATES DEPARTMENT OF THE INTERIOR NATIONAL PARK SERVICE

NATIONAL REGISTER OF HISTORIC PLACES INVENTORY -- NOMINATION FORM

FOR NPS USE ONLY	
RECEIVED MAR ? 1.	
DATE ENTERED	

CONTINUATION SHEET

ITEM NUMBER 7 PAGE 2

STRUCTURES WHICH CONTRIBUTE TO THE CHARACTER OF THE DISTRICT:

- 1. Mayer Brothers-Robertson Banking Company (North Walnut Avenue): 1897; 3 stories, brick, 3-bay facade; slight Sullivanesque influence appears in the vertical divisions of the windows, the semi-circular stilted arches, and the terra cotta ornamentation of the arches and medallions; one-story classical gallery, broken-pedimented entrance, and multi-pane windows are the result of 1975 renovations.
- 2. Mayer Brothers-Culpepper Electric Company (North Walnut Avenue): 1897; 2 stories, brick, 4-bay facade, prominent stone lintels and sills; 2nd-story balcony, multi-pane windows, and ground-floor alterations are the result of 1975 renovations.
- 3. Mayer Brothers-Spight's (North Walnut Avenue): 1900; 2 stories, brick, 5-bay facade, segmental-arched elongated windows; remodeled 1977.
- 4. Eddins Realty (North Walnut Avenue): c. 1900; 2 stories, stone, 3-bay facade, recessed entrance, oversized transom.
- John F. Taylor Law Office (North Walnut Avenue): 1894; 2 stories, brick, 3-bay facade, decorative brick cornice, decorative window caps, oversized transom.
- 7. George Building-Cato's (East Washington Street): 1880; 2 stories, brick faced with stucco, 7-bay facade, segmental-arched windows and parapet; entrance remodeled.
- Knight's Ladies Fashions and Yelverton T.V. Service (East Washington Street):
 c. 1881; 1 story, brick, 2 bays, recessed entrance; entrance remodeled.
- 9. David Lee's (East Washington Street): c. 1880; 1 story, brick faced with stucco, 2 bays, 2 recessed entrances; facade remodeled c. 1940.
- 10. Jeans and Things (East Washington Street): c. 1892; 1 story, brick, single bay, segmental-arched parapet; facade remodeled.

UNITED STATES DEPARTMENT OF THE INTERIOR NATIONAL PARK SERVICE

NATIONAL REGISTER OF HISTORIC PLACES INVENTORY -- NOMINATION FORM

	1	AR Z	197	79
RECEN	VED "	1.41		
	* - 12			

DATE ENTERED

FOR NES LICE ONLY

CONTINUATION SHEET

ITEM NUMBER 7 PAGE 3

- 11. Business Equipment (East Washington Street): c. 1892; l story, brick, single bay, segmental-arched parapet; facade remodeled.
- Dr. William Hill Office and Hairoscope Unisex Hair Styles (East Washington Street): c. 1892; 1 story, brick faced with stucco, single bay; facade remodeled.
- 13. Cole Jewelry (East Washington Street): c. 1892; 1 story, brick, single bay, decorative brick cornice, large transom.
- 14. Levy's (East Washington Street): 1928; 2 stories, brick; 3 major bays, flat parapet, plain stone trim surrounding second floor windows, recessed entrances; entrance remodeled.
- 15. Demopolis Printing Company (North Strawberry Avenue): c. 1900; 1 story, brick faced with stucco, 4-bay facade, segmental-arched windows and door.
- 16. Vacant Structure (North Strawberry Avenue): c. 1940; 1 story, brick, 2-bay facade.
- 17. Fred's Annex (North Strawberry Avenue): c. 1940; 1 story, brick, single bay, recessed entrance.
- 18. Fred's (East Washington Street): c. 1916; 2 stories, brick, 3-bay facade, pedimented parapet, semi-circular arch at attic level of center bay, flat-headed windows; entrance remodeled.
- 19. Fred's (East Washington Street): c. 1924; 1 story, brick, pedimented parapet; entrance remodeled.
- 20. Fred's (East Washington Street): c. 1924; 1 story, brick, flat roof, facade bricked over.
- 21. Poe's Electronic Parts Company (East Washington Street): c. 1918; 2 stories, brick, recessed corner entrance with pressed-tin ceiling, flat-headed windows, brick cornice, stone sills and stringcourse.

UNITED STATES DEPARTMENT OF THE INTERIOR NATIONAL PARK SERVICE

NATIONAL REGISTER OF HISTORIC PLACES INVENTORY -- NOMINATION FORM

FOR NPS USE ONLY	
RECEIVED	9
DATE ENTERED	

CONTINUATION SHEET

ITEM NUMBER 7 PAGE 4

- 22. Pepsi Cola Warehouse (East Washington Street): c. 1924; 1 story, brick faced with stucco, 3-bay facade, flat parapet; ground floor entrance remodeled.
- Reffett's and O.K. Barber Shop (North Strawberry Avenue): 1872; 2 stories, brick, 7-bay facade; facade and 4 of 10 side bays re-bricked c. 1930; entrance remodeled.
- 24. Ace Hardware (North Strawberry Avenue): 1869; 2 stories, brick faced with stucco, 4-bay facade, second floor windows covered, oversized transom, free-standing cast-iron posts, suspended awning.
- 25. Ace Hardware (North Strawberry Avenue): 1869; 2 stories, brick, 4-bay facade, decorative brick cornice, second floor windows covered, oversized transom, recessed entrance, suspended awning.
- 26. Traeger's Bakery (North Strawberry Avenue): c. 1898; 2 stories, brick, 2 major bays, segmental-arched windows, decorative brick cornice, 2 entrances, slight S-curved shed-awning.
- 27. McGrath Building (North Strawberry Avenue): 1896; 2 stories, brick, 3-bay facade, parapet with entablature, decorative brick cornice, Palladian window at second floor, oversized transom, recessed entrance, S-curved shed awning; currently vacant.
- Vacant Structure (North Strawberry Avenue): c. 1898; 1 story, brick,
 4 bays, decorative brick cornice, shed awning.
- 29. Vacant Structure (North Strawberry Avenue): c. 1898; 1 story, brick, 2 bays, shed awning.
- 30. Coleman Cleaners (North Strawberry Avenue): c. 1867; 1 story, brick, single bay, segmental-arched entrance.
- 31. Strawberry Hill Restaurant, Wigs and Gifts, Vacant Structure, and Coleman Cleaners (North Strawberry Avenue): c. 1867; 1 story, brick, 4 major bays, dentilled cornice, shed awning over 3 bays.

UNITED STATES DEPARTMENT OF THE INTERIOR NATIONAL PARK SERVICE

NATIONAL REGISTER OF HISTORIC PLACES INVENTORY -- NOMINATION FORM

FOR NPS USE ONLY	
مې د د د در کالیونې د د د د	
RECEIVED 197	9
DATE ENTERED	

CONTINUATION SHEET

ITEM NUMBER 7 PAGE 5

- 32. Pat's Appliances (North Strawberry Avenue): 1867; 1 story, brick, 2 bays, dentilled cornice, recessed entrance, slight S-curved awning.
- 33. A. W. Cooper Dry Goods and Groceries (North Strawberry Avenue): c. 1867; 2 stories, brick, decorative brick cornice, segmental-arched window and door at second level, entrance covered; currently vacant.
- 34. Bailey Drug Store-Froshin's (East Washington Street): c. 1870; 2 stories, brick; facade remodeled.
- 35. Lowe Jewelry and Froshin's (East Washington Street): c. 1884; 1 story, brick, 2 bays; facade remodeled.
- 36. Fashion Fabrics and Western Auto (East Washington Street): c. 1884; 1 story, brick, 3 bays, decorative brick cornice; entrance remodeled.
- 37. Parr Building-Spight's (East Washington Street): c. 1884; 1 story, brick, 2-bay facade, large recessed panels at attic level, dentilled cornice, second floor destroyed by fire 1929; entrance remodeled.
- 38. Parr Building-Spight's (East Washington Street): c. 1884; 2 stories, brick, 4-bay facade, decorative brick parapet and moulding, slender pilasters surround flat-headed windows; entrance remodeled.
- 39. Webb Building-Braswell Hardware (East Washington Street): 1909; 2 stories, brick, decorative brick cornice, segmental-arched windows; original parapet removed; entrance remodeled.
- 40. Marx Building-Robertson Banking Company-Trade and Traffic (East Washington Street): c. 1884; 2 stories, brick; pedimented parapet and two Doric columns in antis added 1925; entrance remodeled.
- 41. Marx Warehouse (North Walnut Avenue): c. 1884; 2 stories, brick, 4-bay facade, segmental-arched windows and double door; currently vacant.
- 42. Marx Warehouse (North Walnut Avenue): c. 1884; 1 story, brick, 3-bay facade, segmental-arched windows and double door; currently vacant.

UNITED STATES DEPARTMENT OF THE INTERIOR NATIONAL PARK SERVICE

NATIONAL REGISTER OF HISTORIC PLACES **INVENTORY -- NOMINATION FORM**

FOR NP					
RECEIV	٠.	TAT	27	1	197
RECEIV	ΕĎ)	•		101

DATE ENTERED

CONTINUATION SHEET

PAGE 6 ITEM NUMBER 7

- Merchants Grocery Warehouse (North Walnut Avenue): c. 1896; 1 story, brick, 43. 3 bays, pressed-tin ceiling on southern section; currently vacant.
- Merchants Grocery Company-Rosenbush Furniture (North Walnut Avenue): 44. c. 1896; 2 stories, brick, 3-bay facade, parapet, metal cornice, decorative brick moulding, segmental-arched windows, oversized transom; restoration completed January, 1979.
- 45. Allen-Norwood Building (West Washington Street): 1898; 2 stories, brick, 3-bay facade, modillioned and dentilled cornice; large elliptical arches. multi-pane windows and transoms at second level, large transom at ground level: currently occupied by Spiller Furniture Company and Rutledge Drugs.
- 46. Magnolia Flower Shop (West Washington Street): 1897; 2 stories, brick, 3-bay facade, decorative window caps, cornice, and medallions; entrance remodeled.
- J.H. Jr.'s Factory Outlet (West Washington Street): c. 1897; 2 stories, 47. brick, 3-bay facade, flat-headed windows and attic vents, decorative brick cornice; entrance remodeled.
- Webb Studio (West Washington Street): 1897; 2 stories, brick, 3-bay 48. facade, prominent lintels and sills surrounding second floor windows and attic vents; recessed entrance remodeled.
- McClelland Block (West Washington Street): c. 1895; originally 2 stories, 49. brick, 5 separate bays, original facade featured variety of decorative brick elements; 2 western bays drastically altered (possibly rebuilt) c. 1928, now 3 stories and faced with stucco; center and 2 eastern bays remain very nearly intact; currently occupied by Demopolis Inn, Demopolis Inn Barber Shop, Demopolis Inn Restaurant and McCant's Insurance, vacant section, and Breen Realty.

HR-8-300A

UNITED STATES DEPARTMENT OF THE INTERIOR HERITAGE CONSERVATION AND RECREATION SERVICE

NATIONAL REGISTER OF HISTORIC PLACES INVENTORY -- NOMINATION FORM

FOR HCRS USE ONLY

RECEIVED

DATE ENTERED.

CONTINUATION SHEET

ITEM NUMBER 7 PAGE 7

- 50. Lyon-Tierce House (West Washington Street): c. 1891; l story, frame, 5-bay facade, pyramidal roof, center hipped-roof porch with four tapered wooden columns resting on brick piers, brick foundation, full basement.
- 51. Winn-Culpepper Warehouse (West Washington Street): c. 1894-late 1920's; four major one-story segments joining smaller two-story sections at center and eastern end, brick, panelled facade, segmental- and round-arched openings.
- 52. McKinley Carriage and Black Smith Shop (West Washington Street): c. 1909; one-story, two major bays, western section has concrete block supports and recessed tin panels, gabled roof, flat-headed floor-length windows; eastern section has brick siding, flat roof with panelled brick parapet, segmentalarched windows.
- 53. Bird Shop (West Washington Street): c. 1897; one-story brick commercial structure; drive-through section added on front c. 1924 for use as a service station; eastern half of this section closed-in.
- 54. Crockette Building (North Strawberry Street): early 20th century; one-story, brick, corbeled brick parapet, arched openings (Now H.R. Block).
- 155. Confederate Park (bounded by Main, Capitol, Walnut and Washington): this park was listed in the National Register of Historic Places 10/29/75.

NON-CONTRIBUTING STRUCTURES

- 5. Alabama Employment Office (North Walnut Avenue): 1907; two stories, stone, recessed entrance; renovations c. 1956 resulted in contrasting horizontal metal louvers and vertical rough-cut stone elements.
- 57. Chevron Oil Station (North Washington Street): c. 1940; one-story, concrete block, stucco.
- 56. J.M.W. Factory Outlet (West Washington Street): c. 1940; one-story, brick, with stucco, flat roof.

8 SIGNIFICANCE

PERIOD	AF	REAS OF SIGNIFICANCE CH	IECK AND JUSTIFY BELOW	
PREHISTORIC	ARCHEOLOGY-PREHISTORIC	COMMUNITY PLANNING	LANDSCAPE ARCHITECTURE	RELIGION
1400-1499	ARCHEOLOGY-HISTORIC	CONSERVATION	LAW	SCIENCE
1500-1599	AGRICULTURE	ECONOMICS	LITERATURE	SCULPTURE
160 0-16 99	XARCHITECTURE	EDUCATION	MILITARY	SOCIAL/HUMANITARIAN
1700-1799	ART	ENGINEERING	MUSIC	THEATER
1800-1899	X_COMMERCE	EXPLORATION/SETTLEMENT	PHILOSOPHY	TRANSPORTATION
, 900-	COMMUNICATIONS	INDUSTRY INVENTION	-POLITICS/GOVERNMENT	-OTHER (SPECIFY)
PECIFIC DAT	ES 1867-1928	BUILDER/ARCH	HITECT	·

TATEMENT OF SIGNIFICANCE

As the principal trading center of Marengo County, Demopolis contains the area's most important commercial establishments. The business district, adjoining the east and south sides of Confederate Park (NRHP 10/29/75) encompasses 56 structures within portions of a seven-block area.

. The buildings are primarily one- and two-story brick structures dating from around 1867 to 1940, with the majority of them depicting the late-19th century commercial style. In spite of some facade alterations, the district retains its period character, and several local businessmen have begun a movement to restore the structures to their original styles.

Demopolis is located in Marengo County, in the fertile Black Belt region of westcentral Alabama. It was settled in 1818 by a group of 300 French refugees, who deserted the community within a year after learning that they had settled on the wrong tract of land. A group of Americans then occupied the site, and in 1819 they mapped the town in the north-south grid pattern that has been maintained to the present. Located at the confluence of the Warrior and Tombigbee rivers, Demopolis quickly emerged as a significant trading center during the ensuing plantation era. A number of antebellum structures remain in the town, though none of them are located in the business district.

With the economic upheaval of the Civil War, the town's commercial activity virtually halted. Trading gradually increased during the immediate post-war years, bringing a resulting increase in construction. Eight buildings, concentrated at the eastern end of the district along Strawberry Avenue, date from this period (1867-1872) and are generally characterized by their simple facade treatments. In addition, several businesses were established at this time which have continued to operate in modern times, though not in their original structures. These include the Braswell Hardware Store, the Mayer Brothers merchandising enterprise, the Robertson Banking Company, and the Demopolis Inn.

By the 1880's, the South had recovered from the economic unrest of the Civil War and Reconstruction years and entered a period of prosperity which lasted until the 1929 depression. The return of "good times" to Demopolis was evident by 1885, HR-8-300A

UNITED STATES DEPARTMENT OF THE INTERIOR HERITAGE CONSERVATION AND RECREATION SERVICE

NATIONAL REGISTER OF HISTORIC PLACES INVENTORY -- NOMINATION FORM

FOR HCRS USE ONLY RECEIVED

DATE ENTERED.

DATE ENTERED

CONTINUATION SHEET

ITEM NUMBER 8 PAGE 2

when the town enjoyed regularly scheduled steamboat and railroad transportation systems and the recently installed electricity and water works. More important, though, was the great change in the physical appearance of the downtown area during the two decades preceeding the turn of the century. Thirty-one buildings, forming the bulk of the district, remain from the period between 1880 and 1889. Generally characterized by their ornamental elements or their impressive size, they represent the ongoing significance of this rural community as a trading center and the Victorian period's tendency toward extravagance.

The economy continued to thrive into the late 1920's, with several structures (11) dating from after the turn of the century. 1928 marked the peak of the town's prosperity, with the construction of the large Levy's (14) store and the completion of a street paving program begun three years earlier. With the severe depression of 1929, though, commercial activity slowed to a standstill and many businesses closed for almost a decade.

The historic district has changed very little since 1928, with two structures built after that date maintaining the appearance of the older buildings and only two structures constructed which detract from the district. Other buildings have changed hands several times and had their ground floors modernized, but structural alterations have been minimal. Only one building, the Alabama Employment Office (5), has lost its period integrity to a contemporary facade. Today Demopolis continues to serve as the principal trading center for the surrounding agricultural area, and the district maintains the ambience of its most prosperous period.

MAJOR BIBLIOGRAPHICAL REFERENCES

Birmingham News. September 7, 1903.

Demopolis Express. January 24-April 4, 1895.

Demopolis Press. Trade Edition, December, 1895.

and a second			والمكارك والمساقية فبالكروال كالمكاف فالمعاوي ومعاقب ويعاقبه ويراد	
10 GEOGRAPHICAL DATA	4		•	1.
ACREAGE OF NOMINATED PROPERTY	17 acres	ranita da serie de la serie La serie de la s		
QUADRANGLE NAME <u>Demopolis</u>	Quadrangle		QUADRANGLE SCALE	:24000
	THING		ING NORTHI	NG
ELLI LILLI LL	Lilii	FLI L		
GLI LIIIII		нЦЦ Ц		
VERBAL BOUNDARY DESCRIPTION	······································		·	
see continuation sheet.	на селото на М ^а ла Спорт			••••
LIST ALL STATES AND COUNT	IES FOR PROPERTIE	S OVERLAPPING ST	ATE OR COUNTY BOUN	IDARIES
STATE	CODE	COUNTY		CODE
STATE	CODE	COUNTY		CODE
			·····	
FORM PREPARED BY				
NAME / TITLE	,			·
Sally Moore			DATE	
Alabama Historical Commiss	ion		February 28	1070
STREET & NUMBER	1011		TELEPHONE	. 1979
725 Monroe Street			(205) 832-6	621
CITY OR TOWN			STATE	,
Montgomery				6130
12 STATE HISTORIC PRE	SERVATION	OFFICER CE	ERTIFICATION	N
THE EVALUATED	SIGNIFICANCE OF T	HIS PROPERTY WITH	IIN THE STATE IS:	
NATIONAL	STATE	<u>~</u>	LOCAL	
As the designated State Historic Preservat	ion Officer for the Nat	ional Historic Preserv	ation Act of 1966 (Public	c Law 89-665), I
hereby nominate this property for inclusion		gister and certify that	it has been evaluated a	according to the
criteria and procedures set forth by the Na	tional Park Service.	~ ~	0	
STATE HISTORIC PRESERVATION OFFICER SIG	SNATURE This	13 Apuro	and . K	
TITLE ZHPO			DATE Marc	45,1979
FOR NPS USE ONLY		<u>.</u>		w 5, / 6 6 /
I HEREBY CERTIFY THAT THIS PROPE	RTY IS INCLUDED IN	THE NATIONAL REC	GISTER	
		-	DATE	
KEEPER OF THE NATIONAL REGIS	TER		DATE	
CHIEF OF REGISTRATION				
				•

UNITED STATES DEPARTMENT OF THE INTERIOR NATIONAL PARK SERVICE

NATIONAL REGISTER OF HISTORIC PLACES INVENTORY -- NOMINATION FORM

FOR NPS USE ON	LY
RECEIVED AR ?	1979
DATE ENTERED	

CONTINUATION SHEET

ITEM NUMBER 9 PAGE 2

Demopolis Times. Industrial Issue, October 13, 1910; Anniversary Edition, January 5, 1956; October 14, 1967; July 17, 1975.

Hinson, Minnetta Kathryn. "The History of Marengo County, Alabama." Unpublished pamphlet, University of Alabama, November 23, 1944.

Montgomery Advertiser-Journal. Alabama Sunday Magazine, October 15, 1967.

Montgomery Alabama Journal. March 8, 1941.

Owen, Thomas McAdory. <u>History of Alabama and Dictionary of Alabama Biography</u>, Vols. I & II. Chicago: The S. J. Clarke Publishing Company, 1921.

Records of conveyance. Marengo County Courthouse, Linden, Alabama.

Sanborn Fire Insurance Maps. Demopolis, Alabama, 1891, 1897, 1903, 1909, 1924.

Selma Times-Journal. Centennial Edition, November 2, 1927.

Smith, Winston. "Early History of Demopolis." Alabama Review, April, 1956.

Tharin's Marengo County Directory for 1860-61. Reproduced by the Marengo County Historical Society, Demopolis, Alabama, 1973.

HR-8-300A

11/78

UNITED STATES DEPARTMENT OF THE INTERIOR HERITAGE CONSERVATION AND RECREATION SERVICE

NATIONAL REGISTER OF HISTORIC PLACES INVENTORY -- NOMINATION FORM

FOR HCRS USE ONLY

RECEIVED

DATE ENTERED

CONTINUATION SHEET

ITEM NUMBER 10 PAGE 1

Beginning at the southeast corner of the intersection of Capitol Street and Walnut Avenue, proceed in an easterly direction approximately 150 feet along the southern boundary of Capitol Street; thence in a southerly direction approximately 145 feet along the rear property lines of the structures facing Walnut Avenue; thence in an easterly direction approximately 148 feet to the western boundary of Strawberry Avenue; thence in a southern direction approximately 15 feet along said boundary line; thence in an easterly direction approximately 136 feet; thence in a southerly direction approximately 205 feet to the southern boundary of Washington Street; thence in an easterly direction approximately 210 feet along said boundary line to the southwestern corner of the intersection of Washington and Cedar Avenue; thence in a southerly direction approximately 95 feet along the western boundary of Cedar Avenue; thence in a westerly direction approximately 150 feet along the rear property lines of the structures facing Washington Street; thence in a southerly direction approximately 200 feet along the rear property lines of the structures facing Strawberry Avenue to the northern boundary of Franklin Street; thence in a westerly direction approximately 145 feet along said boundary line to the northeastern corner of the intersection of Franklin and Strawberry; thence in a northerly direction approximately 59 feet along the eastern boundary of Strawberry Avenue; thence in a westerly direction approximately 208 feet; thence in a southerly direction approximately 60 feet along the rear property lines of the structures facing Walnut to the northern boundary of Franklin; thence in a westerly direction approximately 341 feet along said boundary line; thence in a northerly direction approximately 148 feet along the rear property lines of the structures facing Walnut; thence in a westerly direction approximately 145 feet along the rear property lines of the structures facing Washington to the eastern boundary of Main Avenue; thence in a northerly direction approximately 25 feet along said boundary line; thence in a westerly direction approximately 705 feet to the eastern boundary of Desnonette Avenue; thence in a northerly direction approximately 115 feet along said boundary line to the southeastern corner of the intersection of Desnonette and Washington, thence in an easterly direction approximately 328 feet along the southern boundary of Washington to the southeast corner of the intersection of Washington Street and Commissioners Avenue; thence in a northerly direction approximately 155 feet along the eastern boundary of Commissioners; thence in an easterly direction approximately 194 feet along the rear property lines of the structures facing Washington; thence in a southerly direction approximately 88 feet to the northern boundary of Washington; thence in an easterly direction approximately 90 feet to the northwest corner of the intersection of Main Avenue and Washington Street; thence in a northeasterly direction approximately 100 feet across Main Avenue to the northeast corner of the intersection of Main Avenue and Washington Street; thence in a northerly direction approximately 285 feet along the western boundary of Main Avenue to the southern boundary of Capitol Street; thence in an easterly direction approximately 350 feet along said boundary to the point of beginning.

HR-8-300A

11/78)

UNITED STATES DEPARTMENT OF THE INTERIOR HERITAGE CONSERVATION AND RECREATION SERVICE

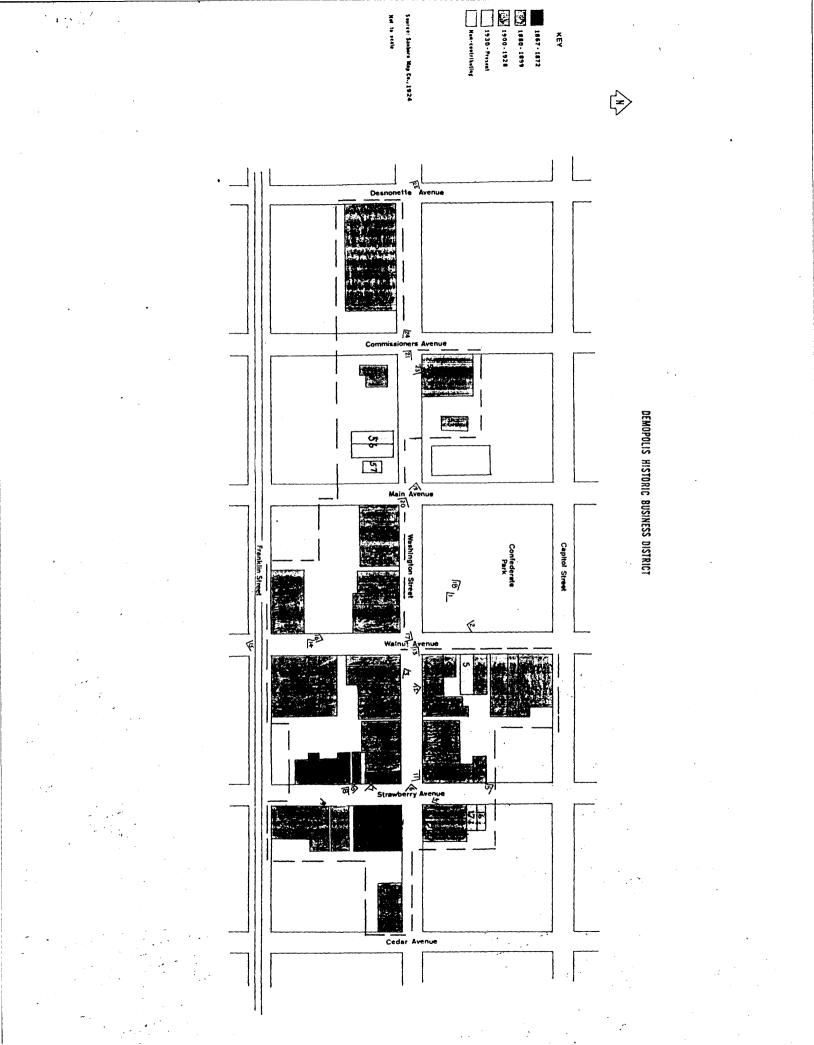
NATIONAL REGISTER OF HISTORIC PLACES INVENTORY -- NOMINATION FORM

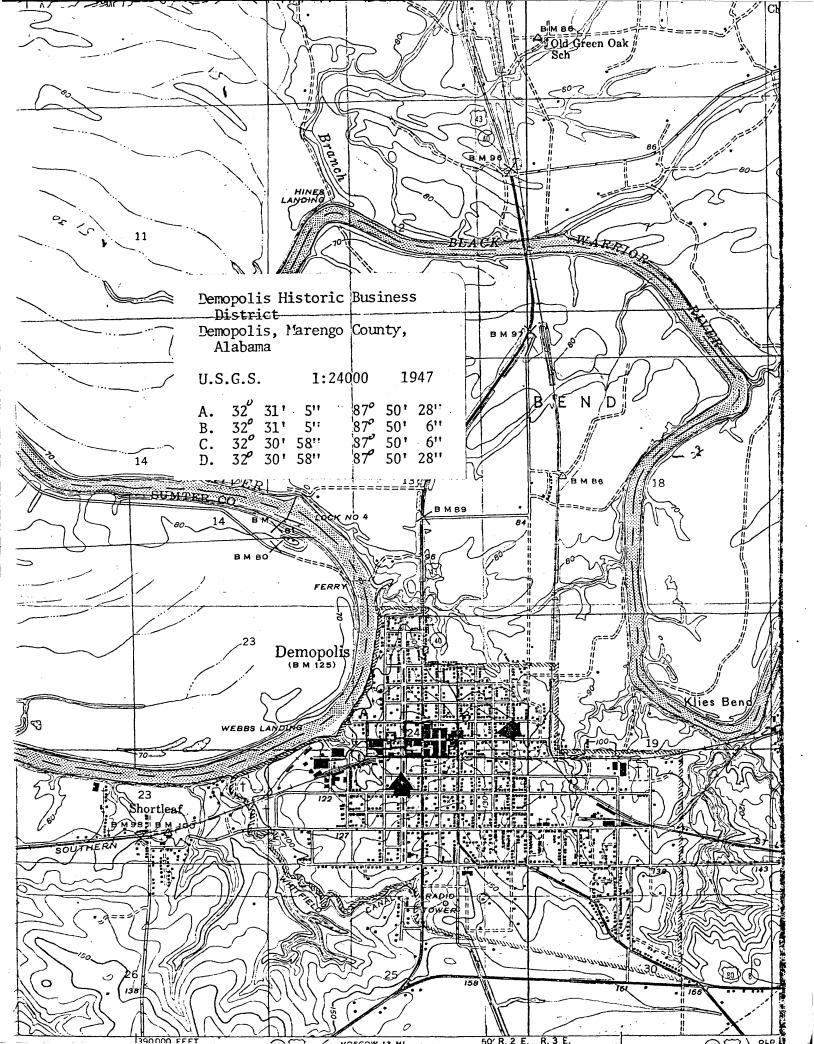
FOR HCRS USE ONLY


RECEIVED

DATE ENTERED.

CON	TINUATION SHE	et		ITEM NUMBER	10	PAGE 2	
NW NE SE SW	54 51 5	"87° "87° "87°	50' 50'	8'' 6'' 6'' 8''			







Ellen Mertins, March, 1978 Alabama Historical Commission


Structures 1-5, east side of Walnut Avenue from southwest.

Photo number: 1

Demopolis Historic Business District Demopolis, Alabama, Marengo Co.

Ellen Mertins, March, 1978 Alabama Historical Commission

Structures 1-3, east side of Walnut Avenue from the south.



Ellen Mertins, March, 1978 Alabama Historical Commission


Structures 8-14 and 18-20, north side of Washington Street from the southwest.

Photo number: 3

Demopolis Historic Business District Demopolis, Alabama, Marengo Co. 24

Ellen Mertins, March, 1978 Alabama Historical Commission

Demopolis Printing Company (15) and east elevation of Levy's (14), view from southeast. Also shows structures on west side of Strawberry Avenue which were omitted from district.



Ellen Mertins, March, 1978 Alabama Historical Commission


Structures 16-18, east side of Strawberry Avenue from the northwest.

Photo number: 5

Demopolis Historic Business District Demopolis, Alabama, Marengo Co.

Ellen Mertins, March, 1978 Alabama Historical Commission

Structures 18-20 and 21-23, north and south sides of Washington Street from the west. Also shows structures on north side of Washington which were omitted from district.



Ellen Mertins, March, 1978 Alabama Historical Commission


Ace Hardware Stores (24 and 25), view from the west.

Photo number: 7

Demopolis Historic Business District Demopolis, Alabama, Marengo Co.

Ellen Mertins, March, 1978 Alabama Historical Commission


Traeger's Bakery (26), McGrath Building (27), and vacant structure (28), view from the northwest.



Ellen Mertins, March, 1978 Alabama Historical Commission

Structures 27-29, east side of Strawberry Avenue from the north. Photo number: 9

Demopolis Historic Business District Demopolis, Alabama, Marengo Co. Ellen Mertins, March, 1978 Alabama Historical Commission Structures 30-32, west side of Strawberry Avenue from the north. \odot



Ellen Mertins, March, 1978 Alabama Historical Commission

Structures 34-40 and 45-59, south side of Washington Street from the northeast.


(--)

Photo number: 11

Demopolis Historic Business District Demopolis, Alabama, Marengo Co.

Ellen Mertins, March, 1978 Alabama Historical Commission

Parr Building-Spight's (38), view from north.



Ellen Mertins, March, 1978 Alabama Historical Commission

Structures 36-40, south side of Washington Street from the northwest.

١

Photo number: 13


Demopolis Historic Business District Demopolis, Alabama, Marengo Co.

Ellen Mertins, March, 1978 Alabama Historical Commission

Marx Warehouses (41 and 42), view from southwest.

Photo number: 14

14



Ellen Mertins, March, 1978 Alabama Historical Commission

Structures 40-43 and 1-7, east side of Walnut Avenue from the southwest.


Photo number: 15

14

Demopolis Historic Business District Demopolis, Alabama, Marengo Co.

Ellen Mertins, March, 1978 Alabama Historical Commission

Merchants Grocery-Posenbush Furniture (44), view from the northeast.



Ellen Mertins, March, 1978 Alabama Historical Commission

Allen-Norwood Building (45), view from the northeast.

Photo number: 17


Demopolis Historic Business District Demopolis, Alabama, Marengo Co.

Ellen Mertins, March, 1978 Alabama Historical Commission

Structures 5-7, 36-40, and 45-47, intersection of Walnut and Washington taken from Confederate Park, view from the northwest.

Photo number: 18

Ý.



Ellen Mertins, March, 1978 Alabama Historical Commission

North and south sides of Washington Street taken at the intersection of Washington and Main, view from the east.


Photo number: 19

20

Demopolis Historic Business District Demopolis, Alabama, Marengo Co.

Ellen Mertins, March, 1978 Alabama Historical Commission

Western portion of McClelland Block (49), view from the northwest.



Jack Stell, Fall, 1978 Alabama Historical Commission

Lyon-Tierce House (50), view from the northwest. Also shows McClelland Block (49) and structures on south side of Washington which were omitted from district.

Photo number: 21


Demopolis Historic Business District Demopolis, Alabama, Marengo Co.

Jack Stell, Fall, 1978 Alabama Historical Commission

Winn-Culpepper Warehouse (51), view from the northwest. Photo number: 22

21

2



Jack Stell, Fall, 1978 Alabama Historical Commission

Winn-Culpepper Warehouse (51), view from the northeast.

Photo number: 23

Ĺ

Demopolis Historic Business District Demopolis, Alabama, Marengo Co.

Jack Stell, Fall, 1978 Alabama Historical Commission

McKinley Carriage and Blacksmith Shop (52) and Bird Shop (53), view from the southwest. Also shows south elevation of bank building which was omitted from district.

Photo number: 24⁻

.1/78) UNITED STATES DEPARTMENT OF THE INTERIOR HERITAGE CONSERVATION AND RECREATION SERVICE

IATIONAL REGISTER OF HISTORIC PLACES INVENTORY -- NOMINATION FORM

FOR	HCRS	USE	ONL	Y	
	IVED				
DATE	e ente	RED			

CONTINUATION SHEET

IR-8-300A

ITEM NUMBER

PAGE

DEMOPOLIS HISTORIC BUSINESS DISTRICT, Demopolis, Marengo County, Alabama.

Addendum: corrections requested by Office of Archaeology and Historic Preservation.

At the request of the National Register staff the district boundaries have been amended to:

- Include the previously registered Confederate Park (NRHP 10/29/75). 1.
- Connect the previously non-contiguous section by including two non-contributing 2. structures (57 and 58, see inventory item 7, page 7) and a vacant lot.
- Include one property on the east side of Strawberry Street (54, see inventory. 3. item 7, page 7).

The maps, verbal boundary, inventory, text, and list of property owners have been corrected to reflect these changes.

The owners of property added to the district are:

Wayne Williamson 1904 Marengo Drive Demopolis, Alabama 36732 (owns #56)

Mrs. Leslie Crockette 209 South Walnut Street Demopolis, Alabama 36732 (owns #54)

Mrs. W. C. Glover Southmont Drive Demopolis, Alabama 36732 (owns land on Washington) Howard Parr Chevron Oil Station Highway 80 Demopolis, Alabama (owns #57)

36732