

1 of 29 Historic view, ca. 1915-1920 Looking west along Main Street. Fountain marks center of intersection of Main and Franklin Streets.

Farmer's Bank of Weston Building at the SW corner of the intersection is distinguished by its high parapet and pedimented crest. Opposite it, on the east side of Franklin Street (near right) stood the Marshall House, Weston's finest hostelry. The Marshall House no longer stands. Weston Public Library Photograph

Weston, OR 97886

NO 14 BUSINESS BLOCK WESTON DRE.

Weston Commercial Historic District East Main Street Weston, Umatilla County, Oregon

2 of 29 Historic view, c. 1915 Looking West along Main Street Fountain marks center of intersection of Main and Franklin Streets.

Farmer's Bank of Weston Building at the SW corner of the intersection is distinguished by its high parapet and pedimented crest. Opposite it, on the east side of Franklin Street (near right) stood the Marshall House, Weston's finest hostelry. The Marshall House no longer stands.

Oregon Historical Society Neg. #18949 1230 SW Park Avenue Portland, OR 97205



Weston Commercial Historic District East Main Street Weston, Umatilla County, Oregon

3 of 29
Looking west on Main Street from Broad
Street, the easterly limit of the district
Memorial Hall is on the near right.
Cement block post office building and


hardware store stands on site of the Marshall House. The Farmer's Bank of Weston, isstill the most imposing building in the district despite its loss of cornice and crest.



Historic view, ca. 1915
Looking east on Main Street from Water
Street. Fountain marks the intersection
of Main and Franklin Streets. Farmer's
Bank of Weston Building dominates the

weston Public Library photograph Weston, OR 97886

4 of 29



5 of 29 Historic view, ca. 1915-1920 Looking east on Main Street from Water Street. Note wood frame building on left with "boom town" or false front,

the simplest expression of the Italianate Style. The building still stands and is operated as the D and F Cafe.

Weston Public Library Photograph Weston, OR 97886



Weston Commercial Historic District East Main Street Weston, Umatilla County, Oregon

6 of 29 Looking east on Main Street from Water Street, the westerly limit of the district.



Weston Commercial Historic District East Main Street Weston, Umatilla County, Oregon

7 of 29
Historic view, ca. 1915-1920
Main Street facade of Jarman's Department
Store (Inventory #1) at NW corner of
Main and Water Streets. Note storefronts
with colored glass border lights around


central panels. Note also deciduous street trees. Weston Public Library Photograph Weston, OR 97886



8 of 29
Corner Market Building (Inventory #1)
formerly Jarman's Department Store,
south (front) and east elevations,
showing remodeled shop fronts.



9 of 29 Corner Market Building (Inventory #1), formerly Jarman's Department Store, west and south (front) elevations, showing brick exterior walls intact, shop fronts remodeled.



10 of 29
Blue Mountain Tavern (Inventory #2), west and south (front) elevations, showing most brick exterior walls and most of facade detailing intact, shop fronts remodeled.



Il of 29
Reynaud Building (Inventory #3), Main
Street facade, showing intact shop front
with cast iron columns, wood paneled
display window bulkheads, double-leaf
door, six paneled door to second floor
stairway, etc.



Weston Commercial Historic District East Main Street Weston, Umatilla County, Oregon

12 of 29
Rear and west side elevations of Blue
Mountain Tavern and Reynaud Building.
(Inventory Nos. 2 and 3)



13 of 29
Rear elevations of Blue Mountain Tavern,
Reynaud Building and Prutsman Building.
(Inventory Nos. 2, 3 and 4)



14 of 29
Prutsman Building (Inventory #4), Main Street facade, showing intact openings in three distinct segmental-arched bays of ground story front. Only the

door has been replaced, but its top and sidelights with paneled bulkheads remain. Note similarities with Inventory #10.




15 of 29 Smith Canning Company Building (Inventory #5), Main Street facade and east elevation. While openings in the facade have been altered, and stucco applied to the

front, this building is contemporary with the Prutsman Building, with which it shares a common wall, and others on the block. It is constructed as are the others, of brick from the local brickyard See next photo.



16 of 29
Smith Canning Company Building
(Inventory #5), East and north (rear)
elevations, showing relieving arches
over openings in exterior walls typical

of rear and side elevations of brick buildings in the district--all built by the end of the last decade of the 19th century.



17 of 29 Weston Mercantile Building (Inventory #6), formerly Saling and Reese Store, west elevation and Main Street facade, showing remodeled store fronts and

the remodeled front of the east addition of 1900-1905.



Weston Commercial Historic District East Main Street Weston, Umatilla County, Oregon

18 of 29
Weston Memorial Hall (Inventory #7),
Main Street facade and west elevation.



Weston Commercial Historic District East Main Street Weston, Umatilla County, Oregon

19 of 29
Weston Memorial Hall (Inventory #7),
rear and east elevations.



Weston Commercial Historic District East Main Street Weston, Umatilla County, Oregon

20 of 29 U.S. Post Office and Dot Supply Building (Inventory #8), Main Street facade and west elevation. Building of 1960 on site of the Marshall House,

Weston's historic hostelry.



Weston Commercial Historic District East Main Street Weston, Umatilla County, Oregon

21 of 29 U.S. Post Office and Dot Supply Building (Inventory #8), rear and east elevations.



Weston Commercial Historic District East Main Street Weston, Umatilla County, Oregon

22 of 29
Farmer's Bank of Weston Building
(Inventory #9), east elevation and
Main Street facade, showing intact
ground story frontcomplete with

architectural cast iron. Only galvanized sheet metal cornice and pedimented crest which surmounted angled bay are missing.



Weston Commercial Historic District East Main Street Weston, Umatilla County, Oregon

23 of 29 Historic view, ca. 1915-1920. Farmer's Bank of Weston Building (Inventory #9) Rear and east side elevations showing outside stairway to second story. Wooden pony truss bridge spans Pine Creek. Weston Public Library Photo Weston, OR 97886



Weston Commercial Historic District East Main Street Weston, Umatilla County, Oregon

24 of 29
Farmer's Bank of Weston Building
(Inventory #9) and former post office
building (Inventory #10), Main Street
facades.



Weston Commercial Historic District East Main Street Weston, Umatilla County, Oregon

25 of 29
Old Post Office Building (Inventory #10)
Main Street facade and west side
elevation. Brick detailing of facade
intact. Only window and door fittings

modified. Note similaries with Inventory #4.



Weston Commercial Historic District East Main Street Weston, Umatilla County, Oregon

26 of 29 Historic view, ca. 1915-1920 Interior of Old Post Office Bldg. (#10) Weston Public Library Photograph Weston, OR 97886



Weston Commercial Historic District Fast Main Street Weston, Umatilla County, Oregon

27 of 29 D and F Cafe (Inventory #12), Main Street facade and west side elvation. This building, dating from ca. 1912, is a wood frame structure with

"boom town" front which was stuccoed and modified with canopy, plate glass and brick-veneered bulkheads ca. 1956. To left, set back from Main Street, the frame cottage housing the City Library

is visible.



Weston Commercial Historic District East Main Street Weston, Umatilla County, Oregon

28 of 29
Polly's Antiuqes (Inventory #14), Main Street facade and west side elvation, showing remodeled shop front with beveled corner entrance and free standing cast iron column. Originally, the Main Street facade was identical to that of the Old Post Office (Inventory #10).



Weston Commercial Historic District East Main Street Weston, Umatilla County, Oregon

29 of 29 Polly's Antiques (Inventory #14), east side elevation and Main Street facade. Pine Creek channel flows in a northerly direction adjacent to the east wall of the building.