

White Pass and Tukon Route Railroad Depot 1900

July 3, 1961

Stagnay, Alasta

Charles W. Speil Neg. 2505-Region Four



Old log cabin on the property of Jack Kirase Skaguny, Alaska



Josef Smith's Parlour Sleaguny, Alaska

June 4, 1959

Paul J. F. Schunscher Neg. 1312-Region Four



Broadway, looking southeast on the main street of Skagway, Alaska

June 4, 1959

Paul J. F. Schmacher Neg. 1305-Region Four



Broadway, main street of Skagway, looking northeast.

Skagway, Alaska

June 4, 1959

Paul J. F. Schmacher Heg. 1304-Region Four



Broadway, main street of Skagway looking southwest. Trail House Tavern in center.

Skagway, Alaska

June 4, 1959

Paul J. F. Schumacher Neg. 1307-Region Four



Fullen House Shagway, Alaska

June 4, 1959

Paul J. F. Schumecher Neg. 1309-Region Four



Penorende View of Skaguay,

July 3, 1961

Charles W. Snell Reg. 2518 2519 Region Four



Alaskan Brotherhood Bldg. built in 1899

Skagway, Alaska


June 4, 1959

Paul J. F. Schumacher Neg. 1311-Region Four



Old Federal Courthouse Skagway, Alaska

Paul J. F. Schumacher Neg. 1308-Region Four



Skagway Historic District and White Pass National Historic Landmark Skagway, Alaska

Skagway River Valley; WP&Y railway cut visible across the center.
Site of White Pass City in Valley.

Frank Norris 1986 National Park Service Alaska Regional Office Anchorage, Alaska



Skagway Historic District and White Pass National Historic Landmark Skagway, Alaska
Skagway. View to the Southeast

Frank Norris 1986 National Park Service Alaska Regional Office Anchorage, Alaska




White Pass National Historic Landmark Skagway, Alaska Worn tread of White Pass Trail

Skagway Historic District and

Frank Norris 1986 National Park Service Alaska Regional Office Anchorage, Alaska

near summit.



Skagway Historic District and White Pass National Historic Landmark Skagway, Alaska

Vacant cabin near Porcupine Creek,

Frank Norris 1986 National Park Service Alaska Regional Office Anchorage, Alaska

Skaqway River Valley.




Skaoway Historic District and White Pass National Historic Landmark Skagway, Alaska WP&YR train at Inspiration Point. View down Skagway River Valley, 1982.

Dedman's Photo Shop, Skagway



Skaoway Historic District and White Pass National Historic Landmark Skaqway, Alaska Building Brackett Wagon Road, 1897. Courtesy National Archives



Skaoway Historic District and White Pass National Historic Landmark Skaoway. Alaska Dead horses on White Pass Trail, 1898 Courtesy National Archives



Skaoway Historic District and White Pass National Historic Landmark Skagway, Alaska Skagway at head of Lynn Canal, 1898 E.A. Hegg photographer. Courtesy University of Washington



Skagway Historic District and White Pass National Historic Landmark Skagway, Alaska

Skagway at the mouth of the Skagway River and the head of the Taiya Inlet. WP & Y railway at east (far) side of river valley

Robert Spude 1980 National Park Service Alaska Regional Office Anchorage, Alaska



Skagway Historic District and White Pass National Historic Landmark Skaoway, Alaska Stampeders arrive at beach, Skagway. 1897 Courtesy Alaska Historical Library




Skaoway Historic District and White Pass National Historic Landmark Skagway, Alaska WP&Y train at White Pass Summit. 1906-Courtesy Alaska Historical Library



Skaqway Historic District and White Pass National Historic Landmark Skagway, Alaska Brackett Wagon Road, 1898.

Courtesy National Archives



Skagway Historic District and White Pass National Historic Landmark Skagway, Alaska Jeff. Smiths Parlor, Skagway. 1898 Courtesy University of Washington



Skagway Historic District and White Pass National Historic Landmark Skagway, Alaska Trail Street. Skagway. 1897 Courtesy University of Washington



Skagway Historic District and White Pass National Historic Landmark Skagway, Alaska Horse carcases, Skagway River. 1898

Courtesy Alaska Historical Library




Skaqway Historic District and White Pass National Historic Landmark Skagway, Alaska Brackett Wagon Road, 1898, nearing summit.

Courtesy Alaska Historical Library



White Pass Trail in Skagway River Canyon, 1898.

Courtesy National Archives



White Pass National Historic Landmark Skagway, Alaska Broadway Avenue from WP&Y railroad

Skagway Historic District and

Frank Norris 1986 National Park Service Alaska Regional Office Anchorage, Alaska

crossing, Skagway



Red Onion Saloon, Golden North Hotel, and other historic structures, Broadway Ave., Skagway.

Robert Spude 1980 National Park Service Alaska Regional Office Anchorage, Alaska



White Pass National Historic Landmark Skagway, Alaska Pack Train complex,


Skaqway Historic District and

Frank Norris 1986 National Park Service Alaska Regional Office Anchorage, Alaska

Broadway Ave., Skagway.



Skagway Historic District and
White Pass National Historic Landmark
Skagway, Alaska
Horse bones on White Pass Trail.



White Pass & Yukon Route railway depot and administrative office. Skagway.



Skagway Historic District and
White Pass National Historic Landmark
Skagway, Alaska
City Hall (McCabe College),


Skaqway.




WP&Y railroad grade with Brackett Wagon Road visible below with tree growth. Skagway River Canyon at righ




WP&Y railroad grade Skagway River Valley. Klondike Highway on near side of Valley.



Jeff Smith's Parlor, 2nd Ave., Skagway.




Mascot Saloon and other historic structure, Broadway Ave., Skagway.



Skagway Historic District and White Pass National Historic Landmark Skagway, Alaska

Case/Mulvihill House (#54) and Nye/

Roehr House (#53), 7th Ave., Skagway.




Railroad workers' cottages, Main Street, Skagway.




WP&Y railroad coaches. Skagway yards.



Canyon of the Skagway River Valley



Remnant of the Brackett Wagon Road, Skagway River Valley.



White Pass Trail remnant, Skagway River Valley.



Brackett Wagon Road remnant, Skagway River Valley.