UNITED STATES DEPARTMENT OF THE INTERIOR NATIONAL PARK SERVICE

NATIONAL REGISTER OF HISTORIC PLACES **INVENTORY -- NOMINATION FORM**

FOR FEDERAL PROPERTIES

N/A

FOR NPS USE ONLY

RECEIVED

JUN 3 0 1983

DATE ENTERED

SEE IN	STRUCTIONS IN HOW T			S
1 NAME				
HISTORIC U.ĴS. Post O	ffice			
AND/OR COMMON Main Post Of	fice			
	1 ICE		·	
2 LOCATION				
STREET & NUMBER	h-Sycamore St reet		NAnot for publication	
CITY, TOWN	ii sycamore screet		CONGRESSIONAL DISTR	ICT
Elizabethton	N/ <u>A</u>	VICINITY OF -Johnson	City 1st	
STATE Tennessee		CODE 47	county Carter	CODE 019
2 CLASSIFICA	TION	π/	<u> car cer</u>	013
2 CLASSIFICA	IION			
CATEGORY	OWNERSHIP	STATUS	PRES	ENT USE
DISTRICT	X_PUBLIC	X_OCCUPIED	AGRICULTURE	MUSEUM
XBUILDING(S)	PRIVATE	UNOCCUPIED	COMMERCIAL	PARK
STRUCTURE	BOTH	WORK IN PROGRESS	EDUCATIONAL	PRIVATE RESIDENCE
_SITE N/A	A PUBLIC ACQUISITION	ACCESSIBLE	ENTERTAINMENT	RELIGIOUS
OBJECT	IN PROCESS	X_YES: RESTRICTED	X GOVERNMENT	SCIENTIFIC
	BEING CONSIDERED	YES: UNRESTRICTED	INDUSTRIAL	TRANSPORTATION
		NO	MILITARY	OTHER:
4 AGENCY REGIONAL HEADQUAR Memphis Fiel	ters: <i>(If applicable)</i> d Real Estate and Bu	uildings Office.	U. S. Postal Servi	ce
STREET & NUMBER				
	<u>t Street, P. O. Draw</u>	ver 3744		
CITY. TOWN Memphis	NΔ	VICINITY OF	STATE Tennessee 381	72_07//
			1611162266 201	73-0744
5 LOCATION	OF LEGAL DESCR	IPTION		
COURTHOUSE, REGISTRY OF DEEDS, ET	c. Carter County Cou	ırthouse	·	
STREET & NUMBER	800 East Elk Aver	2110		
CITY, TOWN	OUU EAST EIK AVEI	iue	STATE	
	Elizabethton		Tennessee 37	645
8 REPRESENT	TATION IN EXIST	NG SURVEYS		
			·	
TITLE	N/A			
DATE	- ''Υ' Λ			
	N/A	N/AFEDERAL .	_STATECOUNTYLOCAL	
DEPOSITORY FOR SURVEY RECORDS	N/A			
CITY, TOWN	N/A		STATE	
GITT, FOTTIN	N/A		N/A	

CONDITION

CHECK ONE

EXCELLENT X_GOOD

__FAIR

__DETERIORATED

__RUINS __UNEXPOSED -X-UNALTERED X_ALTERED

CHECK ONE

X_ORIGINAL SITE __MOVED

DESCRIBE THE PRESENT AND ORIGINAL (IF KNOWN) PHYSICAL APPEARANCE

The Elizabethton Post Office is a two-story, with basement, brick and stone building located in northeastern Tennessee in the county seat of Carter County with a population of approximately 12,000. The red exterior brick is matt face laid English Bond with recessed joints.

The evelated main floor is made accessible by a flight of granite steps with cast iron railings and the entrance is graced by lamp posts. The front facade is divided into nine bays reading window-window-window-door-door-windowwindow-window. These windows are wooden, double hung sash and a large paned transom appears above the central doors.

The public lobby has terrazzo floors with marble wainscot and border. window sills are marble and there is a marble border up stairway to mezzanine. There are iron grills above the post office boxes. The wainscot in the building is wood with the exception of the public lobby. The building originally had hardwood (maple) floors but they have been removed and replaced with vinyl tile except for the lobby. The original tile roof has been removed and replaced with asphalt shingle.

The interior of building was modernized in 1965 whereby the heating and air conditioning system was updated and changes mentioned above were accomplished. Acoustical tile was added to some of the office space under this modernization project.

8 SIGNIFICANCE

PERIOD	AH	LEAS OF SIGNIFICANCE CH	ECK AND JUSTIFY BELOW	
PREHISTORIC	ARCHEOLOGY-PREHISTORIC	COMMUNITY PLANNING	LANDSCAPE ARCHITECTURE	RELIGION
1400-1499	ARCHEOLOGY-HISTORIC	CONSERVATION	LAW	SCIENCE
1500-1599	AGRICULTURE	ECONOMICS	LITERATURE	SCULPTURE
1600-1699	XARCHITECTURE	EDUCATION	MILITARY	SOCIAL/HUMANITARIAN
1700-1799	ART	ENGINEERING	MUSIC	THEATER
1800-1899	COMMERCE	EXPLORATION/SETTLEMENT	PHILOSOPHY	TRANSPORTATION
<u>X</u> 1900-	COMMUNICATIONS	INDUSTRY	POLITICS/GOVERNMENT	_OTHER (SPECIEV)
		INVENTION		

SPECIFIC DATES

DEDIAD

1931/32/33

BUILDER/ARCHITECTC.A. Morrison & Son, Gen. Contractor James A. Wetmore, Acting Supervising Architect

STATEMENT OF SIGNIFICANCE

This building is being nominated under National Register criterion C.

This late Beaux Arts building was constructed in 1932 and has an ashlar, raised basement, a front facade with eight Ionic columns in antis, and a hip roof with balustrated parapet.

It was quite an achievement for a town this small to secure a building of this size and style. The architecture was very unique for the area. The value is enchanced by the fact that the exterior of building today exists same as it did when newly constructed. The changes made to interior are considered minor and in no way effect the character of the building.

This buildings was designed in 1931, constructed in 1932, and occupied by the Post Office in 1933. This was done under the supervision of the Treasury Department and C. A. Morrison & Son was General Contractor. The 1965 modernization was accomplished under the auspices of the General Services Administration.

9 MAJOR BIBLIOGRAPHICAL REFERENCES

ACREAGE OF NOMINATED PROPERTY	.6026		
	.0020	_	
UTM REFERENCES			
	4, 01 2, 31 1, 20 J	B J J J ZONE EASTING	NORTHING
ا لـــلــلـا لـــاء			لبيانا لب
VERBAL BOUNDARY DESCRIPT	ION		
See continuation shee	t for legal des	cription. Copy of	survey also attached.
LIST ALL STATES AND CO	UNTIES FOR PROPERT	TES OVERLAPPING STATE O	R COUNTY BOUNDARIES
STATE	CODE	COUNTY	CODE
NA			
STATE NA	CODE	COUNTY	CODE
Ila Ree Odom, Realty ORGANIZATION Field Real Estate & B	•		DATE March 22, 1983
STREET & NUMBER P. O. Drawer 3744	<u>uugo oo</u>		TELEPHONE 901/521-3131
CITY OR TOWN			STATE
CITY OR TOWN Memphis CERTIFICATION OI STATE H	IISTORIC PRESERVATI)N ON OFFICER RECOMMENDA	Tennessee 38173-0744
CITY OR TOWN Memphis CERTIFICATION OI STATE H		ON ON OFFICER RECOMMENDA NONE WOR	Tennessee 38173-0744 TION THAT L. Hruse
Memphis CERTIFICATION OI STATE H	NO	ON OFFICER RECOMMENDA NONE DEATHSTATE HISTO Ite this property to the Nation hich to present the nominatio	TION TION
In compliance with Executive Order Historic Preservation Officer has been evaluate its significance. The evaluate FEDERAL REPRESENTATIVE SIGNATITLE Dave W. Dogan, Office of Real	11593, I hereby nomina an allowed 90 days in wed level of significance in ATURE	ON OFFICER RECOMMENDA NONE DEFENSATE HISTORY Ite this property to the Nation hich to present the nomination	TION TION
In compliance with Executive Order Historic Preservation Officer has bee evaluate its significance. The evaluat FEDERAL REPRESENTATIVE SIGNATITLE Dave W. Dogan, Office of Real RIPS USE ONLY	IISTORIC PRESERVATION NO. 11593, I hereby nominate allowed 90 days in weed level of significance in ATURE Director Estate	ON OFFICER RECOMMENDA NONE Jegy Tystate Historiate this property to the Nation hich to present the nomination isNationalState	TION TION PRICE PRESERVATION OFFICE A GNATURE al Register, certifying that the State in to the State Review Board and to Local. DATE 6/23/83
In compliance with Executive Order Historic Preservation Officer has bee evaluate its significance. The evaluate FEDERAL REPRESENTATIVE SIGNATITLE Dave W. Dogan,	IISTORIC PRESERVATION NO. 11593, I hereby nominate allowed 90 days in weed level of significance in ATURE Director Estate	ON OFFICER RECOMMENDA NONE Jegy Tystate Historiate this property to the Nation hich to present the nomination isNationalState	TION TION ORIC PRESERVATION OFFICE A GNATURE al Register, certifying that the State in to the State Review Board and to Local. DATE 6/23/83
In compliance with Executive Order Historic Preservation Officer has bee evaluate its significance. The evaluat FEDERAL REPRESENTATIVE SIGNATITLE Dave W. Dogan, Office of Real IN PROJECT OF REAL REPRESENTATIVE SIGNATIVE OF REAL REPRESENTATIVE SIGNATIVE DAVE W. Dogan, Office of Real IN PROJECT OF REAL REPRESENTATIVE SIGNATIVE OF REAL REPRESENTATIVE SIGNATIVE DAVE W. Dogan, Office of Real IN PROJECT OF REAL REPRESENTATIVE THAT THIS PROJECT OF REAL REPRESENTATIVE SIGNATIVE OF REAL REPRESENTATIVE OF RE	IISTORIC PRESERVATION NO. 11593, I hereby nominate allowed 90 days in weed level of significance in ATURE Director Estate	ON OFFICER RECOMMENDA NONE DENTSTATE HISTORIC TO THE NATIONAL REGISTER IN THE NATIONAL REGISTER	TION TION DRIC PRESERVATION OFFICE A GNATURE at Register, certifying that the State in to the State Review Board and to Local. DATE 6/23/83

Form No. 10-300a (Rev. 10-74)

UNITED STATES DEPARTMENT OF THE INTERIOR NATIONAL PARK SERVICE

NATIONAL REGISTER OF HISTORIC PLACES INVENTORY -- NOMINATION FORM

FOR N	PS US	FONI	V		2 (819-51)	
		r our	4			8
200	B 60 위설					3
وأشاسه فأفطأ			2020 SES	2222		8
RECEI	VED					ĕ
						ŝ
						ě
						ĕ
DATE	ENTER	ED .	warfa if i	8.640 kg		ŝ

CONTINUATION SHEET

ITEM NUMBER

PAGE

10

4 2

Elizabethton, Tennessee - Legal Description

Situated in the 15th Civil District of Carter County, and in the City of Elizabethton, Tennessee, and described as follows:

(Parcel No. 1) Beginning at the corner of the Northwest intersection of "E" Street and Sycamore Street; thence along the Westerly side of Sycamore Street in a Northerly direction a distance of 150 feet to a point; thence in a Westerly direction, parallel with said "E" Street a distance of 175 feet to a point; thence in a Southerly direction parallel with said Sycamore Street a distance of 35 feet to a point, corner Dungan and Perry; thence in a Easterly direction along the Northerly line of Dungan and Perry; thence in a Southerly direction parallel with said Sycamore Street a distance of 115 feet to the Northerly side of said "E" Street; thence in an Easterly direction along the Northerly side of said "E" Street a distance of 125 feet to the point of beginning.

This being a part of the property conveyed to Hester A. Emmert by Thos. Gouge and wife by deed dated September 23, 1907, and of record in the Register's Office for Carter County, Tennessee, in Deed Book 23 at Page 468.

AND (Parcel No. 2) Beginning at a point on the Northerly side of "E" Street 125 feet West of the Westerly side of Sycamore Street, corner of Hester A. Emmert; thence in a Northerly direction parallel with Sycamore Street along the line of said Hester A. Emmert a distance of 115 feet to a point; thence in a Westerly direction parallel with "E" Street following the line of said Hester A. Emmert a distance of 50 feet to a point, corner to C. C. Hacker; thence in a Southerly direction parallel with Sycamore Street along the property line of said C. C. Hacker a distance of 115 feet to the Northerly side of "E" Street; thence in an Easterly direction along the Northerly side of "E" Street a distance of 50 feet to the point of beginning.

This being the same property conveyed by Hester A. Emmert, a widow, to Sexton Dungan and Nat. T. Perry by deed dated August 17, 1928, and of record in the Register's Office for Carter County, Tennessee, in Deed Book 81 at Page 350.

United States Department of the Interior National Park Service

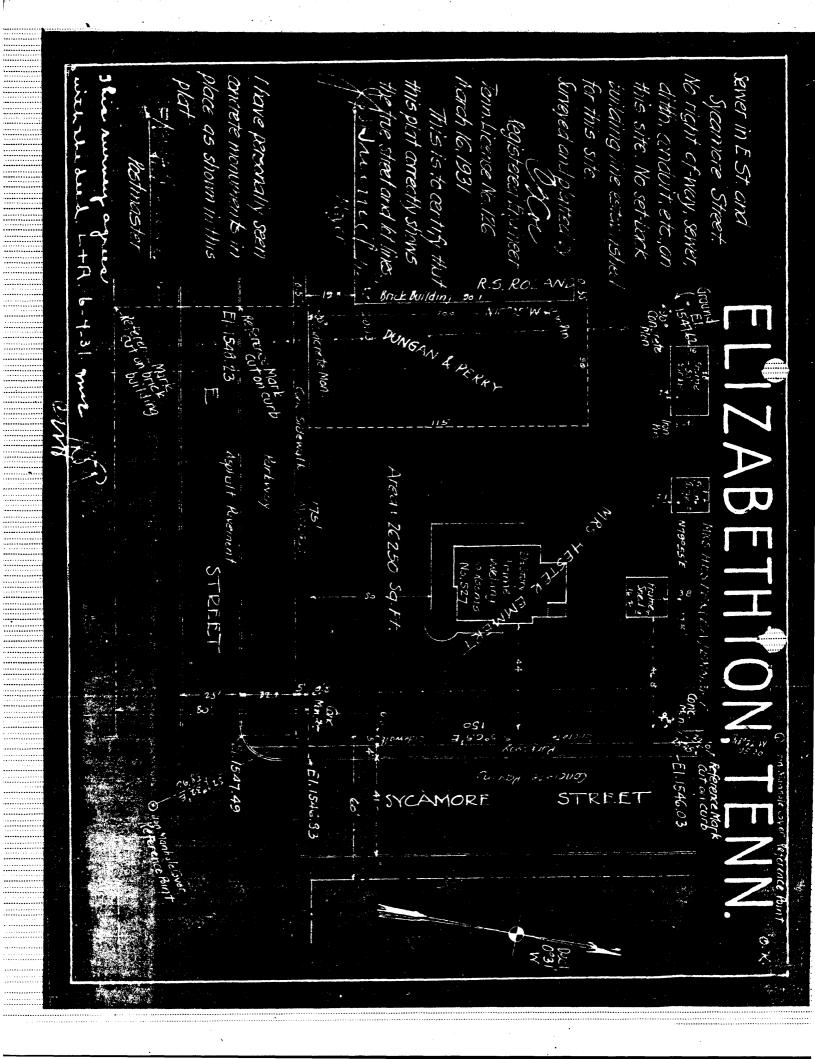
National Register of Historic Places Continuation Sheet

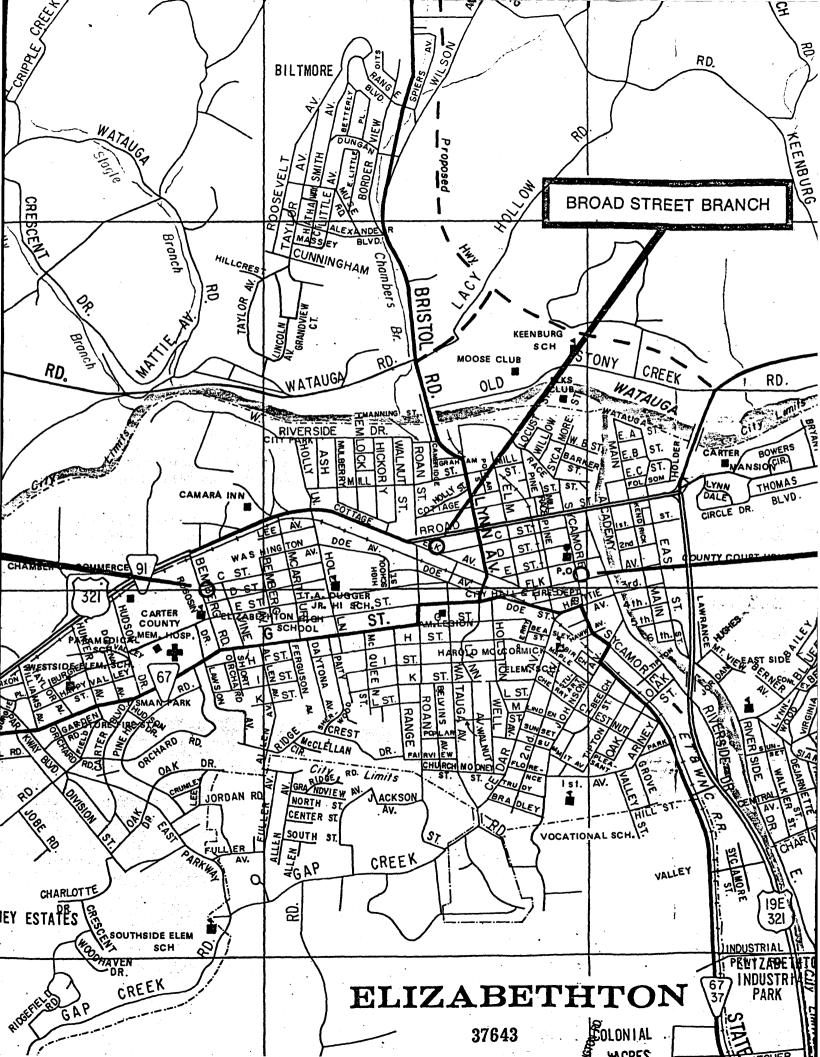
Section number	Page
U.S. Post Office	Carter County, Tennessee

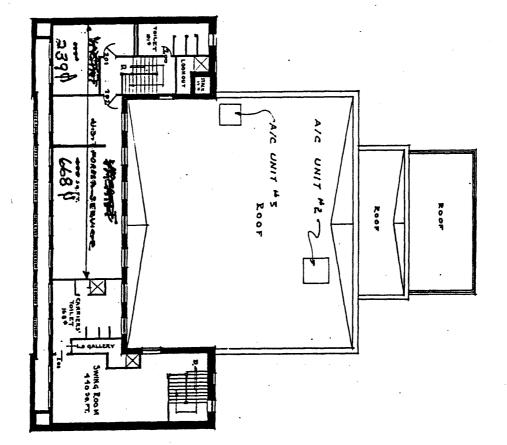
Delane 1 3 year 7/15- 53

ADDITIONAL DOCUMENTATION APPROVAL

83003824







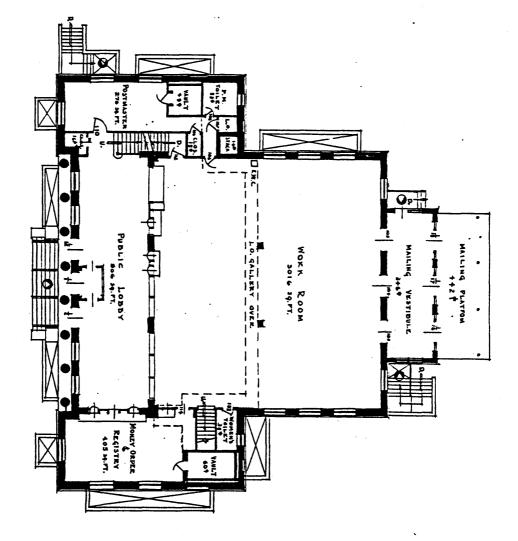
......

......

CRAIG 9-G-76 GODVIN 2-10-56 KRHURDY 10-30-67



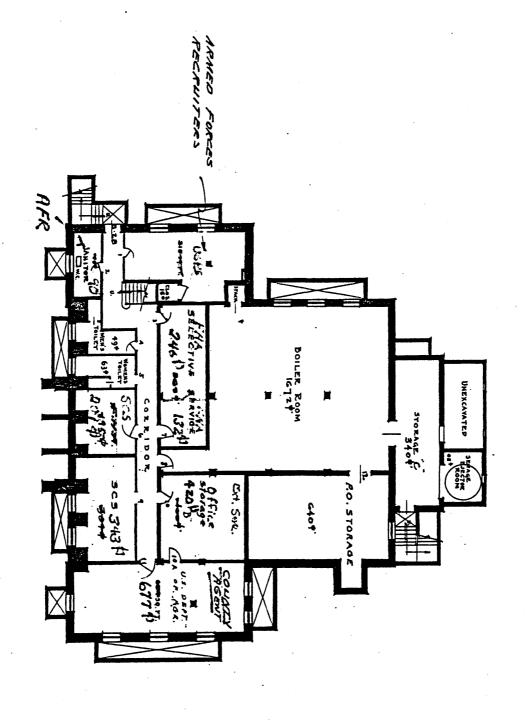
U. S. POST. OFFICE ELIZABETHTON, TENN. DRAWING NO.- A S. 4 DEANING BY - SYEWART CHECKED BY-



REVIJED CRAIM 9-6-76 GODWIN 2-10-56 KAMMEDY 10-10-6



U. S. POST OFFICE,
ELIZADETHTON, TENN.
DRAWING NO. - A S. 3
PRAWING BY - STEWART
CHECKES BY-





......

REVISED
CRAIM 7.6.56
CRAIM 7.6.56
KRINIED 10-50-67
KRINIED 8-3.565

U. S. POST OFFICE
ELIZABETHTON, TENN.
DRAWING NO.- A.S. 2
P DRAWING BY - STEWART
CHECKED BY-