



	b	۲.			
	UNITED STAT	ES DEPARTMENT OF T	HE INTERIOR	STATE	
		GISTER OF HISTO		Nebraska	<u> </u>
	PROPERTY	PHOTOGRAPH F	ORM	Cass	
Ś	(Type all entries -	attach to or enclose		FOR NPS USE	ONLY :
z ji	NAME	attach to or enclose	with photograph)	ENTRY NUMBER	ST2 DAT
0 "	соммон: Жееп	ing Water Histo	V		Γ
	TATE OR HISTORIC:	ing water nist	oric District		1
<u>⊢</u> [2.	LOCATION STREET, AND NUMBER:			1 8 C.	
<b>D</b>	CITY OR TOWN:	continuation s	heet)	7 2000	10
<b>℃</b>	Weep	ing Water		(2) (2)	7
r ⊢	STATE:	Magazina (Magazina)	CODE COUNTY:	(1)	
	PHOTO REFERENCE	aska		ass	025
	PHOTO CREDIT: Nebra	agka State Ui-t			1023
ш	DATE OF PHOTO: Ca. 1964				
П	NEGATIVE FILED AT: Nebra	FILED AT: Nebraska State Historical Co.			
	DENTIFICATION	-K Street, Li	ncoln, Nebraska	10	
A 4	DESCRIBE VIEW, DIRECTION,	E,TC.	Period Promising and discussion and dis-		
n <u>4</u>	The chief			, view of the east	

way the state of the control of the




STATE UNITED STATES DEPARTMENT OF THE INTERIOR NATIONAL PARK SERVICE Nebraska COUNTY NATIONAL REGISTER OF HISTORIC PLACES Cass PROPERTY PHOTOGRAPH FORM FOR NPS USE ONLY ENTRY NUMBER DATE (Type all entries - attach to or enclose with photograph) S 1977 Z 1. NAME Weeping Water Historic District COMMON: AND/OR HISTORIC: 2. LOCATION STREET AND NUMBER: (see continuation sheet) CITY OR TOWN: œ Weeping Water COUNTY: STATE: CODE CODE 025 31 Nebraska Cass PHOTO REFERENCE Z PHOTO CREDIT: Nebraska State Historical Society DATE OF PHOTO: 1968 Nebraksa State Historical Society ш NEGATIVE FILED AT: 1500 "R" Street, Lincoln, Nebraska ш 4 IDENTIFICATION DESCRIBE VIEW, DIRECTION, ETC. Congregational Church, detail of the Site No. 1: east (main) entrance. View towards the west.



UNITED STATES DEPARTMENT OF THE INTERIOR NATIONAL PARK SERVICE. Nebraska COUNTY NATIONAL REGISTER OF HISTORIC PLACES Cass PROPERTY PHOTOGRAPH FORM FOR NPS USE ONLY (Type all entries - attach to or enclose with photograph) 9975 S Z 1. NAME 0 COMMON: Weeping Water Historic District AND/OR HISTORIC: LOCATION STREET AND NUMBER: (see continuation sheet) CITY OR TOWN: œ Weeping Water STATE: COUNTY: CODE CODE Nebraska 31 Cass 025 3. PHOTO REFERENCE Nebraska State Historical Society PHOTO CREDIT: DATE OF PHOTO: Nebraska State Historical Society ш EGATIVE FILED AT: 1500 "R" Street, Lincoln, Nebraska ш 4. IDENTIFICATION S DESCRIBE VIEW, DIRECTION, ETC. Site No. 1: Congregational Church, window detail (east). View towards the west.

Title:



	UNITED	STATES DEPARTMENT OF THE INTERIOR NATIONAL PARK SERVICE	STATE Nebraska	
The second	АНОІТАН	L REGISTER OF HISTORIC PLACES	Cass	
	PROPE	ERTY PHOTOGRAPH FORM	FOR NPS USE ONLY	
	(Type all entries - attach to or enclose with photograph)		ENTRY NUMBER	D
S	(Type all ell	ries - attach to or enclose with photography	DEC 8 1972	
Z	. NAME:		DCO.	
0	COMMON:	Weeping Water Historic District	6.1711	
	AND/OR HISTORIC:			
<b>⊢</b> 2	. LOCATION		167 1 1/2 /3	
U D	STREET AND NUMBER:	(see continuation sheet)	How well	
œ	CITY OR TOWN:	Weeping Water	1 83 5	
L S	STATE:	Nebraska 31 code	Cass	E
<b>z</b> 3	. PHOTO REFERENCE		<u> University</u>	
	PHOTO CREDIT:	Nebraska State Historical Societ	y	
	DATE OF PHOTO:	1968		
ш ш _	NEGATIVE FILED AT:	Nebraska State Historical Societ 1500 "R" Street, Lincoln, Nebras	HT : NEW	
_ 4	LIDENTIFICATION		-	



e: Weedle Water H	listoric District			
	7			
UI	NITED STATES DEPARTMENT OF THE INTERIOR NATIONAL PARK SERVICE	STATE Nebraska		
	ONAL REGISTER OF HISTORIC PLACES			
PR	OPERTY PHOTOGRAPH FORM	FOR NPS USE ONL	Y'	
✓ (Type al	Il entries - attach to or enclose with photograph)	ENTRY NUMBER	DA	
	- Similar distance of cherose with photography	DEC 8 1972		
1. DAME				
Соммой	Weeping Water Historic District	(6)17/		
AND/OR HISTORIC:		(6)	1 4 7	
- 2. LOCATION		S & B Va		
STREET AND NUMB	istoria (1940-1946), program de la companió de la c	恐怕	***	
a l	(see continuation sheet)	10000000000000000000000000000000000000	11	
CITY OR TOWN:	Weeping Water	100 ST		
STATE:	CODE COUNTY:		c	
ν	Nebraska 31 Cas	ss		
Z 3. PHOTO REFERENCE	.E			
PHOTO CREDIT:	Nebraska State Historical Society			
DATE OF PHOTO:	1968	State of the state	(1) S	
the first of the f	W. Transition of the Control of the		31 L J 3	
W NEGATIVE FILED A	Nebraska State Historical Society 1500 "R" Street, Lincoln, Nebraska			

Site No. 2: Heritage House Museum, view of the south (front) and east (side) elevations. View towards the northwest.



		ED STATES DEPARTMENT OF THE INTERIOR NATIONAL PARK SERVICE	Nebraska	
	NATIO	IAL REGISTER OF HISTORIC PLACES	Cass	
	PROPERTY PHOTOGRAPH FORM		FOR NPS USE ONLY ENTRY NUMBER DA	
Ŋ	(Type all	entries - attach to or enclose with photograph)	DEC 8 1972	
Z j	. NAME .	District .	(6)17/	
O	COMMON:	Weeping Water Historic District	5	
-	AND/OR HISTORIC:		- /	
<b>⊢</b> [	2. LOCATION		2000	
ြဲပ	STREET AND NUMBE	iRi	THE REAL OF THE PARTY OF THE PA	
1. May 1. 1. 1. 1. 1. 1. 1. 1. 1. 1. 1. 1. 1.		(see continuation sheet)		
<b>.</b>	CITY OR TOWN:	Weeping Water	60 157 97 100	
Z.	STATE:	Nebraska code county:	Cass 02	
	3. PHOTO REFERENC	E		
Z	PHOTO CREDIT:	Nebraska State Historical Society		
/ · <del>-</del> · ·	STATE OF THE STATE	1068		
m	NEGATIVE FILED A	t: Nebraska State Historical Society 1500 "R" Street, Lincoln, Nebrasi	y ka	
, LL	4. IDENTIFICATION		and the second s	
S	DESCRIBE VIEW,	Site No. 2: Heritage House Muse	7 .1 (70	
		- Tours Muse	im view of the north (16	

ä



	UNITE	D STATES DEPARTMENT OF THE INTERIOR NATIONAL PARK SERVICE	STATE Nebraska	
	PROPERTY PHOTOGRAPH FORM  (Type all entries - attach to or enclose with photograph)		Cass FOR NPS USE ONLY ENTRY NUMBER DATE	
			DEC 8 1972	
150	NAME .	CARLON CONTROL		
12.	COMMON:	Weeping Water Historic District	10/11/1	
	AND/OR HISTORIC:		- (9)	
2.	LOCATION		17 7 0 8 00	
	STREET AND NUMBER	(see continuation sheet)	RAP COLOR	
	CITY OR TOWN:	Weeping Water	(0)	
	STATE:	Nebraska CODE COUNTY:	Cass	
3.	PHOTO REFERENCE			
	PHOTO CREDIT:	Nebraska State Historical Societ		
	DATE OF PHOTO:	1968		
	NEGATIVE FILED AT	Nebraska State Historical Societ 1500 "R" Street, Lincoln, Nebras	ska <u>sa sa s</u>	
4	DENTIFICATION	The second and the second seco	rene, en autoriar pero con constituidad (1975)	
_	DESCRIBE VIEW, D	Site No. 3: Dr. Fate Office, vand south (side) elevations. V	iew of the east (front) iew towards the northwest.	