

Tumacacori Mission from Visitors Center (with model of mission in the foreground)

Tumacacori, Arizona

National Park Service photo by R.R. Hopkins, August 1983

Negative at National Park Service Western Regional Office

View north-northeast of facade of mission San Jose de Tumacacori

Photo No. 1 of 24



West side of mission church and Monument wall

Tumacacori, Arizona

National Park Service photo by Ross R. Hopkins, August 1983

Negative at National Park Service Western Regional Office San Francisco, California

View toward east

Photo No. 4 of 24



Nave of mission church from near entrance Tumacacori, Arizona

National Park Service photo by Warren Henderson, February 1986

Negative at National Park Service Western Regional Office San Francisco, California

View northward - note original painted decoration above altar

Photo No. 5 of 24



Tumacacori National Monument Nave of mission church from chancel Tumacacori, Arizona

National Park Service photo by Warren Henderson, February 1986

Negative at National Park Service Western Regional Office San Francisco, California

View southward

Photo No. 6 of 24



Arch between Chancel and Nave looking into nave of mission church


Tumacacori, Arizona

National Park Service photo by Warren Henderson, February 1986

Negative at National Park Service Western Regional Office San Francisco, California

View southward - note original painted decorations on plaster

Photo No. 7 of 24



Franciscan Mission Church (left) and Convento (right)

Tumacacori, Arizona

National Park Service photo by R.R. Hopkins, August 1983

Negative at National Park Service Western Regional Office San Francisco, California

View northeast toward the Santa Rita Mountains

Photo No. 8 of 24



Convento ruins (left) and mission church (right)

Tumacacori, Arizona

National Park Service photo by R.R. Hopkins, August 1983

Negative at National Park Service Western Regional Office San Francisco, California

View westward toward Tumacacori Mountains

Photo No. 9 of 24



Ruins of the Convento

Tumacacori, Arizona

National Park Service photo by R.R. Hopkins, August 1983

Negative at National Park Service Western Regional Office San Francisco, California

View toward the northeast

Photo 10 of 24




Tumacacori National Monument
Interior of the ruins of the Convento
Tumacacori, Arizona

National Park Service photo by R.R. Hopkins, August 1983

Negative at National Park Service Western Regional Office San Francisco, California

View eastward

Photo No. 11 of 24



Site of first (Jesuit) mission church (center, foreground)


Tumacacori, Arizona

National Park Service photo by R.R. Hopkins, August 1983

Negative at National Park Service Western Regional Office San Francisco, California

View northwest with second (Franciscan) Mission Church at left, granary at right, Campo Santo in center

Photo No. 12 of 24



Tumacacori National Monument Mission granary (before stabilization)

Tumacacori, Arizona

National Park Service photo by R.R. Hopkins, August 1983

Negative at National Park Service Western Regional Office San Francisco, California

View northwest

Photo No. 13 of 24



Tumacacori National Monument
Portion of the Campo Santo (cemetery)
Tumacacori, Arizona

National Park Service photo by R.R. Hopkins August 1983

Negative at National Park Service Western Regional Office San Francisco, California

View toward northwest, church at left, granary at right

View No. 14 of 24



Mortuary Chapel in foreground, rear of mission behind it

Tumacacori, Arizona

National ParkService photo by Warren Henderson January 1986

Negative at National Park Service Western Regional Office SanFrancisco, California

View toward south in Campo Santo Photo No. 15 of 24



Tumacacori National Monument
Unfinished Mortuary Chapel
Tumacacori, Arizona

National Park Service photo by R.R. Hopkins, August 1983

Negative at National Park Service Western Regional Office San Francisco, California

View west-southwest in Campo Santo - Chapel doorway on left

Photo No. 16 of 24



Tumacacori National Monument

Mortuary Chapel and Mission Cemetery


Tumacacori, Arizona

NationalPark Service photo by R.R. Hopkins, August 1983

Negative at National Park Service Western Regional Office San Francisco, California

View south, Mission San Jose de Tumacacori in Background

Photo No. 17 of 24



Part of Tumacacori Mission (left) and stabilized mission granary (right)

Tumacacori, Arizona

National Park Service photo by Warren Henderson

Negative at National Park Service Western Regional Office San Francisco, California

View toward west

photo. No. 18 of 24



Visitor Center

Tumacacori, Arizona

National Park Service photo by R.R. Hopkins, August 1983

Negative at National Park Service Western Regional Office San Francisco, California

View southwest of collonade inside Monument

Photo no. 19 of 24



Tumacacori National Monument Visitor Center, Formal Garden Tumacacori, Arizona

National Park Service photo by R.R. Hopkins, August 1983

Negative at National Park Service Western Regional Office San Francisco, California

View southward of fountain and garden wall

Photo No. 20 of 24



Residence No. 1


Tumacacori, Arizona

National Park Service photo by R.R. Hopkins, August 1983

Negative at National Park Service Western Regional Office San Francisco, California

View toward southwest of north end of building (front view is obscured by landscaping)

Photo No. 21 of 24



Main entrance to Visitor Center with scalloped or seashell motif above doorway

Tumacacori, Arizona

National Park Service photo by R.R. Hopkins, August 1983

Negative at National Park Service Western Regional Office San Francisco, California

View toward east

Photo No. 22 of 24



Formal Garden in Visitor Center


Tumacacori, Arizona

National Park Service photo by Ross R. Hopkins, August 1983

Negative at National Park Service Western Regional Office San Francisco, California

View toward east-northeast

Photo No. 23 of 24



Tumacacori National Monument Restroom at Visitor Centers- Rear View

National Park Service photo by Ross R. Hopkins, August 1983

Tumacacori, Arizona

Negative at National Park Service Western Regional Office San Francisco, California

View Toward Northeast

Photo 24 of 24