

East Nashville Historic District Nashville, Davidson County, TN Photo by: Lockeland Springs Neighborhood Association Date: November 1980 Neg: Metro Historical Commission Nashville, TN 211 South 13 Street View of front elevation facing east #1 of 72




East Nashville Historic District Nashville, Davidson County, TN Photo by: John Compton Date: December 1981 Neg: Metro Historical Commission Nashville, TN

1113 Holly Street

View of front elevation facing north $\#_2$ of 72



East Nashville Historic District Nashville. Davidson County, TN Photo by: John Compton Date: December 1981 Neg: Metro Historical Commission Nashville, TN 122 South 12 Street View of east & north facades facing southwest #3 of 72



East Nashville Historic District Nashville, Davidson County, TN Photo by: John Compton Date: December 1981 Neg: Metro Historical Commission Nashville, TN 1407 Stratton Avenue View of front elevation facing north

#5 of 72



East Nashville Historic District Nashville, Davidson County, TN Photo by: John Compton Date: December 1981 Neg: Metro Historical Commission Nashville, TN Blind Girl's Home, 1309 Forrest Avenue View of south & east facades facing northwest

#6 of 72



East Nashville Historic District Nashville, Davidson County, TN Photo by: John Compton

- Date: December 1981
- Neg: Metro Historical Commission Nashville, TN

East End Methodist Church, 1212 Holly St. View of north & west facades facing southeast



East Nashville Historic District Nashville, Davidson County, TN Photo by: John Compton Date: December 1981 Neg: Metro Historical Commission Nashville, TN 1302 Woodland Street View of front elevation facing south

#8 of 72



East Nashville Historic District Nashville, Davidson County, TN Photo by: Lockeland Springs Neighborhood' Association

Date: November 1980

Neg: Metro Historical Commission Nashville, TN

111 South 13 Street View of front elevation facing east

#9 of 72



East Nashville Historic District Nashville, Davidson County, TN Photo by: John Compton Date: December 1981 Neg: Metro Historical Commission Nashville, TN 1306 Calvin Avenue View of front elevation facing south

#10 of 72



East Nashville Historic District Nashville, Davidson County, TN Photo by: John Compton Date: December 1981 Neg: Metro Historical Commission Nashville, TN 1206 Gartland Avenue View of front elevation facing south

#11 of 72



East Nashville Historic District Nashville, Davidson County, TN Photo by: John Compton

- Date: December 1981
- Neg: Metro Historical Commission Nashville, TN
- 1200 Gartland Avenue View of north & west elevations facing southeast
- +#12 of 72



East Nashville Historic District Nashville, Davidson County, TN Photo by: John Compton Date: December 1981 Neg: Metro Historical Commission Nashville, TN 607 North 14 Street View of front elevation facing east #13 of 72



East Nashville Historic District Nashville, Davidson County, TN Photo by: John Compton Date: December 1981 Neg: Metro Historical Commission Nashville, TN 1403 Eastland Avenue View of south & west facades facing northeast #14 of 72



East Nashville Historic District Nashville, Davidson County, TN

- Photo by: John Compton
- Date: December 1981
- Neg: Metro Historical Commission Nashville, TN
- 1309 Ordway Place
- View of south & west facades facing northeast
 - #15 of 72



East Nashville Historic District Nashville, Davidson County, TN Photo by: John Compton Date: December 1981 Neg: Metro Historical Commission

- Nashville, TN
- 1301 Gartland Avenue
- View of front elevation facing north
 - #16 of 72



East Nashville Historic District Nashville, Davidson County, TN Photo by: Lockeland Springs Neighborhood Association

- Date: November 1980
- Neg: Metro Historical Commission Nashville, TN
- 1304 Stratton Avenue View of front elevation facing south

#17 of 72



East Nashville Historic District Nashville, Davidson County, TN Photo by: Lockeland Springs Neighborhood Association

- Date: November 1980
- Neg: Metro Historical Commission Nashville, TN

1201 Ordway Place View of front elevation facing north #18 of 72



East Nashville Historic District Nashville, Davidson County, TN Photo by: Lockeland Springs Neighborhood Association

Date: April 1980

Neg: Metro Historical Commission Nashville, TN

1215 Forrest Avenue

View of front elevation facing north #19 of 72



East Nashville Historic District Nashville, Davidson County, TN

- Photo by: John Compton
- Date: December 1981
- Neg: Metro Historical Commission Nashville, TN
- 1204 Gartland Avenue
- View of front elevation facing south

^{#2}0 of 7.2



East Nashville Historic District Nashville, Davidson County, TN Photo by: John Compton Date: December 1981 Neg: Metro Historical Commission Nashville, TN 1213 Holly Street View of front elevation facing north #21 of 72



East Nashville Historic District Nashville, Davidson County, TN Photo by: John Compton Date: December 1981 Neg: Metro Historical Commission Nashville, TN 1208 Gartland Avenue View of front elevation facing south

#22 of 72



Date: April 1980

- Neg: Metro Historical Commission Nashville, TN
- 1104 Ordway Place View of front elevation facing south

#23 of 72



East Nashville Historic District Nashville, Davidson County, TN Photo by: John Compton Date: December 1981 Neg: Metro Historical Commission Nashville, TN 125 South 11 Street View of front elevation facing east #24 of 72



- Date: November 1980
- Neg: Metro Historical Commission Nashville, TN
- 1503 Eastland Avenue
- View of front elevation facing north

#25 of 72



- East Nashville Historic District Nashville, Davidson County, TN Photo by: John Compton
 - Date: December 1981
 - Neg: Metro Historical Commission Nashville, TN
 - 1311 Ordway Place
 - View of front elevation facing north

#26 of 72



- East Nashville Historic District Nashville, Davidson County, TN Photo by: John Compton Date: December 1981 Neg: Metro Historical Commission Nashville, TN 116 South 12 Street View of east &south facades facing northwest
- #27 of 72




East Nashville Historic District Nashville, Davidson County, TN Photo by: John Compton Date: December 1981 Neg: Metro Historical Commission Nashville, TN 205 South 12 Street View of front elevation facing east #28 of 72



East Nashville Historic District Nashville, Davidson County, TN Photo by: John Compton Date: December 1981 Neg: Metro Historical Commission Nashville, TN 1115-17 Forrest Avenue View of south &west facades facing northeast #29 of 72



East Nashville Historic District Nashville, Davidson County, TN Photo by: John Compton Date: December 1981 Neg: Metro Historical Commission Nashville, TN 127 South 11 Street View of front elevation facing east 🗁 #30 of 72



East Nashville Historic District Nashville, Davidson County, TN Photo by: John Compton Date: December 1981 Neg: Metro Historical Commission Nashville, TN

Woodland Presbyterian Church, 211 N. 11 St. View of front elevation facing east

#31 of 72



Date: November 1980

Neg: Metro Historical Commission Nashville, TN

Fatherland Baptist Church, 122 South 11 St. View of south & east facades facing northwest

#33 of 72



Date: April 1980

Neg: Metro Historical Commission Nashville, TN

Ross School, Ordway Place Detail of central pavillion #35 of 72



- Date: November 1980
- Neg: Metro Historical Commission Nashville, TN
- 1410 Eastland Avenue
- View of front elevation facing south

#36 of 72



- Date: November 1980
- Neg: Metro Historical Commission Nashville, TN
- 1306 Eastland Avenue
- View of front elevation facing south #37 of 72



East Nashville Historic District Nashville, Davidson County, TN Photo by: John Compton Date: December, 1981 Neg: Metro Historical Commission Nashville, TN

1305 Edgewood Place View of front elevation facing north #38 of 72



East Nashville Historic District Nashville, Davidson County, TN Photo by: Lockeland Springs Neighborhood Association Date: November 1980 Neg: Metro Historical Commission Nashville, TN 1201 Eastland Avenue View of south & west facades facing north-

east #39 of 72



East Nashville Historic District Nashville, Davidson County, TN Photo hy: Lockeland Springs Neighborhood Association

- Date: November 1980
- Neg: Metro Historical Commission Nashville, TN

1512 Stratton Avenue View of front elevation facing south #40 of 72



East Nashville Historic District Nashville, Davidson County, TN Photo by: John Compton Date: December 1981 Neg: Metro Historical Commission Nashville, TN 1309 Edgewood Place View of front elevation facing north

#41 of 72



East Nashville Historic District Nashville, Davidson County, TN Photo by: John Compton Date: December 1981 Neg: Metro Historical Commission Nashville, TN 1303 Edgewood Place View of front elevation facing north

∕ #42 of 72



East Nashville Historic District Nashville, Davidson County, TN Photo by: John Compton Date: December 1981 Neg: Metro Historical Commission Nashville, TN

1511 Stratton Avenue

View of front elevation facing north

43 of 72




East Nashville Historic District Nashville, Davidson County, TN Photo hy: Lockeland Springs Neighborhood Association

- Date: November 1980
- Neg: Metro Historical Commission Nashville, TN
- 1500 Eastland Avenue
- View of front elevation facing south #44 of 72



East Nashville Historic District Nashville, Davidson County, TN Photo by: John Compton Date: December 1981 Neg: Metro Historical Commission Nashville, TN 1417 Eastland Avenue View of front elevation facing north

#45 of 72



East Nashville Historic District Nashville, Davidson County, TN Photo by: John Compton Date: December 1981 Neg: Metro Historical Commission Nashville, TN 1115 Ordway Place View of front elevation facing north

#46 of 72



East Nashville Historic District Nashville, Davidson County, TN Photo by: Lockeland Springs Neighborhood Association

- Date: November 1980
- Neg: Metro Historical Commission Nashville, TN
- 1200 Eastland Avenue View of front elevation facing south

#47 of 72



East Nashville Historic District Nashville, Davidson County, TN Photo by: John Compton Date: December 1981 Neg: Metro Historical Commission Nashville, TN 1410 Stratton Avenue View of front elevation facing south

#48 of 72



East Nashville Historic District Nashville, Davidson County, TN Photo by: Lockeland Springs Neighborhood Association

- Date: November 1980
- Neg: Metro Historical Commission Nashville, TN

1300 Stratton Avenue View of front elevation facing south #49 of 72



East Nashville Historic District Nashville, Davidson County, TN Photo by: John Compton Date: December 1981 Neg: Metro Historical Commission Nashville, TN

- 1505 Eastland Avenue
- View of front elevation facing north

#50 of 72



East Nashville Historic District Nashville, Davidson County, TN Photo by: John Compton Date: December 1981 Neg: Metro Historical Commission Nashville, TN

123 South 11 Street View of front elevation facing east #51 of 72



East Nashville Historic District Nashville, Davidson County, TN Photo by: John Compton

- Date: December 1981
- Neg: Metro Historical Commission Nashville, TN
- 1201 Stratton Avenue
- View of south & west facades facing northeast
- #52 Of 72



- East Nashville Historic District Nashville, Davidson County, TN Photo by: John Compton Date: December 1981 Neg: Metro Historical Commission Nashville, TN 1210 Gartland Avenue View of front elevation facing south
 - #53 of 72



East Nashville Historic District Nashville, Davidson County, TN Photo by: John Compton Date: December 1981 Neg: Metro Historical Commission Nashville, TN 1301 Ordway Place

View of street facade facing north

#54 of 72



East Nashville Historic District Nashville, Davidson County, TN Photo by: John Compton Date: December 1981 Neg: Metro Historical Commission Nashville, TN Edgefield Masonic Lodge, 1400 Eastland Ave. View of north elevation facing southwest

#55 of 72



East Nashville Historic District Nashville, Davidson County, TN Photo by: John Compton Date: December 1981 Neg: Metro Historical Commission

Nashville, TN

Hoosier's Pharmacy, 1313 Woodland St. View of south & east facades facing northwest

#56 of 72



East Nashville Historic District Nashville, Davidson County, TN Photo by: John Compton Date: December 1981

- Neg: Metro Historical Commission Nashville, TN
- View of South 13 Street at Fatherland Street facing northeast



- East Nashville Historic District Nashville, Davidson County, TN Photo by: John Compton Date: December 1981
- Neg: Metro Historical Commission Nashville, TN
- View of Woodland Street between South 13 and 14 Streets facing west
- #58 of 72



East Nashville Historic District Nashville, Davidson County, TN Photo by: John Compton Date: December 1981 Neg: Metro Historical Commission Nashville, TN View of Gartland Avenue at North 12 Street facing east

#59 of 72



East Nashville Historic District Nashville, Davidson County, TN Photo by: John Compton Date: December 1981

- Neg: Metro Historical Commission Nashville, TN
- View of Ordway Place between Gallatin Road and North 12 Street facing east
 - #60 of 72



- East Nashville Historic District Nashville, Davidson County, TN Photo by: John Compton
- Date: December 1981
- Neg: Metro Historical Commission Nashville, TN
- View of Ordway Place at North 14 Street facing northwest

#61 of 72



East Nashville Historic District Nashville, Davidson County, TN Photo by: John Compton

- Date: December 1981
- Neg: Metro Historical Commission Nashville, TN
 - View of Calvin Avenue at North 14 Street facing southwest

#62 of 72



- East Nashville Historic District Nashville, Davidson County, TN Photo by: John Compton Date: December 1981 Neg: Metro Historical Commission Nashville, TN View of Stratton Avenue at North 12 Street
 - facing west
 - #63 of 72



East Nashville Historic District Nashville, Davidson County, TN Photo by: John Compton Date: December 1981 Neg: Metro Historical Commission

- Neg: Metro Historical Commission Nashville, TN
- View of Stratton Avenue at North 15 Street facing southwest

#64 of 72



East Nashville HIstoric District Nashville, Davidson County, TN Photo by: John Compton Date: December 1981 Neg: Metro Historical Commission

Nashville, TN

View of Stratton Avenue at North 15 Street facing northwest #65 of 72



East Nashville Historic District Nashville, Davidson County, TN Photo by: John Compton Date: December 1981 Neg: Metro Historical Commission Nashville. TN View of Stratton Avenue between North 12 and 14 Streets facing west #66 of 72



- East Nashville Historic District Nashville, Davidson County, TN Photo by: John Compton Date: December 1981 Neg: Metro Historical Commission Nashville, TN View of Stratton Avenue at North 15 Street
 - facing northeast
- # 67 of 72



East Nashville Historic District Nashville, Davidson County, TN Photo by: John Compton Date: December 1981 Neg: Metro Historical Commission Nashville. TN

View of Stratton Avenue between North 15 and 16 Streets facing northwest

#68 ôf 72



East Nashville Historic District Nashville, Davidson County, TN Photo by: John Compton Date: December 1981

- Neg: Metro Historical Commission Nashville, TN
- View of Eastland Avenue at North 12 Street facing east

#69 of 72



East Nashville Historic District Nashville, Davidson County, TN Photo by: John Compton Date: December 1981 Neg: Metro Historical Commission Nashville, TN View of Eastland Avenue at North 15 Street facing northwest

$$^{\#}$$
70 of 72



East Nashville Historic District Nashville, Davidson County, TN Photo by: John Compton Date: December 1981 Neg: Metro Historical Commission Nashville, TN View of Eastland Avenue at North 15 Street facing north northeast

#71 of 72



East Nashville Historic District Nashville, Davidson County, TN Photo by: John Compton Date: December 1981 Neg: Metro Historical Commission Nashville, TN View of Edgewood Place facing east # 72 of 72