MAT SHECEIVED 2280 JOHN SECENTED PLACES WORLD PLACES WORL

NATIONAL REGISTER OF HISTORIC PLACE REGISTRATION FORM

1. Name of Property				`		
historic name:	Harold and Marion Ruth Residence					
other name/site number:	24YL1630					
2. Location						
street & number:	111 Emerald Drive			not for publication: n/a vicinity: n/a		
city/town:	Billings			·		
state: Montana	code: MT county	: Yellowstone	code: 111	zip code: 59105		
3. State/Federal Agenc	y Certification	<u> </u>				
			· /~,			
determination of eligibility procedural and profession	meets the documentation star nal requirements set forth in 36 at this property be considered s considered starting the considered starting the conside	ndards for registering prop 6 CFR Part 60. In my opin significant nationally 5	perties in the National Register nion, the property <u>X</u> meets _	that this X nomination request for rof Historic Places and meets the does not meet the National Register		
In my opinion, the propert	ty meets does not meet	the National Register crite	eria.			
Signature of commenting	or other official	С	Pate			
State or Federal agency a	and bureau					
4. National Park Service	e Certification					
I, hereby certify that this property of the National Rsee continuatiodetermined eligible for thsee continuatiodetermined not eligible for see continuatioremoved from the Nationsee continuatiorother (explain):	degister on sheet e National Register on sheet or the National Register on sheet al Register	G signature of the	geper Beall	Date of Action 6.21.07		

Name of Property

5. Classification

Ownership of Property:	Private	Number of Resources within Property		
		Contributing	Noncontributing	
Category of Property:	Building		•	
	· ·	1	0 building(s)	
Number of contributing resources previously		$\begin{array}{c} \underline{1} \\ \underline{0} \\ \underline{1} \\ \underline{0} \end{array}$	0 sites	
listed in the National Register: n/a		1	0 structures	
iisted iii tile ivati	oliai Negistei. II/ a			
			0 objects	
Name of related multiple p	roperty listing: n/a	_		
		2	<u> </u>	
6. Function or Use				
Historic Functions:		Current Functions:		
DOMESTIC/single dwelling = House		DOMESTIC/single dwelling = House		
7. Description				
Architectural Classification:		Materials:	COLLOR TITLE	
MODERN MOVEMENT/Ranch Style/Western Ranch			CONCRETE	
			WOOD/board & batten	
		roof:	WOOD/shingle	
		other:	STONE/flagstone	

Narrative Description

The Harold and Marion Ruth Residence is located on a sandstone cliff overlooking Alkali Creek and Swords Park about one mile above the creek's confluence with the Yellowstone River near MetraPark in Billings Heights. The house is situated between the Billings Bench Water Association Canal (24YL161) and the cliffs, which are comprised of Eagle Sandstone. Eagle Sandstone formed about 65 million years ago when the area was part of a barrier island on the Colorado Seaway. As the waters of the inland sea retreated to the east approximately 80 million years ago, it exposed the sandstone which dominates the Billings area landscape today, serving as a very visual reminder of the area's ancient geography. Alkali Creek was well-known to Montana's prehistoric residents and functioned both as a bison procurement area (because of the high cliffs bordering the creek's valley) and as a travel corridor to the bench lands north of Billings and the Musselshell River beyond.² There are several archaeological sites in the vicinity of the property with occupations dating back at least 4,000 years. Two sites (24YL1606 and 24YL1607) are located within the view shed of the residence. The historic property's original owner, Harold Ruth, was a history buff and a prominent statewide promoter of western art. The property's proximity to the ditch (the land transaction included a share in the ditch company), its view of Skeleton Cliff, Kelly Mountain and Black Otter Trail (24YL1551), the Boot Hill Cemetery (24YL755) and its vantage point over the old Coulson - Fort Benton Road that traveled up Alkali Creek beginning in the 1870s undoubtedly influenced his decision to acquire the property. An historic photograph of the home site taken by L. A. Huffman in 1883 shows the building site as grasslands and sandstone outcrops almost completely devoid of any substantial vegetation.³ Today, the property is densely vegetated with mature cottonwood, Russian Olives, and conifer trees and dense undergrowth consisting of native grasses, riparian-type vegetation, willows, and shrubs. Sacrifice Cliff is visible to the southeast of the property.

The Harold and Marion Ruth Residence consists of two features: a residence and a dog kennel.

8. Statement of Significance

A & C COMMUNITY DEVLEOPMENT; Applicable National Register Criteria: Areas of Significance:

ARCHITECTURE n/a Criteria Considerations (Exceptions):

1956-1957 Period of Significance: n/a

1956 Significant Dates: Cultural Affiliation: n/a

Ralph Cushing and Everett Terrell/Lynch Architect/Builder: Construction Company (Vincent Lynch)

Narrative Statement of Significance

Summary:

Significant Person(s):

Constructed in 1956, the Harold and Marion Ruth Residence represents a period when Billings and Billings Heights experienced unprecedented growth because of the oil industry in the wake of the World War II. The residence is representative of a process where people increasingly moved from the city's into the suburbs and outlying areas around the city as economic prosperity and improved transportation allowed them to relocate to areas of their choosing. The residence was designed by architect Everett Terrell specifically for this site and is representative of the type of upper end, custombuilt Western Ranch-style residences that were constructed in and around Billings during the 1950s to celebrate the city's booming economy and its historical connection to the Old West. The residence retains the architectural features representative of a classic Ranch style residence, including low-pitched gable roof clad in wood shake shingles, board-andbatten exterior, dove cote, attached garage, picture windows, patio/porch, and the open interior floor plan. The original architectural drawings of the house and the architects' specifications for it indicate that there have been no modifications or alterations to the exterior of the house, including the original exterior paint color. Other than replacement of the linoleum floor in the kitchen/utility room and the installation of new appliances, there have been no changes to the interior of the residence either. It is an important local example of post-World War II architectural trends. For these reasons, the Harold and Marion Ruth Residence is eligible for listing in the National Register of Historic Places under Criteria A and C.

Historic Context:

The area around the Harold and Marion Ruth Residence was well-known to Native Americans for thousands of years and has an unusually high density of pre-contact archaeological sites. The creek provided a natural travel corridor between the Yellowstone River and the bench lands leading to the Musselshell and Missouri rivers. As early as 4,000 years ago, the area's aboriginal inhabitants ran bison off the sandstone cliffs bordering the Alkali Creek valley and processed the animals on the creek bottom. The Billings Bison Trap site is located about one mile southeast of the property. Two bison processing sites (24YL1606 and 24YL1607) are located directly opposite the residence at the Airport Road-Alkali Creek Road intersection. Two archaeological sites have also been documented just to the southwest of the residence's property and the cliff upon which the nearby Gallery Building (built by Harold Ruth in 1968) is located is rumored to be a bison jump. Undoubtedly, the sandstone escarpment that delineates a portion of the Ruth's driveway may also have served some purpose for Native Americans; the base of the cliff has not yet been investigated for archaeological remains. During the historic period, the area was frequented by both the Blackfeet and the Crow Indians. The area, however, is generally recognized as being within Crow territory.9

Harold & Marion Ruth Residence Yellowstone County, Montana Name of Property County and State 9. Major Bibliographic References See continuation sheet Previous documentation on file (NPS): **Primary Location of Additional Data:** preliminary determination of individual listing (36 CFR 67) has X State Historic Preservation Office requested. been Other State agency previously listed in the National Register Federal agency previously determined eligible by the National Register Local government designated a National Historic Landmark University recorded by Historic American Buildings Survey # Other -- Specify Repository: recorded by Historic American Engineering Record # 10. Geographical Data Acreage of Property: 2.8 acres UTM References: Zone **Easting Northing** 12 695634 5075349 Legal Location (Township, Range & Section(s)): SW1/4 SW1/4 NW1/4 of Section 27, T1N, R26E **Verbal Boundary Description** Tract 2, COS 2592 in the S½ NW¼ of Section 27, T1N, R26E. **Boundary Justification** The boundary is drawn, based on legally recorded boundary lines, to include the land historically associated with the residence and conveys the property's historic setting. 11. Form Prepared By Jon Axline name/title: date: March 2006 organization: street & number: 448 Parriman Street telephone: (406) 442-3959

city or town:

Helena

state: MT

zip code: 59602

Property Owner

name/title:

Harry & Sara Axline

street & number:

111 Emerald Drive

telephone: (406) 256-3605

city or town:

Billings

state: MT

zip code: 59105

National Register of Historic Places Continuation Sheet

Section number 7

Harold and Marion Ruth Residence Yellowstone County, MT

Page 1

Residence (one contributing building)

The residence is a 1-story Western Ranch-style residence with a low-pitched gable roof. It is oriented northwest to southeast, overlooking Alkali Creek, and facing south toward Airport Road and Black Otter Trail (24YL1551). The building rests on a concrete foundation and has a tuck-under garage facing southeast onto a large paved parking area. The roof is sheathed in cedar shake shingles with exposed rafters and the walls are clad in rough-sawn vertical board-and-batten cedar siding throughout. There is an interior stone chimney and a decorative pyramid-roof enclosed cupola to the west of the chimney on the gable ridge. The roof is extended to shelter a porch and is supported by square posts with decorative brackets. The porch has a flagstone floor and runs approximately half the length of the house on the façade (the stone was obtained from an unknown location in northern Wyoming). An enclosed porch is attached to the northwest elevation of the house. It has a gable roof with extended purlins on the gable-end and is enclosed by a low wall clad in board-and-batten siding with the same type of siding on the northwest gable-end. The porch is screened-in and there is a exterior stone chimney on the northwest corner. Entrance to the porch is gained through doors on southeast (opening onto the exterior porch) and on the north opening onto a brick-floored patio in the backyard.⁴ An entry is located on the north elevation of the house and opens to the west onto the porch. It has a wood door with a single fixed light and a storm addition. The floor of the porch is also comprised of flagstone. The primary entry to the residence is reached through the open-air porch on the façade and it opens to the west onto the porch. It has a wood "Dutch" type door with three fixed lights. A stained glass window is located to the right of the entry and faces south.

On the west elevation (west of the entry) and opening onto the open-air porch, there are two large fixed light picture windows flanked by single-light casement windows. Two combination fixed-light and single-light casement windows are located on the left wall. A gable-roof extension faces north on the right of the rear elevation. It has a gable roof with exposed rafters sheathed in wood shingles and the walls are clad in board-and-batten siding. A window on the extension is located on the west elevation to the left of the enclosed porch. It has fixed light flanked by fixed light casement windows. On the extension are two casement windows – on the right and the left. The gable roof has an extended purlin. Central to the rear elevation is a combination fixed light picture window flanked by casement windows. To the right of that window are two combination fixed and casement windows.

The east end of the house is slightly canted to the southeast. A ribbon of six windows is located on the elevation and are partially obscured by vegetation. A dove cote with seven round openings located in two levels is located on the elevation's gable-end (it is currently obscured by vegetation) They consist of three fixed windows and three casement windows; all have decorative diamond pattern mullions. On the rear elevation, there is a combination fixed and casement window central to the canted section. The tuck-under garage has two bays each with roll-up type doors and is located underneath the canted section of the residence. An entry is located adjacent to the right garage bay on the right. It has a single-light wood door with a storm addition. A shed-roof balcony with exposed rafters is located directly above the garage. The floor joists are exposed and the deck of the balcony is wood. The balcony is partially enclosed by a low decorative wood wall. Entry is gained to it from the house by a door centrally located on the east elevation. It has a wood door with a single fixed light and a storm addition. It is flanked by single light casement windows.

The interior of the residence is also indicative of the Ranch style. The living room, dining room, kitchen, and utility room all meld into a single living space central to the house. The living room and dining room have a vaulted ceiling with exposed timbers. The walls of the interior are clad in pecky Cyprus wood. The flagstone fireplace dominates the living and dining rooms as does flagstone planter at the rear of the fireplace in the dining room. The living and dining rooms are accentuated by built-in book cases, large picture windows, and a display area with recessed lighting where the Ruth's vintage duck decoy collection was (and is) exhibited. At the time of its construction, the kitchen displayed state-of-the-art cooking appliances. The brushed steel Kelvinator oven was built into a flagstone column, while brushed steel Kelvinator

National Register of Historic Places Continuation Sheet

Section number 7

Harold and Marion Ruth Residence Yellowstone County, MT Page 2

fold-out burners were located adjacent to it in a recessed work area with a brushed steel countertop.⁵ The kitchen and adjacent utility room originally had a linoleum floor that was replaced with a hardwood floor in 1999. The kitchen and utility room are also lighted by large picture windows that look out through the façade porch. A hallmark of larger Ranch style interior design, a den is located off the dining room. The rear of the flagstone fireplace functions as one of the walls of the den, which also has a flagstone floor. The remaining three walls are wood frame and have a built-in bookcase and the original wallpaper. The master bedroom and bath are accessed off the dining room and kitchen areas at the west end of the house. It is reached by a short hallway. The master bedroom has pecky Cyprus walls and two large windows. The master bath has a tiled floor. The house was designed so that the east end of the house could be closed off from the main house when guests were staying there. It is reached by a small 3-riser staircase. There is a standard sized bedroom and a large room that has historically functioned as a bedroom. It is lighted by the mullioned windows, which are now mostly obscured by ivy. The big room could be divided into two sleeping rooms by a heavy accordion-type curtain. This section of the house also included a bathroom. The balcony is accessed through this section of the house. Finally, the house has a half-basement that accesses the garage and a crawlspace. In February 1962, the *Billings Gazette* described the house as a "livable, gracious house – one that expands or contracts to meet needs by opening or closing a wing."

The residence is located on a small hill at the base of the BBWA Ditch embankment. The house is reached by flagstone steps with a steel railing on the south added within the last fifteen years. The residence is surrounded by mature landscaping some of which was planted by Harold Ruth shortly after the house was constructed. It includes Mugo pines, junipers, ivies, cottonwoods, yuccas, and other vegetation designed to accentuate the house and provide shade in the summer months. In 1968, Ruth salvaged portions of buildings that were demolished in downtown Billings. Three exterior kick plates salvaged from the Commercial Hotel are mounted in wood frames and delineate a portion of the backyard next to the backyard patio; each panel has a raised floral motif.⁷ A marble memorial stele is located behind the kick plates. It reads "Presented by/ the Women of/ Ku Klux Klan No. 7/ May 30, 1928." A 5' x 3' concrete sidewalk slab salvaged from in front of Olive Warren's Lucky Diamond bordello at 2512 Minnesota Avenue is located on the south side of the parking area; the slab is stamped "Olive Warren."

Dog Kennel (one contributing structure)

The structure is a dog kennel located approximately 100 yards east of the residence. An avid duck and pheasant hunter, Ruth raised Black Labradors for forty years and was a founding member of the Montana Retriever Club in the late 1940s. The kennel is oriented east and west and opens to the east. The kennel is comprised of a concrete block building with three dog runs located on the east side of the structure. The building has a low shed roof with exposed rafters and is sheathed in rolled asphalt. There are three openings on the east side that allowed access by the dogs into the runs. The runs have low concrete block walls and the upper portions are comprised of chain link. There are chain link gates at the ends of each run. Hog wire has been placed over the top of all three runs. There is an entry on the south side of the kennel that has a wood door. The kennel had been constructed by early 1957 and originally consisted of three dog runs enclosed by a low cinderblock wall and chain link. Dog houses were contained within a low cinderblock structure with a plywood roof. By 1960, the concrete block extension at the west end of the kennels was constructed.

Integrity

The site exhibits excellent integrity of design, workmanship, materials, and feeling. Prominent Billings architect Everett Terrell designed the house for Harold and Marion Ruth in 1956. A review of the original plans for the house reveal that there have been no changes to the design, configuration or materials since the house was constructed. It is an excellent representative example of a Western Ranch-style residence with the design modified to suit the tastes of the Ruth's, specifically the Swiss chalet-influenced balcony and enclosing wall on the east end of the house. A western history buff, Ruth likely specified the house be not only aesthetically pleasing, but also suggestive of its place in what was then a rural

National Register of Historic Places Continuation Sheet

Section number 7

Harold and Marion Ruth Residence Yellowstone County, MT

Page 3

area and its place in the American West. Indeed, the house resembles a 19th century ranch bunkhouse with its low profile, low-pitched gable roof, rough-cut lumber exterior, stone fireplace, and its harmony with the surrounding environment. Since 1956 as the landscaping and vegetation around the site has matured, the house has become compatible its environment and exhibits an architectural design that evokes the Western Ranch style at its finest. While the setting outside its immediate surroundings have changed as Billings Heights has expanded since the 1950s, the house still retains its rural flavor. The building appears in 2007 exactly as it did upon its completion in 1956 and still represents the tastes of its original owners, Harold and Marion Ruth.

National Register of Historic Places Continuation Sheet

Section number 8

Harold and Marion Ruth Residence Yellowstone County, MT

Page 4

The first recorded Euro-American description of the Billings area is generally credited to William Clark. In July 1806, Clark and eleven others, including Sacajawea and her newborn son, Pomp, undertook to explore the Gallatin and Yellowstone Valleys. On July 24, 1806, the party passed through the area now occupied by Billings. Clark was clearly awed by the abundant wildlife living along the river.

Saw emenc [sic] number of deer, elk and buffalow on the banks. Some beaver [For] me to mention or give an estimate of the different Spcies [sic] of wild animals on this river particularly Buffalow, Elk, Antelopes and wolves would be increditable.

Clark also noted the presence of a recently abandoned Crow Sun Dance lodge on a large island in the Yellowstone. The captain detailed Nathaniel Pryor, George Shannon, Richard Windsor, and Hugh Hall to drive the company's horses overland on the south side of the Yellowstone, while the rest of the party proceeded downriver in cottonwood canoes to rendezvous with Meriwether Lewis at the mouth of the Yellowstone.¹⁰

Even before the Lewis and Clark Expedition returned to St. Louis in September 1806, it met men ascending the Missouri River with the intention of trapping beaver in the Yellowstone River Country. Missouri Fur Company factor Manuel Lisa established a small trading post on the Yellowstone at the mouth of the Big Horn River in 1807. Although abandoned in 1810, a succession of trading posts followed it between 1821 and 1876. In late 1837, a band of Crow Indians were felled by small pox near the existing MetraPark. According to Crow legend, two young warriors found the village stricken by the terrible disease when they returned from a war expedition. Despondent and frustrated because they could do nothing to alter the course of the disease, they dressed in their finest clothing and mounted a snow-white horse. Riding double and singing their death-songs, they rode the blindfolded horse over a cliff [Kelly Mountain] and landed at what is now the eastern end of the Yellowstone County Fairgrounds. The location then became known as The Place Where the White Horse Went Down.¹¹

The Yellowstone River near the mouth of Alkali Creek was well-known to fur trappers and traders from 1807 onward. In 1822, Blackfeet Indians ambushed and killed Missouri Fur Company trappers Robert Jones and Michael Immel along with five others near the mouth of Alkali Creek in the vicinity of the residence. The US Army's successful campaign against the Lakota, Northern Cheyenne, and Arapaho during the winter of 1877 made the Yellowstone Valley in this area attractive for settlers and entrepreneurs. In 1877, Perry W. McAdow, his brother William, Henry Frith, and former trapper Henry Keiser established a small settlement on the Yellowstone and named it Coulson after the owners of a steamboat line they hoped to attract to the area. The McAdow brothers established a store, sawmill, and hotel at the site about one mile southeast of this historic property. The settlement flourished as a river port and stagecoach station until about 1882. Eventually the community boasted a brewery, school, newspaper, post office, and Chicago Jane's notorious brothel. Coulson was a tough town as evidenced by the nearby boot hill cemetery (24YL755), which contain the remains of at least forty individuals. 12

As the Northern Pacific Railway (NPRR) pushed its way up the Yellowstone in 1881, railroad land speculators scouted in advance for suitable sites for towns to serve the line. In the summer of 1882, the NPRR's Minnesota & Montana Land & Improvement Company (MMLI) platted a city on an alkali flat about two miles north of Coulson. The company christened the city Billings after former NPRR president Frederick Billings. The Northern Pacific reached Billings in August 1882. The new city, however, was not without its difficulties. Railroad officials accused MMLI agent Heman Clark of gouging potential settlers who wanted to settle on the company's land, driving them away to cheaper land. The city was also plagued by streets that turned into quagmires during rains or after spring thaw and complaints about the pervasive bad smell emanating from the city dump northeast of town. Wannabe vigilantes did not help things much in 1891, when they strung up a man on a lamppost next to the NPRR tracks, who was accused of murdering a popular bartender. Despite the drawbacks, Billings steadily grew through the late 19th century. By the end of 1882, it boasted a population of 1,000 people. By 1900, its population had grown threefold to 3,221 people. In 1891, when they strung up a man on a grown threefold to 3,221 people.

National Register of Historic Places Continuation Sheet

Section number 8

Harold and Marion Ruth Residence Yellowstone County, MT

Page 5

Billings was fortunate in being located at the right place at the right time. The city boomed during the first two decades of the 20th century. The fertile river bottoms made the Yellowstone Valley around Billings a paradise for farmers, especially after the completion of the Big Ditch (24YL664) in 1883 and the Billings Bench Water Association Canal (24YL161) in 1904. In 1905, the US Reclamation Service (USRS) established the Huntley Irrigation Project about fifteen miles northeast of Billings. The project was among the first and most successful of the USRS's early western projects. In 1909, the federal government enacted the Enlarged Homestead Act. That act, which provided 320 acres to any person willing to improve and farm it, attracted thousands of dry land farmers to south central Montana between 1909 and 1918. Billings quickly became an important trading and transportation center, especially after the arrival of the Chicago, Burlington & Quincy Railroad in 1894 and the Great Northern Railway's line from Great Falls in 1908. Billings was an important transportation hub with access to three transcontinental railroads. Billings also profited by the presence of a Great Western Sugar refinery in the city, that processed sugar beets harvested in the surrounding area.¹⁴

Although hard hit by the collapse of the Homestead Boom in 1919 and the resulting economic depression during the early 1920s, Billings survived because of its status as a transportation center on the northern Great Plains. Not only was it served by three railroads, but it also depended on interstate highways US Highway 10 and US Highway 87 to provide better access to markets throughout the region. In 1929, the Yale Oil Company constructed a refinery at Billings and manufactured gasoline, which was sold throughout the region. The discovery of rich oil fields in southern Montana and northern Wyoming also provided a steady source of revenue to the area, especially after Carter Oil and Conoco built refineries in the Magic City in the 1940s. The discovery and exploitation of oil in the Williston Basin in the 1950s had a profound effect on Billings as it became a significant refining center and pipeline hub. Large coal companies operating in the Colstrip area made Billings their headquarters. The boom caused by the oil industry influenced the expansion of Logan International Airport in the 1960s and 1970s and made the Magic City a transportation hub with a trade port and many other distribution and trans-loading facilities. The city also benefited from the presence of two major hospitals, a significant commercial business district on the west side of town, and proximity to eastern Montana and northern Wyoming. In 1996, historian Michael Malone wrote:

The new Billings economy continues to rest upon traditional energy, agricultural marketing, and tourist travel bases; for instance, the city's three refineries now process well over five million barrels of crude oil daily and have an annual payroll of over \$165 million.

The diverse economy and its strategic location have combined to provide Billings a relatively steady rate of growth and evolving significance as Montana's largest metro area have confirmed the dreams of the city's founders.¹⁵

Much of the Billings Heights area is located in Section 27, T1N, R26E on a bench to the northeast of the Clark's Fork Bottom and the original Billings townsite. While Section 27 was included within the 44 million acre land grant obtained by the Northern Pacific Railway Company in July 1864, the even-numbered sections surrounding it were settled beginning in 1881. The semi-arid bench, like its neighbor Huntley Bench to the northeast, was also covered by "sagebrush, cactus, and rattlesnakes." Between 1881 and 1899, there were sixteen homestead entries in the township. But it was not until after the completion of the Billings Bench Water Association's main canal in 1904 that settlement of the Billings Heights area began in earnest. From 1902 to 1912, more than half of the 63 homestead entries were made in the area. In 1912, the Northern Pacific Railway completed its 13-mile Billings & Central Montana "farmers" railroad (24YL1592) between Billings and the New Holland settlement northeast of town. The railroad passed through what would become Billings Heights and primarily served farmers living between Billings and Huntley. In 1912, the county road now known as Main Street was incorporated into the Yellowstone Trail, a 3,673-mile conglomeration of county roads that connected Plymouth Rock, Massachusetts with Seattle. That road was known as U.S. Highways 10 and 12 in 1926. The 1943 Water Resources Survey shows no townsite development in what is now the Heights, perhaps indicating that it was still largely rural with most of the agricultural operations reliant on irrigation. In the early 1950s, however, the Montana Highway Commission

National Register of Historic Places Continuation Sheet

Section number 8

Harold and Marion Ruth Residence Yellowstone County, MT

Page 6

improved the route in conjunction with the replacement of the Yellowstone River Bridge at Huntley. The improvement of the roadway, the post-war economic boom, and a renaissance in automobile travel, caused a profound change in what had hitherto been a largely rural area.¹⁶

The end of World War II and Billings' significance as a transportation and oil distribution center caused a boom in the city's economy. The boom drew hundreds of new residents to the Magic City to work in both blue and white collar jobs. The influx of the newcomers generated a boom in the housing industry in Billings as well. The development of the neighborhood in and around the intersection of Parkhill Drive and 13th Street West provides a window into the type of development that characterized Billings in the decade after the end of the war and is contemporary to the design and construction of the Ruth Residence.

The Parkhill Drive/13th Street West neighborhood was carved primarily out of land used for irrigated agricultural operations just prior to the US declaration of war against the Axis powers in 1940. The war prevented any development of the land, but when the war ended, residential construction on it began almost immediately. The houses were likely built from standardized designs as many share the same structural and ornamental detailing. The dwellings built from 1947 to 1950 are all Minimal Traditional style exhibiting the same basic rectangular footprint along with the same kinds of simple roof line, siding, fenestration, and window types. They are minimally ornamented and are associated with architectural styles popular before the war. The houses provided shelter to both blue collar and professional class people; only a few were built for speculation purposes and functioned as rental units.

Beginning in 1952, however, there was a distinct swing away from Minimal Traditional style residences to the more showy ranch style homes. Ranches embodied the lifestyles and architectural sensibilities of people in the 1950s and were representative of the affluent standard of living of many Americans during that decade. The Ranch style residences in the Parkhill Drive/13th Street West neighborhood, however, were still relatively modest affairs suggesting that they were built from standardized plans – representative of the mass consumerism of the Fifties and afterwards. The socially diverse composition of the neighborhood remained the same, however, as the architectural make-up changed.

There were several architectural firms active in Billings between 1946 and 1960. One of the most active was Cushing & Terrell. Formed in 1938 by structural engineer Ralph Cushing and architect Everett Terrell, the firm closed down because of lack of work during World War II. In 1946, however, business picked up and the firm arguably became the most prolific in the Magic City, designing everything from churches, schools, and commercial buildings to remodeling offices, warehouses, and offices. The company designed buildings all over south central Montana and northern Wyoming. Cushing and Terrell also designed residences during that time period. Indeed, it designed at least twenty homes (including the Ruth Residence) between 1946 and 1958. The firm designed a wide variety of homes that often combined elements of different architectural styles. For example, the Ranch style Ruth Residence displays Craftsman, and Swiss Chalet style elements. Other homes includes combinations of Minimal Traditional and Bungalows, Cape Cod and Bungalow, and Minimal Traditional and Prairie styles. All designs included some basic elements, however, that were intrinsic to the Ranch style. This included horizontally-oriented profiles, large interior chimneys, porches, and an abundance of windows. The Ruth Residence is an important, unaltered representative of the type of residences designed by Cushing & Terrell and the prevailing architectural style in Billings during the mid-1950s, the Ranch style. All of the Cushing & Terrell-designed homes embody the belief that they be stylish and comfortable, fitting the lifestyles of their occupants.

In 1958, Billings Heights began appearing under that name in the Billings city directories. Although not a part of the city, many city residents relocated there after World War II as the older residents in the area began subdividing their properties. Many of the new arrivals, moreover, were employed at the nearby oil refineries. A housing shortage in Billings compelled them to look elsewhere for affordable housing. Indeed, along Lake Elmo Road and on Bench Boulevard in 2006, many residences are relatively small single-family Minimal Traditional or Ranch style homes built during the post-war boom in

National Register of Historic Places Continuation Sheet

Section number 8

Harold and Marion Ruth Residence Yellowstone County, MT

Page 7

Billings. When the Harold and Marion Ruth Residence was constructed in 1956, commercial enterprises along U.S. Highway 10/12 (redesignated Main Street by 1958) consisted of businesses that were primarily automobile-oriented, including nine motels, five restaurants, and seven service stations, along with grocery stores, trailer courts, a hardware store, and 29 residences. Harold and Marion Ruth's relocation to Billings Heights in 1956 was part of a larger trend as industry expanded in the city and many sought suburban areas in locations that were still largely rural. When they moved into their new home in 1956, they had no neighbors living in proximity to them. It would not be until 1958, that they gained a neighbor at the end of their private driveway. For many years, Billings Heights had a reputation as the fastest growing metropolitan area in Montana. In 1960, the Heights appears as a distinct entity in the U.S. Census records with a population of 4,802 people. By 1970, however, the Heights was included in the Billings metro area for census purposes. Today, Main Street in Billings Heights is one busiest streets in the state and it serves a population of well over 20,000 people. 17

Harold and Marion Ruth

Harold and Marion Ruth moved to Billings at the beginning of the Great Depression in August 1932 shortly after marrying and graduating from the University of Montana in Missoula. Born in Guyman, Oklahoma in June 1908, Harold Ruth moved to Halstead, Kansas with his parents in 1910. After graduating from high school in Halstead in 1927, he attended Southwestern University in Winfield, Kansas for a short time before transferring to the University of Montana in Missoula, where he graduated with a degree in Business Administration in 1931. He married Marion Cline in 1931. Marion was the daughter of Polson area entrepreneur Joseph H. Cline, who relocated to Polson with his family from Concordia, Kansas in 1910. In 1911, he negotiated a deal with the Salish Indians and the Bureau of Indian Affairs to construct an electricity-powered flour mill on the Flathead Reservation a few miles south of Polson. Because there was not enough electricity to efficiently power the machinery or provide extra power to nearby Polson, Cline built a hydroelectric plant on Hellroaring Creek about five miles from the mill in 1916. The hydroelectric plant provided enough electricity to run the flour mill with the excess sold to markets in Polson, Ronan, and Pablo. Marion Cline graduated from the University of Montana in 1931 with a degree in music education. During the depths of the Great Depression in September 1932, Harold and Marion Ruth moved to Billings.¹⁸

Harold Ruth opened an insurance agency in the Electric Building at 113-115 Broadway (NR listed 3/1/2002) in late 1932. Called Ruth Insurance Service Company, he sold fire and auto insurance for several years at that location before moving his office in 1954 to a new site on North 27th Street next door to an architectural firm owned by Ralph Cushing and Everett Terrell. An active businessman and local entrepreneur, Ruth was a charter member of the Junior Chamber of Commerce of Billings. He also invested in real estate in and around Billings and owned rental properties in the Magic City. Ruth was also a founder and active member of the Montana Retriever Club and raised Black Labrador retrievers for forty years. In 1955, he hired the Billing architectural firm of Cushing & Terrell to design a house to be constructed on a property he had acquired for \$680 from Billings contractor Barry O'Leary in June 1953. The Lynch Construction Company of Billings contracted with Harold Ruth to build the house on April 9, 1956 with work to commence immediately. Harold and Marion moved into it in late 1956 or early 1957. The house cost \$39,101.50 to build. In an article published in the February 3, 1963 Billings Gazette, reporter Kathryn Wright described the house:

You approach the house via a winding tree-bordered private road On the north side of the road are kennels for the Ruths' prize-winning Labrador retrievers. . . . The road runs along the top of a cliff overlooking Alkali Creek, a stream meandering into a rock-lined pool at the cliff's foot. Against the Cliffside are barn and corral, summer home for the Ruths' horses You drive along admiring the scenic grandeur . . . the you see the home that is a retreat and a resort all built into one structure. . . . It's a rambling two-level house of random width, cedars boards and battens, stained with silver-flecked sage green. Its color and shape compliment its setting. ¹⁹

National Register of Historic Places Continuation Sheet

Section number 8

Harold and Marion Ruth Residence Yellowstone County, MT

Page 8

Wright went on in great detail describing the interior of the house and concluded "But its more than a house. It's a mountain cabin beside a stream. It's a resort away from the hustle and bustle of city life. Its 'out of this world.' But the Ruths are quick to add, 'Its only seven minutes from town.'"²⁰

During the late 1950s and 1960s, the Ruth's were tireless promoters of western art, with many paintings and bronzes by established and up-and-coming artists displayed in the house. In 1964 they opened the Brown Barn art gallery in an old barn that Harold relocated to the intersection of Main Street and Lake Elmo Drive in Billings Heights. The Brown Barn closed in 1966. In 1968 they opened Gallery '85 on Emerald Drive just a short distance from their house. Harold and Marion operated it until 1977 when they sold it to Chuck and Caroline Gainan. In 1962, Harold formed a business partnership with Melvin Von Hess. The men conducted business as Von Hess – Ruth Insurance on 1st Avenue North until Harold retired in 1970. Harold died in the house in September 1991 and ownership of it passed to his wife, Marion. She died in March 2004 and ownership of the property then passed to Harry and Sara Axline in September of that year. Sara is Harold and Marion's daughter.²¹

Western Ranch Style

The years following World War II saw profound changes to American life and culture. A booming economy and increasing middle class affluence after the war, caused a significant rise in the number of new homeowners in the country. Unlike their parents, however, most did not live in the cities and, instead, purchased homes in suburbs that lay outside the urban limits for which they easy automobile access. The suburban homes reflected the new domesticity of post-war prosperity, but were not usually ostentatious like their Queen Anne, Craftsman, and Colonial Revival predecessors. Instead, the residences were relatively small with a minimum of decorative elements that reflected the prosperity of the times, but did not overtly boast about it. The initial dominant architectural style was the Minimal Traditional style residence that originated during the depths of the Great Depression in the 1930s. The style is characterized by a simple square footprint with a gable or hip roof, a small vestibule on the façade, and asbestos, slate, or masonite siding. The Minimal Traditional style has little, if any, decorative or ornamental details. In the Billings area, the style is well represented in neighborhoods that were established after the war to the west of the city's core area. Indeed, from 1946 until about 1954, the style dominated the residential expansion of the city until Ranch-style homes became the dominant residential architectural style. The simplicity of Minimal Traditional style homes made them attractive to first-time homebuyers because of their affordability. By the early 1950s, though, Minimal Traditional-style homes were being rapidly replaced by a new style that not only represented the continued affluence of the decade, but also the increased spending power of the American middle class and the desire for more space in and around and the houses. The Ranch style best represented a significant change in the evolution of American architectural tastes at that time.²²

The Ranch style originated in California and had its roots in the Spanish Colonial style of the American Southwest. Popularized by San Diego architect Cliff May in Sunset and other periodicals beginning about 1935, it was a hybrid of the "Hispanic Rancheria home style with elements of Modernism" intended to blend the hominess of the Rancheria style with the sterility of Moderne. One author wrote that the "Ranch was a modern house with touches of Western influence and an open floor plan suggesting family, entertaining, heritage, and the future." Post-War prosperity caused the Ranch style to gain in popularity in the United States, especially in the American West where the predominance of the automobile and generally cheaper land prices and larger lots easily accommodated the larger lots required for rambling Ranch-style residences. The sprawling designs of the houses reflected a new emphasis on open interior space, but also maintained a connection to the outdoors with an open front porch, screened-in porches, patios, large picture windows, and dove cotes built into the gable-ends. Horizontal plans and low-pitched gable or hipped roofs sheathed in wood shingles were also common to Ranch houses. Indeed, architecture critic Alan Hess wrote that the style "represented a whole range of powerful images and myths: new possibilities, rugged individualism, self-determination, ease and convenience, informality, wide open spaces. The Ranch was . . . a product of the West" All this combined to make Ranch Houses popular with

National Register of Historic Places Continuation Sheet

Section number 8

Harold and Marion Ruth Residence Yellowstone County, MT

Page 9

middle class American families. The houses were generally one-story with an asymmetrical plan that often incorporated an attached garage – one symbol of the decade's prosperity and a measure of success for the dwelling's owner. Long, low rooflines with low-pitched roofs, and exteriors of stucco, brick or wood are common to the style. Ranch houses displayed moderate to wide eave overhangs that were sometimes supported by decorative roof supports. Also included were ribbon windows and large picture windows in the living area. Partially enclosed courtyards or patios were also common features of Ranch-style houses. Interior spaces also included vaulted ceilings with exposed beams, and simple and open floor plans that blended functional spaces.²³

The Harold and Marion Ruth Residence exhibit all the features common to Ranch style homes, including sprawling asymmetrical one-story design, maximum use of windows to provide interior lighting, attached garage, low-pitched roof with overhanging eaves supported by decorative roof posts, enclosed patio, tuck-under garage, and ribbon windows. An additional feature incorporated into the design of the residence that is typical to Ranch houses is the simple, open floor plan with vaulted ceilings displaying exposed beams. While there are no Minimal Traditional features associated with the house, the balcony on the east end does evoke the Swiss chalet style that was also often incorporated into upper-end Ranch houses in the 1950s and 1960s. Writer Katherine Samon called the Ranch-style the post World War II "American dream house," which in the case of the Ruth Residence was true. The Ruth Residence is an excellent example of the Ranch style that embodies all of the characteristics typical of the design. It gains local distinction as an architect-designed custom home sensitive to and incorporating the topography of site, as well as features significant to how the Ruths wanted to portray their own ideals.²⁴

Cushing and Terrell

Ralph Cushing and Everett Terrell founded one of the most successful architectural and engineering firms in post-World War II Montana. Born in Dillon, Montana in January 1913, Ralph Cushing was working as a draftsman for the partnership of structural engineer Angus McIver and architect Chandler Cohagen in Great Falls, Montana in 1929. McIver and Cohagen dissolved the partnership in 1936 and Cohagen relocated to Billings establishing an architectural firm in the Magic City. Cushing relocated to Billings with Cohagen. Cushing and Everett Terrell formed a close friendship while both were employed by Cohagen in Billings. Born on a homestead east of Billings in February 1908, Everett Terrell moved with his family to Billings in 1913. He graduated with a degree in Architecture from the University of Washington in 1933 and was working for Chandler Cohagen in 1936. During one of their many fishing trips together in 1938, "while sipping sour mash along the river bank," Cushing and Terrell decided to strike out on their own and form a partnership that would make the best use of Cushing's abilities as a structural engineer and Terrell's talent as an architect. Cushing & Terrell, Architects-Engineers first appeared in the 1940 Billings city directory with offices in the Treasure State Building on 2nd Avenue North.²⁵

Business was slow at first for the new firm in the closing years of the Great Depression. But just as business was beginning to pick up, the Japanese attack at Pearl Harbor plunged the United States into the Second World War and effectively killed any business prospects for Cushing & Terrell for the duration of the conflict. Both men worked stateside in their respective fields for the US Army Air Force during the war. Shortly after the end of the war in 1945, Cushing and Terrell reopened their office in Billings and began hiring additional staff in anticipation of increased business. The partners' insight proved correct as business boomed for the company beginning in 1946. The boom coincided with the expansion of the oil industry in Billings and the national post-war economic surge that characterized the nation in the late 1940s and 1950s. As the number of projects obtained by the firm grew, it steadily employed additional staff until, by 1960, it was the largest engineering/architectural company in the Magic City with projects throughout Montana and northern Wyoming.²⁶

A review of the plans filed between 1946 and 1958 show a wide diversity of projects designed and built by the firm during that period. Projects included commercial buildings, churches, airplane hangars, apartment buildings, warehouse additions,

National Register of Historic Places Continuation Sheet

Section number 8

Harold and Marion Ruth Residence Yellowstone County, MT Page 10

medical clinics, a veterans' hospital, and a school. The economy drew thousands of new residents to Billings, which required new places to house them. The files show that a substantial part of the firm's business included the design of high-end homes for the area's upper middle class, specifically physicians, bankers, oil men, and at least one successful insurance agent. The architectural styles reflect mid-20th century tastes and include Ranch, Minimal Traditional, and bungaloid style designs.²⁷

The firm has continued to grow throughout its existence. In 1945, it became known as Cushing Terrell and Associates and, 1971, CTA Architects-Engineers. Ralph Cushing retired from active involvement in his firm in 1976 and died in June 1978. Everett Terrell retired in 1981. Today, CTA Architects Engineers remains one of Montana's most successful and prolific architectural-engineering firms with headquarters in Billings and twelve branch offices in Montana, Wyoming, Idaho, Washington, and Texas.²⁸

Conclusion

The Harold and Marion Ruth Residence is a remarkable example of a mid-twentieth century Western Ranch-style residence. It ties to the economic and social expansion the post-World War II Billings when economic prosperity and the automobile made possible the exodus of many of the city's residents to the rural areas surrounding the Magic City. The residence and dog kennel are significant representatives of not only the lives of the property's original owners, but are also expressive of the Western Ranch style. There have no changes to the exterior of the residence since its construction in 1956.

Endnotes

- 1. David Alt and Donald W. Hyndman, Roadside Geology of Montana, (Missoula: Mountain Press Publishing, 1991), 187.
- 2. Blain Fandrich, "Airport Road: A Cultural Resource Inventory Along Montana Highway 3 From Main Street to Sky Ranch Drive in Billings, Montana," Ethnoscience Inc. for HKM Engineering, (August 2002), 14; Stephen A. Aaberg, et al., "Alkali Creek Road Class III Cultural Resource Survey and Evaluative Testing Results, Yellowstone County, Montana," Aaberg Cultural Resource Consulting Service for HKM Engineering, 2005, 38.
- 3. Photograph, "Jerkline Twelve Freight Outfit," L. A. Huffman Collection, Catalog no. 981-248, Montana Historical Society, Helena, Montana.
- 4. Current owner Harry Axline constructed the patio in 2005 to provide a pleasant outdoor area in the backyard and to keep the family dogs from tracking mud into the house. The addition of the patio does not detract from the overall integrity of the residence, however, because patios were common elements of typical Ranch houses.
- 5. By the late 1990s, the Kelvinator equipment had ceased working properly and it was difficult to find repairmen who could fix them. Consequently, the current owners replaced the Kelvinator stove and oven in 1999.
- 6. Kathryn Wright, "Out of this World' 7 Minutes From Town," Billings Gazette, 3 February 1963.
- 7. Harold Ruth salvaged other components from historic buildings slated for demolition in downtown Billings and incorporated them in the design of the nearby Gallery '85 Building in 1968.
- 8. Kathryn N. Wright, "Concrete with a Past." Billings Gazette, no date.
- 9. Personal communication with Stephen Aaberg, October 19, 2006.
- 10. Gary E. Moulton, ed., The Definitive Journals of Lewis & Clark: Over the Rockies to St. Louis, (Lincoln: University of Nebraska, 2002), 217-219.
- 11. Merrill G. Burlingame, *The Montana Frontier*, (Helena: State Publishing, 1942), 47, 48; Mark H. Brown, *The Plainsmen of the Yellowstone*, (New York: G. P. Putnam's, 1961), 86-88; Glenda Clay Bradshaw, comp., *Montana's Historical Highway Markers*, (Helena: Montana Historical Society, 1999), 93.

National Register of Historic Places Continuation Sheet

Section number 8

Harold and Marion Ruth Residence Yellowstone County, MT

- 12. Brown, Plainsmen of the Yellowstone, 61-63, 220, 356; Don Spritzer, Roadside History of Montana, (Missoula: Mountain Press Publishing, 1999), 356, 357; Myrtle E. Cooper, From Tent Town to City: A Chronological History of Billings, Montana. (Billings: The Author, 1981), 2, 12, 15, 18).
- 13. Brown, *Plainsmen of the Yellowstone*, 358; Spritzer, *Roadside History*, 358; Cooper, *Tent Town to City*, 1, 2, 6, 11, 26; Karen Stevens and Dee Ann Redman, *Billings A to Z*, (Billings: The Friends of the Library, 2000), 88.
- 14. Spritzer, Roadside History, 359, 368; Cooper, Tent Town to City, 29, 42; Michael P. Malone, Richard B. Roeder, and William L. Lang, Montana: A History of Two Centuries, Rev ed. (Seattle: University of Washington, 1991), 238.
- 15. Spritzer, Roadside History, 359; Stevens and Redman, Billings, 88, 92; Anneke-Jan Boden, Billings: The First 100 Years, (Norfolk VA: The Donning Co., 1982), 139-140, 169-170; Michael P. Malone, Montana: A Contemporary Profile, (Helena: American & World Geographic, 1996), 45-48.
- 16. Jon Axline, Cultural Resource Inventory and Assessment: Safety Improvements West of Huntley [STPHS 56788(6)], Report prepared for the Montana Department of Transportation (2005), 7-8, 13-14; Malone, et al., Montana, 173; Alice A. Ridge and John Wm. Ridge, Introducing the Yellowstone Trail: A Good Road from Plymouth Rock to Puget Sound, (Altoona, WI: Yellowstone Trail Publishers, 2000), 82; Harold A. Meeks, On the Road to Yellowstone: The Yellowstone Trail ad American Highways, 1900-1930, (Missoula: Pictorial Histories, 2000), 106, 109, 112; State Engineer's Office, Maps Showing the Irrigated Area in Yellowstone County by Source of Supply, (Billings: Billings Commercial Club, 1943), np.
- 17. Billings City Directories, 1950-1995; U.S. Census Records, 1950-1970; Stevens and Redman, Billings, 63.
- 18. Obituary: Harold Ruth, Billings Gazette, 17 September 1991; U.S. Census Records 1910-1930; J. F. McAlear, The Fabulous Flathead: The Story of the Development of Montana's Flathead Indian Reservation, (Polson: The Reservation Pioneers, 1962), 105-107; Paul Fugleberg, Proud Heritage: An Illustrated History of Lake County, the Lower Flathead, Mission, and Jocko Valleys, (Virginia Beach, VA: The Donning Company, 1997), 123; Obituary: Marion Cline Ruth, Billings Gazette, 5 March 2004.
- 19. Wright, "Out of this World, 'Billings Gazette, February 3, 1963.
- 20. Obituary: Harold Ruth; Obituary: Marion Cline Ruth; Billings City Directories, 1932-2004; Harold and Marion Ruth Interviews by Jon Axline, 1976 2003; Deed Book 469: 369; Drawings, "A Residence for Harold and Marion Ruth," CTA Architects, March 3, 1956; "Specifications for a Residence for Mr. and Mrs. Harold Ruth, Alkali Creek, Billings, Montana." Set No. 1. Cushing, Terrell and Associates (No Date); "Agreement Between Contractor and Owner," April 9, 1956; Wright, "Out of this World, 'Billings Gazette, February 3, 1963.
- 21. Obituaries; Billings City Directories, 1931-19911 Harold and Marion Ruth Interviews with Jon Axline, 1976-2003.
- 22. Virginia and Lee McAlester, A Field Guide to American Houses, (New York: Alfred A. Knopf, 1988), 477-479; Ranch-style House, www.Wikipedia.com; Katherine Ann Samon, Ranch House Style, (New York: Clarkson Potter, 2003), 21. Alan Hess, Ranch House, (New York: Harry N. Abrams, 2004), 11-13.
- 23. McAlester, American Houses, 477, 479; Wikipedia; Samon, Ranch House, 6, 12; Hess, Ranch House, 11, 12, 14, 17.
- 24. Samon, Ranch House, 12.
- 25. US Census Records: Yellowstone County, Montana, 1910-1930; Great Falls City Directory, 1929-1930; www.ctagroup.com; Billings City Directory, 1940; Merrill G. Burlingame and K. Ross Toole, *A History of Montana*, (New York: Lewis Historical Publishing Company, 1957), 14, 55-56; "Everett O. Terrell," *Billings Gazette*, 29 September 1988.
- 26. Interview with Gene Kolstad, Chairman of the Board, CTA Architects Engineers, by Jon Axline, 6 March 2007; "Everett O. Terrell," www.ctagroup.com.
- 27. The population of Billings mushroomed in the late 20th century, adding over 21,000 new residents between 1950 (31,834) and 1960 (52,851) alone. Project Files: Cushing & Terrell, Architects-Engineers, 1946-1958, CTA Architects Engineers, Billings, Montana.
- 28. Billings City Directories, 1948-1990; "Everett O. Terrell;" www.ctagroup.com.

National Register of Historic Places Continuation Sheet

Section number 9

Harold and Marion Ruth Residence Yellowstone County, MT

Page 12

Bibliography

Agreement Between Contractor [Lynch Construction Company] and Owner [Harold Ruth], (April 9, 1956). Document on file with Harry and Sara Axline.

Alt, David and Donald W. Hyndman. Roadside Geology of Montana. (Missoula: Mountain Press Publishing, 1991).

Babcock, Albert L. An Illustrated History of the Yellowstone Valley. (Spokane: Western Historical Publishing, 1907).

Billings City Directories, 1931 - 2005. Montana Historical Society. Helena, Montana.

Boden, Anneke-Jan. Billings: The First 100 Years. (Norfolk VA: The Donning Co., 1982).

Bradshaw, Glenda Clay, comp. Montana's Historical Highway Markers. (Helena: Montana Historical Society, 1999).

Brown, Mark H. The Plainsmen of the Yellowstone. (New York: G. P. Putnam's, 1961).

Burlingame, Merrill G. The Montana Frontier. (Helena: State Publishing, 1942).

Cheney, Roberta Carkeek. Names on the Face of Montana: The Story of Montana's Place Names. (Missoula: Mountain Press, 1990).

Cooper, Myrtle E. From Tent Town to City: A Chronological History of Billings, Montana. (Billings: The Author, 1981).

Deed Records. Clerk & Recorders Office. Yellowstone County Courthouse. Billings, Montana.

Fugleberg, Paul. Proud Heritage: An Illustrated History of Lake County, the Lower Flathead, Mission, and Jocko Valleys. (Virginia Beach, VA: The Donning Company, 1997).

General Land Office Map, 1878. Montana Department of Resources and Conservation. Helena, Montana.

Hess, Alan. The Ranch House. (New York: Harry N. Abrams, 2004).

Interview with Harry and Sara Axline by Jon Axline, September 2006.

Interviews with Harold and Marion Ruth by Jon Axline, 1976-2003.

Leeson, M.A. History of Montana, 1739-1885. (Chicago: Warner, Beers & Company, 1885).

Malone, Michael P. Montana: A Contemporary Profile. (Helena: American & World Geographic, 1996).

Malone, Michael P. Richard B. Roeder, and William L. Lang. *Montana: A History of Two Centuries*. Rev ed. (Seattle: University of Washington Press, 1991).

National Register of Historic Places Continuation Sheet

Section number 9

Harold and Marion Ruth Residence Yellowstone County, MT

Page 13

McAlear, J. F. The Fabulous Flathead: The Story of the Development of Montana's Flathead Indian Reservation. (Polson: The Reservation Pioneers, 1962).

McAlester, Virginia & Lee. A Field Guide to American Houses. (New York: Alfred A. Knopf, 1988).

Montana: A State Guide Book. (Helena: Department of Agriculture, Labor and Industry, 1939).

Moulton, Gary E., ed. *The Definitive Journals of Lewis & Clark: Over the Rockies to St. Louis.* (Lincoln: University of Nebraska, 2002).

Obituary: Harold Ruth. Billings Gazette (September 17, 1991).

Obituary: Marion Cline Ruth. Billings Gazette (March 5, 2004).

Progressive Men of the State of Montana. (Chicago: A. W. Bowen, 1902).

Renz, Louis Tucker. History of the Northern Pacific Railroad. (Fairfield WA: Ye Galleon Press, 1980).

Robertson, Donald B. Encyclopedia of Western Railroad History. Volume II (Dallas: Taylor Publishing, 1991).

Samon, Katherine Ann. Ranch House Style. (New York: Clarkson Potter, 2003).

Sanders, Helen Fitzgerald. History of Montana. Three volumes (Chicago: Lewis Publishing, 1913).

Specifications for a Residence for Mr. and Mrs. Harold Ruth, Alkali Creek, Billings, Montana. Set No. 1. Cushing, Terrell and Associates (no date). Document on file with Harry and Sara Axline, Billings, Montana.

Spritzer, Don. The Roadside History of Montana. (Missoula: Mountain Press, 1999).

Stevens Karen and Dee Ann Redman. Billings A to Z (Billings: The Friends of the Library, 2000).

US Census Records, 1900-1930. Montana Historical Society, Helena.

Wright, Kathryn. "Out of this World' - 7 Minutes From Town." Billings Gazette (February 3, 1963).

___. "Concrete with a Past." Billing Gazette, no date.

"YC Loses Longtime Supporters." *Hoofprints from the Yellowstone Corral of the Westerners*. 22:1 (Spring-Summer 1992).

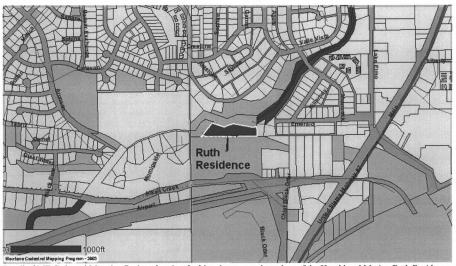
(8-86)

United States Department of the Interior National Park Service

National Register of Historic Places Continuation Sheet

Section 10

Harold and Marion Ruth Residence Yellowstone County, MT



Detail of MT Cadastral Mapping Project showing the historic property boundary of the Harold and Marion Ruth Residence. http://cadastral.mt.gov/

NPS Form 10-900-a (8-86)

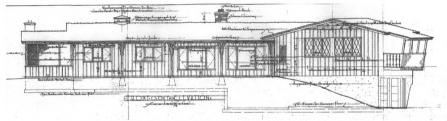
OMB Approval No. 1024-0018

United States Department of the Interior National Park Service

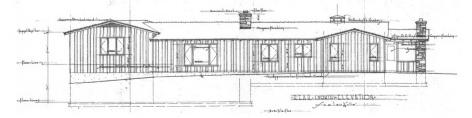
National Register of Historic Places Continuation Sheet

Drawings

Harold and Marion Ruth Residence Yellowstone County, MT



Harold and Marion Ruth Residence, architectural drawings by Cushing and Terrell, March 18, 1956.




(8-86)

NPS Form 10-900-a

OMB Approval No. 1024-0018

United States Department of the Interior National Park Service

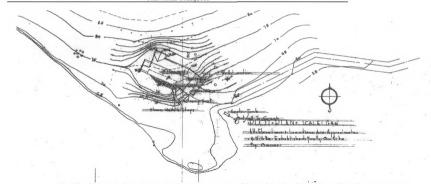
National Register of Historic Places Continuation Sheet



National Register of Historic Places

Continuation Sheet
Drawings

Harold and Marion Ruth Residence Yellowstone County, MT Page 17



Harold and Marion Ruth Residence, plot plan and topography, architectural drawings by Cushing and Terrell, March 18, 1956.

National Register of Historic Places Continuation Sheet

Photographs

Harold and Marion Ruth Residence Yellowstone County, MT



South and west elevations of Residence, c.1957 (above) and February 1958 (below)



(8-86)

United States Department of the Interior National Park Service

National Register of Historic Places **Continuation Sheet**

Photographs

Harold and Marion Ruth Residence Yellowstone County, MT



South and east elevations of residence, June 1965.

National Register of Historic Places Continuation Sheet

Photographs

Harold and Marion Ruth Residence Yellowstone County, MT Page 20



The east wing, including the garage and balcony, are detailed in this early 1960s photo (above).



View from south end of property to the north, February 1958.

B 1958


National Register of Historic Places Continuation Sheet

Photographs

Harold and Marion Ruth Residence Yellowstone County, MT



c. 1958 photos of the dog kennel. The Ruths raised Black Labrador retrievers.



National Register of Historic Places Continuation Sheet

Photographs

Harold and Marion Ruth Residence Yellowstone County, MT Page 22

The photographs that accompany this nomination were taken by Jon Axline on October 24, 2006, using a high-resolution digital camera. In accordance with the March 2005 Photo Policy expansion, the photos are printed on HP Premium Plus Photo Paper, using a Hewlett Packard 100 gray photo cartridge. This combination of paper and inks is included on the NR's list of "Acceptable Ink and Paper Combinations for Digital Images." The images are also recorded on a CD with a resolution at least 1200x1800 pixels, 300 dpi in "true color" 24-bit format.