


Photograph # 8

Rock Point Hotel
40 North River Road
Gold Hill, Oregon Jackson County
Photographer Person Bein
Negative: Jacksonville Museum
Date of Photo: 1883
View: From South and East, including bridge at
Rock Point

Rock Point Hotel 40 North River Road Gold Hill, Jackson County, Oregon

Peter Britt Photo, c. 1883 Jacksonville Museum Box 480 Jacksonville, Oregon 97530

1 of 8 Historic View of site



SEP 4 1980

Photograph # 7

Rock Point Hotel 40 North River Road

2 of 8 Historic view of site

Rock Point Hotel 40 North River Road Gold Hill, Jackson County, Oregon

Peter Britt Photo, c. 1883 Jacksonville Museum Box 480 Jacksonville, Oregon 97530

JAN 1 4 1980



Rock Point Hotel 40 North River Road Gold Hill, Jackson County, Oregon

Photographer Unknown, c. 1900 Negative at 611 Beach Street Ashland, Oregon 97520

3 of 8 Historic View of Front (South) Elevation SEP 4 1960

Photograph # 6

Rock Point Hotel
40 North River Road
Gold Hill, Oregon Jackson County
Photographer: Unknown
Negative: Location unknown(copy neg-Terry Skibby)
(Original Photo in owners possession)
Date of Photo: c. 1900
View: Frost and South Elevation



Rock Point Hotel 40 North River Road Gold Hill, Jackson County, Oregon Photographer: Terry Skibby Negative: Terry Skibby Date of Photo: April, 1979 View: South and front elevation

Rock Point Hotel 40 North River Road Gold Hill, Jackson County, Oregon

Terry Skibby Photo, 1979 611 Beach Street Ashland, Oregon 97520

4 of 8 South Elevation

JAN : 4 1980



Photograph # 2

Rock Point Hotel 40 North River Road Gold Hill, Oregon Photographer: Terry Skibby Negative: Terry Skibby Date of Photo: April, 1979 View: From South and West

JAN 1 4 1980

Rock Point Hotel 40 North River Road Gold Hill, Jackson County, Oregon

Terry Skibby Photo, 1979 611 Beach Street Ashland, Oregon 97520

5 of 8 View from Southwest



Photograph # 5

Rock Point Hotel 40 North River Road Gold Hill, Oregon, Jackson County Photographer, Terry Skibby Negative: Terry Skibby View: West elevation of main block of Hotel Date of Photo: April, 1979

Rock Point Hotel 40 North River Road Gold Hill, Jackson County, Oregon

JAN 1 4 1980

Terry Skibby Photo, 1979 611 Beach Street Ashland, Oregon 97520

6 of 8 Detail of west elevation



SEP 4 1980


Rock Point Hotel 40 North River Road Gold Hill, Oregon Photographer: Terry Skibby Date of Photo: April, 1979 View: North and West Negative: Terry Skibby

Rock Point Hotel 40 North River Road Gold Hill, Jackson County, Oregon

JAN 1 4 1980

Terry Skibby Photo, 1979 611 Beach Street Ashland, Oregon 97520

7 of 8 View of West and part of North Elevations



SEP 4 1980

Photograph # 4

Rock Point Hotel 40 North River Road Gold Hill, Oregon, Jackson County Photographer: Terry Skibby Negative: Terry Skibby Date of Photo: April, 1979 View: North and East

JAN 1 4 1984

Rock Point Hotel 40 North River Road Gold Hill, Jackson County, Oregon

Terry Skibby Photo, 1979 611 Beach Street Ashland, Oregon 97520

8 of 8 Fast Flevation




Photo #5

Rock Point Hotel

40 North River Road

Gold Hill, Oregon Jackson County

Photographer: Kay Atwood

102 So. Pioneer
Ashland, Or 97520

Negative: (same)

Date of Photo: February, 1980 (A)

View: Rock Point Hotel and Barn (looking northeast)



Rock Point Hotel

40 North River Road

Gold Hill, Oregon (Jackson County)

Photographer: Kay Atwood

102 So. Pioneer

Ashland, Or, 97520

Negative: Same

Date: Febrary, 1980

Vlew: Barn (Duilding ★) west and south

elevations

FEB 2 9 1980




Photo # 7

FEB 2 9 1980

Rock Point Hotel
40 North River Road
Gold Hill, Oregon Jackson County
Photographer: Kay Atwood

102 So. Pioneer Ashland, Or 97520

Negative: Same

Date: February, 1980

View: close up view of Photo 6

Barn (building A)



Photo 8

```
Rock Point Hotel
40 North River Road
                                       FEB 2 9 1980
Gold Hill, Oregon Jackson County
Photographer: Kay Atwood
               102 So. Pioneer
               Ashland, Oregon 97520
Negative:
               Same
              (Building A) Barn (February, 1980)
Date:
View:
               west elevation of Barn
```

SEP 4 1980



Photo 🏈

Rock Point Hotel 40 North River Road

Gold Hill, Oregon Jackson County

FEB 2 9 1980

Photographer: Kay Atwood

102 South Pioneer

Ashland, Oregon 97520

Negative: Sa.me

Water Tower-south elevation (Buildi View:

Date:

February, 1980




Photo **go**

Rock Point Hotel 40 North River Road

Gold Hill, Oregon Jackson County

FEB 2 9 1980

Photographer: Kay Atwood

102 So. Pioneer

Ashland, Oregon 97520

Negative: Same

View: Water Tower -west and south elevation

Date: February, 1980 (Building C)



Rock Point Hotel
40 North River Road
Gold Hill, Oregon (Jackson County)
Photographer: Kay Atwood
102 So. Pioneer

Ashland, Oregon 97520 Same

Date: February, 1980

View: Wagon shed, now truck barn(old

granary at far end (now a shop)
East elevation (Building B)

SEP 4

1 1980




Photo: h

Rock Point Hotel 40 North River Road

Gold Hill, Oregon Jackson County

Photographer:

Kay Atwood 102 So. Pioneer

Ashland, Oregon 97520

Negative: Same

Date: February, 1980

View: Cold Storage Plant (Building d)

west and south elevations

SEP 4 1980



Building I

Rock Point Hotel

1980 JUL 1

40 North River Road

Gold Hill, Oregon Jackson County

Photographer: Kay Atwood

102 So. Pioneer

Ashland, Oregon 97520

Negative: Same

February, 1980 Date:

View: Looking northeast from Hotel

toward Buildings B, C, D and E on north side of Railroad tracks




Photo j

Rock Point Hotel 40 North River Road	JUL 1 1980	
Gold Hill, Oregon	Jackson County	
Photographer:	Kay Atwood	
	102 So. Pioneer	
	Ashland, Oregon 97520	
Negative:	Same	
Date:	February, 1980	
View:	Buildings D 1 and D 2	
	west and south elevations:	
	D1 - metal shed over well	
	D2 - wood building (orig. black-	
	smith's shop) SEP 4 1980	



Photo k

Rock Point Hotel
40 North River Road

JUL 1 1980

Gold Hill, Oregon, Jackson County

Photographer: Kay Atwood

102 So. Pioneer

Ashland, Oregon 97520

Negative: Same

Date: February, 1980

View: D3 Metal shed, west and south

elevations

SEP 4 1980



JUL 1 1980

Rock Point Hotel

40 North River Road

Gold Hill, Oregon, Jackson County Kay Atwood

Photographer:

102 So. Pioneer

Ashland, Oregon 97520

Negative: Same

Date: February, 1980

View: Building E, Packing Shed

West and south elevations




Photo m

Rock Point Hotel 40 North River Roa	.a JUL	1 1980
Gold Hill, Oregon,	Jackson County	CLD
Photographer:	Kay Atwood	SEP 4 1980
5 1	102 So. Pioneer	,000
	Ashland, Oregon 975	20
Negative:	Same	
View:	Building El (metal	shed, serves
Date:	as orchard workers (south elevation) February, 1980	restrooms)
Da ve •	1001441, 1700	



```
Photo: n
1980
```

Orchard Office, Building E 2
West and north elevations

SFP

```
Gold Hill, Oregon, Jackson County
Photographer: Kay Atwood
102 So. Pioneer
Ashland, Oregon 97520
```

February, 1980

Same:

Rock Point Hotel 40 North River Road

Negative:

Date:



Photo o

Rock Point Hotel 40 North River Road Gold Hill, Jackson County, Oregon Kay Atwood Photographer: 102 So. Pioneer Ashland, Oregon 97520 Negative: Same Views Building E 3 West elevation February, 1980 Dates SFP

JUL 1 1980

4 1980