# **United States Department of the Interior National Park Service**

# **National Register of Historic Places Inventory**—Nomination Form

code

See instructions in How to Complete National Register Forms Type all entries—complete applicable sections

### 1. Name

Vincentown Historic District historic

and or common

# Location

street & number Multiple

New Jersev

city, town Southampton Township

034

## Classification 3.

**Present Use** Category Ownership Status <u>X</u> district \_ public <u>\_\_\_\_x</u> occupied agriculture ..... museum \_\_ park \_\_\_ building(s) \_ private \_ unoccupied X commercial X both X educational \_\_\_\_ structure work in progress private residence  $\frac{\overline{X}}{\overline{X}}$  religious \_ site **Public Acquisition** Accessible entertainment \_ in process X yes: restricted X government scientific \_ object being considered \_\_\_ yes: unrestricted industrial transportation no military other: NA

vicinity of

vicinity of

county

Burlington

### 4. Owner of Property

state

Multiple

street & number

# city, town

### **Location of Legal Description** 5,

courthouse, registry of deeds, etc. Clerk's Office, Burlington County Office Building

49 Rancocas Road street & number

Trenton

city, town

city, town

Mt. Holly,

state New Jersey 08060

state

state

## **Representation in Existing Surveys** 6,

title	Burlington County	Inventory	has this property	y been deter	mined el	igible?	/ y	es <u>X</u> no
date	1976			federal	sta	te	X county	local
deposi	itory for survey records	Office of New	Jersey Heritage,	CN 404,				
	Trenton				-4-4-	New	Jersey	08625

For NPS use only received OCT 27 1987 date entered SEP 21 1988

-NA not for publication

**code** 005

# 7. Description

Condition		Check one	Check one	
X excellent	deteriorated	_X_ unaltered	_X_ original site	
X good	ruins	$\underline{\mathbf{X}}$ altered	moved date	
<u> </u>	unexposed			

Describe the present and original (if known) physical appearance

### DESCRIPTION

The Vincentown Historic District, located within Southampton Township, Of the 188 buildings in the district, 160 are contains roughly 200 properties. Most of these contributing structures are 19th century (80%) contributing. although a few are late 18th century and early 20th century. Less than 8% of the The center of the village, especially buildings were constructed after 1930. Main Street, is dominated by simple, gabled, two-story homes. During the second half of the nineteenth century, at the height of Vincentown's prosperity, the village center also supported shops, taverns, a tannery, and grist and sawmills, all of which were integral to the commercial life of Southampton Township. At the periphery of the district, along Mill Street, are situated a number of homes representing popular nineteenth century building tastes. Federal, Greek Revival, Gothic, Queen Anne, Italianate, Shingle, and Bungalow styles are all represented. Vincentown has not undergone any major additions since the 1920s, and thus it exists today with a large amount of its original integrity intact.

The town is composed mainly of simple traditional structures which are harmoniously arranged along seven streets. The streets, each with their own particular function and character, are compactly arranged on the nearby dry upland terrain.

The town streets can each be identified as fitting one of three or four types and from these we can identify various zones of land use which developed over the years. The main business district in town was confined along Main Street south to just below Grange Street. This street contained a blend of residential, commercial, commercial-residential, and institutional buildings. We find a wider variation in scale and style here than on any of the other town streets. Sizes range from the one room shop at 47 Main Street (Inventory #4b) to the Methodist Church (Inventory #18). Buildings are also noticeably closer together and closer to the street than elsewhere in town, a function of increased land values in the prime commercial district. Geographically, the street is laid out on the uplands east of the creek and it follows the contour of the creek bank south and southeast.

The flood plain of the creek in the village district dictated another distinct zone of activity. For obvious reasons it was an area generally considered undesirable for most building purposes. The saw-and grist-mills, however, were constructed in this zone (Inventory #87 and 200) in order to make use of the stream's water power. The result is that a major green space has always existed near the center of the town focused on the stream and pond. The only major building activity in this area occurred along Mill Street, the major thoroughfare into town from the West. The section of Mill Street located within the flood plain had a special character of its own. It was an extension of the business district running from Main Street out to the gristmill, but unlike Main there were only small to medium size buildings which housed tradesmen's shops. United States Department of the Interior National Park Service

# National Register of Historic Places Continuation Sheet

Section number \_\_\_\_7 Page \_\_\_\_2

Vincentown Historic District, Southampton Township, Burlington County, NJ

The only exception to this is the Episcopal Church built on the bank of the creek in 1871.

At the gristmill site, Mill Street reaches the edge of the creek's flood plain. From here the street rises onto the upland west of the creek, which was from the earliest period of the town's development, considered the most desirable residential area in town. Ten houses are located along this part of Mill Street forming the western flank of and the principal entrance to the historic district. They range in date from late 18th to early 20th century and generally occupy large lots. The houses themselves are medium to large structures and all possess distinctive stylistic designs characteristic of their respective periods of origin: Federal, Italianate, Gothic, Queen Anne, Shingle and Bungelow designs are all represented. These houses, predictably, have been the residences of some of the towns most prosperous citizens.

A number of other streets in town represent yet another type of streetscape. Pleasant Street, Plum Street, Church Street, Red Lion Road (northern end) and the lower part of Main Street are all more typical residential streets generally containing small to medium sized houses. The predominant house type on these streets is some form of narrow and deep 2 to  $2\frac{1}{2}$  story structure situated close to the street and occupying a narrow, deep lot. In two cases, narrow alleys run parallel to the streets behind the house lots offering access to tables and other outbuildings.

Nearly all of the buildings which comprise the town are represented by only a few major types and trends which fit neatly into the plan and character of the settlement. Two main types, which are identified here simply as Types 1 and 2, predominate and form the vernacular or "common language" basis of the town's architecture.

Type 1 is the oldest of the two types and was probably the most common building type in the town prior to the mid 19th century. The main characteristics of this type are its 2 story elevation and one room deep plan with a simple gable roof with ridge parallel to the street. This format produces a building with distinctly tall and narrow (12 to 16 feet) gable end side walls. The front walls would always be at least as wide as the building's depth but would more typically be two to three times as wide. The floor plans of these basic structures could vary considerably depending on period of construction and use. Early plans are especially difficult to identify as changes in use and plan have obscured the original character of early buildings. Early structures of this type probably contained simple kitchen and parlor plans or just plain kitchen plans. This is a house type which survives through the 19th century and was commonly formalized into a 5-bay center hall type. This later form, however, is not found in the town plan. Because of the variations in plan the window/door

OCT 27 1987

United States Department of the Interior National Park Service

# National Register of Historic Places Continuation Sheet

Section number7	Page	Vincentown Historic District, Southampton
	9	Township, Burlington County, NJ

or bay arrangement on the facade varies a great deal in the Type 1 and will be described individually in the inventory. (Examples found at 74 Main, Inventory #30; 148 Main, Inventory #65; 35 Mill, Inventory #95; and 36 Plum, Inventory #130).

The second major type, Type 2, represents in a general sense, a 90 degree rotation of the structure on the lot producing a building with a narrow street front and a standard two room depth. The roof line does not rotate, however, so that instead the gable span is lengthened to cover the long dimension. The obvious advantage of this plan is that in a town where space is at a premium, more buildings can be fitted along a street. A reasonable hypothesis regarding Vincentown's development is that Type 1 buildings, being the common traditional form, were freely used in the formative phase of development when there were few structures. Then, as the town grew and space became a more practical concern, the Type 2 "town house" was relied on more routinely. (Examples found at 67 Pleasant Street, Inventory #151; 156 Main Street, Inventory #67; 51 Plum Street, Inventory #123; and 29 Church Street, Inventory #142).

Another type of two room deep (also termed double pile) house which appears in the town in the early 19th century is the Type 2 double or duplex house. It is simply two Type 2 houses joined as one structure by a common party wall (Inventory #124-125; 55-57 Plum Street). This arrangement had the appeal of conserving construction materials as well as land and heating fuel.

Yet another double pile type is the classic full Georgian plan. This is a formal house influenced by Renaissance design and culture and intended for the wealthier citizens. It has a balanced 5 bay facade with center entrance and center hall with stair. The double rooms on one side usually served as a double parlor in the era that concerns us here. The other two rooms could serve as a library and a dining room or a dining room and a kitchen depending on the existence and use of additions to the structure. (Inventory #9 at 67 Main Street and #97 at 45 Mill Street). This type was most popular in the second quarter of the 19th century and typically employed brick construction with Federal style detailing, most notably, the double end bridged chimneys in the one or both of the gable ends. At the same time a sort of 3/5ths Georgian plan also became popular. This consists in plan of the full hallway with rooms on only one side which generates a 3 bay facade and side entrance. With respect to its massing, it is a type closely related to the basic Type 2 already identified, with the important distinction of having a decidedly more formal character as displayed in the segregated hallway plan (allowing passage through the house without entering the rooms) and the orderly 3 bay facade. Due to the approach of this inventory, in which only a few house interiors were actually investigated, the 3/5th Georgian or side hall house is classified as a Type 2 but with the "full 3 bay" distinction added to the type designation. This distinction serves as an

OCT 27 1987

United States Department of the Interior National Park Service

# National Register of Historic Places Continuation Sheet

Section number \_\_\_\_7 Page \_\_\_4

Vincentown Historic District, Southampton Township, Burlington County, NJ

indicator of the use of the Georgian plan type but only interior investigation can establish the true difference. (Inventory #100, 59 Mill and #102, 65 Mill Street).

One of the most individually significant works of architecture in the village is the John Woolston house at 53 & 57 Mill Street (Inventory #98-99). This structure was recorded in a set of measured drawings prepared by the Historic American Building Survey in the 1930's. It is an elaborate double house of one full Georgian house (5 bays) and a 3/5ths Georgian house. The result is an impressive symmetrical 8 bay facade with doors located in the third bays from either end. The house is constructed in brick and has double end bridged chimneys of the Federal style combined with simple Greek Revival woodwork detailing, a blend characteristic for the building's 1832 construction period.

By the third quarter of the 19th century desire for increased space coupled with an ability to pay for it introduced further developments in building design. One example is the full three story elevation which was used as a modification in both the full Georgian and 3/5ths Georgian houses. Together with greatly diminished roof slope visibility (made possible by the introduction of metal roofs) this form was closely associated with the Italianate or Bracket Style of the period. Good examples of the local interpretation of this style are found at 64 Mill Street (Inventory #107), an austere version with no superfluous woodwork decoration and at the head of Mill Street, 57 Main Street (Inventory #6) which exhibits rich carpenter ornamentation. A Type 2, 3 bay side hall (3/5th Georgian) example is located at 93 Main Street (Inventory #17) and a double version at 42-44 Main Street (Inventory #21-22).

Examples of various other late 19th century styles are also found in the town but on a very limited basis. The Second Empire is modestly represented by the Mansard roofed house at 177 Main Street (Inventory #50). An excellent Carpenter Gothic house at 75 Mill Street (Inventory #104) marks the western entrance to the town. Its neighbor at 71 Mill (Inventory #103) is a good example of a Shingle Style residence. The turn-of-the-century classic revival period is represented by a neo-Palladean house at 171 Main Street (Inventory #49). One of the later significant styles to appear was the Bungalow which produced 78 Mill Street (Inventory #109). A most wonderful and totally idiosyncratic Victorian structure is the Francis Lee House at 52 Pleasant Street (Inventory #166) where it looks out over Jade Creek. This is composed of a small  $2\frac{1}{2}$  story Gothic Cottage with numerous additions, porches, sun porches, balconies and sheds stretching out behind in a manner that defies description and analysis. All of these distinctive building designs contribute significantly to the character of the architecture of the town but represent a proportionately small group of buildings and were primarily the property of the wealthier citizens. Throughout United States Department of the interior National Park Service

# National Register of Historic Places Continuation Sheet

Section number 7 Page 5 Vincentown Historic District, Southampton Township, Burlington County, NJ

the 19th century the basic Type 2 vernacular structure continued to be the most common building type.

In addition to the main building types presented thus far, there are a number of ancillary features found on the individual buildings which are noted as distinguishing features in the inventory descriptions and which need some brief analysis here. Chief among these are the additions which are nearly always found on the rear of the basic form. First, the term additions refers simply to the dependent structural nature of the building section. Determining when the additions occurred requires a degree of analysis not possible here. In general it seems that most house types had at least some type of shed roof addition off the back. Some remain this way while others went through stages of enlargement. Others, especially many built in the mid-19th century or later, were apparently constructed in one stage complete with  $2\frac{1}{2}$  story rear wings. The additions, whatever their history, conform, like the main houses, to a few basic forms. Most are either sheds or gable roofed wings. Their heights vary, limited only by the height and slope of the main roof. The main function of most additions is to house the kitchen. In this respect the additions to early basic structures, such as the Type 1 kitchen-parlor house already described, would have altered the house drastically allowing for the rearrangement and alteration of the early floor plans. In later houses, however, the significance of the addition is its contribution to the overall size of a particular building. That is, two buildings which are the same basic Type 2 structure may vary appreciatively in size depending on the type of addition. It should also be noted that the basic building types, i.e., the 1, 2 and Georgian, with their various additions can be read fairly clearly in the detailed configurations on the 1908 Sanborn map reproduced for this report.

Other building "parts" identified include the following:

- 1. Porches or entrance shelters.
- 2. Verandas. As distinguished from porches, these are open roofed areas, usually on the front or side of a house intended as an outdoor living space and date from the late 19th century on.
- 3. Bays or bay windows. These are projecting structures intended to "catch light" and generally date from the second half of the 19th century.
- 4. Eaves, or the projecting overhang at the lower end of the roof. These are often noted as only slightly projecting, modest or deep. In general, slight eaves are an indication of early (pre-1830) construction.

OCT 27 1007

United States Department of the interior National Park Service

# National Register of Historic Places Continuation Sheet

Section number7 Page6	6	Vincentown Historic District, Southampton
		Township, Burlington County, NJ

- 5. Raking, or the edge of a gabled roof. This is often noted as being flush with the wall or projecting beyond. Generally, flush raking is also a sign of an early structure (pre 1830).
- 6. Windows, in particular six over six (6/6) sash or 9/6, 4/4, 2/2, 1/1, 9/1, etc. These divisions serve as important design elements in what otherwise might be a very simple structure. They also give an indication of age. 6/6: most common type and occur in any period. Are most common early to mid-19th century, however. 9/6: rare and early (pre-1820). 4/4 and 2/2: these come into vogue as larger panes of glass get cheaper and are common in last half of the 19th century. 1/1: a continuation of the trend towards larger glass, these become common around 1900.
- 7. Brick bond. Different bond patterns are indicators of building period and building quality. Most commonly are Flemish bond used up to mid-19th century and especially of facades of fine buildings and American bond which is used throughout 19th century and quite commonly on side and rear walls.

It is important to note that all of these features are only general indicators of age, some are subject to alteration, and all must be evaluated as part of a total picture in order to get a sense of a building's age and evolution.

Institutional buildings such as churches and schools represent another important category of architecture in the town. These are a diverse group of buildings. Each possess distinctive characteristics of style and form which are intended to express its function and group identity. The 1853 Methodist Church, for example, possess common mid-19th century Methodist Church characteristics: a large, plain Meetinghouse form with gable end to the street, the main hall level one story above ground level, simple classical detailing, a plain bell cupola; these are the trademarks of American Methodism of the period. In a very similar way the Carpenter Gothic design of the 1871 Episcopal Church expresses the interest in medieval christianity and its art and architecture which was common in that era. The 1922 library, on the other hand, expresses the popular Georgian Revival style commonly used in civic buildings of the first quarter of the 20th century. Its cameo scale reflects the size of the community and fits neatly into Main Street. The most enigmatic of the town institutional buildings is the Old Town Hall/Masons Lodge built in 1884 (Inventory #114). Its inconspicuous location on a back street and its plain exterior suggests a desire for anonymity that is not typical of either town halls or Masonic Lodges. It possesses strong integrity as a 19th century building and, together with the Methodist Cemetery behind it, makes a strong contribution to the historic character of the town.

OCT 27 1987

United States Department of the Interior National Park Service

# National Register of Historic Places Continuation Sheet

Section number \_\_\_\_7 Page \_\_\_\_7

Vincentown Historic District, Southampton Township, Burlington County, NJ

### INVENTORY KEY

Significance within Historic District:

- K Key buildings, those having special individual value to the district.
- C Contributing buildings, those composing the majority of buildings in the district. A minus (-) denotes historically inappropriate changes which are visable from the public right-of-way. A plus (+) denotes especially well preserved and maintained structures.
- NC Non contributing, those buildings that, due to age or appearance, do not contribute to the historic character of the district.

### Dates:

Centuries:

18thc	Eighteenth century	1700-1799
19thc	Nineteenth century	1800-1899
20thc	Twentieth century	1900-present

### Condition:

- E Excellent: No visible repairwork needed
- G Good: Need for general maintenance.
- F Fair: In need of more than routine maintenance.
- P Poor: In need of major repairs.

Use:

```
R - Residential
C - Commercial
C/R - Commercial first level, Residential above
I - Industrial
T - Religious
V - Vacant
E - Educational
O - Other
```

### NEW JERSEY OFFICE OF CULTURAL AND ENVIRONMENTAL SERVICES HISTORIC PRESERVATION SECTION STREETSCAPE SURVEY FORM, HISTORIC SITES INVENTORY NO. 0333-5

STREET NAME: Ma	-	CROSS STREETS: From Grange and Race South
MUNICIPALITY: SO	outhampton	COUNTY: Burlington

DESCRIPTION/SIGNIFICANCE: This lower section of Main Street constitutes the southern part of the village district and traditionally was the entrance to town from the Pines from which logs, cranberries, and other products were hauled for processing and shipment at the rail head. Like the upper portion of Main Street, buildings here are typically 2½ story frame with some brick, situated up to the sidewalks and close together. Most of these buildings, however, are residential in use with the exception of the north end below Grange Street where the original Friend's Meeting House (now the Grange Hall) and lumber yard are located. The main key visual features of the street derive from 1.) the general homogeniety of building types and placement and 2.) the 45 degree bend in the street, occurring between Grange and Pleasant Streets. The street is lined with hardwood trees.

APPROXIMATE NUMBER OF BUILDINGS: \_37\_\_\_\_\_ PHYSICAL CONDITION OF BUILDINGS: Excellent 25 % Good 50 % Fair 25 % Poor \_\_\_\_ % REGISTER ELIGIBILITY: Yes \_\_\_\_ Possible \_\_\_\_ No \_\_\_\_ Part of Larger District X\_\_\_\_\_ THREATS TO STREET: Roads \_\_\_\_ Development X Zoning \_\_\_\_ Deterioration \_\_\_\_ No Threat \_\_\_\_ Other \_\_\_\_ COMMENTS:

Newer housing has been added along Main below the district which in general is visually compatible. The stream to the west and southwest offers a protective belt. But land to the east will be subject eventually to new construction which will relate to and affect the district in some way. (Block 1202 #6)

MAP: SLIDES: REFERENCES:

. .

UPF 024	7-9 Vincentown Historic Dist NEW JERSEY OFFICE OF CULTURAL AND ENVI	rict, Southampton Township, Burlington County, NJ
10/81	HISTORIC PRESERVATION SLCTION STREETSCAPE SURVEY FORM	HISTORIC SITES INVENTORY NO. 0333-5
	STREET NAME: Main Street MUNICIPALITY: Southampton	CROSS STREETS: South to Race and Grange COUNTY: Burlington
NEW JERSEY DEPARTMENT OF ENVIRONMENTAL PROTECTION, OFFICE OF CULTURAL AND ENVIRONMENTAL SI RVICES, HISTORIC PRESERVATION SECTION, 109 WEST STATE STREET, TRENTON, NEW JERSEY (609) 292 · 2023	APPROXIMATE NUMBER OF BUILDINGS: APPROXIMATE NUMBER OF BUILDINGS: Excel REGISTER ELIGIBILITY: Yes Possid THREATS TO STREET: Roads Developm COMMENTS:	<pre>iscape constitutes the central section of of what was the commercial core. Most of arge in size and are, with a few ex- rance. Nearly all fit into the basic compactly fitted along the street, close is. Nearly all the buildings date from th century to early 1800's types. This retscape with its 2½ story structures sighly integral district core despite building treatments. Key visual struc- otist Church at the north end, the Methodist e Haines House at the head of Mill Street, sion.</pre>
NEW JERSEY DEPARTME HISTORIC PRESI	MAP: SLIDES: REFERENCES:	
		$\zeta$

į

7-1

NEGATIVE O FILE # 1 glass work. Decorative brick detailing found in tdwer \_ bove entrance in tower. Side windows are double rectangular in shape and all have elaborate stained Rear of church has new gabled service wing attached Front porch Brick church structure with bell tower entrance on on raking at front and open ended rafters at eaves Type 2 frame with 2 story rear wing. 3 bays with side hall. Simple detailing and 6/6 windows with gable end at street. Semicircular arched windows l story frame structure with clapboard siding and and door on main facade with tripartite window a-Plain modillions \* 9/6 on 1st front. Originally served as the par-Inventory Date DESCRIPTION: Style, Ext. Wall Fabric, Fenestration, Form, Roof,  $1^{1}_{2}$  story bungalow with stucco siding. and roof gable. Open rafters at eaves. 2 story frame house with gable roof. District/Streetscape Continuation Page # \_\_\_\_ Major Features, Alterations, Stories, etc. with balance of exterior plain. NJ. HISTORIC SITES INVENTORY sonage for the Baptist Church. hipped roof. side hall. **BSU** ¥ Ľ Ľ ⊢ 2 'Y OFFICE OF CULTURAL AND ENVIRONMENTAL SERVICES ontibao. G ы. G G ш D/S S ပ ပ Key S -Uingi 3/4 20th 3/4 19th 20th 20th DATE 1834 Ð Ð DISTRICT/STREETSCAPE CONTINUATION SHEET 1st Baptist Church of Vincentown ADDRESS/LOCATION : PROPERTY NAME HISTORIC PRESERVATION SECTION Block 1005, Lot 12 Block 1005, Lot 12 Main St. Block 1005, Lot 12 Block 1005, Lot 1 37 Main St. Block 1005, Lot 35 Main St. 33 Main St. Main St. NEW JE # JVW )PF.176 1/81 la 19 1 2a 2b

Vincentown Historic District, Southampton Township, Burlington County, NJ

Inventory # Date District/Streetscape Continuation Page # 2 N.J. HISTORIC SITES INVENTORY NEW JERSEY OFFICE OF CULTURAL AND ENVIRONMENTAL SERVICES DISTRICT/STREETSCAPE CONTINUATION SHEET HISTORIC PRESERVATION SECTION

# JVW	ADDRESS/LOCATION : PROPERTY NAME	DATE	Signifi- cance to D/S	ottibaoO	a ISU	DESCRIPTION: Style, Ext. Wall Fabric, Fenestration, Form, Roof, Major Features, Alterations, Stories, etc.	7-11 BALLY # 3114
e	<b>41 Main St.</b> Block 1006, Lot 1	الج 19thc	J	 ອ	2	Type 1 frame but fairly deep with 2 story frame rear wing. 3 bay front with door just off center. 6/6 windows. Projecting raking and boxed eaves. Full front veranda with scroll work spandrels and and turned columns.	Vincentow
4a	<b>43-45 Main St.</b> Block 1006, Lot 2	m 19thc	U	<u> </u>	8	Type 2 double with 2 bays each on 2nd floor, doors in center on first. Rear 2 story additions and full front veranda with scroll work spandrels.	n Histor
4b	47 Main St. Block 1006, Lot 2	m 19thc	ပ	<u>்</u> ட	c/v	Small 1 story, one bay frame shop with front proch. Shop window and door in front. Important example of rare shop type. See form 0333-4b for additional	ic Distr
ۍ	<b>49 Main St.</b> Block 1006, Lot 5	19thc	U	<u> </u>	<u>~</u>	Thrormation. Type 1 frame with 2 story rear shed and full front veranda. 3 bays with center entrance. Low elevati with small 2/2 windows. Shop front inserted to left side of center door having 2 shop windows flanking a recessed door.	ict, Southampto
				<u></u>			on Township
				<u> </u>			, Burlington County, N.
							1

OFFICE OF HISTORIC PRESERVATION INDIVIDUAL STRUCTURE SURVEY FORM	HISTORIC SITES INVENTORY'NO. 0333-46
HISTORIC NAME: LOCATION: 47 Main St.	COMMON NAME: BLOCK/LOT Map #4b
MUNICIPALITY: Southampton USGS QUAD: OWNER/ADDRESS:	COUNTY: Burlington UTM REFERENCES: Zone/Easting/Northing
DESCRIPTION	
Construction Date: third quarter 19thc	Source of Date: Construction details and maps.
Architect:	Builder:
Style: Functional vernacular	Form/Plan Type: One room about 12 feet square
Number of Stories: One	
Foundation: Stone	
Exterior Wall Fabric: Clapboard (asphalt shing)	e siding added).
Fenestration: 4 paned shop bay in front. 6/6	6 window in north side.
Roof/Chimneys: Nearly flat gable end roof.	
Additional Architectural Description: Very small sin Has a front po	mple function commercial type structure. orch and a small back shed.
PHOTO Negative File No.	Map (Indicate North)
	HI HI HIN
	. 49 MAIN

•

100 WEST STATE STREET, TRENTON, NEW JERSEY 08625 (609) 292 - 2023

•

STUNG, BOUNDARY DESCRIPTION, AND RELATED STRUCTURES:
Close to street with houses close on either side. Belongs to 45 Mill Street next door.
SURROUNDING ENVIRONMENT: Urban 🗆 Suburban 🗔 Scattered Buildings 🗔 Open Space 🗆 Woodland 🗔 Residential 🛛 Agricultural 🗔 Village 🗔 Industrial 🗔 Downtown Commerical 🗔 Highway Commercial 🗔 Other 🖾 Village Commerci
SIGNIFICANCE:
Good example of a very small commercial structure type, the survivals of which are probably proportionately very small. Was used variously as a cobbler shop, post office and gas station.
ORIGINAL USE:       Shop       PRESENT USE:       Vacant         PHYSICAL CONDITION:       Excellent       Good       Fair       Poor       Poor         REGISTER ELIGIBILITY:       Yes       Possible       No       Part of District       Poterioration         THREATS TO SITE:       Roads       Development       Zoning       Deterioration       Poor
No Threat D Other C Downline Comments:
REFERENCES:
102
RECORDED BY: WCB DATE: 1983 ORGANIZATION: Scangarello & Associates

-----

7-13 # EILE #

-

NEW JERSEY OFFICE OF CULTURAL AND ENVIRONMENTAL SERVICES 18/11

	Sec.				
District/Streetscape Continuation Page # _3 Inventory #	DESCRIPTION: Style, Ext. Wall Fabric, Fernestration, Form, Roof, Major Features, Alterations, Stories, etc.	Large 3 story 3 bay double pile Italianate house. 2 story rear wing, cupola, full front veranda and side entrance porch. Decorative detailing is ela- borate and includes extensive scroll work and brack eting on verandas, window molding, attic story, etc. Distinctive feature is the tree-type finial on top of cupola.	One story narrow concrete block structure with brick and large plate glass store front. Occupies the traditional site of one of the village grocery stores. Contributes to district with respect to use.	Classic type 2 frame with 2 story rear wing. 3 bays and side hall. Simple detailing includes flush raking, slightly boxed eaves, 6/6 window and gabled dormer. Full 3 bay front veranda has elaborate scroll work spandrels and brackets.	
•	asu	۲ <u>۲</u>	ບ	œ	 
	Condition	ш	ω	ច	
	Signifi- cance to D/S	key	20th NC	+ 5	
T	DATE	c 1865	3/4 20t	c 1815	
HISTORIC PRESERVATION SECTION DISTRICT/STREETSCAPE CONTINUATION SHEET	ADDRESS/LOCATION : PROPERTY NAME	57 Main St. Block 1006, Lot 6	Main St./Al's Market Block 1006, Lot 7	<b>63 Main St.</b> Block 1006, Lot 8	100 Z Z Z 100
	MAP #	9	2	ω	

Date

N.J. HISTORIC SITES INVENTORY

Y OFFICE OF CULTURAL AND ENVIRONMENTAL SERVICES UDECEDVATION CECTION NEW JE

# ~	ADDRESS/LOCATION : PROPERTY NAME	DATE	- <b>fiing</b> of son 2/	nottibu	ZE	DESCRIPTION: Style, Ext. Wall Fabric, Fenestration, Form, Roof, Maior Features. Alterations. Stories. etc.	NEGATIVE FILE #
ł			D p IS	စာ	$\frac{1}{n}$		
σ	67 Main St. Block 1006, Lot 9	c1830	t	ш	<u>م</u>	A classic late Federal 5 bay 2½ story double pile brick house with a rear 2 story frame shed and full Italianate type front veranda. Flemish bond brick on front. Other details include the double end bridged chimneys, 2 bow roofed dormers with pilasters, a semicircular fan light and decorative scroll work spandrels on compound porch columns.	incentown Histor
ð	69 Main St. Block 1006, Lot 11	e 19thc	U	<u>م</u>	R/C	Large 7 bay double pile, 2½ story frame structure with large 1 story wing off rear. Plain exterior with flush raking and slightly boxed eaves and 6/6 windows. 1st floor front has been modified for use as a Post Office.	
11	75-77 Main St. Block 1009, Lot 1	19th & 20th c	ს	<u>Р</u>	0	Remnant structure reworked after extensive fire in 1920's. Originally the upper tavern one story brick and frame sections in front with stores. 2 story frame section extends off rear.	
					<u></u>		
				······································			

NEW JERSEY OFFICE OF CULTURAL AND ENVIRONMENTAL SERVICES DISTRICT/STREETSCAPE CONTINUATION SHEET HISTORIC PRESERVATION SECTION

11/81

Inventory # Date DESCRIPTION: Style, Ext. Wall Fabric, Fenestration, Form, Roof, District/Streetscape Continuation Page # \_5 Major Features, Alterations, Stories, etc. N.J. HISTORIC SITES INVENTORY front has been altered. **BSU** 2 Condition L Signifi-cence to 2/5 ပ 19thc DATE ð

7-15 # NEC3 NEC3 Flush raking and slightly 2 story frame house with low roof and deep projecting eaves with brackets. 3 bay front with side hall. Windows are 2/2. Full front veranda. Φ in detailing with flush raking. slightly projecting [ype 1 frame with 2 story shed addition. Very simpl between buildings on ground level). 2 bays each plus 2 dormers. 6/6 windows original. 1 st floor 3 bay division on 2nd floor, assym-Double type 2 connected above 1st floor (walk way building type with flush raking and slightly proeaves and 2 small 2nd floor windows. Ist floor Simple Large type I frame attached to 87 Main. left side has been altered. jecting eaves. 3 metrical on first. projecting eaves. R 2 ပ ш ٩ ц. ပ ပ ပ c1840 c1865 19thc ADDRESS/LOCATION : PROPERTY NAME Allen's Department Store Block 1009, Lot 5 00T 27 237 4 8 ო 87 Main St. Block 1009, Lot 5 2 83-85 Main St. Block 1009, Lots 81 Main St. Block 1009, Lot Main St. #JVW 13,14 15a 15b 12

N.J. HISTORIC SITES INVENTORY Date ( District/Streetscape Continuation Page # <u>6</u> Inventory #	DESCRIPTION: Style, Ext. Wall Fabric, Fenestration, Form, Roof, NEGATIVE Major Features, Alterations, Stories, etc. FILE #	
SERVICES / N	USE D/S D/S D/S D/S D/S D/S D/S D/S D/S D/S	
	DATTE DA	
NEW JE' Y OFFICE OF CULTURAL AND ENVIRONMENTAL HISTORIC PRESERVATION SECTION DISTRICT/STREETSCAPE CONTINUATION SHEET	ADDRESS/LOCATION : PROPERTY NAME	

6

	HISTORIC PRESERVATION SECTION DISTRICT/STREETSCAPE CONTINUATION SHEET		-			District/Streetscape Continuation Page # <u>6</u> Inventory #		
<b>*</b> 01	ADDRESS/LOCATION : PROPERTY NAME	DATE	D/S cance to Signifi-	Condition	A A A	DESCRUPTION: Style, Ext. Wall Fabric, Fenestration, Form, Roof, Major Features, Alterations, Stories, etc.	NEGATIVE FILE #	7-16
1 <i>č</i>	<b>91 Main St.</b> Block 1009, Lot 10	c1840	÷	 თ	<u>~</u>	Typical type 2 frame house with salt box rear shed 3 bay front with side hall. Flush raking and slight projecting eaves. Two bow-roofed dormers and 6/6 windows. Full front veranda without detailing.	>	Vincent
17	Main St. Block 1009, Lot 11	c1860	ы	 9	~~~~~~~~~~~~~~~~~~~~~~~~~~~~~~~~~~~~~~	Type 2 frame with full 3 bay 3 story elevation. 2/2 windows, side hall entrance with transom and full front veranda.	own Hist	own Hict
18a	Main St./Vincentown Methodist1853 Episcopal Church Block 1009, Lot 12	<b>t</b> 1853	Key	<u>.</u> ш		stic m.19th c ME Church. 2 story brick with pedimented gable end. Facade has en floor with main floor above. Bays are d with plain brick pilasters. Main floon d ground floor front windows are stained ep projecting eaves and raking are ornam e scroll modillions. Simple one story se a at gable end. See form 0333-18 for	oric District, Sou	orio District Cou
18b	Parish house Block 1009, Lot 12	1969	Ŧ	ш		additional information. Simple 2 story brick annex with 6/6 windows and wood cornice detailing.		-1
19	105 Main St. Block 1009, Lot 13	m.19thc	<u>ట</u> చ	<u>~</u>		Type 2 frame with smaller type 2 addition recessed on right side, both with entrances. Original windows are 6/6. Raking and eaves project and are boxed. Front veranda with turned posts.	,	<b>m</b> 1.4
							), Burlington C	
· · · · · · · · · · · · · · · · · · ·							County, NJ	

INDIVIDUAL STR			
HISTORIC NAME: LOCATION:	Methodist Episcopal Church at Main Street Vincentown	COMMON NAME: BLOCK/LOT	<b>Ma</b> p #18
MUNICIPALITY:	Southampton		Burlington
USGS QUAD: OWNER/ADDRES	S:	UTM REFERENCES	S: Zone/Easting/Northing
	-		
DESCRIPTION			
Construction Da	ite: 1853	Source of Date:	Date stone and style
Architect:		Builder:	
Style:	Simplified Greek Revival	Form/Plan Type:	Rectangular with axial plan
Number of Stori	ies: Two		
Foundation:	Brick		
Exterior Wall Fa	bric: American bond brick		
Fenestration:	Large rectangular stained glass	windows, double	e hung.
Roof/Chimneys:	Gable		
ground st	itectural Description: Meeting hall is ory hanging entrance hall and sta	ir case. Simpl	ified classical detailing
ground st includes with cons		air case. Simpl ed gable end. F simple two stage	lified classical detailing Projecting eaves and raking bell tower is at gable
ground st includes with cons ridge abd	itectural Description: Meeting hall is fory hanging entrance hall and sta plain brick pilasters. Pedimente sole bracket detailing. Also, a so ove entrance. A 2 story shed add	air case. Simpl ed gable end. F simple two stage	lified classical detailing Projecting eaves and raking bell tower is at gable built onto rear of building.
ground st includes with cons ridge abd	itectural Description: Meeting hall is ory hanging entrance hall and sta plain brick pilasters. Pedimente ole bracket detailing. Also, a s	air case. Simpl ed gable end. F simple two stage	lified classical detailing Projecting eaves and raking bell tower is at gable
ground st includes with cons ridge abd	itectural Description: Meeting hall is fory hanging entrance hall and sta plain brick pilasters. Pedimente sole bracket detailing. Also, a so ove entrance. A 2 story shed add	air case. Simpl ed gable end. F simple two stage	lified classical detailing Projecting eaves and raking bell tower is at gable built onto rear of building.
ground st includes with cons ridge abd	itectural Description: Meeting hall is fory hanging entrance hall and sta plain brick pilasters. Pedimente sole bracket detailing. Also, a so ove entrance. A 2 story shed add	air case. Simpl ed gable end. F simple two stage	lified classical detailing Projecting eaves and raking bell tower is at gable built onto rear of building.
ground st includes with cons ridge abd	itectural Description: Meeting hall is fory hanging entrance hall and sta plain brick pilasters. Pedimente sole bracket detailing. Also, a so ove entrance. A 2 story shed add	air case. Simpl ed gable end. F simple two stage	lified classical detailing Projecting eaves and raking bell tower is at gable built onto rear of building.
ground st includes with cons ridge abd	itectural Description: Meeting hall is fory hanging entrance hall and sta plain brick pilasters. Pedimente sole bracket detailing. Also, a so ove entrance. A 2 story shed add	air case. Simpl ed gable end. F simple two stage	lified classical detailing Projecting eaves and raking bell tower is at gable built onto rear of building.
ground st includes with cons ridge abd	itectural Description: Meeting hall is fory hanging entrance hall and sta plain brick pilasters. Pedimente sole bracket detailing. Also, a so ove entrance. A 2 story shed add	air case. Simpl ed gable end. F simple two stage	lified classical detailing Projecting eaves and raking bell tower is at gable built onto rear of building.
ground st includes with cons ridge abd	itectural Description: Meeting hall is fory hanging entrance hall and sta plain brick pilasters. Pedimente sole bracket detailing. Also, a so ove entrance. A 2 story shed add	air case. Simpl ed gable end. F simple two stage	lified classical detailing Projecting eaves and raking bell tower is at gable built onto rear of building.
ground st includes with cons ridge abd	itectural Description: Meeting hall is fory hanging entrance hall and sta plain brick pilasters. Pedimente sole bracket detailing. Also, a so ove entrance. A 2 story shed add	air case. Simpl ed gable end. F simple two stage	lified classical detailing Projecting eaves and raking bell tower is at gable built onto rear of building.
ground st includes with cons ridge abd	itectural Description: Meeting hall is fory hanging entrance hall and sta plain brick pilasters. Pedimente sole bracket detailing. Also, a so ove entrance. A 2 story shed add	air case. Simpl ed gable end. F simple two stage	lified classical detailing Projecting eaves and raking bell tower is at gable built onto rear of building.

2

Situated close to street. Lot to south, originally occupied by ministers residence now has modern 2 story brick community building situated toward back of lot.

SURROUNDING ENVIRONMENT: Urban Suburban Scattered Buildings Open Space Woodland Residential Agricultural Village I Industrial Downtown Commerical Highway Commercial Other I
•
SIGNIFICANCE:
This is one of Vincentown's three churches which continues in operation today. Architecturally it is a good example of a mid-19thc Methodist church Characterized by a simple gable end structure with the meeting hall located on the second floor.
ORIGINAL USE: Church PRESENT USE: Same PHYSICAL CONDITION: Excellent II Good Fair Poor REGISTER ELIGIBILITY: Yes Possible No Part of District II
REGISTER ELIGIBILITY: Yes Possible No Part of District THREATS TO SITE: Roads Development Zoning Deterioration No Threat Of Other COMMENTS:
REFERENCES:
RECORDED BY: WCB DATE: 1983 ORGANIZATION: Scangarello & Associates

OFFICE OF HISTO	AKIMENT OF ENVIRONMENTAL PROTECT RIC PRESERVATION UCTURE SURVEY FORM	ION /-1/ Vincentown Historic District, Southampton Twp., Burlington County, HISTORIC SITES INVENTORY NO. 0333-18
HISTORIC NAME: LOCATION:	Methodist Episcopal Church at Main Street Vincentown	COMMON NAME: BLOCK/LOT Map #18
MUNICIPALITY: USGS QUAD: OWNER/ADDRESS		COUNTY: Burlington UTM REFERENCES: Zone/Easting/Northing
DESCRIPTION		
Construction Dat	te: 1853	Source of Date: Date stone and style
Architect:		Builder:
Style:	Simplified Greek Revival	Form/Plan Type: Rectangular with axial plan
Number of Storie	es: Two	
Foundation:	Brick	
Exterior Wall Fai	bric: American bond brick	
Fenestration:	Large rectangular stained glass	windows, double hung.
Roof/Chimneys:	Gable	
ground st includes with cons	ory hanging entrance hall and sta plain brick pilasters. Pedimento ole bracket detailing. Also, a s	a located on 2nd floor level with low air case. Simplified classical detailing ed gable end. Projecting eaves and raking simple two stage bell tower is at gable ition has been built onto rear of building.
рното М	Negative File No.	Map (Indicate North)
		Main Street

100 WEST STATE STREET, TRENTON, NEW JERSEY 08625 (609) 292 - 2023

2

Situated close to street. Lot to south, originally occupied by ministers residence now has modern 2 story brick community building situated toward back of lot.

SURROUNDING ENVIRONMENT: Urban Suburban Scattered Buildings Open Space Woodland Residential Agricultural Village Industrial Downtown Commerical Highway Commercial Other
SIGNIFICANCE:
This is one of Vincentown's three churches which continues in operation today. Architecturally it is a good example of a mid-19thc Methodist church characterized by a simple gable end structure with the meeting hall located on the second floor.
ORIGINAL USE:       Church       PRESENT USE:       Same         PHYSICAL CONDITION:       Excellent [X]       Good []       Fair []       Poor []         REGISTER ELIGIBILITY:       Yes []       Possible []       No []       Part of District [X]         THREATS TO SITE:       Roads []       Development []       Zoning []       Deterioration []         No Threat [X]       Other []       COMMENTS:       Image: Comparison of the comp
REFERENCES:
RECORDED BY: WCB DATE: 1983 ORGANIZATION: Scangarello & Associates

		*	NEGATI	sted ng on	tory front ers,	Now had portico ed al
	N.J. HISTORIC SITES INVENTORY Date	District/Streetscape Continuation Page # 7 Inventory #	DESCRIPTION: Style, Ext. Wall Fabric, Fenestration, Form, Roof, Major Features, Alterations, Storics, etc.	A full 5 bay, center hall, 3 story frame Bracketed Italianate type. Moderate scroll work detailing on full front vernada and at eaves. 6/6 windows with shutters and blinds.	Large double side hall structure with full 3 story elevation. Flat roof with deep eaves and small brackets is an Italianate feature. Full 6 bay front veranda. 2/2 windows, some with original shutters.	Full 3 story 5 bay center hall brick structure. Now with aluminum siding this structure originally had simple Italianate detailing, including a front portico with 2nd floor balcony, and a stuccoed and scored exterior. Structurally intact, but with poorly al-
	ន		USE Distribution	α	~	ပ
	VIC		Condition	U	<u>ں</u>	ശ
	ENTAL SERVICES		Signifi- cance to S\G	<u>t</u>	t	්
	RONMENT	्रा	DATE	c 1870	c1870	c1865
	NEW JE' Y OFFICE OF CULTURAL AND ENVIRONME HISTORIC PRESERVATION SECTION	DISTRICT/STREETSCAPE CONTINUATION SHEET	ADDRESS/LOCATION : PROPERTY NAME	<b>38 Main St.</b> Block 1004, Lot 1	42-44 Main St. Block 1004, Lots 2 & 3	Main St./Heritage Bank Block 1003, Lot 8
Urr-1/b		D	MAP #	20	21/22	23

7-18

NEGATIVE

	Block 1003, Lot 8				with aluminum siding this structure originally nad simple Italianate detailing, including a front por with 2nd floor balcony, and a stuccoed and scored exterior. Structurally intact, but with poorly al- tered exterior.
24	Block 1003, Lot 9				Parking area for bank. Originally the site of a store.
25	<b>56 Main St./Jim's Town Tavern</b> (originally known as the Lower Tavern) Block 1003, Lot 10	c 1830	්	<u></u>	2½ story 5 bay center hall brick structure with brick cornice. Large one story addition has been added on front which is intrusive (no windows, "Mediterranean door", etc.) and back and sides have been aluminum sided. However, main struc- ture is intact and building continues in tavern
26	58 Main St. Block 1003, Lot 11	e. 19thd C		 ల	Type 1 frame structure which abuts the tavern on north side. Has flush raking, 2 roof dormers and full front screened porch. Five bay front is divided into a 3 bay side entrance and a two bay side entrance house. Original windows were 6/6.

101 27

Vincentown Historic District, Southampton Township, Burlington County, NJ

NEW JERSEY OFFICE OF CULTURAL AND ENVIRONMENTAL SERVICES HISTORIC PRESERVATION SECTION

2

N.J. HISTORIC SITES INVENTORY

Date

7-19

	DISTRICT/STREETSCAPE CONTINUATION SHEET		Q		┢	District/Streetscape Continuation Page # B Inventory #	
MAP #	ADDRESS/LOCATION : PROPERTY NAME	DATE	D/S Cauce to Signage-	Condition	350	DESCRUPTION: Style, Ext. Wall Fabric, Fenestration, Form, Roof, Major Features, Alterations, Stories, etc.	FILE #
27	60 Main St. Block 1003, Lot 12	e. 19thc	່ບ	E	<u>گرم</u>	Similiar to 58 Main in basic form and bay division repeating the 3 bay/2 bay double front. No dormers. Also, front has been adversely effected by the ad- dition of a plate glass store window and an imita- tion stone siding.	V IIICEILLOWI
28 <b>a</b>	<b>64 Main St.</b> Block 1003, Lot 13	e. 19thd	t	<u>ບ</u>	с/н	Type 1 three bay frame structure with rear salt box shed. Center door is flanked by two late 19thc type commercial bay windows. Other windows are all 6/6.	historic
78b	<b>66 Main St.</b> Block 1003, Lot 13	c1830	U	к 	~	Type 2 brick structure. 3 bays with side hall and Federal style detailing: arched fan light over door, double end bridged chimney, 2 dormers and Flemish bond facade with brick cornice. Abuts 64 Main on north wall.	
29	<b>68 Main St.</b> Block 1003, Lot 14	e 19thc	ڻ ٺ	<u>к</u>		Type 2 three bay frame structure with flush raking and 2/2 windows (added later). Aluminum siding and front porch.	ournampro:
30	74 Main Block 1003, Lot 15	e. 19thd	ť	_ع ع		Type 1 frame with 2 bay front, rear 2 story shed, and a 1½ story wing on right side. Has flush raking and 2 front dormers. Full front veranda.	n rownsn
31	80 Main St./J.D.U.A.M. State Council office Block 1003, Lot 16	m. 19thd	U	<u></u>	-v	3 bay 2½ story gable end brick structure with center entrance and 2 flanking commercial bay windows. Exterior is plain with stucco surface. Some early 6/6 windows.	ip, Burlington Co
	00T 27 807						inty, NJ

DPF-176 11/81

# NEW JERSEY OFFICE OF CULTURAL AND ENVIRONMENTAL SERVICES HISTORIC PRESERVATION SECTION DISTRICT SET REFECTION SHEFT

N.J. HISTORIC SITES INVENTORY

Inventory Date \_\_\_\_ σ ŧ Dage 1 -

7	-20	Vincentown Hist	oric Distric	t, Southam	npton Township, Burlington County, NJ	
	NEGATIVE FILE #		ai	:		
District/Streetscape Continuation Page # _9 Inventory #	DESCRIPTION: Style, Ext. Wall Fabric, Fenestration, Form, Roof, Major Features, Alterations, Stories, etc.	Type 2, three bay frame side hall house with a one story rear shed and a 2 story shed side wing on right. Side wing housed a store; late 19th commercial bay remains. 1st floor of main section has altered fenestration. Flush raking and 6/6 windows original.	Type 1 frame structure with 4 bays and side entrance Possibly a duplex originally. Has flush raking and 6/6 windows on 2nd floor. Later veranda with scroll work spandrels added to front. Asphalt brick siding now covering exterior.	Assymetrical 2½ story frame house with front veranda Simple detailing. Form includes a gable end on right side and a 2 story gabled bay on left side. Windows and 6/6 and 1/1.	<pre>2 story brick structure with hipped roof and cupola on street end. Double 2nd story window in center has 9/2 windows. Building was built as the 3rd Vincent Fire Co. house. 1st floor entrance bay has been closed in for use as a townshin office. Facade included some abstract decorative green glazed brick work. Structure occupies site which had remained open to serve as log roll for saw mill which stood down the hill.</pre>	
	ASU	<u>~</u>	~~~~~~~~~~~~~~~~~~~~~~~~~~~~~~~~~~~~~~	ĸ	0	
	roitibro	A	<u> </u>	μ.	ى ت	_
	D/S cance to Signing-	с	ပ 	U	U	
L	DATE	e.19thc	e.19thc	1.19thc	1914	_
N SHEE	E					_
DISTRICT/STREETSCAPE CONTINUATION SHEET	ADDRESS/LOCATION : PROPERTY NAME	<b>84 Main St.</b> Block 1003, Lot 17	<mark>88 Main St.</mark> Block 1003, Lot 18	<b>90 Main St.</b> Block 1003, Lot 21	Main St. Block 1003, Lot 19	

-176 31

Date .

N.J. HISTORIC SITES INVENTORY

	HISTORIC PRESERVATION SECTION DISTRICT/STREETSCAPE CONTINUATION SHEET	ET			-	District/Streetscape Continuation Page # <u>10</u> Inventory #	7-2
# JVK	ADDRESS/LOCATION : PROPERTY NAME	DATE	D/S cance to Signifi-	noitibno	ASU	DESCRIPTION: Style, Ext. Wall Fabric, Fenestration, Form, Roof, Major Features, Alterations, Stories, etc.	21 HEGATIVE
36	Main St./Sally Stretch Keen Memorial Library Block 1003, Lot 20	1922	ƙey	ω	0	Small 1 story gable end and brick library structure (about 24 X 36). Georgian Revival Style with rich detailing: Entrance in center of gable end wit side lights and large semicircular fan light. Full water table, cornice and pediment detailing in cast cement, large Palladian window in rear	Vincentown Hist
37	<b>Grange Hall</b> Block 1010, Lot 1	e.19thc e.20thc	<u>_</u>	<u>_</u>	<u> </u>	ole end. Raised brick quoining and F so, a vent in pediment has cartouche- form 033-36 for additional information tory brick structure with hipped root stuccoed and has 3 bay center entranc ays along side. Part of ground floor 1813 as Friends Meeting House. Grang structure in early 20th c adding sec	
38	Halls Lumber Co. Block 1010, Lot 6	19th- 20thc	C/ NC	<u>U</u>		ls for extra load. No original inter plex consists of 1) new 1 story concre le end store at street and 2) various outbuildings behind which are 1 to 2 tury frame construction. Site has bee 1 since late 19th c.	ıthampton Townshij
1							p, Burlington County,
	2 X 100						Ŋ

NEW JERSE & DEPARTMENT OF ENVIRONMENTAL PROTECT OFFICE OF HISTORIC PRESERVATION INDIVIDUAL STRUCTURE SURVEY FORM	TION 7-22 Vincentown Historic District, Southampton Township, Burlington County, HISTORIC SITES INVENTORY NO. 0333-36
HISTORIC NAME: Sally Stretch Keen LOCATION: Main Street	COMMON NAME: Vincentown Library BLOCK/LOT Map # 36
MUNICIPALITY: Southampton USGS QUAD: OWNER/ADDRESS:	COUNTY: Burlington UTM REFERENCES: Zone/Easting/Northing
DESCRIPTION	
Construction Date: 1922	Source of Date: Down spouts
Architect:	Builder:
Style: Georgian Revival	Form/Plan Type: Gable end one room plan
Number of Stories: One	
Foundation: Brick	
Exterior Wall Fabric: Flemish bond brick	
Fenestration: Large Palladian window in west	gable end.
Roof/Chimneys: Gable	
Additional Architectural Description: This is a smal revival detailing which includes: cornice a table all cut in sandstone; double entrance circular fan light with decorative muntins a	t eaves and pedimented gable end and water doors with side lights and a large semi-
	•
PHOTO Negative File No.	Map (Indicate North)
	EACE STREET
	GRANGE

•

-----

:

•

Situated on a corner lot facing Main Street. Back of lot slopes towards creek and pond. No other structures.

•

SURROUNDING ENVIRONMENT: Urban Suburban Scattered Buildings Open Space Woodland Residential Agricultural Village Industrial Downtown Commerical Highway Commercial Other
SIGNIFICANCE: This is a small well designed and detailed public structure commissioned by a local family. It is well built and reflects the popular interest in Georgian style during the first quarter of the 20thc.
ORIGINAL USE: Library PHYSICAL CONDITION: Excellent Good Fair Poor REGISTER ELIGIBILITY: Yes Possible No Part of District THREATS TO SITE: Roads Development Zoning Deterioration No Threat X Other C
COMMENTS:
REFERENCES:
RECORDED BY: WCB DATE: 1983 ORGANIZATION: Scangarello & Associates

OFFICE OF HISTO	RICHMENT OF DEVENDENTIAL TREAMONDER DRIC PRESERVATION UCTURE SURVEY FORM	i = 22 VII	ventown Histori Newnship Bur VENTORY NO. 03		
HISTORIC NAME: LOCATION:	Sally Stretch Keen Main Street	COMMON NAME: BLOCK/LOT	Vincentown Lib Map # 36	rary	
MUNICIPALITY:	Southampton	COUNTY:	Burlington		
USGS QUAD: OWNER/ADDRES	S:	UTM REFERENCE	S: Zone/Easting/N	orthin	g
	····				
DESCRIPTION Construction Da	te: 1922	Source of Date:	Nous anouto		
Architect:	1726	Builder:	Down spouts		
Style:	Georgian Revival	Form/Plan Type:	Gable end one	room	plan
Number of Stori	es: One				
Foundation:	Brick				
Exterior Wall Fa	bric: Flemish bond brick				
Fenestration:	Large Palladian window in west	gable end.			
Roof/Chimneys:	Gable				
revival deta table all cu	itectural Description: This is a smal ailing which includes: cornice a ut in sandstone; double entrance n light with decorative muntins a	it eaves and ped doors with side	imented gable e	nd an	d water
рното 1	Negative File No.	<u>ny - Marina Marina - 1 Marina</u>	Map (Indicate No	rth)	
					$\bigcirc$
		<b>r</b>		ber 1	н. Т
				Siree	1 CS
				Main	
					(
			PACE STREET	T	GRANGE

2

Situated on a corner lot facing Main Street. Back of lot slopes towards creek and pond. No other structures.

SURROUNDING ENVIRONMENT: Urban Suburban Scattered Buildings Open Space Woodland Residential Agricultural Village [] Industrial Downtown Commerical Highway Commercial Other
•
SIGNIFICANCE: This is a small well designed and detailed public structure commissioned by a local family. It is well built and reflects the popular interest in Georgian style during the first quarter of the 20thc.
ORIGINAL USE: Library PHYSICAL CONDITION: Excellent Good Fair Poor REGISTER ELIGIBILITY: Yes Possible No Part of District T THREATS TO SITE: Roads Development Zoning Deterioration No Threat Other C No Threat Other C
REFERENCES:
RECORDED BY: WCB DATE: 1983 ORGANIZATION: Scangarello & Associates

DPF-176 11/81

# NEW JERSEY OFFICE O HISTORIC PRESERVATI DISTRICT/STREETSCAI

E OF CULTURAL AND ENVI	ENVIRONMENTAL SERVICES	AL SERV	ICES		N.J. HISTORIC SITES INVENTORY Date
ATION SECTION CAPE CONTINUATION SHEET	I				District/Streetscape Continuation Page # <u>11</u> Inventory
110N : PROPERTY NAME	DATE	D/S Cance to Signifi-	aoitibaoD	ASU	DESCRIPTION: Style, Ext. Wall Fabric, Fenestration, Form, Roof, Major Features, Alterations, Stories, etc.
	l.19thc	ပ	G	2	G R 2 story T-shaped frame house with low gable roc

7-23

#

MAP #	ADDRESS/LOCATION : PROPERTY NAME	DATE	-Ningi2	cunce to D/S D/S	USE .	DESCRUPTION: Style, Ext. Wall Fabric, Fenestration, Form, Roof, Major Features, Alterations, Stories, etc.	23 HILF # FILF
39	125 Main St. Block 1010, Lot 7	1.19thc	thc		ۍ ۲	<pre>2 story T-shaped frame house with low gable roof. Center gable-end wing facing street is narrow with door and window plus porch. 2/2 windows. Exterior aluminum sided.</pre>	Vincentown H
40	129 Main St. Block 1010, Lot 9	middle to late 19thc	to thc	ۍ 	~~~~~~~~~~~~~~~~~~~~~~~~~~~~~~~~~~~~~~~	Type 2 three bay side hall frame house with rear 1 story wing. Windows now 1/1 and exterior aluminum sided.	
41	133 Main St. Block 1010, Lot 10	c 1895	ں 	ۍ 		Large $2\frac{1}{2}$ story assymetrical frame house. Main block is a square jerkenheaded gabled roof block with gable end wing facing street and $2\frac{1}{2}$ gabled bay wing on right rear. Large veranda wraps front to right. 1/1 windows.	District, Sou
42	143 Main St. Block 1005, Lot 198	<b>2</b> 8 1 2 8 1 3 8 1 1 1 1 1 1 1 1 1 1 1 1 1 1 1 1 1 1 1	19thc 1890 C+	ш 	œ	Large 2 story frame house with irregular config- uration with a front wing projecting. Low hipped roofs with deep eaves. Decorative details include Greek revival window surrounds, door with side lights and transom , entrance porches and distinc- tive and swag barge board attached to soffits. See form 0333-42 for additional information.	uthampton Township, Burlington County, NJ

Vincentown Historic District, Southampton Township, Burlington County, NJ

				المكان الكانية الخالف الخالف
INDIVIDUAL STRUCTURE SURVEY FORM HI	STORIC SITES I	NVENTORY	<b>NO</b> . 0333-42	
OFFICE OF HISTORIC PRESERVATION	Southampt	on Townshi	ip, Burlington	County, N
	/ 24 11	IICEIICOWII I	ITOCOLIC DISCI	LCL,
	/	ncentown +	Historic Distr	105.

**HISTORIC NAME:** LOCATION: 143 Main Street

Southampton MUNICIPALITY: USGS OUAD: **OWNER/ADDRESS:** 

COMMON NAME: BLOCK/LOT Map #42

COUNTY: Burlington **UTM REFERENCES:** Zone/Easting/Northing

Owner and stylistic details

DESCRIPTION

**Construction Date:** 1835

Architect:

**Builder:** 

Source of Date:

Form/Plan Type:

Style: Greek Revival detailing

Number of Stories: Two

Foundation: Brick

**Exterior Wall Fabric:** Clapboard

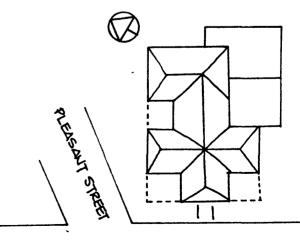
Fenestration: 6/6 double hung sash

Roof/Chimneys: low hipped roofs

Additional Architectural Description: This is a highly unusual house type both in plan and detailing. The original section probably consisted of some sort of cruciform plan. This section has strong Greek Revival detailing in the windows and main entrance. It also has a distinctive sway type barge board attached to the deep projecting eaves. The rear addition is probably 3/4 19th with 2/2 windows. Entrance porches of similar period have been added at main and side entrances.

PHOTO

Negative File No.



Map (Indicate North)

MAIN STREET

S	ITING, BOUNDARY DESCRIPTION, AND RELATED STRUCTURES:
	· · ·
	SURROUNDING ENVIRONMENT: Urban Suburban Scattered Buildings
C	Dpen Space 🗆 Woodland 🖾 Residential 🖾 Agricultural 🖾 Village 🗔
Ŀ	ndustrial 🔲 Downtown Commerical 🗔 Highway Commercial 🗔 Other 🗔
•	
	·
S	SIGNIFICANCE:
. <b>I</b>	ORIGINAL USE: Residence/doctor's office PRESENT USE: residence PHYSICAL CONDITION: Excellent Good Fair Poor
	REGISTER ELIGIBILITY: Yes Possible No Part of District THREATS TO SITE: Roads Development Zoning Deterioration
	No Threat 🖸 Other 🗖
C	COMMENTS:
	· · · · ·
J	REFERENCES:
•	
 	RECORDED BY: WCB DATE: 1983
(	ORGANIZATION: Scangarello & Associates

HISTORIC NAME: 143 Main Street LOCATION: 143 Main Street MUNICIPALITY: Southampton USG QUAD: WINERADDRESS: COUNTY: Burlington UTM REFERENCES: Zone/Easting/Northing DESCRIPTION Construction Date: 1835 Architect: Builder: Style: Greek Revival detailing Number of Stories: Two Foundation: Brick Exterior Wall Fabric: Clapboard Fenestration: 6/6 double hung sash Roof/Chimneys: low hipped roofs Additional Architectural Description: This is a highly unusual house type both in plan and detailing. The original section probably yonsisted of some sort of cruciform plan. This section has strong Greek Revival detailing in the windows and main entrance. It also has a distinctive sway type barge board attached to the deep projecting eaves. The rear addition is probably 3/4 19th with 2/2 windows. En- trance porches of similar period have been added at main and side entrances. PHOTO Negative File No. Map (Indicate North) Map STREET Main STREET	OFFICE OF HISTO	DRIC PRESERVATION	1 24 11	ncentown Historic District, on Township, Burlington County, NVENTORY NO. 0333-42
USES QUAD: UTM REFERENCES: Zone/Easting/Northing DESCRIPTION Construction Date: 1835 Architect: Builder: Style: Greek Revival detailing Form/Plan Type: Number of Stories:Two Foundation: Brick Exterior Wall Fabric: Clapboard Fenestration: 6/6 double hung sash Roof/Chinneys: low hipped roofs Additional Architectural Description: This is a highly unusual house type both in plan and detailing. The original section probably consisted of some sort of cruciform plan. This section has strong Greek Revival detailing in the windows and main entrance. It also has a distinctive way type barge board attached to the deep projecting eaves. The rear addition is probably 3/4 19th with 2/2 windows. En- trance porches of similar period have been added at main and side entrances. PROTO Negative File No. Map (Indicate North)				Map #42
Construction Date:       1835       Source of Date:       Owner and stylistic details         Architect:       Builder:         Style: Greek Revival detailing       Form/Plan Type:         Number of Stories:Two       Form/Plan Type:         Poundation:       Brick         Exterior Wall Fabric:       Clapboard         Fenestration:       6/6 double hung sash         Roof/Chimneys:       low hipped roofs         Additional Architectural Description:       This is a highly unusual house type both in plan and detailing. The original section probably consisted of some sort of cruciform plan. This section has strong Greek Revival detailing in the windows and main entrance. It also has a distinctive sway type barge board attached to the deep projecting eaves. The rear addition is probably 3/4 19th with 2/2 windows. Entrance porches of similar period have been added at main and side entrances.         PHOTO       Negative File No.         Map (Indicate North)       Image: Structure of the second structure o	USGS QUAD:			S:
Architect: Builder: Style: Greek Revival detailing Form/Plan Type: Number of Stories: Two Foundation: Brick Exterior Wall Fabric: Clapboard Fenestration: 6/6 double hung sash Roof/Chimneys: low hipped roofs Additional Architectural Description: This is a highly unusual house type both in plan and detailing. The original section probably consisted of some sort of cruciform plan. This section has strong Greek Revival detailing in the windows and main entrance. It also has a distinctive sway type barge board attached to the deep projecting eaves. The rear addition is probably 3/4 19th with 2/2 windows. En- trance porches of similar period have been added at main and side entrances. PHOTO Negative File No. Map (Indicate North)	DESCRIPTION			
Style: Greek Revival detailing       Form/Plan Type:         Number of Stories: Two       Foundation:       Brick         Exterior Wall Fabric:       Clapboard       Fenestration:       6/6 double hung sash         Roof/Chinneys:       low hipped roofs       Additional Architectural Description:       This is a highly unusual house type both in plan and detailing. The original section probably consisted of some sort of cructform plan. This section has strong Greek Revival detailing in the windows and main entrance. It also has a distinctive sway type barge board attached to the deep projecting eaves. The rear addition is probably 3/4 Upt with 2/2 windows. Entrance porches of similar period have been added at main and side entrances.         PHOTO       Negative File No.       Map (Indicate North)         The window of the second detail in the window of similar period have been added at main and side entrances.       The second detail in the window of similar period have been added at main and side entrances.         PHOTO       Negative File No.       Map (Indicate North)         The window of the second detail in the window of the second detail in the window of the second detail in the second detail in the window of the second detail in the seco	Construction Da	ite: 1835	Source of Date:	Owner and stylistic details
Number of StoriesTWO         Foundation:       Brick         Exterior Wall Fabric:       Clapboard         Fenestration:       6/6 double hung sash         Roof/Chinneys:       low hipped roofs         Additional Architectural Description:       This is a highly unusual house type both in plan and detailing. The original section probably consisted of some sort of cruciform plan.         Photo       Interview and main entrance.         It also has a distinctive sway type barge board attached to the deep projecting eaves.       The rear addition is probably 3/1 91th with 2/2 windows.         PHOTO       Negative File No.       Map (Indicate North)	Architect:		Builder:	
Foundation:       Brick         Exterior Wall Fabric:       Clapboard         Fenestration:       6/6 double hung sash         Roof/Chimneys:       low hipped roofs         Additional Architectural Description:       This is a highly unusual house type both in plan and detailing. The original section probably consisted of some sort of cruciform plan. This section has strong Greek Revival detailing in the windows and main entrance. It also has a distinctive sway type barge board attached to the deep projecting eaves. The rear addition is probably 3/4 19th with 2/2 windows. Entrance porches of similar period have been added at main and side entrances.         PHOTO       Negative File No.         Map (Indicate North)       Image: Second S	Style: Greek Re	vival detailing	Form/Plan Type	:
Exterior Wall Fabric: Clapboard Exterior Wall Fabric: Clapboard Fenestration: 6/6 double hung sash Roof/Chimneys: low hipped roofs Additional Architectural Description: This is a highly unusual house type both in plan and detailing. The original section probably consisted of some sort of cruciform plan. This section has strong Greek Revival detailing in the windows and main entrance. It also has a distinctive sway type barge board attached to the deep projecting eaves. The rear addition is probably 3/4 19th with 2/2 windows. En- trance porches of similar period have been added at main and side entrances. PHOTO Negative File No. Map (Indicate North) Way (Indicate North)	Number of Stori	ies:Two		
Fenestration:       6/6 double hung sash         Roof/Chimneys:       low hipped roofs         Additional Architectural Description:       This is a highly unusual house type both in plan and detailing. The original section probably consisted of some sort of cruciform plan. This section has a distinctive sway type barge board attached to the deep projecting eaves. The rear addition is probably 3/4 19th with 2/2 windows. Entrance porches of similar period have been added at main and side entrances.         PHOTO       Negative File No.         Map (Indicate North)       Image: State of the state of	Foundation:	Brick		
Roof/Chimneys: low hipped roofs Additional Architectural Description: This is a highly unusual house type both in plan and detailing. The original section probably consisted of some sort of cruciform plan. This section has a strong Greek Revival detailing in the windows and main entrance. It also has a distinctive sway type barge board attached to the deep projecting eaves. The rear addition is probably 3/4 19th with 2/2 windows. En- trance porches of similar period have been added at main and side entrances. PHOTO Negative File No. Map (Indicate North) Way (Indicate North)	Exterior Wall Fa	bric: Clapboard		
Additional Architectural Description: This is a highly unusual house type both in plan and detailing. The original section probably consisted of some sort of cruciform plan. This section has strong Greek Revival detailing in the windows and main entrance. It also has a distinctive sway type barge board attached to the deep projecting eaves. The rear addition is probably 3/4 19th with 2/2 windows. Entrance porches of similar period have been added at main and side entrances.  PHOTO Negative File No. Map (Indicate North)	Fenestration:	6/6 double hung sash		
detailing. The original section probably consisted of some sort of cruciform         plan. This section has strong Greek Revival detailing in the windows and main         entrance. It also has a distinctive sway type barge board attached to the deep         projecting eaves. The rear addition is probably 3/4 19th with 2/2 windows. Entrance porches of similar period have been added at main and side entrances.         PHOTO       Negative File No.         Map (Indicate North)         Image: Section of the section of the deep         PHOTO       Negative File No.	Roof/Chimneys	: low hipped roofs		
RULE AND A REAL AND A	entrance projecti trance p	e. It also has a distinctive swa ing eaves. The rear addition is borches of similar period have be	<b>y type barge bo</b> probably 3/4 19	ard attached to the deep oth with 2/2 windows. En- n and side entrances.
•	PHOTO 1	Negative File No.		Map (Indicate North)
	I .			

NEW JEASET DEFARIMENT OF ENVIRONMENTAL PROTECTION

4

SITING, BOUNDAR	RY DESCRIPTION, AND RELATED STRUCTURES:
SURROUNDING EN	
Open Space 🗖 Industrial 🗖	WoodlandCommercialResidentialAgriculturalVillageDowntown CommercialImage: Highway CommercialImage: Other
	·
SIGNIFICANCE:	
ORIGINAL USE: F	Residence/doctor's office PRESENT USE: residence
PHYSICAL CONDI REGISTER ELIGIE	ITION: Excellent Good Fair Poor
THREATS TO SITE	E: Roads Development Zoning Deterioration
COMMENTS:	No Threat 🖸 Other 🗖
REFERENCES:	

F-176 /81

7-25

NEGATIVE FILE # Type 2, 3 bay side hall trame house with a build rear sned. Projecting raking and eaves with returns. Type 2 three bay side hall frame house with 2 story Narrow type 2 with one story rear shed and 2 bay front. Flush raking and slight eaves. Full front 2/2 windows bays plus side entrance. Windows are 2/2 and 1/1. 3 bay side hall frame house with 2 story Original wood-Narrow type 2 frame house with 2 story rear shed, Narrow type 2 frame house with 2 story rear shed. Inventory #  $\sim$ Aluminum Aluminum one story bay on left side and front veranda. 2 bays plus side entrance. Projecting raking Date DESCRIPTION: Style, Ext. Wall Fabric, Fenetration, Forn, Roof, rear shed jog and full front veranda. 6/6 windows. projecting raking eaves with returns. District/Streetscape Continuation Page # 12 2/2 windows. Full front veranda. Major Features, Alterations, Stories, etc. N.J. HISTORIC SITES INVENTORY siding and cedar shake roof. and eaves with returns. Aluminum sided. veranda sided. sided. К R Å R ¢ **JSU** Y OFFICE OF CULTURAL AND ENVIRONMENTAL SERVICES G G G G Condition ശ D/S CHOCK to Signifit ပ ပ ပ ပ m.19thc m.19thc 3/4 19thc 1/2 19thc m.19thc DATE DISTRICT/STREETSCAPE CONTINUATION SHEET ADDRESS/LOCATION : PROPERTY NAME HISTORIC PRESERVATION SECTION Block 1005, Lot 20 Block 1005, Lot 22 Block 1005, Lot 23 Block 1005, Lot 20 21 Block 1005, Lot 147 Main St. 153 Main St. 159 Main St. 161 Main St. 149 Main St. NEW JE # dvw 43 43 44 45 46

ļ C

-----

DPF-176 11/81

NEW JET Y OFFICE OF CULTURAL AND ENVIRONMENTAL SERVICES HISTORE PRESERVATION SECTION

N.J. HISTORIC SITES INVENTORY

*\_*\_\_\_

Date \_\_\_\_

								 	-
District/Streetscape Continuation Page # 13 Inventory #	DESCRIPTION: Style, Ext. <b>Wall Fabric, Fencatration, Form, Roof,</b> Major Features, Alterations, Stories, etc.	Type 2 duplex with 2 story rear shed. 2 bay front. Flush raking and slight eaves. 6/6 windows. New metal front veranda. Wood siding.	Large 2 story hipped roof frame structure with stucco exterior. Right side running back 2/3rds is a large open 2 level veranda; a Palladian town house design. Other Palladian elements in- clude main door on front with side lights and fan light and an entrance porch with gable end and Roman Doric columns. Other features include a 1 story bay window on north side. hipped roof dormers, 2/2 windows.	3 story 3 bay, single pile, center hall mansard roofed house with rear 2 story wing. Windows 2/2 with 1st floor front windows altered. House for small farm on edge of district.	Type 1 three bay frame house with full 2½ story gabled rear wing. Veranda wraps full front and left side. Windows are 2/2. Projecting raking and boxed eaves.	Type 2 frame with rear shed addition. Windows altered and asphalt siding added.	A type 2 duplex with a 2 bay right side which has a shop window, and a 3 bay side hall section on left. Projection raking 2/2 windows and full front veranda.		
	380	~	<u>с</u>	<u>د</u>	<u>م</u>	8	۲		_
	notition	<u> </u>	<u> </u>	IJ	5	LL.	Ŀ	 	_
	D/S Cannoe to Signifit-	ပ	<b>చ</b>	ပ	J	ပ 	U	 	-
L.	DATE	2 19thc	c 1900	c1875	m.19thc	m.19thc	m.19thc		_
HISTORIL PRESERVATION SECTION DISTRICT/STREETSCAPE CONTINUATION SHEET		165 and 167 Main St. 1/ Block 1005, Lots 24 and 25	171 Main St. Block 1005, Lot 26	177 Main St. Block 1202, Lot 8	102 Main St. Block 1102, Lot 2	104 Main St. Block 1102, Lot 3	106 & 108 Main St. Block 1102, Lot 4		
	# JVW	47,48	49	50	51	52	53	Ĺ.	

7-26 HECATIVE

N.J. HISTORIC SITES INVENTORY

Date

7-27

NEW JERSEY OFFICE OF CULTURAL AND ENVIRONMENTAL SERVICES HISTORIC PRESERVATION SECTION

NEGATIVE FILE # included double end bridged chimneys, flush raking brick cornice, Flemish bond facade, stuccoed and scored sides, 6/6 windows and fan light over door. Type 2 three bay frame house with side hall on lef Detailing An atypical type 2 Federal style brick structure. Inventory # 6/6 windows with shutters and blinds and a 2 bay Double type 2 frame structure now a single house Detailing includes flush raking, beaded siding, 4 bays in front with door in 3rd bay from left. veranda on front. Entrance now between 2nd and Originally this was probably built as a 2 bay/ 3 bay type 2 duplex. Frame structure with full Originally there was probably a door in second and a one bay 2 story extension on left side. 4 bays on second floor and 1st floor altered. Windows are altered. DESCRIPTION: Style, Ext. Wall Fabric, Fenestration, Form, Roof, bay and structure was a duplex design. District/Streetscape Continuation Page # <u>14</u> veranda on front with turned posts. Major Features, Alterations, Stories, etc. 6/6 windows original. 3rd bays from left. 2 **BSU** 2 З X onibao ш ш LL. G D/S cance to Signifi-<del>5</del> ပ ပ ပ e.19thc m.19thc m.19thc DATE c1830 DISTRICT/STREETSCAPE CONTINUATION SHEET ADDRESS/LOCATION : PROPERTY NAME Block 1102, Lot 5 ဖ Block 1102, Lot 7 ω Block 1102, Lot Block 1102, Lot 118 Main St. 110 Main St. 112 Main St. 116 Main St. ः : दे MAP # 54 55 56 57

Vincentown Historic District, Southampton Township, Burlington County, NJ

DPF-176 11/81

NEW JE Y OFFICE OF CULTURAL AND ENVIRONMENTAL SERVICES HISTORIA PRESERVATION SECTION

N.J. HISTORIC SITES INVENTORY

Date .

3 5 4 Ċ ¢

,7-28

-	-28 HEGATIVE	V THEE	entown Hist		istrict,	Southampt		nith, para		
District/Streetscape Continuation Page # 15 Inventory #	DESCRIPTION: Style, Ext. Wall Fabric, Fencatration, Form, Roof, Major Features, Alterations, Stories, etc.	Empty lot.	Large type 2, 3 bay side hall frame duplex. De- tails include a dormer in each section, projecting raking, 6/6 windows, entrance transoms, and a two bay entrance porch. Asbestos siding added.	Small 2 story 2 bay frame house with salt box shed. Flush raking and 6/6 windows. Aluminum sided.	Type 2, 3 bay side hall frame house with 2/2 win- dows. Aluminum sided with 1st floor front brick veneer.	Type 1. 3 bay side hall frame house with large 2 story rear wing. Plain detailing with projecting raking and eaves without moldings. Large 6/6 win- dows.	Simple type 1 frame house with 2 bay front and center entrance. Flush raking, slight eaves. Windows are 2/2. Aluminum sided.	Simple type 1, 4 bay frame structure. Originally a duplex. Flush raking, slightly eaves and 6/6 windows. Sided with asphalt shingles.		
	arsu		~	ď	۲	~	~	~	<u></u>	 <u> </u>
	eost ibeo		LL	<b>L</b>	G	U	IJ	LL_		 
			с	ပ	പ്	с	ပ	ပ		
	-ningi2		-							
ł	DATE		c1830	e.19thc	m.19thc	m.19thc	19thc	19thc		
HISTORIA PRESERVATION SECTION DISTRACT/STREETSCAPE CONTINUATION SHEET			······································	136 Main St. Block 1102, Lot 12	138 Main St. Block 1102, Lot 13	142 Main St. Block 1102, Lot 14	146 Main St. Block 1102, Lot 15	148 Main St. Block 1102, Lot 16		

Vincentown Historic District, Southampton Township, Burlington County, NJ

Inventory # Date DESCRIPTION: Style, Ext. Wall Fabric, Fenestration, Form, Roof, District/Streetscape Continuation Page # \_16\_\_ Major Features, Alterations, Stories, etc. N.J. HISTORIC SITES INVENTORY asi NEW JERSEY OFFICE OF CULTURAL AND ENVIRONMENTAL SERVICES nottiba /S social S/S DATE DISTRICT/STREETSCAPE CONTINUATION SHEET ADDRESS/LOCATION : PROPERTY NAME HISTORIC PRESERVATION SECTION # AVW

2

7-29

NEGATIVE FILE #

Ŧ

				രോ	SN	Participation of the second se	•
66	152 Main St. Block 1102, Lot 18	m.19thc	ပ	ശ	<u>ح</u>	Type 2 three bay side hall frame house with 2 story rear addition. Plain exterior with full front veranda.	
67	<b>156 Main St.</b> Block 1102, Lot 19	19thc	ပ	G	~	Simple type 2 frame structure with 2 story rear shed. Simple detailing. Flush raking and slight eaves. Front veranda.	
68	<b>160 Main St.</b> Block 1102, Lot 20	19 thc	÷	ш	<u>م</u>	Type 1 frame house with 2 story hipped roof addition on rear. Detailing includes projecting raking and eaves with returns, a slate roof with a fish scale band, front veranda and rough shingles in gable ends.	c
69	<b>166 Mainst.</b> Block 1102, Lot 21	1900	÷	ш	¢	Large 3 story T-shaped frame house. Center front projecting wing has 3 bays and side hall. Simple detailing. Roofs are low hips with deep eaves. Full front enclosed porch wraps left side (added 1940's).	
70,71	172 Main St. Block 1102, Lots 22 and 23	m.19thc	U	Ű	<u>«</u>	Type 1 two bay frame house with side door and full 2 story gabled rear wing. 6/b windows and projecting raking.	б С
	Z Z Y.				<u> </u>		

DPF-176 11/81

NEW JE7 YY OFFICE OF CULTURAL AND ENVIRONMENTAL SERVICES DISTRICT/STREETSCAPE CONTINUATION SHEET HISTORIC PRESERVATION SECTION

NEGATIVE Inventory # Date DESCRIPTION: Style, Ext. Wall Fabric, Fenestration, Form, Roof, Major Features, Alterations, Stories, etc. District/Streetscape Continuation Page # 17 N.J. HISTORIC SITES INVENTORY F. ØS aoitib nini. S DATE ADDRESS/LOCATION : PROPERTY NAME

7-30

FILE #

ADD	ADDRESS/LOCATION : PROPERTY NAME	DATE	Signifi- cence t 2/S	hib <b>n</b> oʻ	asu	DESCRUPTION: Style, Ext. Wall Fabric, Fenestration, Form, Rood, Major Features, Alterations, Stories, etc.	ž
Mair Dict 1	Main St.				:	Open lot, 7 acres farmed	
Block 1 186 Mair Block 1	BIOCK 1102, LOT 24 186 Main St. Block 1102, Lot 25	1.19thc	ပ	ى ت	R	Type 2 frame house with 2 bays, side door and 2 story rear shed addition. Windows are now 1/1 and house is aluminum sided.	
188 Mai Block 11	188 Main St. Block 1102, Lot 26	19thc	ပ	G	2	Small 1½ story 3 bay center door frame cottage with 2 story rear gable wing plus shed and a center front wall gable. Windows and door changed and asbestos siding added.	
<b>192 Main St.</b> Block 1102,	192 Main St. Block 1102, Lot 27	e.19thc	ပ	G	~	Type 2 three bay side hall frame house, with 2 story rear shed addition. Flush raking and 6/6 windows (on 2nd floor). Aluminum sided.	>
194 Mai Block 1	194 Main St. Block 1102, Lot 28	19thc	<b>t</b>	ш	8	Large 2½ story frame house with gable end L on lef side. Also, a wall gable on right side with 3 bay veranda on front. Simple detailing includes pro- jecting raking, 6/6 windows.	
Vacant Land Block 1102, 196 Main St Block 1102,	Vacant Land Block 1102, Lot 29 196 Main St. Block 1102, Lot 30	e. 20thc	t.	ш	~	One ½ story narrow and deep hip roofed brick structure with dormers. Georgian revival detailing includes Flemish bond brick, classical center en- trance and general form. Built for and used briefly as a hospital.	

STREETSCAPE SURVEY FORM	HISTORIC SITES INVENTORY NO. 0333-5
STREET NAME: Mill Street MUNICIPALITY: Southampton	CROSS STREETS: East Landing to Alley East of Red COUNTY: Burlington Lio
DESCRIPTION/SIGNIFICANCE:	
affluent "hill" section of west of the stream basin. size from large to very lan c1910 and styles include f Gothic, Colonial Revival, S teristic vernacular types. integrity and represent an	entrance into the village and constitutes the the settlement, being situated on the uplands All buildings are residential and vary in rge. Construction dates range from c1790 to ine examples of Late-Federal, Italianate, bhingle and Bungalow as well as some charac- All these buildings have a high degree of outstanding selection of American residential set back about 30 feet or more. Street s of trees.
	<b>*</b>
See comments on Fringe Deve	elopment and Guidelines
MAP: SLIDES: REFERENCES:	

•

## NEW JERSEY OFFICE OF CULTURAL AND ENVIRONMENTAL SERVICES

STREETSCAPE SURVEY FORM	HISTORIC SITES INVENTORY NO. 0333-5
STREET NAME: Mill Street	CROSS STREETS: Alley east of Red Lion to Main
MUNICIPALITY: Southampton	COUNTY: Burlington

### DESCRIPTION/SIGNIFICANCE:

This streetscape constitutes the "mill section" of Mill Street. The principal structure on the street originally was the gristmill which no longer stands. Located near the center of the village, the street was also occupied by numerous small shops and service buildings, most of which are currently residential. Most buildings are small to medium sized frame structures situated close to the street. Noteworthy buildings include the "telephone company," the gas station (formerly the black smith), mill workers housing, and the Protestant Episcopal Church. Key visual features are the stream and mill race crossings, the Church and the Haines Mansion at the head of the street on Main. Few trees remain along this section of the street.

s

MAP: SLIDES: REFERENCES:

NEW JERSEY DEPARTMENT OF ENVIRONMENTAL PROTECTION, OFFICE OF CULTURAL AND ENVIRONMENTAL SI RVICES. HISTORIC PRESERVATION SECTION, 109 WEST STATE STREET, TRENTON, NEW JERSEY (609) 292 - 2023

	HISTORIC PRESERVATION SECTION DISTRICT/STREETSCAPE CONTINUATION SHEET	EET			ŀ	ŀ	District/Streetscape Continuation Page # <u>18</u> Inventory #	
花 ビ W	ADDRESS/LOCATION : PROPERTY NAME		DATE	Signifi- cunce to 2/5	Condition	asn	DESCRIPTION: Style, Ext. Wall Fabric, Fenestration, Form, Roof, Major Features, Alterations, Stories, etc.	NEGATIVE FILE #
62	<b>Cranberry packing house</b> Block 1004, Lot 2A	late	19thc	J J	LL.	0	Large square two story frame structure with hipped roof. Cedar sided and roofed. 6/6 windows. Now functions as garage.	
о б	Block 1004, Lot 4	É	m.19thc	<u>ں</u>	۹.	<u>~ ~ ~ ~ ~ ~ ~ ~ ~ ~ ~ ~ ~ ~ ~ ~ ~ ~ ~ </u>	Low gable end frame structure with assymetrical front: 1st floor with 2 entrances, multipaned shop windows and full front porch: 2nd floor right has door flanked by two large 6 paned sash and one 6 paned sash to left. Idiosyncratic type. Probably a combination store with tradesmans shop upstairs.	
81-2	8 and 10 Mill St. Block 1004, Lots 5 and 6	Ē	m.19thc	U	<del>ن</del>	<u>ح</u>	Type 2 frame duplex with front porch. Projecting raking and eaves. Proportions are deep with low elevation. 2nd floor front has only one small 6/6 window on each side.	,
83	14 Mill St. Block 1004, Lot 7	late 19thc	l9thc C		····	~~~~~~~~~~~~~~~~~~~~~~~~~~~~~~~~~~~~~~~	One story frame structure with low hipped roof. Narrow and deep proportions with front porch and large 4 paned shop front window.	
84	Vacant Block 1004, Lot 8							Juli , Dal
								-
	101 2 7 1002							Ly, NJ

Vincentown Historic District, Southampton Township, Burlington County, NJ

N.J. HISTORIC SITES INVENTORY

Date

NEW JERSEY OFFICE OF CULTURAL AND ENVIRONMENTAL SERVICES HISTORIC PRESERVATION SECTION

	ļ
	,
2	
E	į
5	1

Inventory # Date District/Streetscape Continuation Page # 19 N.J. HISTORIC SITES INVENTORY NEW JE, "Y OFFICE OF CULTURAL AND ENVIRONMENTAL SERVICES HISTORAL PRESERVATION SECTION DISTRICT/STREETSCAPE CONTINUATION SHEET

7-34

ļ

oc, NEGATIVE -2-34 FILE # FILE	vith entrance orth end). Ince and lst incets. Rose able end as is projecting or is well
	<pre>structure with entrance d apse (on north end). orner. Entrance and lst are all lancets. Rose arce and in gable end as iding is board and batten iding is board and batten im). Raking is projecting oxed. Interior is well oxed. form 0332 of form</pre>
DESCRIPTION: Style, Ext. Wall Fabric, Fenestration, Form, Root, Major Features, Alterations, Stories, etc.	1½ story gable roof frame structure with entrance vestibule (south end) and apse (on north end). Gabled L ends off N.W. corner. Entrance and 1st floor isle windows, etc. are all lancets. Rose windows occur above entrance and in gable end as well as in rear wing. Siding is board and batte (now covered with aluminum). Raking is projection and plain, eaves are unboxed. Interior is well preserved mainly 19thc son form 0333 of form
ก	F
tibnoD	U
D/S cance Signi	¥
DATE	1871
ME	
ADDRESS/LOCATION : PROPERTY NAME	Trinity Episcopal Church Mill St. Block 1004, Lot 9
ADDRESS/LOCATH	Trinity Episcopal ( Mill St. Block 1004, Lot 9

7/82	OFFICE OF HIST	ARTMENT OF ENVIRONMENTAL PROTECT DRIC PRESERVATION RUCTURE SURVEY FORM	IUN 7-33 VINCENTOWN HISTORIC District, Southampton Township, Burlington County, HISTORIC SITES INVENTORY NO. 0333-85 NJ
	HISTORIC NAME LOCATION:	Trinity Episcopal Church Mill Street	COMMON NAME: Same BLOCK/LOT Map # 85
	MUNICIPALITY: USGS QUAD: OWNER/ADDRES	•	COUNTY: Burlington UTM REFERENCES: Zone/Easting/Northing
NO	DESCRIPTION	······································	
VATI	Construction Da	nte: 1871	Source of Date: date stone
SER	Architect:		Builder
C PRI 023	Style:	Carpenter Gothic	Form/Plan Type:
FORI 92 - 2	Number of Stor	ies: One	
7 HIS	Foundation:	Brick with stucco	
CE 01 55 (6	Exterior Wall Fa	abric: Board and batten siding (no type siding).	w covered with aluminum board and batten
OFF1 0862	Fenestration:	Small lancet arched stained glas	s windows.
'ION, RSEY	Roof/Chimneys	Gable roof	
ENT OF ENVIRONMENTAL PROTECTION, OFFICE OF HISTORIC PRESERVATION STATE STREET, TRENTON, NEW JERSEY 08625 (609) 292 - 2023	end of build dow above la Apse is semi ends are exp cluding a ro	ling on axis with nave isle and a ncet doors. Also a simple rose w circular with double lancet wind posed. Parish house located off l	ed in small gabled foyer in south gable ose at north end. Small quatrafoil win- vindow is in gable end above foyer. ows. Eaves and raking project. Rafter N.W. corner has similar detailing in- addition built off to west side. In-
ARTM WEST	РНОТО	Negative File No.	Map (Indicate North)
NEW JERSEY DEPARTMENT OF ENVIRON 109 WEST STATE STREET, 1			KANCOLAS CREEK

MILL STREET

SITING, BOUNDARY DESCRIPTION, AND RELATED STRUCTURES:
Situated on north side of Mill Street west of Rancocas Creek.
SURROUNDING ENVIRONMENT: Urban 🗆 Suburban 🗆 Scattered Buildings 🗔
Open Space  Woodland  Residential  Agricultural  Village  Downtown Commerical Highway Commercial  Other
SIGNIFICANCE:
This structure is significant architecturally and socially. It has served as the home of one of Vincentown's three churches since its construction. Stylistically it represents the popular Gothic ecclesiastical style of the 1870's and is typical of small town Episcopal churches. It is well preserved and has integrity of setting. The aluminum siding is an unfortunate change, but at least reflects the original board and batten siding.
ORIGINAL USE: Church PRESENT USE: Same
PHYSICAL CONDITION: Excellent Good G Fair Poor REGISTER ELIGIBILITY: Yes Possible No Part of District
THREATS TO SITE:       Roads       Development       Zoning       Deterioration         No       Threat       Image: Contract of the second sec
COMMENTS:
REFERENCES:
RECORDED BY: WCB DATE: 1983 ORGANIZATION: Scangarello & Associates

7/82	NEW JEKSEY DEPARTMENT OF ENVIRONMENTAL PROTE OFFICE OF HISTORIC PRESERVATION INDIVIDUAL STRUCTURE SURVEY FORM	LULION /-33 Vincentown Historic District, Southampton Township, Burlington County HISTORIC SITES INVENTORY NO. 0333-85 NJ
	HISTORIC NAME: Trinity Episcopal Church LOCATION: Mill Street	COMMON NAME: Same BLOCK/LOT Map # 85
	MUNICIPALITY: Southampton USGS QUAD: OWNER/ADDRESS:	COUNTY: Burlington UTM REFERENCES: Zone/Easting/Northing
z	DESCRIPTION	······································
VATIC	Construction Date: 1871	Source of Date: date stone
SER	Architect:	Builder
C PRF 023	Style: Carpenter Gothic	Form/Plan Type:
TORI 92 - 2	Number of Stories: One	
F HIS 609) 2	Foundation: Brick with stucco	
CE 01	Exterior Wall Fabric: Board and batten siding type siding).	(now covered with aluminum board and batten
OFFI 0862	Fenestration: Small lancet arched stained gl	lass windows.
rion, RSEY	Roof/Chimneys: Gable roof	
KONMENTAL PROTECTION, OFFICE OF HISTORIC PRESERVATION ET, TRENTON, NEW JERSEY 08625 (609) 292 - 2023	Additional Architectural Description: Entrance loca end of building on axis with nave isle and dow above lancet doors. Also a simple rose Apse is semicircular with double lancet with ends are exposed. Parish house located of cluding a rose window in N. gable wall. No terior of church is unaltered.	apse at north end. Small quatrafoil win- e window is in gable end above foyer. ndows. Eaves and raking project. Rafter f N.W. corner has similar detailing in-
NEW JERSEY DEPARTMENT OF ENVIRO 109 WEST STATE STREET,	PHOTO Negative File No.	Map (Indicate North)

MILL STREET

SITING, BOUNDARY DESCRIPTION, AND RELATED STRUCTURES:
Situated on north side of Mill Street west of Rancocas Creek.
SURROUNDING ENVIRONMENT: Urban 🗆 Suburban 🗆 Scattered Buildings 🗖 Open Space 🗆 Woodland 🗆 Residential 🗔 Agricultural 🗔 Village 💭 Industrial 🗔 Downtown Commerical 🗔 Highway Commercial 🗔 Other 🗔
SIGNIFICANCE:
This structure is significant architecturally and socially. It has served as the home of one of Vincentown's three churches since its construction. Stylistically it represents the popular Gothic ecclesiastical style of the 1870's and is typical of small town Episcopal churches. It is well preserved and has integrity of setting. The aluminum siding is an unfortunate change, but at least reflects the original board and batten siding.
ORIGINAL USE: Church PRESENT USE: Same PHYSICAL CONDITION: Excellent Good Fair Poor REGISTER ELIGIBILITY: Yes Possible No Part of District THREATS TO SITE: Roads Development Zoning Deterioration
No Threat 🖾 Other 🗔 COMMENTS:
REFERENCES:
RECORDED BY: WCB DATE: 1983 ORGANIZATION: Scangarello & Associates

7-36

	NEGATIVE FILE #	de		-	mip, burrin	-	
District/Streetscape Continuation Page # 20 Inventory #	DESCRIPTION: Style, Ext. Wall Fabric, Fenestration, Form, Roof, Major Features, Alterations, Storles, etc.	Good vernacular type 1 form with assymetrical facade Traditionally contained tradesman shops: watch shop on east side and a tin shop on west. Has a full two story shed on rear. Plain detailing: projecting eaves and raking; small 6/6 windows. Aluminum sided.	<pre>2½ story frame structure with gable roof and full two story gabled rear wing. Windows are 12/1 with shutters or blinds. Projecting cornice and raking with returns and moldings. Entrance on west side. Street facade is 2 bays without door.</pre>	<pre>2½ story gable end frame structure about 16 X 24 without additions. First floor front has an ori- ginal display bay window. windows are 2/2. At one time a tin smith shop and later the telephone company for Vincentown and Tabernacle (1908-1930). Now occupied and under restoration by the Southampton Historic Society.</pre>	2 story stone and frame house with low gable roof and garage. 1/1 windows. On site of Irick's lumber yard.	2½ story frame house two bays wide with gable end. Front veranda and rear 2 story shed jog. Simple raking and eaves. Windows are 2/2.	
2	ASU	<u>م</u>	œ	۲	~	<u>~</u>	<u></u>
1	Condition	U	<u>ш</u>	u	ш	LL.	<u></u>
11 JUN 11	D/S Cance to D/S	ပ	U	÷	S	U	
1	DATE	e.19thc	2/2 19th	c1890	3/4 20th	c1890	
HISTORIC PRESERVATION SECTION DISTRICT/STREETSCAPE CONTINUATION SHEET	ADDRESS/LOCATION : PROPERTY NAME	Mill St. Block 1003, Lot 6	<b>9 Mill St.</b> Block 1003, Lot 5A	17 Mill St. Block 1003, Lot 5	Mill St. Block 1003, Lot 4	<b>29 Mill St.</b> Block 1003, Lot 4A	цана 1 1 1 1 1 1 1 1 1 1 1 1 1 1 1 1 1 1
14	¥.1¥	68	O <b>G</b>	آم آم	62	с, Ø	

**ULNIN** HISTORIL PRESERVATION SECTION

ŝ

.........

.....

	HISTORIC FRESERVATION SECTION DISTRICT/STREETSCAPE CONTINUATION SHEET	ET				District/Streetscape Continuation Page # 21 Inventory #	7-
# avm	ADDRESS/LOCATION : PROFERTY NAME	DATE	D/S Cance to D/S	nolilibrioD	DSE	DESCRIPTION: Style, Ext. Wall Fabric, Fenestration, Form, Roof, Major Features, Alterations, Stories, etc.	37 NEGATIVE
96	<b>31 Mill St.</b> Block 1003, Lot 3	2/4 19thd	U	٤	R	Type one 3 bay center door frame house with full 2 story shed addition on rear. 6/6 windows with shutters or blinds. Entrance with rectangular transom and a small porch. Slightly projecting eaves and raking without returns. Sits close to street.	Vincentown Histo
95	Block 1003, Lot 2	c1800	U	ശ	<u>ح</u>	Type one 3 bay center door brick house with Flemish bond on front. 2 story frame addition on rear. Simple design with flush raking and brick cornice in front with saw tooth course as a distinctive feature. 6/6 windows original and later 2/2 re- placement on 1st floor.	ric District, Sc
96	<b>39 Mill St.</b> Block 1003, Lot 1	c1800	U	ш	<u>م</u>	Small 2½ story type one frame house with one story rear shed. Simple detailing: flush raking, slightly projecting eaves. 6/6 windows. Across street from grist mill site and was probably associated with it as a worker's house.	-
6	45 Mill St. Block 1002, Lot 1	c1830	ۍ ۲	ۍ ن	<u>م</u>	A classic late federal house 5 bays center hall 2½ story with Flemish bond brick. Double end bridged chimneys and 2 bow roofed dormers. Rectangular door transom with tracery. Large rear brick wing	-
6-96	57 and 53 Mill Block 1001, Lots 6 and 7	1832	×	LT.	<u> </u>	2½ story large brick house with parged exterior. Unique duplex format having 8 bays with entrances symmetrically arranged in 3rd bays from ends. Actually, in plan it is a combination of a 5 bay center hall with a 3 bay side hall. Classic late Federal form with double end bridged chimneys and 3 bow roofed dormers. H.A.B.S. recorded in 1930's.	

/-38

NEGATIVE FILF #

.

N.J. HISTORIC SITES INVENTORY Date Date District/Streetscape Continuation Page # 22 Inventory #	DESCRIPTION: Style, Ext. Wall Fabric, Fenestration, Form, Roof, Major Features, Alterations, Stories, etc.	Type two brick house. 3 bays with side hall. Flemish bond on front. American on side. Simple detailing: 2 bow roof dormers on front. Veranda wraps front and east side (built c1916). Large brick wing off back flush with east wall.	Similar type two front section to #102. Slightly larger dimensions. Simple modillions on raking and cornice. Also a c1900 porch wrapping front and east side. Shutter and blinds on 6/6 windows.	Type two structure. Classic period style with 3 bays and side hall. Two bow roofed dormers in front. Full front, 3/4 veranda and rear shed addition. Frame with clap board. Shutter and blinds.	Shingle style assymetrical frame house 2½ stories. Complex gable roof with large central chimney. 6/6 windows with a Palladian window on 2nd floor east side. Good example of c1900 residential architecture. See form 0333-103 for additional	Information. Elaborate Gothic style residence. 2½ story frame. Assymetrical plan with intersecting gables. Pro- jecting raking and cornice with brackets. Front veranda with scrollwork spandrels. Windows are 2/2 with shutters 1st floor and exterior blinds on second	
	OSE	~	<u>د</u>	<u>ســــــــــــــــــــــــــــــــــــ</u>	~~~~~~~~~~~~~~~~~~~~~~~~~~~~~~~~~~~~~~	<u>ح</u>	
'ICE	noitibaol	LLI	ш	<u>ш</u>	<u> </u>	ш	 
AL SERV	D/2 cauce to Signifi-	చ	÷.	Ċ	÷	Key	
IRONMENT ST	DATE	c1835	c1830	c1830	c1900	c1865	
NEW JE, 'Y OFFICE OF CULTURAL AND ENVIRONMENTAL SERVICES HISTORIA PRESERVATION SECTION DISTRICT/STREETSCAPE CONTINUATION SHEET	ADDRESS/LOCATION : PROPERTY NAME	59 Mill St. Block 1001, Lot 5	63 Mill St. Block 1001, Lot 4	65 Mill St. Block 1001, Lot 3	71 Mill St. Block 1001, Lot 2	75 Mill St. Block 1001, Lot 1	· · · · · · · · · · · · · · · · · · ·
Q	44D#	00	10.	102	103	104	

Ģ

NEW JERSEY DEPARTMENT OF ENVIRONMENTAL PROTECT	ION
OFFICE OF HISTORIC PRESERVATION	
INDIVIDUAL STRUCTURE SURVEY FORM	HI

/-39 Vincentown Historic District, Southampton Twp., Burlington County, NJ

HISTORIC SITES INVENTORY NO. 0333-103

HISTORIC NAME: Irick House LOCATION: 75 Mill Street

MUNICIPALITY: Southampton USGS QUAD: OWNER/ADDRESS: COMMON NAME: Same BLOCK/LOT Map # 103

COUNTY: Burlington UTM REFERENCES:

Source of Date: Owner

Zone/Easting/Northing

Form/Plan Type: Basically a 5 bay double pile house form with additional

features.

### DESCRIPTION

Construction Date: 1865

Architect:

Builder:

Style: Carpenter Gothic

Number of Stories: 2<sup>1</sup>/<sub>2</sub>

Foundation: Brick

Exterior Wall Fabric: Clapboard

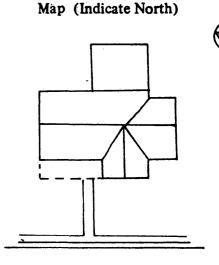
Fenestration: 2/2 windows

Roof/Chimneys: Complex gables with standing seam metal.

Additional Architectural Description: A narrow 2½ story steep gabled wing projects off front and has a bay window on first floor and a double window on second with a hood above. 3 bay veranda on front to left of projecting wing. Special detailing includes projecting raking and eaves with returns, all with moldings and double bracketing. Same detailing on roof dormers of main section and wing. Also, veranda has elaborate scroll work spandrels. Exterior shutters are on 1st floor and blinds on second.

рното

Negative File No.



MILL STREET

This is a landmark structure located at the western edge of the district. Farm land lays to the west and south. Structure sits back from street about 30 feet and has one small frame outbuilding behind.

	SURROUNDING ENVIRONMENT: Urban Suburban Scattered Buildings Open Space Woodland Residential Agricultural Village Industrial Downtown Commerical Highway Commercial Other Scattered Buildings
	· ·
	SIGNIFICANCE:
	This is one of the town's strongest individual architectural works with well designed executed and preserved carpenter detailing. Built by one of the influential citizens of the town it reflects a combination of the local vernacular building forms with the contemporary gothic style. The later element, however is moderated by the use of some Italianate window types which have gently curving arches rather than the sharp lancet arch.
	$\cdot$
	ORIGINAL USE:       Residence       PRESENT USE:       Residence         PHYSICAL CONDITION:       Excellent I Good       Fair       Poor         REGISTER ELIGIBILITY:       Yes       Possible       No       Part of District         THREATS TO SITE:       Roads       Development       Zoning       Deterioration         No       Threat       Other       Image: Control of
	No Threat COMMENTS:
	Farm land to west and south subject to development.
•	
	REFERENCES:
•	

**ORGANIZATION:** Scangarello & Associates

NEW JERSEY DEPARTMENT OF ENVIRONMENTAL PROTECTION OFFICE OF HISTORIC PRESERVATION INDIVIDUAL STRUCTURE SURVEY FORM HIS

Southampton Twp., Burlington County, NJ HISTORIC SITES INVENTORY NO. 0333-103

Form/Plan Type: Basically a 5 bay double pile

features.

Vincentown Historic District,

HISTORIC NAME: Irick House LOCATION: 75 Mill Street

MUNICIPALITY: Southampton USGS QUAD: OWNER/ADDRESS: COMMON NAME: Same

BLOCK/LOT Map # 103

COUNTY: Burlington UTM REFERENCES:

Zone/Easting/Northing

house form with additional

### DESCRIPTION

Construction Date: 1865

Architect:

Source of Date: Owner

7-39

Builder:

Style: Carpenter Gothic

Number of Stories: 2<sup>1</sup>/<sub>2</sub>

Foundation: Brick

Exterior Wall Fabric: Clapboard

Fenestration: 2/2 windows

Roof/Chimneys: Complex gables with standing seam metal.

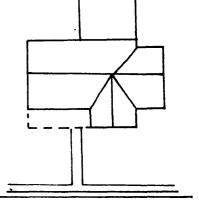
Additional Architectural Description: A narrow 2½ story steep gabled wing projects off front and has a bay window on first floor and a double window on second with a hood above. 3 bay veranda on front to left of projecting wing. Special detailing includes projecting raking and eaves with returns, all with moldings and double bracketing. Same detailing on roof dormers of main section and wing. Also, veranda has elaborate scroll work spandrels. Exterior shutters are on 1st floor and blinds on second.

рното

Negative File No.

Map (Indicate North)





MILL STREET

SITING, BOUNDARY DESCRIPTION, AND RELATED STRUCTURES:
This is a landmark structure located at the western edge of the district. Farm land lays to the west and south. Structure sits back from street about 30 feet and has one small frame outbuilding behind.
SURROUNDING ENVIRONMENT: Urban Suburban Scattered Buildings Open Space Woodland Residential Agricultural Village Industrial Downtown Commerical Highway Commercial Other
SIGNIFICANCE:
This is one of the town's strongest individual architectural works with well designed executed and preserved carpenter detailing. Built by one of the influential citizens of the town it reflects a combination of the local vernacular building forms with the contemporary gothic style. The later element, however is moderated by the use of some Italianate window types which have gently curving arches rather than the sharp lancet arch.
ORIGINAL USE: Residence PHYSICAL CONDITION: Excellent I Good Fair Poor REGISTER ELIGIBILITY: Yes Possible No Part of District THREATS TO SITE: Roads Development Z Zoning Deterioration
No Threat COMMENTS:
Farm land to west and south subject to development.
REFERENCES:
· · · · · · · · · · · · · · · · · · ·
RECORDED BY:WCBDATE:1983-ORGANIZATION:Scangarello & Associates

\_

DPF-176 11/81

NEW JERSEY OFFICE OF CULTURAL AND ENVIRONMENTAL SERVICES HISTORIC PRESERVATION SECTION

N.J. HISTORIC SITES INVENTORY

Date

	HISTURIC FREEEVATION SECTION DISTRICT/STREETSCAPE CONTINUATION SHEET	ET			District/Streetscape Continuation Page # 23 Inventory	*
# 4W	ADDRESS/LOCATION : PROFERTY NAME	DATE	D/S cance to Signifi-	aoitibaoD	DESCRIPTION: Style, Ext. Wall Fabric, Fenestr.: ion, Form, Roof, Major Features, Alterations, Stories, etc.	40 NEGATIVE #
105	Mill St. Block 903, Lot 19				Vacant lot which is part of a large tract of running back along creek. Originally part of grist mill tract (see nos. 87 and 106)	Vincentor the d
106	52 Mill St. Block 903, Lot 18	c1790 &c1880	Key	 	Large structure situated on high ground over- looking creek. Original portion of house is 2 stories, 5 bays, center door facing west. Vic torian modifications include 3 story tower on corner. Palladian window in South gable end 3 and a veranda wrapping south and east sides. Interiors include a verv fine late 18th centra	
107	64 Mill St. Block 903, Lot 11A	c1860	Key	¥	<pre>parlors wit higinally th 87).See for mation. form with d eranda. Fra y a farm hou are located orth to cree</pre>	trict, Southampton
108	70 Mill St. Block 903, Lot 17	c1900	్ల ల	<u> </u>	-107 for additional information s story hipped roof, frame house anda. Clap board exterior and i on west side with plate glass.	• sмор
1 09	78 Mill St. Block 903, Lot 16	c1910	ப ப	<u> </u>	One ½ story bungalow type.	, Burli
	·					ngton Co
						ounty, NJ

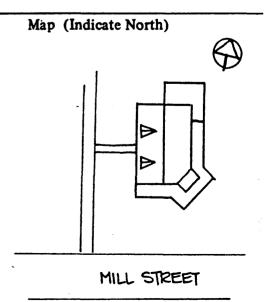
NEW JERSET DEPARTMENT OF ENVIRONMENTAL PROTECT OFFICE OF HISTORIC PRESERVATION INDIVIDUAL STRUCTURE SURVEY FORM	Southampton Twp., Burlington County, NJ HISTORIC SITES INVENTORY NO. 0333-106
HISTORIC NAME: Burr House LOCATION: Mill Street	COMMON NAME: BLOCK/LOT Map # 105
MUNICIPALITY: Southampton USGS QUAD: OWNER/ADDRESS:	COUNTY: Burlington UTM REFERENCES: Zone/Easting/Northing
DESCRIPTION	
Construction Date: c1790 and late 19thc	Source of Date: owner and style
Architect:	Builder:
Anne revival	Form/Plan Type: 5 bay double pile, center hall plan.
Number of Stories: 2½	
Foundation: Brick with stone below grade	
Exterior Wall Fabric: Clapboard	
Fenestration: 1/1 windows replacing 6/6	
Roof/Chimneys: Gable	
Additional Architectural Description: Distinguishing	late 19th century features added to a

Additional Architectural Description: Distriguishing face istic Century features added to a large simple Georgian structure include a 3 story tower on S.E. corner and a large veranda wrapping the south and west sides. Interior includes an original late Georgian center hall and main staircase with Georgian revival fire places and trim in double parlors. Kitchen originally was in N.W. room which is now the dining room. Large hearth support remains in basement.

PHOTO

100 WEST STATE STREET, TRENTON, NEW JERSEY 08625. (609) 292 - 2023

Negative File No.



Situated back from street about 150 feet. Has a few small frame out buildings remaining. Also, site contains remnants of family elaborate Victorian landscaping including a fountain and plantings.

SURROUNDING EN Open Space Industrial		dential 🖾 .	Scattere Agricultural Commercial	d Buildings 🗖 Village 🕅 Other 🗖	
SIGNIFICANCE:					
away from stre now just the d	predates the develop et was actually due to riveway to the house. wmills and gristmill	o its orienta The house w	tion to the o' as built by th	ld Jacksonville ne Burr familv w	iting Road, No operat
	-				
ORIGINAL USE: PHYSICAL CONDI	Residence TION: Excellent 🗖	Good 🛛 Fa	PRESENT US		
REGISTER ELIGIE THREATS TO SITE COMMENTS:	BILITY: Yes 🚺 Po E: Roads Develo	ssible I No opment I 2 Other I	o 🗌 Part of Zoning 🔲 Do	District	i for
REFERENCES:					
RECORDED BY:	WCB Scangarello & Associa		DATE: 1983		

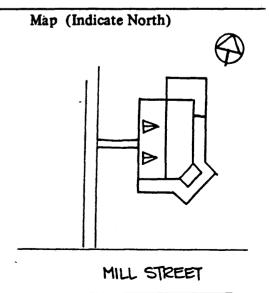
OFFICE OF HISTORIC PRESERVATION INDIVIDUAL STRUCTURE SURVEY FORM	Southampton Twp., Burlington County, NJ HISTORIC SITES INVENTORY NO. 0333-106
HISTORIC NAME: Burr House LOCATION: Mill Street	COMMON NAME: BLOCK/LOT Map # 105
MUNICIPALITY: Southampton USGS QUAD: OWNER/ADDRESS:	COUNTY: Burlington UTM REFERENCES: Zone/Easting/Northing
DESCRIPTION	· · · · · · · · · · · · · · · · · · ·
Construction Date: c1790 and late 19thc	Source of Date: owner and style
Architect:	Builder:
Style: Georgian vernacular and Queen	Form/Plan Type: 5 bay double pile, center
Anne revival Number of Stories: 2½	hall plan.
Foundation: Brick with stone below grade	
Exterior Wall Fabric: Clapboard	
Fenestration: 1/1 windows replacing 6/6	
Roof/Chimneys: Gable	
Additional Architectural Description: Distinguishin	g late 19th century features added to a

Additional Architectural Description: Distinguishing face 19th Century features added to a large simple Georgian structure include a 3 story tower on S.E. corner and a large veranda wrapping the south and west sides. Interior includes an original late Georgian center hall and main staircase with Georgian revival fire places and trim in double parlors. Kitchen originally was in N.W. room which is now the dining room. Large hearth support remains in basement.

PHOTO

100 WEST STATE STREET, TRENTON, NEW JERSEY 08625. (609) 292 - 2023

Negative File No.



Situated back from street about 150 feet. Has a few small frame out buildings remaining. Also, site contains remnants of family elaborate Victorian landscaping including a fountain and plantings.

 SURROUNDING ENVIRONMENT: Urban Suburban Scattered Buildings Open Space Woodland Regidential Agricultural Village Since Industrial Downtown Commercial Highway Commercial Other States St
SIGNIFICANCE:
This structure predates the development of Mill Street. Its Victorian type siting away from street was actually due to its orientation to the old Jacksonville Road, now just the driveway to the house. The house was built by the Burr family who opera the various sawmills and gristmill located nearby on the Rancocas.
ORIGINAL USE: Residence PRESENT USE: Same PHYSICAL CONDITION: Excellent Good G Fair Poor C REGISTER ELIGIBILITY: Yes Possible No Part of District THREATS TO SITE: Roads Development Z Zoning Deterioration No Threat Other C
COMMENTS: Large tract of land directly behind house and once part of property now held for development.
 REFERENCES:
 RECORDED BY: WCB DATE: 1983

	NEW JERSEY DEPARTMENT OF ENVIRONMENTAL PRO OFFICE OF HISTORIC PRESERVATION INDIVIDUAL STRUCTURE SURVEY FORM	UTECTION 7-42 Vincentown Historic District, Southampton Twp., Burlington County, NJ HISTORIC SITES INVENTORY NO. 0333-107
	HISTORIC NAME: Bryant House LOCATION: 64 Mill Street	COMMON NAME: Thompson House BLOCK/LOT Map # 106
	MUNICIPALITY: Southampton USGS QUAD: OWNER/ADDRESS:	COUNTY: Burlington UTM REFERENCES: Zone/Easting/Northing
ļ	DESCRIPTION	
	Construction Date: c1860	Source of Date: Style and maps
	Architect:	Builder:
6707	Style: Vernacular Italianate	Form/Plan Type: 5 bay, double pile center hal
	Number of Stories: 3	
67 Í 6001	Foundation: Brick	
8	Exterior Wall Fabric: Clapboard	
C700N	F8nestration: 1/1 double hung windows; or	riginally 6/6.
130	Roof/Chimneys: Low hipped roof with end wa	all chimneys.
I KENTUN, NEW JEKAET	Additional Architectural Description: This is a deep projecting eaves, a full 5 bay from	large simplified Italianate type house with nt veranda. No bracketing or scroll work de- ery plain with simple flat Greek Revival de-
109 WEST STATE STREET, TREE		· .
WE:S	PHOTO Negative File No.	Map (Indicate North)
101		$\bigotimes$
		MILL STREET

Sits back from street about 25 feet. Has a very deteriorated barn and 2 small out buildings directly behind. Also has an early 20thc garage.

SURROUNDING ENVIRONMENT: Urban Suburban Scattered Buildings Open Space II Woodland II Residential Agricultural II Village II Industrial Downtown Commerical Highway Commercial Other I
SIGNIFICANCE:
This is one of the town's major residences which is conspicuous for its simplicity given its period and scale. Originally it was part of a farming operation and is still attached to a tract of land which runs out behind and to the west. (19thc farm buildings on the property are nearly gone.)
ORIGINAL USE: Residence PRESENT USE: Same PHYSICAL CONDITION: Excellent Good Fair S Poor REGISTER ELIGIBILITY: Yes Possible No Part of District S THREATS TO SITE: Roads Development Zoning Deterioration No Threat Other S
COMMENTS:
· · ·
REFERENCES:
RECORDED BY: WCB DATE: 1983
RECORDED BY: WCB DATE: 1983 - ORGANIZATION: Scangarello & Associates

004 2	NEW JERCEY DEPARTMENT OF ENVIRONMENTAL PROTE OFFICE OF HISTORIC PRESERVATION INDIVIDUAL STRUCTURE SURVEY FORM	CCTION 7-42 Vincentown Historic District, Southampton Twp., Burlington County, NJ HISTORIC SITES INVENTORY NO. 0333-107
	HISTORIC NAME: Bryant House LOCATION: 64 Mill Street	COMMON NAME: Thompson House BLOCK/LOT Map # 106
	MUNICIPALITY: Southampton USGS QUAD: OWNER/ADDRESS:	COUNTY: Burlington UTM REFERENCES: Zone/Easting/Northing
ŀ	DESCRIPTION	
	Construction Date: c1860	Source of Date: Style and maps
	Architect:	Builder:
023	Style: Vernacular Italianate	Form/Plan Type: 5 bay, double pile center hall
92 - 2	Number of Stories: 3	
(609) 292 - 2023	Foundation: Brick	
1	Exterior Wall Fabric: Clapboard	
08625	F9nestration: 1/1 double hung windows; orig	inally 6/6.
	Roof/Chimneys: Low hipped roof with end wall	chimneys.
TRENTON, NEW JERSEY	Additional Architectural Description: This is a lan deep projecting eaves, a full 5 bay front tailing, however. Interiors are also very tailing around windows and doors.	rge simplified Italianate type house with veranda. No bracketing or scroll work de-
rken		
- 0		
STR		
TATI		
109 WEST STATE STREET	PHOTO Negative File No.	Map (Indicate North)
M 601	PHOTO Megative Pile No.	map (Indicate North)
		$\mathbf{S}$

MILL STREET

----- WINDING A DECOMENSION REPORT OF THE REPORT OF THE STRUCT OF THE

Sits back from street about 25 feet. Has a very deteriorated barn and 2 small out buildings directly behind. Also has an early 20thc garage.

D

SURROUNDING ENVIRONMENT: Urban Suburban Scattered Buildings Open Space II Woodland II Residential Agricultural II Village II Industrial Downtown Commerical Highway Commercial Other I
SIGNIFICANCE:
This is one of the town's major residences which is conspicuous for its simplicity given its period and scale. Originally it was part of a farming operation and is still attached to a tract of land which runs out behind and to the west. (19thc farm buildings on the property are nearly gone.)
· ·
•
ORIGINAL USE: Residence PRESENT USE: Same PHYSICAL CONDITION: Excellent Good Fair D Poor REGISTER ELIGIBILITY: Yes Possible No Part of District D THREATS TO SITE: Roads Development Zoning Deterioration No Threat Other D
COMMENTS:
REFERENCES:
RECORDED BY: WCB DATE: 1983
ORGANIZATION: Scangarello & Associates

	ETSCAPE SUR	ATION SECTION	D ENVIRONMENTAL SERVICES HISTORIC SITES INVENTORY NO. 0333-5
		lumb Street outhampton	CROSS STREETS: Grange Street to Church Stree COUNTY: Burlington
DESC	RIPTION/SIGN	IFICANCE:	
	and uses side inc of the b of Main to tne s residenc about 15 hall and	and overall str ludes a row of lock while the Street lots, treet. The eas es which are typ from curb. A masons lodge o	treet running parallel to Main. Building types reetscape arrangement are varied. The west five residential structures in the middle remainder is largely occupied by the back ends some having early outbuildings and barns close it side of the street is primarily occupied by pically type two structures and are situated a key structure on the street is the 1884 town on the east side towards the north. Mature trees have been planted.
·			
			ş
8			
РНҮ	SICAL CONDIT	MBER OF BUILDINGS	Excellent 10 % Good 40 % Fair 40 % Pour 10 %
PHY REG THR	SICAL CONDIT SISTER ELIGIB EATS TO STRI	TION OF BUILDINGS:	Excellent 10 % Good 40 % Fair 40 % Pour 10 %
PHY REG THR	SICAL CONDIT	TION OF BUILDINGS:	Excellent <u>10</u> % Good <u>40</u> % Fair <u>40</u> % Poor <u>10</u> % Possible No Part of Larger District _X
PHY REG THR	SICAL CONDIT SISTER ELIGIB EATS TO STRI	TION OF BUILDINGS:	Excellent <u>10</u> % Good <u>40</u> % Fair <u>40</u> % Poor <u>10</u> % Possible No Part of Larger District _X
PHY REG THR	SICAL CONDIT SISTER ELIGIB EATS TO STRI	TION OF BUILDINGS:	Excellent <u>10</u> % Good <u>40</u> % Fair <u>40</u> % Poor <u>10</u> % Possible No Part of Larger District _X
PHY REG THR	SICAL CONDIT SISTER ELIGIB EATS TO STRI	TION OF BUILDINGS:	Excellent <u>10</u> % Good <u>40</u> % Fair <u>40</u> % Poor <u>10</u> % Possible No Part of Larger District _X
PHY REG THR COM	SICAL CONDIT ISTER ELIGIB EATS TO STRI IMENTS:	TION OF BUILDINGS:	Excellent <u>10</u> % Good <u>40</u> % Fair <u>40</u> % Poor <u>10</u> % Possible No Part of Larger District _X
PHY REG THR COM MAE	SICAL CONDIT ISTER ELIGIB EATS TO STRI IMENTS:	TION OF BUILDINGS:	Excellent <u>10</u> % Good <u>40</u> % Fair <u>40</u> % Poor <u>10</u> % Possible No Part of Larger District _X
PHY REG THR COM MAE	SICAL CONDIT SISTER ELIGIB EATS TO STRI IMENTS:	TION OF BUILDINGS:	Excellent <u>10</u> % Good <u>40</u> % Fair <u>40</u> % Poor <u>10</u> % Possible No Part of Larger District _X
PHY REG THR COM MAE	SICAL CONDIT SISTER ELIGIB EATS TO STRI IMENTS:	TION OF BUILDINGS:	Excellent <u>10</u> % Good <u>40</u> % Fair <u>40</u> % Poor <u>10</u> % Possible No Part of Larger District _X

.

NTORY Date

7-44

N.J. HISTORIC SITES INVENTORY

NEW JERSEY OFFICE OF CULTURAL AND ENVIRONMENTAL SERVICES HISTORIC PRESERVATION SECTION

176

#

10

NEGATIVE FILE # Type 2, 3 bay side hall frame house with a large full 2½ story rear gabled wing. Projecting raking board exterior with flush raking and slight boxed Low hipped roof with wide eaves. Projecting entrance bays center and right for Hall and Lodge. Plain clap-Inventory # 2 story type 1 addition on right side flush with front has same detailing and 3 irregular bays. Type 1, 3 bay center door frame house with salt box shed. Flush raking and 6/6 windows. story shed addition on back plus a l story shed Type 1, 3 bay side entrance frame house with 2 and eaves with returns all boxed with molding. Windows are 6/6 and 9/6 on 1st floor. Plain 2 story building with stucco exterior. DESCRIPTION: Style, Ext. Wall Fabric, Fenestration, Form, Roof, Type 2, 3 bay side hall frame house. District/Streetscape Continuation Page # ...24 Major Features, Alterations, Stories, etc. 6/6 windows. eaves. jog. **ASU** ĸ 2 R 2 0 oninao ш ٩ LL. щ ـــا D/S cance to Signifi-さ ပ ပ ပ  $\mathbf{x}$ 19thc e.19thc m.19thc e.19thc DATE 1884 DISTRICT/STREETSCAPE CONTINUATION SHEET Plum/Town Hall and F & AM Lodge ADDRESS/LOCATION : PROPERTY NAME 3 Plum Block 1007, Lot 1 7 Plum Block 1007, Lot 2 17 Plum Block 1007, Lot 6 #44 (2nd floor) Block 1007, Lot 7 Block 1007, Lot 5 15 Plum

112

113

114

DPF-178 11/81

NEW JE\* "Y OFFICE OF CULTURAL AND ENVIRONMENTAL SERVICES ( HISTORIL PRESERVATION SECTION

N.J. HISTORIC SITES INVENTORY

Date \_\_\_\_

	DISTRICT/STREETSCAPE CONTINUATION SHEET	3T			District/Streetscape Continuation Page # 25 Inventory #	7
# dvw	ADDRESS/LOCATION : PROPERTY NAME	DATE	Signifi- Connor to Signifi-	Condition	DESCRUPTION: Style, Ext. Wall Fabric, Fenestration, Form, Roof, Major Features, Alterations, Stories, etc.	-45 HECATIVE
						V
115	27 Plum St. Block 1007, Lot 9	m.19thc	ပ	۵	R Small type 1 frame house with short 2½ story full rear wing. Front enclosed porch added.	incent
116	Plum St. Block 1007, Lot 10	m.20thc	NC	5 5	C Small 1 story gable end brick structure with gabled front porch.	own Hi
117	<b>37 Plum St.</b> Block 1007, Lot 11	m.20thc	NC		1½ story brick house. Long gabled structure with broad central projecting section with gable end.	storic
18,119	<b>39 and 41 Plum St.</b> Block 1007, Lots 12 and 13	1.19thc	U	ес ————————————————————————————————————	Atypical frame house type. Large 2½ story gabled duplex with entrances on sides. Each side has large projecting bay structures on 1st floor center. Detailing includes 2/2 windows, pro- jecting raking and eaves with returns all boxed and molded. Gable end has decorative cut shingles.	District, Sou
120	Plum Sť. Block 1007, Lot 14	e.20thc	U	<u>к</u>	A type of 1 story frame bungalow with gable end entrance with small porch. Open ended rafters.	thampt
121	<b>47 Plum St.</b> Block 1007, Lot 15	19thc	ບໍ	ш Ш	Small type 1 with side wing. Brick veneer and pent roof added on 1st floor front. Flush raking on main section.	on Townsh
	· · ·					ip, Bur
<u></u>						lington
						County,
				<u> </u>		NJ
	-					

/F.176 /81

# NEW JERSEY OFFICE OF CULTURAL AND ENVIRONMENTAL SERVICES HISTORIC PRESERVATION SECTION

DISTRICT/STREETSCAPE CONTINUATION SHEET

-+

N.J. HISTORIC SITES INVENTORY

Date

Inventory # District/Streetscape Continuation Page # \_26.

7-46

			ot 1	00	┝	DECENTRON. Set. Ed. Will Eald's Emission From Bool	NECATIVE
<b>ADDRESS</b>	ADDRESS/LOCATION : PROPERTY NAME	DATE	D/2 ciluos Signifi	tibeo.	320	LESCALE LEON: STOR, EXIL, THE FROM, FORESIBILIAN, FORM, FORM, NOW, Major Features, Alterations, Stories, etc.	FILE #
				X	<u>† – – – – – – – – – – – – – – – – – – –</u>		
S Q	<b>49 Plum St.</b> Block 1007, Lot 16	m.19thc	ပ	<b></b>	2	Type 2. 3 bay side hall frame house with 2 story rear wing and full front veranda. 6/6 windows original with some 2/2's added on 1st floor. Projecting raking and eaves.	
νQ	51 Plum St. Block 1007, Lot 17	m.19thc	U	۵_	<u>د</u>	Type 2, 2 bay frame plus side entrance and 2 story rear wing. Full front veranda with simple East Lake details. 2/2 windows. Projecting raking and eaves.	
	<b>55 and 57 Plum St.</b> Block 1007, Lots 18 and 19	m.19thc	J	<u>م</u>	~	Type 2, 2 bay plus side entrance frame duplex. Projecting raking, et. al. 6/6 windows original	
<b>H S</b>	59 and 61 Plum St. Block 1007, Lots 20 and 21	m.19thc	U	<u>ن</u> ــــ	8	With 2/2 added on front. Type 2, 2 bay duplex frame house with full 2 story rear addition. New 1/1 windows.	
					<u></u>		
			<u></u>				
			····				
				· · · · · · · · · · · · · · · · · · ·			
						_	

11/81

# NEW JE CONTRACTOR OF CULTURAL AND ENVIRONMENTAL SERVICES

1

Date

N.J. HISTORIC SITES INVENTORY

42	HISTORIC PRESERVATION SECTION DISTRICT/STREETSCAPE CONTINUATION SHEET	E				District/Streetscape Continuation Page # 27 Inventory #		
# JVW	ADDRESS/LOCATION : PROPERTY NAME	DATE	D/S cance to Signifi-	Condition	- 7850	DESCRUPTION: Style, Ext. Wall Fabric, Fenestration, Form, Roof, Major Features, Alterations, Stories, etc.	NEGATIVE FILE #	7-47
128	67 Plum St. Block 1007, Lot 22	e.19thc	<b>t</b>	μ	2	Type 2, 2 bay plus side entrance frame house with 1 story rear shed and full front veranda. Un- usual low dimension to elevations. Projecting raking and eaves.	VINCENCO	Vincento
129	38-40 Plum St. Block 1009, Lot 9	m.19thc	ပ	LL_	~	Type 1 frame duplex with full 2 story shed addition on back. One bay plus door. Full 3 bay front veranda. Projecting raking and eaves with returns. Aluminum sided and windowed.		wn Histor
130	36 Plum St. Block 1009, Lot 8	c1800	U	L	<u>د</u>	Early type 1 frame duplex with full 2 story rear shed. Steep roof with flush raking and slightly projecting eaves. One bay plus door. Full 3 bay front veranda.	ic District	ic District
131	34 Plum St. Block 1009, Lot 7	19thc	ပ	 LL_	~	Type 2 frame with one story rear shed. Has some late 19thc alterations: 6/1 windows, projecting eaves.	, southa	Southa
132	32 Plum St. Block 1009, Lot 6	19thc	U	<u></u> Ш	~	Type 2 frame with 2 story rear shed jog. Also has 6/1 windows. Projecting raking and eaves unboxed. Enclosed front porch.	mpton Iov	mpton Tor
							vnsnip,	mahin
							Burlingto	Duraliant
							on County,	
	 		*****	*	·····		NJ	N 7

N.J. HISTORIC SITES INVENTORY

NEW JERSEY OFFICE OF CULTURAL AND ENVIRONMENTAL SERVICES HISTORIC PRESERVATION SECTION

**R** 

	*	
	tory	
	Inventory	
Mic	-	
4	- 1	

	DISTRICT/STREETSCAPE CONTINUATION SHEET	ar L				District/Streetscape Continuation Page # 28 Inventory #	7-
# dvn	ADDRESS/LOCATION : PROPERTY NAME	DATE	D/S cance to Signifi-	Condition	ASU	DESCRIPTION: Style, Ext. Wall Fabric, Fenestration, Form, Roof, Major Features, Alterations, Stories, etc.	-48 NECATIVE #
133	<b>26 Plum St.</b> Block 1006, Lot 10	20thc	J	LL.	ĸ	Simple one story gable end frame house with center door flanked by 6/6 windows. On cinder block foundation.	Vincentow
134	2 Plum St. Block 1006, Lot 4	c1890	υ	ш	<u>ح</u>	Small 1½ story frame cottage house type with jerkenhead gable and main wall dormer in center. Other features include projecting raking and eaves unboxed with exposed rafters; 3/1 windows, corner veranda.	n Historic D
135	8 Church St. Block 1006, Lot 3	c1820	U	<u>ل</u> ـــ	æ	Type 2, 2 bay duplex with one story rear kitchen shed. 2 dormers. 6/6 windows. Flush raking.	istrict
······							, Southampton Town
				·····			aship, Burling
							ton County,
							NJ

STREETSCAPE S	ERVATION SECTION	HISTORIC SITES INVENTORY NO.
STREET NAME:	Church Street	CROSS STREETS: Main Street to Pleasant Stree
MUNICIPALITY:	Southampton	COUNTY: Burlington
DESCRIPTION/SI	IGNIFICANCE:	
of the vil slightly b church to end of the over the J the street tures situ	lage district. Dent. Views down the west and the street defines Dade Creek flood t in the vicinity Dated close to th	eet which forms the north eastern boundary The east and west ends of the street are a the street are terminated by the Baptist e Francis Lee House to the east. The east the edge of upland terrain and looks out plain to the north. The western end of of Plumb has a number of residential struc- ne street. Other features on or near the garden and the Methodist Cemetery.
	· · · · · · · · · · · · · · · · · · ·	10
PHYSICAL CONI REGISTER ELIG		
PHYSICAL CONI REGISTER ELIG THREATS TO ST	DITION OF BUILDINGS IBILITY: Yes	Excellent% Good% Fair% Pour% Possible No Part of Larger District _X

7-50

NEW JERSEY OFFICE OF CULTURAL AND ENVIRONMENTAL SERVICES HISTORIC PRESERVATION SECTION

	NEGATIVE FILE #	Vincentown			, bouthampte	on township, buttington county, no	
District/Streetscape Continuation Page # 29 Inventory #	DESCRIPTION: Style, Ext. Wall Fabric, Feneatration, Form, Roof, Major Features, Alterations, Stories, etc.	Atypical type 2, 2 bay brick duplex. Entrances at rear of gable walls. Front has Flemish bond brick work and two bow roofed dormers. Large 2 story brick shed extends off rear. Original win- dows are 6/6.	Small type 1, 2 bay house with long salt box shed extension off rear. Flush raking and slightly projecting eaves.	2 story gabled house with 3 bays. Brick veneer on 1st. Aluminum on second. Sits back farther than other houses on block.	Asymmetrical 2½ story frame type. Cross gable at middle has full gabled wing extending off front. Entrance on side. Veranda wraps front to left side of front wing. 2/2 windows with arched attic windows in gable ends.	Same as #140 with veranda removed.	
	asu	œ	œ.	œ	<u>ح</u>	٣	
	Condition	LL	<b>لد</b>	<u>ں</u>	ڻ 	ى 	
	D/S cance to Signifi-	ပ	<u>ں</u>	NC	ပ 	U	
I	DATE	c1830	c1800	3/4 19thc	c1885	c1885	
HISTORIC PRESERVATION SECTION DISTRICT/STREETSCAPE CONTINUATION SHEET	ADDRESS/LOCATION : PROPERTY NAME	9 Church St. Block 1005, Lots 2 and 3	15 Church St. Block 1005, Lot 4	17 Church St. Block 1005, Lot 5	Church St. Block 1005, Lot 6	27 Church St. Block 1005, Lot 7	
	#AP	136,137	138	139	140	141	

NEW FERSIV DEFICE OF CITI THEAT AND ENVIRONMENTAL SERVICES

78

N I HIGTOPIC CITES INVENTORV

2

	HISTORIC'PRESERVATION SECTION DISTRICT/STREETSCAPE CONTINUATION SHEET	I SECTION CONTINUATION SHEE	Т				District/Streetscape Continuation Page # 30 Inventory #	
# 47	ADDRESS/LOCATION : PROPERTY NAME	PROPERTY NAME	DATE	Signifi- Cance to D/S	Condition	350	DESCRUPTION: Style, Ext. Wall Fabric, Fenestration, Form, Roof, Major Features, Alterations, Stories, etc.	NEGATIVE FILE #
142	<b>29 Church St.</b> Block 1005, Lot 8	~	m.19thc	u	۵.	æ	Type 2, 2 bay frame house with full 2 story gable roofed rear wing. 6/6 windows. Projecting raking and eaves with return all boxed with molding.	VINCENC
143						<u>-</u>	Empty lot.	own i
144	Block 1005, Lot 9 Church St.					·	Empty lot.	
145	Block 1005, Lot 1 Church St.	10			-	<del></del>	Empty lot.	
146	Block IUU5, LOT I Church St.	11 ;					Empty lot.	
147	Block 1005, Lot 1 24 Church St. Block 1007, Lot 3	13 13	19thc	U	 LL	~~~~	Small and narrow type 1 with two bays plus door. 2 story rear shed. 2/2 windows. Aluminum sided.	
147b	<b>24 Church St.</b> Block 1007, Lot 3		19thc	U	۵.	>	Small one story gable frame structure with center double door. Probably work shop originally.	boutin
148	28 Church St. Block 1007, Lot 4		m19thc	ပ	<u> </u>	2	Small type 1 frame with 2 bays plus side door. 2 story rear shed. Full front veranda.	
L49	36 Church St. Block 1008, Lot 1		19thc	U	L.	~~~~~~~~~~~~~~~~~~~~~~~~~~~~~~~~~~~~~~~	Small type 1 two story, 2 bay frame house with 2 story rear shed addition. Plain detailing with slightly projecting raking and eaves. 1/1 win- dows new. Aluminum sided.	
120	Pleasant St. Block 1008, Lot 2		m19thc	U	LT.	<u>ح</u>	Simple type 1 two story frame with low pitched gable. front veranda and a full rear kitchen shed. Two 6/6 windows centered on 2nd floor front. 2 windows on first plus off center en- trance between.	
. <u></u>								

7-51

#### 10/81 NEW JERSEY OFFICE OF CULTURAL AND ENVIRONMENTAL SERVICES HISTORIC PRESERVATION SECTION

L	STREETSCAPE SURVEY FORM	HISTORIC SITES INVENTORY NO. U333-5
	STREET NAME: Pleasant Street MUNICIPALITY: Southampton	CROSS STREETS: Church to Main Street COUNTY: Burlington

#### DESCRIPTION/SIGNIFICANCE:

This is a narrow back street, primarily residential, forming the eastern side of the village district. Most early houses were laid out along the west side of the street and are nearly all type two (single and double) frame structures situated six to ten feet from the curb. A gap in this row, originally occupied by a mid 19th century school, is now used for parking with a large garage to the rear. On the east side of the street are a few 19th century houses, most notably the Francis Lee House overlooking the creek to the north. The 1920's elementary school is situated mid-way on the east side of the street with the new 1963 elementary school behind it. The street is lined with large hardwood trees.

 APPROXIMATE NUMBER OF BUILDINGS:
 17\_\_\_\_\_\_

 PHYSICAL CONDITION OF BUILDINGS:
 Excellent 30 % Good 50 % Fair 20 % Poor \_\_\_\_ %

 REGISTER ELIGIBILITY:
 Yes \_\_\_\_\_ Possible \_\_\_\_\_ No \_\_\_\_ Part of Larger District X\_\_\_\_\_\_

 THREATS TO STREET:
 Roads \_\_\_\_\_ Development \_\_\_\_\_ Zoning \_\_\_\_ Deterioration \_\_\_\_\_ No Threat \_\_\_\_\_ Other \_\_\_\_\_\_

 COMMENTS:

MAP: SLIDES: REFERENCES:

11/81

MAP #

151

152

153

154

# **NEW JERSEY OFFICE OF CULTURAL AND ENVIRONMENTAL SERVICES** HISTORIC PRESERVATION SECTION

Inventory # Date District/Streetscape Continuation Page # 31 N.J. HISTORIC SITES INVENTORY DISTRICT/STREETSCAPE CONTINUATION SHEET

DINICI/DIVERSION & CONTRACTOR ION					District/Suffectscape Continuation rage + Inventory +	7
ADDRESS/LOCATION : PROPERTY NAME	DATE	D/S cance to Signifi-	Condition	<b>B</b> SU	DESCRUPTION: Style, Ext. Wall Fabric, Fenestration, Form, Roof, Major Features, Alterations, Stories, etc.	-53 HILE #
67 Pleasant St. Block 1008, Lot 3	m19thc	+ C	ш.	R	Type 2, two bay frame house with 2 story shed ad- dition. Projecting raking and eaves. 2/2 win- dows. Veranda wraps front and left sides.	Vincento
Pleasant St. Block 1008, Lot 4	m19thc	÷	<u> </u>	~	Narrow type 2, 2 bay frame house with 2 story shed addition off rear. Front veranda. Plain de-tailing. 2/2 windows.	own Histo
57 Pleasant St. Block 1008, Lot 5	m19thc	÷	 ω	œ	Type 2, 2 story frame house with low pitched gable roof and 2 story rear shed. Full front veranda. 1st floor front is 3 bays and side door and 2nd floor has 2 bays. Well preserved clapboard ex- terior.	oric District
53 Pleasant St. Block 1008, Lot 6	2/4 19thc	t 	<u> </u>	<u>~</u>	Type 2. 3 bay side hall frame house with 2 story wing on rear. Full front veranda (late 19thc). 6/6 windows with shutters and blinds. Projecting raking and eaves with returns all boxed with rec- ta molding.	, Southampto
47 & 45 Pleasant St. Block 1008, Lots 7 and 8	2/4 19thc	U	LL	œ	Type 2. 2 bay plus side door duplex house with full 2 story rear shed addition. 6/6 windows. Projecting raking and eaves with returns all boxed with recta moldings. <sup>1</sup> / <sub>2</sub> clapboard and <sup>1</sup> / <sub>2</sub> aluminumized.	n Township, Burlington County, NJ
-	-	-		-	_	

55,156

<b>A</b> L, <u>11</u> , 14	NEW JET Y OFFICE OF CULTURAL AND ENVIRONMENTAL SERVICES HISTORIA PRESERVATION SECTION DISTRICT/STREETSCAPE CONTINUATION SHEET	KUNMENT	IL SEKV	a l		District/Streetscape Continuation Page # 32 Inventory #	
*	ADDRESS/LOCATION : PROPERTY NAME	DATE	D/S CHINCE to Signifit-	Condition	ASU	DESCRIPTION: Style, Ext. Wall Fabric, Fenestration, Form, Roof, Major Features, Alterations, Stories, etc.	NEGATIVE FILE #
	<b>41 Pleasant St.</b> Block 1008, Lot 9	19thc	ပ	٤.	~	Small type 2, 2 bay frame house with a 2 story rear wing. Plain detailing. 6/6 windows. Slight y projecting eaves with plain box. Projecting raking may have been added.	
······································	<b>Pleasant St.</b> Block 1008, Lot 10	c1910	U	LL_	0	Large 3 bay 1 story hipped roof brick garage for school. Has large double siding doors of wood. Situated on rear of lot originally occupied by 19thc school.	-
	Pleasant St. Block 1008, Lot 11 23 Pleasant St. Block 1008, Lot 12	19thc	U	Ļ	ĸ	Empty lot. Type 2, 2 bay frame house with one story rear shed and enclosed front porch. 6/6 windows. Flush raking and slightly boxed eaves. Aluminum sided.	strict, south
662	<b>19 and 17 Pleasant St.</b> Block 1008, Lots 13 and 14	m.19thc	J	<u>س</u>	ĸ	Type 2, 2 bay side entrance frame duplex with 2 story shed addition. One dormer on each side. Front veranda with scroll work spandrels and turned posts. 2/2 windows.	-
	•						
					•••• <u>•••</u> •••••••		iigton C
							NJ

161,16d

. 28

# 47

157

158

159

160

ì

HISTORIC PRESERVATION SECTION

32

7-55

	/-55 BA#	Vincentown H	1910110	U 151	rict, South	ampton .	
	NEGATIVE FILE #	<u>р</u>					
District/Streetscape Continuation Page # <u>33</u> Inventory #	DESCRIPTION: Style, Ext. Wall Fabric, Fenestration, Form, Roof, Major Features, Alterations, Stories, etc.	Large type 2, 3 bay structure with a 2 bay $2\frac{1}{2}$ story, gable end, front wing which creates a Victorian assymetrical form. Veranda wraps front of projecting wing and left side to entrance and has scroll work spandrels. Windows are 2/2. Projectine eaves and raking are open.	1½ story gable end brick house with long wall dormers.	1½ story qable roofed frame house.	Large multi-sectioned frame house. Front main section is a 2½ story 3 bay Gothic cottage type with center gable and full front veranda. En- trance is in right bay (side). Large 2½ to 3 story additions extend off rear of house.	Barn to above. L shaped 2 story frame structure with vertical siding and cedar shake roof. Situated on back of property.	Large 2½ story hipped roof structure with two hipped wings at either end projecting about 10 feet. Long central section is broken into 3 major bays articulated by slightly pro- jecting brick piers with windows and a gabled end coping above eave line. Main bays contain bands or groups of 4 windows each. Brick pier motif is repeated at entrances on either flanking wing. Small octagonal cupola located on center of roof. Geometric brick patterning is used above doors and ad at top of piers. Wings have been added to rear. School replaced mid-19thc frame school which stood across Pleasant Street (lot #158). Also, 1963 1 story brick school built outside district directly behind.
	asu	R	~	~	~		ີ ຟ
-	aott <i>iba</i> oD	<b>ند</b>	<u>ა</u>	س 	<u>ں</u>		<u>ں</u>
	D/S Cunce to D/S	ပ	NC	NC	Key	ပ	с
Ŧ	DATE	1.19thc	m.20thc	3 <b>4</b> 20thc	c1860 & addition	1.19thc	c1925
HISTORIA PRESERVATION SECTION DISTRICT/STREETSCAPE CONTINUATION SHEET	ADDRESS/LOCATION : PROPERTY NAME	15 Pleasant St. Block 1010, Lot 4	7 Pleasant St. Block 1010, Lot 5	3 Pleasant St. Block 1010, Lot 8	Block 1005, Lot 14	52 Pleasant St. Block 1005, Lot 14	Pleasant St. Block 1005, Lot 15
	* 47	163	164	165	166 <b>a</b>	166b	167

Vincentown Historic District, Southampton Township, Burlington County, NJ

.

;

ø

NEW JERSEY OFFICE OF CULTURAL AND ENVIRONMENTAL SERVICES HISTORIC PRESERVATION SECTION DISTRICT/STREETSCAPE CONTINUATION SHEET	N.J. HISTORIC SITES INVENTORY Date District/Streetscape Continuation Page # <u>34</u> Invent	Date34Invent
NV IRONMEN' HEET	ral services	

7-56

	HISTORIC PRESERVATION SECTION DISTRICT/STREETSCAPE CONTINUATION SHEET	V SECTION CONTINUATION SHEE	Ŧ				District/Streetscape Continuation Page # 34 Inventory #	
# dvw	ADDRESS/LOCATION : PROPERTY NAME	PROPERTY NAME	DATE	D/S cance to Signifi-	noitibaoD	- asn	DESCRIPTION: Style, Ext. Wall Fabric, Fenestration, Form, Roof, Major Features, Alterations, Stories, etc.	NEGATIVE FILE #
169	<b>20 Pleasant St.</b> Block 1005, Lot	16	c1895	U	ۍ ا	<u>ح</u>	Large 2½ story 3 bay gable end house with side hall. Rear 2½ story T wing projects off right side with second entrance. Full veranda wraps front to right side. Projecting raking and eaves. 1/1 windows. Scroll work spandrels on porch. Aluminum sided.	
169	18 Pleasant St. Block 1005, Lot	17	m.20thc	SC	J	~	1 story gable roofed rancher with center recessed porch and garage on left side.	
70,171	1 10 and 12 Pleasant St. Block 1005, Lots 18 and	<b>nt St.</b> s 18 and 19	c1900	ပ်	е	<u>د</u>	Large square 2 story frame structure with low hipped roof. Possibly a duplex originally. Only 2 windows in 2nd floor front. Ist floor has been adversely modernized with a "Tudor" bay window and brick veneer.	
<b>17</b> 2	6 Pleasant St. Block 1005, Lot	19A	late 19thc	ပ ပ	<u> </u>	~	Small type 2, 2 bay frame house with front enclosed porch and large one story hipped shed off rear left corner.	
173- 179	llumbers not assigned	gned						
			·					
	•							

STREETSCAPE SURVEY FORM	HISTORIC SITES INVENTORY NO. 0333-5
STREETNAME: Red Lion Road	CROSS STREETS: Mill Street
MUNICIPALITY: Southampton	COUNTY: Burlington
DESCRIPTION/SIGNIFICANCE:	
laid out along the main early r Tabernacle, Atsion, etc. Early out along the east side of the type two residential structures have small front yards. One la the west side midway and is acc	<pre>1 development on the edge of the district oad leading due south to Red Lion, building lots (pre 1900) were laid street and contain a series of mostly . Buildings are closely spaced and te 19th century house stands along ompanied by three relatively new houses. istoric map remain open farmed land.</pre>
REGISTER ELIGIBILITY: Yes Possil	<u>17</u> lent <u>30</u> % Good <u>50</u> % Fair <u>20</u> % Pour <u></u> ble <u></u> No <u></u> Part of Larger District <u>X</u> lent <u>X</u> Zoning <u>Deterioration</u> No Threat <u>Other</u>
PHYSICAL CONDITION OF BUILDINGS: Excel REGISTER ELIGIBILITY: Yes Possil THREATS TO STREET: Roads Developm COMMENTS: Large tract of land to west is definition to the village. Any	lent 30 % Good 50 % Fair 20 % Poor ble No Part of Larger District lent No Part of Larger District lent Xoning Deterioration No Threat Other a farm, forming a clean and dramatic v future development of this property lationship to the village district in
PHYSICAL CONDITION OF BUILDINGS: Excel REGISTER ELIGIBILITY: Yes Possid THREATS TO STREET: Roads Developm COMMENTS: Large tract of land to west is definition to the village. Any should be evaluated for its rel	lent 30 % Good 50 % Fair 20 % Poor ble No Part of Larger District lent No Part of Larger District lent Xoning Deterioration No Threat Other a farm, forming a clean and dramatic v future development of this property lationship to the village district in
PHYSICAL CONDITION OF BUILDINGS: Excel REGISTER ELIGIBILITY: Yes Possil THREATS TO STREET: Roads Developm COMMENTS: Large tract of land to west is definition to the village. Any should be evaluated for its rel terms of visual impact as well MAP: SLIDES:	lent 30 % Good 50 % Fair 20 % Poor ble No Part of Larger District lent No Part of Larger District lent Xoning Deterioration No Threat Other a farm, forming a clean and dramatic v future development of this property lationship to the village district in
PHYSICAL CONDITION OF BUILDINGS: Excel REGISTER ELIGIBILITY: Yes Possil THREATS TO STREET: Roads Developm COMMENTS: Large tract of land to west is definition to the village. Any should be evaluated for its rel terms of visual impact as well MAP: SLIDES:	lent 30 % Good 50 % Fair 20 % Poor ble No Part of Larger District lent No Part of Larger District lent Xoning Deterioration No Threat Other a farm, forming a clean and dramatic v future development of this property lationship to the village district in
PHYSICAL CONDITION OF BUILDINGS: Excel REGISTER ELIGIBILITY: Yes Possil THREATS TO STREET: Roads Developm COMMENTS: Large tract of land to west is definition to the village. Any should be evaluated for its rel terms of visual impact as well MAP: SLIDES:	lent 30 % Good 50 % Fair 20 % Pour ble No Part of Larger District lent No Part of Larger District ent Zoning Deterioration No Threat Other a farm, forming a clean and dramatic v future development of this property ationship to the village district in

DPF-1 /0 11/81

	•			ļ
	N.J. HISTORIC SITES INVENTORY Date	District/Streetscape Continuation Page # 35 Inventory #	DESCRIPTION: Style, Ext. Wall Fabric, Fencetration, Form, Roof, Major Features, Alterationa, Stories, etc.	Type 2 frame with 3 bays and entrance on south side. 2 story gables rear wing plus kitchen shed.
	S		380	۲ ۲
	VICE		eontineo.	LL.
	AL SER		D/S cance to Signali-	ပ
	RONMENT	T	DATE	m19thc
6	NEW JE Y OFFICE OF CULTURAL AND ENVIRONMENTAL SERVICES HISTORIC PRESERVATION SECTION	DISTRICT/STREETSCAPE CONTINUATION SHEET	* ADDRESS/LOCATION : PROPERTY NAME	9 Red Lion Rd. Block 1002, Lot 2
9/			*	

7-58 NECATIVE Selection

DESCRIPTION: Style, Ext. Wall Fabric, Fenestration, Form, Roof, Major Features, Alterationa, Stories, etc.	R Type 2 frame with 3 bays and entrance on south side. 2 story gables rear wing plus kitchen shed 2 story bay extension on south wall. Veranda across front wraps around south side to bay. Simple detailing, boxed eaves with returns, pro- jecting raking, 6/6 windows.	R 2 story, 3 bay frame house with mansard roof. Simple detailing with projecting boxed eaves, full front porch and 2/2 wondows.	R Type 2 frame duplex with assymetric window place- ment. Full two story shed addition and full front veranda. Doors on extreme side of front. Slignt- ly projecting eaves and flush raking. 6/6 windows.	R Typical type 2 frame with 1 story rear kitchen shed. 2 bays on 2nd; 2 plus door on first. Flush raking. 6/6 windows.	R Typical type 2 frame with salt box shed on rear. Flush raking and slightly boxed eaves. Windows now 1/1.	R Type 2 frame salt box with full 3 bay side door facade. 2 bow roofed dormers in roof. Flush raking and slightly projecting boxed eaves. Re- maining early sash are 6/6. Engrance has transom.	R Small type 1 with 2 story rear addition. 2 bay front plus door next to one window. Projecting raking and eaves.	
Condition	<u> </u>	<del>ن</del>	LL.	<u> </u>		۵.	 ບ	
D/S cance to Signafi-	U	ţ	ပ 	÷	ပ	U	U	
DATE	m19thc	1/4 19th	e. 19th¢	e. 19thc	e. 19thd	c1830	e. 19thd	
					O			
MAP # ADDRESS/LOCATION : PROPERTY NAME	9 Red Lion Rd. Block 1002, Lot 2	15 Red Lion Block 1002, Lot 3	17-19 Red Lion Rd. Block 1002, Lot 4	21 Red Lion Rd. Block 1002, Lot 5	23 Red Pion Rd. Block 1002, Lot 6	25 Red Lion Rd. Block 1002, Lot 7	Block 1101, Lot 1 Block 1101, Lot 1	

V D D T V 1.2.4 2420 5

ļ ATTO ANNUEL í (11) į ( 00.000

7-59

Vincentown Historic District, Southampton Township, Burlington County, NJ

,

	HISTORIC SITES INVENTORY NO. 0333-5
STREET NAME: Race Street	CROSS STREETS. Main Street to Red Lion Ro
MUNICIPALITY: Southampton	COUNTY: Burlington
DESCRIPTION/SIGNIFICANCE:	
a saw mill and its raceway were less street and the new (4th) Vincent F	l race way to the west. Originally ocated along the north side of the ire Co. House is on the north side, ol house was relocated from just out-
•	\$
APPROXIMATE NUMBER OF BUILDINGS: 6	
PHYSICAL CONDITION OF BUILDINGS: Excellent REGISTER ELIGIBILITY: Yes Possible	
PHYSICAL CONDITION OF BUILDINGS: Excellent REGISTER ELIGIBILITY: Yes Possible THREATS TO STREET: Roads Development COMMENTS:	No Part of Larger District X
PHYSICAL CONDITION OF BUILDINGS: Excellent REGISTER ELIGIBILITY: Yes Possible THREATS TO STREET: Roads Development	No Part of Larger District X

DPF-176 11/81

NEW JE' 'Y OFFICE OF CULTURAL AND ENVIRONMENTAL SERVICES HISTORIC PRESERVATION SECTION DISTRICT/STREETSCAPE CONTINUATION SHEET

N.J. HISTORIC SITES INVENTORY

Date

,

7	HILE # FILE	Vin
District/Streetscape Continuation Page # 37 Inventory #	DESCRIPTION: Style, Ext. Wall Fabric, Feneatration, Form, Roof, Major Features, Alterations, Stories, etc.	Simple one story room frame school house with
	<b>315</b> 0	
	Condition	ш
	D/S cance to Signifi-	5
	DATE	19thc C+ E

200     Block 1003, Lot 22     m.19thc     C+     E     Simple one story room frame school house with rook of and onsite of 19th rooks. Vie and native of antice of 19th rooks. Vie and native of antice of 19th rooks. Vie and native of antice of 19th rooks. Vie and vie and native of antice of 19th rooks. Vie and vie and antice of 19th rooks. Vie 114       201     1 Race St.     1 Race St.     R     Small 14 story frame bouse. With and native of antice of 19th rooks. Vie and antice of 19th rooks. Vie 203       202     2 Race St.     203     204 with rooks ride? Lot 14     34     20thc.     R     R       203     Block 1101. Lot 115     34     20thc.     R     R     Small 14 story frame bouse. Rear one s addition.       204     Block 1101. Lot 115     34     20thc.     R     R     Small 14 story frame bouse. Square Dlock store sto	MAP #	ADDRESS/LOCATION : PROPERTY NAME	DATE	D/S cance to Signal.	Condition	<b>as</b> n	DESCRIPTION: Style, Ext. Wall Fabric, Fenentration, Form, Roof, Major Featurea, Alterations, Storiea, etc.	E L
1 Race St.       Lot 1       c1900       C       G       R Small 14 story frame house and activition.         2 Race St.       Lot 14       Small 14 story frame house addition.       Empty lot.         2 Race St.       Lot 15       3/4 20thc       NC       G       R Small 14 story frame house addition.         2 Race St.       Lot 15       3/4 20thc       NC       G       R Doe story L shaped frame gable roofs.         8 lock 1101. Lot 15       3/4 20thc       NC       F       D me story L shaped frame gable roofs.         8 lock 1101. Lot 13       NC       F       R Doe story frame house gable roofs.         9 lock 1101. Lot 13       m.19thc       C       F       R Small two story frame house gable roofs.         39 Race St.       Lot 12       e.19thc       C       G       R Small two story frame house gable roots frame house gable roots frame house gable roots.         39 Race St.       Lot 12       e.19thc       C       G       R Small two story frame house story frame house gable roots frame house gable roots frame house gable roots frame house gable roots frame house story frame house story frame house story frame house gable roots frame house gable roots frame house story frame house gable roots frame house story f		Block 1003, Lot 22	m.19thc	చ	) ш		Simple one story room frame school house with gable roof. Simple detailing: projecting eaves and raking all unboxed, 6/6 windows, 4" clapboard siding and cedar shake roof. Recently relocated from site north of district. Restored by South- ampton Historical Society. On site of 19th cen- tury saw mill. Amount of archeological evidence	
2Race St. Block 1402, Lot 143/4 20thcHC6ROne story L shaped frame gable roofs.27Race St. Block 1101, Lot 153/4 20thcHC6ROne story L shaped frame gable roofs.8Race St. Block 1101, Lot 141983NCE0Emergency squad building tion. Large 3 bay gable ture. Earlier garage typ off back.35Race St. Block 1101, Lot 13MCFRSmall two story frame hou rear shed. Projecting ra shed. Projecting ra sun porch and one story rame house sun porch and one story ra num siding.		Lot	c1900	U	U	2	on site from early activity is undetermined. Small 1½ story frame house. Has gable roof and dormers. Also side porch by pond and entrance porch. Sided with cedar shakes. Rear one story addition.	
Race St.       Lot 14       1983       NC       E       0       Emergency squad building tion.         Block 1101, Lot 13       m.19thc       C       F       R       Small two story frame hou story frame hou rear shed.         Block 1101, Lot 13       m.19thc       C       F       R       Small two story frame hou rear shed.         Block 1101, Lot 13       m.19thc       C       F       R       Small two story frame hou rear shed.       Projecting ra 6/6 windows and clapboard         Block 1101, Lot 12       e.19thc       C       G       R       Small type 1 frame house story rame house story rame hou rear shed.         Block 1101, Lot 12       e.19thc       C       G       R       Small type 1 frame house story rame house story rame house story rame house story reacting rame story rame house rame house story rame house house story rame	<u> </u>	Lot 14 Lot 15	4	NC	U	<u>د</u>	Empty lot. One story L shaped frame ranch type with low gable roofs.	
35 Race St. 35 Race St. Block 1101, Lot 13 39 Race St. Block 1101, Lot 12 e.19thc C G R		Race St. Block 1101, Lot 14	1983	NC	ш.	0	Emergency squad building currently under construc- tion. Large 3 bay gable and cinder block struc- ture. Earlier garage type building forms an L off back.	
39 Race St. Block 1101, Lot 12 e.19thc C G R			m.19thc	U	Щ.	€	Small two story frame house. Square plan with 2 windows in front. Low gable roof. One story rear shed. Projecting raking and eaves unboxed. 6/6 windows and clapboard siding.	
				U	U	<u>ح</u>	l type porch slight sidin	
						<u> </u>		

7-	62 HECATIVE	Vincento	wn Histor	cic District,	Southampton	Township,	Burlington	County, NJ	
	E NEC								
N.J. HISTORIC SITES INVENTORY Date District/Streetscape Continuation Page # 38 Inventory #	DESCRUPTION: Style, Ext. Wall Fabric, Fenestration, Form, Roof, Major Features, Alterations, Stories, etc.	le 5 ba e roof	One story frame house with gable roof. One story frame house with gable roof.						
50	ASU		x x						
VICE	Condition	٤u	u u						
AL SER	D/S D/S D/S								
RONMENT	DATE	c1973	3/4 20thc 3/4 20thc						
76 NEW JERSEY OFFICE OF CULTURAL AND ENVIRONMENTAL SERVICES HISTORIC PRESERVATION SECTION DISTRICT/STREETSCAPE CONTINUATION SHEET	*# ADDRESS/LOCATION : PROPERTY NAME	03, Lot 25	Race St. Block 1003, Lot 24 Race St. Block 1003, Lot 23						
-1 -1 -1	44F#	207	<b>50</b> <b>50</b>						

AUG 8 1988

United States Department of the Interlor National Park Service

# National Register of Historic Places Continuation Sheet

Section number \_\_\_\_7 Page \_\_63 Vincentown Historic District, Southampton Township, Burlington County, New Jersey

#### ADDENDUM

Historical-Archaeological Sites

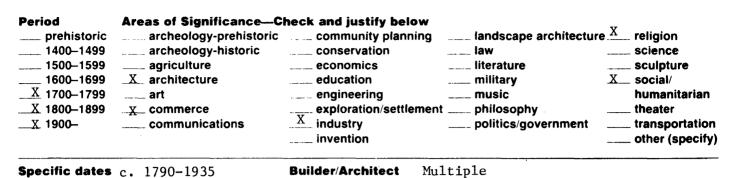
	<u>Site Name</u>	Map Inventory Number	Features
1.	Gristmill	<i>#</i> 87	Evident features include the millrace, stone foundations, flume, and wheel pits.
2.	Tannery	<i>#</i> 92–95	None
3.	Sawmill	#200	None

#### Total Number of Sites

There are 3 identified historic archaeological sites within the district. The archaeological sites have not been evaluated to determine their archeological significance.

> Matt Anderson July, 1988

# 8. Significance



Statement of Significance (in one paragraph)

#### SIGNIFICANCE

The architectural diversity of Vincentown, in conjunction with its position commercial center within agrarian Southampton Township, render it as а historically significant. The village not only provided for the variety of needs which its inhabitants possessed, but also for the needs of those in surrounding Commerce, religious and fraternal organizations, and industry all areas. co-existed within Vincentown; as well, a wide range of popular nineteenth century domestic architectural styles were utilized in the construction of village homes. Vincentown, the traditional social and economic center of Southampton Township, constitutes a well preserved historic district of roughly 200 structures. The origins of the settlement date back over 240 years and most of the development, from about 1800 through the early part of this century, is clearly evidenced in the architecture seen there today. In addition to the buildings and the families housed within them there are the institutions, churches, and businesses, that are all part of the town's cultural continuum. Vincentown is a cohesive community made up roughly two hundred separate structures intended to serve as the residences and work places of about 700 people. It was designed and built by unknown scores of individuals over a period of more than 175 years. It represents and speaks of a culture complete with social structure, economy, technology and values.

Vincentown developed as the service center for the surrounding agrarian environs in Southampton Township. The land is part of the geographic region known as the coastal plain which includes all of southern New Jersey and extends from Long Island to Florida. It is a region of low-lying alluvial soils touching on tidal streams and originally occurred with both hard and soft wood forests. The most dramatic geological feature of the area, and the one which has had great influence on the area's history, is the nature of the soil. The delineation between the sub-regions of the Inner and Outer Coastal Plains runs through Southampton Township. Although the geological and topographical character is basically the same in both sub-regions, differences in soil chemistry could not be greater with the Outer Plain generally having an acid soil and the Inner Plain having an alkaline soil. The result has been two entirely different systems of land use. The Pinelands (also known as the Pine Barrens, the Pines, etc.), which basically occupy the Outer Coastal Plain, have supported various industries since the mid 18th century, the most notable being lumber and bog iron production. In the late 19th century cranberry agriculture became the dominant land use in the Burlington County Pines region: a use which continues today. All of the various Pines activities, however, tended to support only a relatively small population.

# 9. Major Bibliographical References

See continuation sheets.

	grapin	cal Data			
-	nated property eMt. Holly		_	Quadrang	le scale 1:24000
ZoneEastinC $1$ $8$ $5$ $2$	ng No 1 1 8 0 4	4 2 10 8 16 10 rthing 4 2 10 3 12 10	B 1 8 Zone D 1 8	5 2 11 6 8 0 Easting 5 2 1 3 6 0	4 14 2 10 6 12 10 Northing 4 14 2 10 2 16 10
	1 1 2 0 4	4 1 19 9 16 10 4 2 10 2 10 10	F [ <u>1,8</u> ] H [ <u>1,8</u> ] I 1 8	5 2 11 4 10 10 5 2 10 7 10 10 5 2 0 7 2 0	4 14 11 19 <u>9 10 10</u> 4 14 2 10 2 12 10 4 4 2 0 6 8 0
See cor	itinuation sh	leets.			
ist all states a	and counties fo	or properties overla	pping state or co	ounty boundaries	NA
ate		code	county		code
ate		code	county		code
1. For		ared By			
yamzalion	Thomas Scan	<u>garello &amp; Assoc</u>	iates <b>d</b>	ate December 1	983
	Thomas Scan		Laces	December_1	983 654-1120
reet & number	<u>150 Himmele</u> Medford	in Road	te	lephone (609)	654-1120 rsey 08055
ty or town <b>2. Sta</b> ne evaluated sig s the designated 55), I hereby non cording to the o Deputy	150 Himmele Medford <b>te Histo</b> nificance of this national State Historic P ninate this prope criteria and proce	in Road <b>Dric Prese</b> property within the st state reservation Officer for rty for inclusion in the edures set forth by the	te st ervation ( ate is: X local r the National Histo National Register	Image: December 1         Image: December 1 <t< td=""><td>654–1120 rsey 08055 <b>ertification</b></td></t<>	654–1120 rsey 08055 <b>ertification</b>
he evaluated sig s the designated 65), I hereby non ccording to the c Deputy tate Historic Pre	150 Himmele Medford <b>te Histo</b> nificance of this national State Historic P ninate this prope criteria and proce	in Road <b>Dric Prese</b> property within the st state reservation Officer for rty for inclusion in the edures set forth by the	te state is: X local r the National Histo National Park Ser Mational Park Ser	Image: December 1         Image: December 1 <t< td=""><td>654–1120 rsey 08055 <b>ertification</b></td></t<>	654–1120 rsey 08055 <b>ertification</b>
treet & number ity or town 2. Sta he evaluated sig s the designated 65), I hereby non coording to the o Deputy tate Historic Pre the Assista For NPS use	150 Himmele Medford <b>te Histo</b> nificance of this national State Historic P ninate this proper criteria and proce servation Officer nt Commissio only tify that this prop	in Road Dric Prese property within the st 	te st ervation ate is: X local r the National Histo National Register National Park Ser Luc S Resources	Image: December (609)         Image: December (609) <td< td=""><td>654–1120 arsey 08055 <b>ertification</b> at of 1966 (Public Law 89– as been evaluated</td></td<>	654–1120 arsey 08055 <b>ertification</b> at of 1966 (Public Law 89– as been evaluated
treet & number ity or town <b>12. Sta</b> he evaluated sig s the designated 65), I hereby non ccording to the o Deputy tate Historic Pre tle Assista For NPS use	150 Himmele Medford <b>te Histo</b> nificance of this national d State Historic P ninate this prope criteria and proce servation Officer nt Commissio	in Road Dric Prese property within the st 	te st ervation ate is: X local r the National Histo National Register National Park Ser Luc S Resources	Image: Second control     Image: Second control       Image: Second control     Image: Second control <t< td=""><td>654–1120 arsey 08055 <b>ertification</b> at of 1966 (Public Law 89– as been evaluated</td></t<>	654–1120 arsey 08055 <b>ertification</b> at of 1966 (Public Law 89– as been evaluated
treet & number ity or town 2. Sta he evaluated sig s the designated 65), I hereby non coording to the o Deputy tate Historic Pre tle Assista For NPS use I hereby cel	150 Himmele Medford <b>te Histo</b> nificance of this national State Historic P ninate this prope criteria and proce servation Officer nt Commission only tify that this prop Mational Register	in Road Dric Prese property within the st 	te st ervation ate is: X local r the National Histo National Register National Park Ser Luc S Resources	Image: Second control     Image: Second control       Image: Second control     Image: Second control <t< td=""><td>654–1120 arsey 08055 <b>ertification</b> at of 1966 (Public Law 89– as been evaluated</td></t<>	654–1120 arsey 08055 <b>ertification</b> at of 1966 (Public Law 89– as been evaluated

# National Register of Historic Places Continuation Sheet

Section number <u>8</u> Page <u>2</u>

Vincentown Historic District, Southampton Township, Burlington County, NJ

As a result towns along the edge of the Pines served areas more distant than was the case in the more populated and developed conventional agricultural belt of the Inner Coastal Plain. The shape of Southampton in relation to Vincentown's location reflects this service distribution area with the greatest distance to the township boundaries from the town lying to the east in the Pines. Historically, the service area extended even further into the Pines than the present township boundaries indicate, with certain services probably not being available east of Vincentown until one reached the coastal communities some thirty miles distant.

Within the farm belt, the service area for Vincentown was much more closely defined as towns of similar size such as Pemberton, Medford and Lumberton lay within only four miles as did Mount Holly which was a much larger multi-township service center which provided still a wider range of services. As a service then, Vincentown might be classified as a fourth order center center, participating in the extended matrix which included the first order regional/national center of Philadelphia, the second order New Jersey centers of Trenton and Camden; the third order county centers of Burlington and Mount Holly; and fifth orders neighborhood centers such as Budd Town and Red Lion located elsewhere in the township. The stratification of services found in each of these centers was essentially a function of frequency of use. The more frequently a service was needed the less time could be spent in travel to obtain it, the more localized it became. Vincentown, which lay within an hour or two of most of the population it served, developed those services which were commonly needed on a weekly or at least monthly basis. This travel time was based on the horse however, which is why the commercial base of the town has been subject to substantial change since the automobile.

A list of residents and their occupations made in 1913 (Farm Journal Farm Directory, 1913) offers a good sense of the extent of services and related professions in Vincentown just before the "auto age" had its major impact.

 Food, Dry Goods and Retail Services: Butchers (4) Tobaccoist and Pool Hall Operator Retailers/Shopkeepers (3) General Storekeepers (2) Clerks in stores (5) Bakers (2) Druggist Printer Boarding House Operator

JUT 1-7

United States Department of the Interior National Park Service

#### National Register of Historic Places Continuation Sheet

Section number <u>8</u> Page <u>3</u> Vincentown Historic District, Southampton Township, Burlington County, NJ 2. Trade Services: Millers (2) Sawvers (2) Blacksmiths (2) Harness Makers (3) Carriage Maker Carpenter (4) Mason Plumbers (2) Machinist Electrician Undertaker 3. Communication and transportation services: Telegraph Operator Mailmen (2) Brakeman, PRR Conductors, PRR (2) Baggage Master, PRR Engineer, PRR Steamboat engineer 4. Professional and Institutional Services: Doctor Teachers (4) Civil Engineers (2) Insurance Agent Photographer Banker Bank cashier Bank clerk Pastor Ministers (2) Justice of the Peace 5. Agriculturalists: Cranberry Growers (2) Farmers (5) 6. Laborers (10) This list probably only represents about half of the working population at

This list probably only represents about half of the working population at the time, but it is a good representation of the type of activities in which the townspeople were engaged in this period. It is important to realize, however, that this stands as the late period in the town's development; the town did not

# National Register of Historic Places Continuation Sheet

Section number	8	Vincentown Historic District, Southampton
		 Township, Burlington County, NJ

simply appear in this form, but emerged gradually over a century and a half. Like many towns, Vincentown's growth and development corresponds to the evolution of this country's economy and technology. Briefly, consider the historical depth of the settlement, how it was first established, what factors contributed to its growth and the profile of its development.

Southampton lies within what early settlers referred to as "the forks of the Rancocas," that is, the north and south to southwest branches of the Rancocas Creek. This territory was also called Coaxen for the Indian tribe that inhabited the land until well into the period of European settlement. Unlike the more immediately accessible lands along the Delaware River and lower Rancocas, parts of this area were not "taken up" by the West Jersey Proprietors until about 1740. It was in that year John Wills, son of one of the original proprietors, Daniel, acquired a 624 acre tract in the area west of Vincentown.

The Wills acquisition is especially notable because of the subsequent conveyance the same year of 242 acres of the tract to members of the Coaxen tribe for a mere four shillings (about \$4). The land, which lay about 13 miles west of Vincentown, was conveyed to Teannis and Moonis, brothers of the deceased King Opollonwhen, and their descendants "so long as the water runs in the river Delaware and Rancocas River" (Secretarys Deeds, Book EF p. 76). This attempt to include the natives in the agrarian development of the land was characteristically Quaker in approach and formed part of the emerging environment in which Vincentown was established in the second half of the 18th century.

The origins and character of most of the development of the town and surrounding land remains obscure and hidden in numerous books of deeds and wills. That most of the good farm land was under development by the end of the 18th century seems apparent based on the number of houses of that period spread throughout the area. The rapidity with which this development occurred resulted from the growth in the lumber industry during the 18th century and improvements in agricultural technology and trade. The small backwater subsistence farms of the early part of the century gave way to a prosperous and productive farm belt engaged in producing for the growing urban markets along the Delaware. As this began to take shape, Vincentown was established to serve the needs of the surrounding area.

The origins of the name of the town date to 1743 when Vincent Leeds purchased land east of the Rancocas and south of Jade Run; or most of the land on which the town was built (Libra L p. 127: New Jersey State Archives; Dept. of State). It is possible that some type of inn or store was established about that time but no hard evidence for this is currently available. It is also possible that in this formative period Quaker Meetings began to be held in a house in town. By 1781 land was acquired at what is now the southeast corner of Grange

## National Register of Historic Places Continuation Sheet

Section number	8	Page 5	Vincentown Historic District, Southampton
			Township, Burlington County, NJ

and Main Streets for a permanent Meeting House. The settlement itself was even referred to in the 18th century as Quakertown, a designation that indicates more than average devotion in a region that was dominated by Quakerism at the time. The only other major activity near the town at this time was Burr's sawmill which originally was situated just above the town on the Rancocas. Architecturally, there are some 22 structures in the town today which could date from the town's early period (anywhere from the mid-18th century to about 1820) and these are nearly all located on Main Street from Mill to the area near Grange. Whatever the exact composition of the town was in this period it is certain that the range of services was very Spartan compared to what later developed in the 19th century. By the early 1830's, however, many of the important institutions had made their appearance and the town began to take on "modern" dimensions. Gordon's Gazette of 1834 reported that Vincentown contained...

"a gristmill, sawmill, two taverns, four stores and from 30 to 40 dwellings, a Quaker Meeting House and a house of public workshop free to all denominations; surrounded by a fine fertile country".

Ten years later Barber and Howe described the village as being...

... "compactly built, principally on a single street of which the annexed view, taken near the store of R.H. Woolston, is a representation. It contains four stores, a grist, saw and turning mill, an extensive tannery, a select school, a Baptist church, a Methodist Church and a Friends Meeting, 90 dwelling and about 600 residents".

In both of these descriptions we find the four major components which characterize the more fully developed town; stores, churches, taverns, and agricultural processing industries (i.e. the gristmill, sawmill, and tannery). These constitute the main categories of area-related services found in an Agricultural community.

The grist and sawmill activities were apparently introduced to the village by the Burr family in the first two decades of the 19th century. The Burr mansion built c. 1790 remains today, complete with Victorian modifications, on Mill Street (Inventory #106). The grist mill stood on Mill Street where the mill race and foundations can still be seen (Inventory #106). The sawmill was located on the east bank of the creek just north of Race Street (Inventory #200). The pond created to supply these operations with water power remains forming an important environmental feature of the town. The eight foot of head created by the dam provided a reported net 70 horse power to the gristmill and 15 to the sawmill (Vermule, 1891). Both of these industries continued to operate into the

## National Register of Historic Places Continuation Sheet

Section number 8 Page 6 Vincentown Historic District, Southampton

Township, Burlington County, NJ

20th century up to which time they remained the town's main production facilities.

The tannery was apparently located on the south side of Mill Street near the gristmill (Inventory #92-95). Established about 1830, the Barber and Howe description stated it had become an extensive operation by 1844. Shoe and boot makers reportedly worked and lived nearby as well (Woodward, 1883). These activities were no longer present by the late 19th century. The tanning industry, which depended on the availability of certain types of bark for the chemical treatment of leather, declined in the late 19th century following the major commercial lumber and tanning industry in northern Pennsylvania and westward.

The stores in Vincentown, and there were at least three or four during most of the 19th century, were the outlets of most consumer goods brought in from outside. There are no available descriptions of who specialized in what, and in general, there was probably a fair amount of change in ownership and location from one generation to the next. Architecturally, these stores would have occupied the ground floor of a  $2\frac{1}{2}$  story house or a special one story store structure. According to Woodward, the first store stood opposite the gristmill and was later converted to use as a house. This may well be the house standing at 39 Mill Street today (Inventory #96). All other stores, however, were subsequently located on Main Street. Of these, the two major sites were opposite each other on Main just below Mill. The site on the east side (Inventory #7) has remained in continuous operation as a store location from before 1800 to the present although the structure now standing is only a few decades old. This store was operated for much of the 19th century by the Butterworths who owned the residence next door to the south (Inventory #8). The store opposite, on the site between the bank (Inventory #23) and the lower tavern (Inventory #25), was built about 1834 and was operated in the third quarter of the 19th century by partners Buzby and Woolman. During their tenure these two men built the large three story double house on the northwest corner of Main and Mill for their residences (Inventory #21 and 22).

The inns or taverns in town were located only a couple of doors away from each other on opposite sides of Main. Traditionally, they were designated the upper and lower taverns in reference to their respective positions on the sloping terrain. The upper tavern was a large  $2\frac{1}{2}$  story frame structure built in stages beginning in the first quarter of the 1800's (Inventory #11). It continued operating until the 1920's when a fire destroyed major portions of the structure. Today, only a small salvaged section survives. The lower tavern built in 1831 is still operating today as a tavern (Inventory #25). This is a full Georgian plan brick building that replaced an earlier frame tavern which stood on the lot to the north.

27 - 7

United States Department of the Interior National Park Service

#### National Register of Historic Places Continuation Sheet

Section number 8 Page 7 Vincentown Historic District, Southampton Township, Burlington County, NJ

The fourth major component of the town's structure was the social organizations, both the religious and fraternal. The development of these institutions in Vincentown seems characteristic of the region and offers important documentation on the evolution of the community, its culture, and services.

The first religious organization active in Vincentown, as previously noted, was the Quaker Meeting. By 1781 the Society of Friends had acquired the lot bounded by Main, Pleasant and Grange Streets. A log meeting house was erected on the corner of Grange and Main with the grave yard located directly to the east where it remains today. The meeting house was replaced with a one story brick structure about 1812. This structure remained in use throughout the 19th century. On maps dating to the third quarter of the 19th century, the structure is designated the HFMH (Hicksite Friends Meeting House) indicating that it was "taken over" by the Hicksite Quakers after the schism. The orthodox Friends may have met during these years in a house erected elsewhere on the property. Quakerism, both Hicksite and Orthodox, was declining throughout the 19th century however, and in 1911 the brick meeting house was sold to the Vincentown Grange which substantially enlarged it, adding a second story. Subsequently there has been no Friends meeting in Vincentown.

According to tradition, the second meeting house to appear in Vincentown was carried there in the late 18th century from the farm of the Coaxens where it had been erected by John Brainerd, the famous Presbyterian missionary. It seems that Brainerd's attempts to convert the "heathen" had met with a vague response. So the citizens of Vincentown took the effort to drag the structure 1<sup>1</sup>/<sub>2</sub> miles down Church Road and place it on a site just north of the bridge on Main Street where it was used as a "free meeting", available to Christian denominations, except Catholics (Woodward, 1883). It remained there until 1837, when it was moved to a site outside of town where it was later destroyed by fire (Mount Holly Herald, By the time the free meeting house was removed, the Methodist 1832). Episcopalians and Baptists, who had the main use of the structure, had recently acquired land in town and constructed their own churches. These two religions began developing a strong following in the area in the late 18th century. Methodism was especially successful throughout South Jersey in appealing to the indigenous Quaker population. Based on the churches they constructed between 1830 and 1854 both of these religions had congregations that were much larger than the remaining Quakers.

In 1830 the Methodists purchased land between Pleasant and Plum Streets where they built a frame church and established their cemetery. By 1854 they needed a larger building and so they purchased land on Main Street and erected the large two story brick church which remains in use today (Inventory #18).

# National Register of Historic Places Continuation Sheet

Section number	8	Page	8	Vincentown Historic District, Southampton
				Township, Burlington County, NJ

The Vincentown Baptist Church was formally organized in 1834, and in 1835 they constructed the church at the corner of Main and Church which stands today. The tower and main facade details of this church were probably added about 25 to 40 years later (Inventory #2).

The fourth and final addition to the town's religious institutions was the Protestant Episcopal Church which arrived in the late 19th century. This church was built on Mill Street in 1871 along the west bank of the creek. By this time, the tannery had ceased operation and the creek neighborhood area was considered an acceptable location for a church. The lot itself had its problems, being located within the creek's flood plain. However, the romantic medieval revival spirit, which inspired the Gothic design, deemed the creek bank setting an appropriately scenic environment rather than a liability (Inventory #85).

The other major category of social institutions was the fraternal organizations. The principal organizations active in Vincentown were the Order of Free and Accepted Masons, the Junior Order of United American Mechanics, the Grange, and the Vincent Fire Company. All of these groups were established a century or more ago and all continue in operation today.

Central Lodge 44 of the Order of Free and Accepted Masons was formed from the membership of the Mount Holly Lodge in 1856 as a result of an internal schism. In 1863 Lodge 44 acquired property on Plum Street in Vincentown where they occupied a building referred to as Progressive Hall (Mount Holly Herald, nd. - c. 1931; Burlington County Library file on Vincentown). The spelling of this street on some maps of the period as Plumb rather than Plum, suggests the interesting possibility that the name was given by the Masons in reference to their symbol for truth, the Mason's plumb bob. More research needs to be done on the development of this part of the town and especially the companion building to Progressive Hall, identified as Friendship Hall on the 1876 map. In 1884 the arrangement of these buildings was altered when the Masons and the township government collaborated on building a new brick structure on the site of Progressive Hall which contained the town meeting hall on the ground floor and the Masons Lodge on the second, (Inventory #114). The building continues in use by the Masons today, but the townhall functions have been relocated to the 1982 building on Route 206.

The Vincent Fire Company was first formed in 1850 and continues to serve the Vincentown community both as a fire fighting organization and a social institution. Its equipment has been located in at least four different structures. The first building on the Meeting House property and the second building on Plum Street are both gone. The third, built in 1914 on Main Street, is still existing but no longer used for its original purpose (Inventory #35). Located on ground previously reserved for unloading and rolling logs downhill to

OCT 127

United States Department of the interior National Park Service

#### National Register of Historic Places Continuation Sheet

Section number	8	Page9	Vincentown Historic District, Southampton
		•	Township, Burlington County, NI

the sawmill which stood directly behind, this 1914 brick structure offered the fire company everything it needed including a cupola for the fire bell and a second floor for the meeting hall which by 1922 received the addition of a pool table (Robert Reasoner, 1970). By 1974, however, the acquisition of newer and larger equipment necessitated the construction of the most recent firehouse located on Race Street (Inventory #207). The 1914 house is now used for various township purposes.

The Junior Order of United American Mechanics established their Vincentown Chapter in 1870. Their offices and Meeting Hall are located in a two story brick building on Main Street (Inventory #31). As the organization's name implies, it is a fraternity of skilled tradesmen. Although their visability has waned in this century the organization played a prominent social and political role in many 19th century communities.

The Grange organization at Vincentown first appeared in 1874 but remained relatively dormant until 1907 when it was reorganized and became quite active as an agricultural society. In 1911 the Grange acquired the old Friend's Meeting House, and five years later they remodeled the 1813 brick structure and added the second story (Inventory #37).

The overall picture of development in Vincentown which emerges from tracing the establishment and growth of its businesses and institutions is one of fairly steady growth throughout the 19th century. It was more rapid in the years around 1820 to 1835. By 1865 all the major features existed and afterwards the town enjoyed a stable prosperity into the 20th century. This later period (c. 1865 to c. 1915) could well be called the railroad era for the town, as the single most influential force on economics and communication for the town was the availability of a dependable transportation line between Vincentown and the rest of the country. It is difficult for us to appreciate the dynamic changes made possible by rail transit in the 19th century in terms of the individual's access to the outside (people could now commute daily to other towns to work) and in terms of shipping capabilities for various products. In 1864, as soon as the Vincentown line was run from Ewansville, three miles to the north on the Camden and Burlington County Railroad line, General John B. Irick was able to begin digging and shipping marl from an area just south of the village, west of the mill pond. This was the most obvious and instant display of the new shipping potential, but virtually every type of local production was able to make use of the rails. At its height, the rail yard, located just north of the village, had five tracks including one for passenger cars, one for milk cars and one for general freight. Lumber, cattle, cranberries, milk and marl were all shipped out of Vincentown and, of course, consumer items were shipped in. Overall, the railroad did not alter the economic framework of the town, the marl industry notwithstanding, but rather served to stabilize and enhance what had already

#### National Register of Historic Places Continuation Sheet

Section number8	Page 10	Vincentown Historic District, Southampton
	3	Township, Burlington County, NJ

developed by 1864. Of course, after the advent of automobiles and trucks, the system was again severely altered, and the railroad lapsed into obscurity as quickly as it had arrived. By 1928 the line was discontinued.

Indicative of the changes occurring after the 1920's is the fact that no major additions to the town occurred after this period. The town continues to function as a center for the township, but with continually decreasing prominence. There is a notably high continuity of family ownership which represents the town's greatest asset.

#### Historical Archeology

A major gristmill was located along Mill Street at property #87 from at least 1812 until the second quarter of the 20th century. Although the structure is gone, the flume, wheel pits, tail race and stone foundations are in evidence. Along the mill race, between Mill and Race Streets, is another archeological industrial resource - a 19th/20th century sawmill and lumber site (#200). Although this area has not been thoroughly investigated for evidence of remnants, this site is within the flood plain and appears relatively undisturbed.

Because of the historical and physical prominence and relatively undisturbed nature of these two major industrial components within the historic district, they constitute a resource capable of yielding information important to furthering the understanding of regional 19th and early 20th century industry and technology and its impact on the history and development of the surrounding village. The sites likely contain information important to the research and documentation on the local lumber industry and grain milling economy in Vincentown and its economic interdependence to the region.

Archeological potential will be clearly demonstrated when archeological research and investigation in conjunction with the more conventional historical research documentation addresses 1) the development and construction phases of the mills 2) the technological environmental and commercial factors which affected changes within the mills, 3) how the mills interrelated with each other, the village, and the surrounding regions, 4) the products of the mills, 5) the marketing distributions of the products and 6) how these mills impacted the history and growth of Vincentown.

ي في ألي

United States Department of the Interior National Park Service

#### National Register of Historic Places Continuation Sheet

Section number 9 Page 2 Vincentown Historic District, Southampton Twp., Burlington County, NJ

#### BIBLIOGRAPHY

Barber, John W. and Howe, Henry. <u>Historical Collections of the State of New</u> Jersey. (New York: S. Tuttle, 1844).

Gordon, Thomas F. The History of New Jersey. (Trenton: Daniel Fenton, 1834).

Lant, J.H. Burlington County Directory 1876-7. (Burlington, N.J.: James Shaw, 1876).

Mount Holly Herald, August 26, 1932.

Reasoner, Rev. Robert. <u>One Hundredth Anniversary History of the Vincent Fire Co.</u> Privately Printed: 1970.

Research files, New Jersey Collection, Burlington County Library.

Stryker, William S., editor. <u>Archives of the State of New Jersey</u>, <u>2nd Series.</u> 5 Volumes. Trenton, NJ: State of New Jersey, 1901-17.

Woodward, Major E.M. and Hageman, John F. <u>The History of Burlington and Mercer</u> Counties, New Jersey. (Philadelphia: Everts and Peck, 1883).

#### INTERVIEWS

Dorothy Best, Vincentown Historical Society President.

Mary Burns, Main Street, Resident.

Mary Carrington, Pleasant Street, Resident.

Cecil Fowler, Mill Street, Resident.

Edward Haines, JOVAM Secretary.

Carlton Irich, Mill Street, Resident.

Ione Matthews, Main Street, Resident.

John Pickard, Plum Street, Resident.

Reverend Robert Reasoner, Vincentown Methodist Church.

Coles Roberts

#### National Register of Historic Places Continuation Sheet

Section number	9	Page	3	Vincentown Historic District, Southampton
				Township, Burlington County NJ

Charles Thompson, Mill Street, Resident and Cranberry Grower.

Anna Whitehall, Main Street, Resident.

See.

United States Department of the Interior National Park Service

# National Register of Historic Places Continuation Sheet

Section number	9	Page	_4	Vincentown Historic District, Southampton
				Township, Burlington County, NJ

MAPS

Map of the Vicinity of Philadelphia, 1860. C.K. Stone and A. Pomeroy, Philadelphia, 1980.

Combination Atlas Map of Burlington County. J.D. Scott, Philadelphia, 1876.

Vincentown, Burlington County, N.J. Sanborn Map Company, New York 1908.

#### National Register of Historic Places Continuation Sheet

Section number <u>10</u> Page <u>2</u>

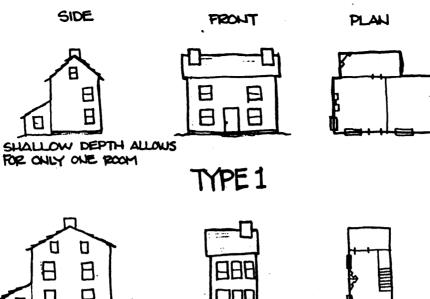
Vincentown Historic District, Southampton Township, Burlington County, NJ

#### BOUNDARY JUSTIFICATION

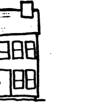
The boundaries of the Vincentown Historic District conform essentially to form the village as it stood at the turn of the 20th century and as documented in the Sanborn Insurance Map of 1908.

Jade Run, an offshoot of the South Branch of the Rancocas River, forms much of the southern boundary of the district. It is a practical geographic delineation forming a natural and physical village limit. The northwest boundary follows the rear property lines of the historic properties fronting on Mill Street. Most of the southern boundary runs along the northern bank of the South Branch of the Rancocas. The southwest boundary is created by excluding a recent small housing development. The western boundary provides a change from village to a predominantly rural landscape with scattered recent housing. The eastern boundary signals a dramatic change in the type of buildings, both in age, character, and use.

The open land included in the district provides an appropriate historical setting for the district, but more importantly is associated with properties that have frontage on the streets of the village.








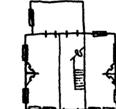


DEEP DIMENSION ALLOWS FOR TWO ROOMS










GEORGIAN PLAN

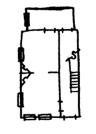










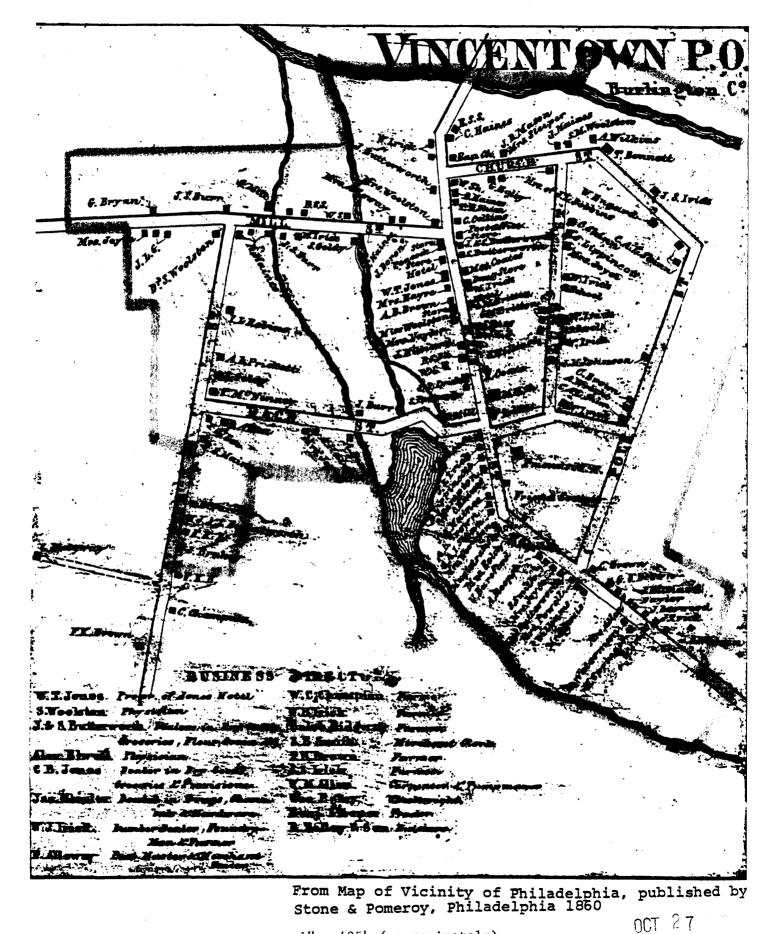


3/5 GEORGIAN PLAN

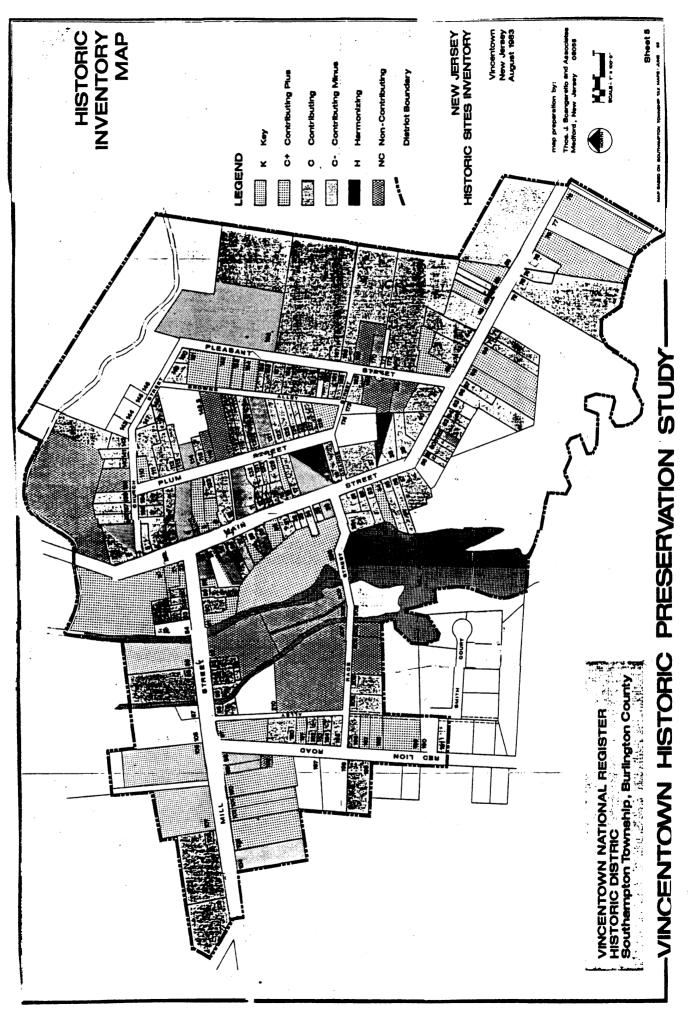
# FOUR COMMON HOUSE T

Vincentown Historic District Southampton Township Burlington County, NJ

DISTRICT MAP



1" = 425' (approximately)



nrt 27 25