

> UNITED STATES DEPARTMENT OF THE INTERIOR NATIONAL PARK SERVICE

NATIONAL REGISTER OF HISTORIC PLACES PROPERTY PHOTOGRAPH FORM

75
Con .

SEE INSTRUCTIONS IN HOW TO COMPLETE NATIONAL REGISTER FORMS TYPE ALL ENTRIES -- ENCLOSE WITH PHOTOGRAPH

1	NAME			
	HISTORIC Seth Hays Home			
	AND/OR COMMON			
2	LOCATION			
	CITY.TOWN Council Grove	VICINITY OF	COUNTY Morris	STATE Kansas
3	PHOTO REFERENCE			
	PHOTO CREDIT Richard Pankratz		DATE OF PHOTO AP	ril 25, 1975
	NEGATIVE FILED AT Historic Sites Kansas State Hi	Survey storical Society		
-				

IDENTIFICATION

DESCRIBE VIEW, DIRECTION, ETC. IF DISTRICT, GIVE BUILDING NAME & STREET


РНОТО NO.

View of the Seth Hays home from the northeast, with the Missouri Pacific railroad tracks in the foreground. The building sets on a native stone foundation and its exterior walls are of locally made brick now painted white.



> UNITED STATES DEPARTMENT OF THE INTERIOR NATIONAL PARK SERVICE

NATIONAL REGISTER OF HISTORIC PLACES PROPERTY PHOTOGRAPH FORM



SEE INSTRUCTIONS IN HOW TO COMPLETE NATIONAL REGISTER FORMS TYPE ALL ENTRIES -- ENCLOSE WITH PHOTOGRAPH

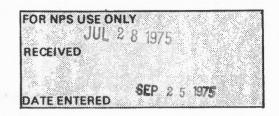
1	NAME	10 The long	
	HISTORIC Seth Hays Home		
	AND/OR COMMON		
2	LOCATION		
	CITY, TOWNVICINITY OF	COUNTY	STATE
	Council Grove	Morris	Kansas
3	PHOTO REFERENCE	mitile"	
	PHOTO CREDIT Richard Pankratz	DATE OF PHOTO	April 25, 1975
	NEGATIVE FILED AT Historic Sites Survey Kansas State Historical Society	- 00J	
4	IDENTIFICATION		

DESCRIBE VIEW, DIRECTION, ETC. IF DISTRICT, GIVE BUILDING NAME & STREET PHOTO NO. 2 View of the east portion of the Hays home from the northeast. A bricked_up door opening is visible just to the south of the existing door.



UNITED STATES DEPARTMENT OF THE INTERIOR NATIONAL PARK SERVICE

NATIONAL REGISTER OF HISTORIC PLACES PROPERTY PHOTOGRAPH FORM



SEE INSTRUCTIONS IN HOW TO COMPLETE NATIONAL REGISTER FORMS TYPE ALL ENTRIES -- IENCLOSE WITH PHOTOGRAPH


Seth Hays Home	2791 5		
LOCATION	10		
CITY, TOWN Council Grove	VICINITY OF	COUNTY Morris	state Kansas
PHOTO REFERENCE PHOTO CREDIT Richard Pankratz	NEM	DATE OF PHOTO A	pril 25, 1975
NEGATIVE FILED AT Historic Sites State Higt	rvey torical Society		

DESCRIBE VIEW, DIRECTION, ETC. IF DISTRICT. GIVE BUILDING NAME & STREET PHOTO NO. 3 View of the Hays home from the southwest showing the frame addition which filled in the original L-shaped brick building.



> UNITED STATES DEPARTMENT OF THE INTERIOR NATIONAL PARK SERVICE

NATIONAL REGISTER OF HISTORIC PLACES PROPERTY PHOTOGRAPH FORM



SEE INSTRUCTIONS IN HOW TO COMPLETE NATIONAL REGISTER FORMS TYPE ALL ENTRIES -- ENCLOSE WITH PHOTOGRAPH

1	NAME		
	HISTORIC Seth Hays Home		
	AND/OR COMMON		
2	LOCATION		
	CITY. TOWNVICINITY OFVICINITY OF	COUNTY Morris	STATE Kansas
3	PHOTO REFERENCE		
	PHOTO CREDIT Richard Pankratz Kansas State Historical Society NEGATIVE FILED AT Historic Sites Survey, Kansas State Historical Society	DATE OF PHOTO A	oril 25, 1975
4	IDENTIFICATION		
	pescribe view, direction, etc. if district, give building NAME & STREET View of the porth facade of the Hays home from the	northwest.	рното но. 4